


# **Foundation Document**Walnut Canyon National Monument


Arizona May 2015





## **Contents**

Missio	on of the National Park Service	1
Introd	uction	2
Part 1	: Core Components	3
	Brief Description of the Monument	3
	Monument Purpose	
	Monument Significance	5
	Fundamental Resources and Values	
	Other Important Resources and Values	6
	Interpretive Themes	7
Part 2:	: Dynamic Components	. 10
	Special Mandates and Administrative Commitments	. 10
	Assessment of Planning and Data Needs	. 10
	Analysis of Fundamental Resources and Values	. 10
	Analysis of Other Important Resources and Values	. 17
	Identification of Key Issues and Associated Planning and Data Needs	
Part 3:	: Contributors	. 24
	Walnut Canyon National Monument	. 24
	Friends of Flagstaff Monuments Representatives	. 24
	NPS Intermountain Region	. 24
	Other NPS Staff	. 24
Apper	ndixes	. 25
	Appendix A: Presidential Proclamation and Legislative Acts for	
	Walnut Canyon National Monument	. 25
	Appendix B: Inventory of Administrative Commitments	. 29
	Appendix C: Tribes Traditionally Associated with	
	Walnut Canyon National Monument	. 32



## Mission of the National Park Service

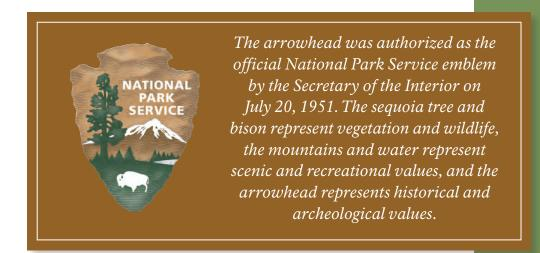
The National Park Service (NPS) preserves unimpaired the natural and cultural resources and values of the national park system for the enjoyment, education, and inspiration of this and future generations. The National Park Service cooperates with partners to extend the benefits of natural and cultural resource conservation and outdoor recreation throughout this country and the world.

The NPS core values are a framework in which the National Park Service accomplishes its mission. They express the manner in which, both individually and collectively, the National Park Service pursues its mission. The NPS core values are:

- **Shared stewardship**: We share a commitment to resource stewardship with the global preservation community.
- Excellence: We strive continually to learn and improve so that we may achieve the highest ideals of public service.
- Integrity: We deal honestly and fairly with the public and one another.
- Tradition: We are proud of it; we learn from it; we are not bound by it.
- **Respect**: We embrace each other's differences so that we may enrich the well-being of everyone.

The National Park Service is a bureau within the Department of the Interior. While numerous national park system units were created prior to 1916, it was not until August 25, 1916, that President Woodrow Wilson signed the National Park Service Organic Act formally establishing the National Park Service.

The national park system continues to grow and comprises more than 400 park units covering more than 84 million acres in every state, the District of Columbia, American Samoa, Guam, Puerto Rico, and the Virgin Islands. These units include, but are not limited to, national parks, monuments, battlefields, military parks, historical parks, historic sites, lakeshores, seashores, recreation areas, scenic rivers and trails, and the White House. The variety and diversity of park units throughout the nation require a strong commitment to resource stewardship and management to ensure both the protection and enjoyment of these resources for future generations.



## Introduction

Every unit of the national park system will have a foundational document to provide basic guidance for planning and management decisions—a foundation for planning and management. The core components of a foundation document include a brief description of the park as well as the park's purpose, significance, fundamental resources and values, other important resources and values, and interpretive themes. The foundation document also includes special mandates and administrative commitments, an assessment of planning and data needs that identifies planning issues, planning products to be developed, and the associated studies and data required for park planning. Along with the core components, the assessment provides a focus for park planning activities and establishes a baseline from which planning documents are developed.

A primary benefit of developing a foundation document is the opportunity to integrate and coordinate all kinds and levels of planning from a single, shared understanding of what is most important about the park. The process of developing a foundation document begins with gathering and integrating information about the park. Next, this information is refined and focused to determine what the most important attributes of the park are. The process of preparing a foundation document aids park managers, staff, and the public in identifying and clearly stating in one document the essential information that is necessary for park management to consider when determining future planning efforts, outlining key planning issues, and protecting resources and values that are integral to park purpose and identity.

While not included in this document, a park atlas is also part of a foundation project. The atlas is a series of maps compiled from available geographic information system (GIS) data on natural and cultural resources, visitor use patterns, facilities, and other topics. It serves as a GIS-based support tool for planning and park operations. The atlas is published as a (hard copy) paper product and as geospatial data for use in a web mapping environment. The park atlas for Walnut Canyon National Monument can be accessed online at: <a href="http://insideparkatlas.nps.gov/">http://insideparkatlas.nps.gov/</a>.



## **Part 1: Core Components**


The core components of a foundation document include a brief description of the park, park purpose, significance statements, fundamental resources and values other important resources and values, and interpretive themes. These components are core because they typically do not change over time. Core components are expected to be used in future planning and management efforts.

## **Brief Description of the Monument**

Walnut Canyon National Monument protects a dense concentration of exceptionally well-preserved prehistoric cliff dwellings just 10 miles from downtown Flagstaff, Arizona. Established by presidential proclamation in 1915, the monument contains more than 500 archeological sites along 10 miles of Walnut Creek. The deep pools and reliable flow of the creek made the canyon a rare and valuable home for the Northern Sinagua people and supports the rich biological communities of this dry landscape. Scattered families farmed the upland areas around Walnut Canyon for hundreds of years, growing small gardens of corn, squash, and beans. After the eruption of Sunset Crater Volcano in the 11th century, the population of the area grew significantly and people began constructing dwellings in the limestone alcoves below the canyon rim.

Stark variations in elevation and exposure in the canyon have created a unique biological hot spot where distinct ecological communities overlap and interact. Its location and orientation make it an important wildlife corridor, and even though the monument is relatively small, it provides habitat for numerous charismatic or rare wildlife species, such as mule deer, elk, black bear, mountain lion, peregrine falcon, and Mexican spotted owl. Dark night skies and low ambient sound levels contribute to the natural setting and biological diversity of Walnut Canyon. The monument contains a national register-listed cultural landscape, the Headquarters Area Historic District.


Walnut Canyon's ancient dwellings and rich assortment of plants and animals hold traditional cultural importance for numerous tribes in the Southwest. For the American Indian people whose ancestors occupied the canyon for approximately 150 years, these sites contain evidence and information that verifies oral histories and maintains cultural identities. Volcanic eruptions and other geologic processes, combined with ancient and modern human influences in the area, highlight the dynamic nature and interplay of social and environmental history. Aside from its value as a classroom for for science and research, the monument represents an outstanding scenic and recreational attraction for visitors and local residents.




## **Monument Purpose**

The purpose statement identifies the specific reason(s) for establishment of a particular park. The purpose statement for Walnut Canyon National Monument was drafted through a careful analysis of its presidential proclamation and the legislative history that influenced its development. The park was established by presidential proclamation on November 30, 1915 (see appendix A for enabling legislation and subsequent amendments). The purpose statement lays the foundation for understanding what is most important about the park.

The purpose of Walnut Canyon National Monument is to preserve and protect ancient Northern Sinagua cliff dwellings, pit houses, and other cultural resources found in the canyon's deeply incised and meandering topography. Perched on natural promontories and nestled in alcoves, these resources, of great ethnographic, scientific, and educational importance, provide public inspiration and enjoyment.





## **Monument Significance**

Significance statements express why a park's resources and values are important enough to merit designation as a unit of the national park system. These statements are linked to the purpose of Walnut Canyon National Monument and are supported by data, research, and consensus. Statements of significance describe the distinctive nature of the park and why an area is important within a global, national, regional, and systemwide context. They focus on the most important resources and values that will assist in park planning and management.

The following significance statements have been identified for Walnut Canyon National Monument. (Please note that the sequence of the statements does not reflect the level of significance.)

- People in the Environment. The Northern Sinagua adapted to varied environmental
  exposure created by the tight meanders of the canyon, alcoves, and the concentration of
  available resources and water.
- Connections from Past to Present. Natural and cultural resources within the monument are significant to a number of contemporary American Indian tribes as evidenced by oral history, archeological study, and continuing traditional practices. Today's visitors experience an intimate connection to communities of the past, both through traditional knowledge shared by contemporary tribes and by visiting ancestral homes in Walnut Canyon.
- **Biodiversity.** Walnut Canyon and its meandering topography and ecological communities overlap to form ecotones, bringing together plants and wildlife usually separated by elevation. This creates a rare compression of flora/fauna zones.

#### **Fundamental Resources and Values**

Fundamental resources and values (FRVs) are those features, systems, processes, experiences, stories, scenes, sounds, smells, or other attributes determined to warrant primary consideration during planning and management processes because they are essential to achieving the purpose of the park and maintaining its significance. Fundamental resources and values are closely related to a park's legislative purpose and are more specific than significance statements.

Fundamental resources and values help focus planning and management efforts on what is truly significant about the park. One of the most important responsibilities of NPS managers is to ensure the conservation and public enjoyment of those qualities that are essential (fundamental) to achieving the purpose of the park and maintaining its significance. If fundamental resources and values are allowed to deteriorate, the park purpose and/or significance could be jeopardized.

The following fundamental resources and values have been identified for Walnut Canyon National Monument:

- Archeological Resources. Walnut Canyon National Monument preserves a unique expression of Northern Sinagua culture—cliff dwellings nestled in picturesque limestone alcoves. Other archeological resources include pit houses, free-standing pueblos, isolated field structures, forts (an archeological complex situated on a mesa top), quarries, agricultural fields, and petroglyphs.
- Natural Landscape and Setting. Walnut Canyon is a biological hot spot created by
  varying solar exposures, elevations, and seasonally abundant water. Several different
  ecological communities overlap within the canyon, mixing flora and fauna species
  usually separated by elevation and creating an environment where cacti can live
  alongside alpine Douglas-fir.

## **Other Important Resources and Values**

Walnut Canyon National Monument contains other resources and values that are not fundamental to the purpose of the park and may be unrelated to its significance, but are important to consider in planning processes. These are referred to as "other important resources and values" (OIRV). These resources and values have been selected because they are important in the operation and management of the park and warrant special consideration in park planning.

The following other important resources and values have been identified for Walnut Canyon National Monument:


• **Historic Resources.** The historic structures and landscapes at Walnut Canyon include the 1904 Ranger Cabin, reflecting early US Forest Service (USFS) administration of the area, and structures and trail features from the Civilian Conservation Corps (CCC) and Mission 66 eras of NPS management.

## **Interpretive Themes**

Interpretive themes are often described as the key stories or concepts that visitors should understand after visiting a park—they define the most important ideas or concepts communicated to visitors about a park unit. Themes are derived from, and should reflect, park purpose, significance, resources, and values. The set of interpretive themes is complete when it provides the structure necessary for park staff to develop opportunities for visitors to explore and relate to all park significance statements and fundamental and other important resources and values.

Interpretive themes are an organizational tool that reveal and clarify meaning, concepts, contexts, and values represented by park resources. Sound themes are accurate and reflect current scholarship and science. They encourage exploration of the context in which events or natural processes occurred and the effects of those events and processes. Interpretive themes go beyond a mere description of the event or process to foster multiple opportunities to experience and consider the park and its resources. These themes help explain why a park story is relevant to people who may otherwise be unaware of connections they have to an event, time, or place associated with the park.

Walnut Canyon National Monument is managed with Sunset Crater Volcano National Monument and Wupatki National Monument as part of an administrative entity known as Flagstaff Area National Monuments. Because education and interpretive programming are administered by monument staff across all three units and because the sites share a common regional history, staff has identified both unified (combined) interpretive themes as part of the larger administrative group as well as themes for the individual units.





The following unified interpretive themes have been identified for Flagstaff Area National Monuments:

- The Human Experience and the Value of Heritage. Sunset Crater Volcano, Walnut Canyon, and Wupatki stand as separate monuments, yet are interconnected through the violent geologic past that shaped and transformed the environment. Each monument contains important physical traces of the cultures, communities, and families that made their homes for thousands of years in the landscape surrounding the San Francisco Peaks. Those physical traces on the landscape, and the landscape itself, tell the story of the human experience through time.
- The Continuum of Cultural Occupation and Ancestral Homelands. Places such as Wupatki, Walnut Canyon, and Sunset Crater Volcano figure into the regional history and provide evidence of long-time human habitation of the semi-arid Colorado Plateau. For some contemporary American Indian tribes, these sites contain evidence and information that are part of their oral histories and cultural identities. Investigating the past from varying points of view strengthens the collective ability to understand the world and to live in it more harmoniously.
- Landscape and Life. The Interplay of Human and Environmental History. From the alcove sites at Walnut Canyon, to the oral histories told about the Sunset Crater Volcano eruption, to the terraced slopes of Citadel Pueblo, the Flagstaff Area National Monuments contain evidence of the complex ways cultures adapt and impact the physical environment.
- Laboratories and Research Benchmarks. As a species, the human influence on natural systems is profound, with consequences not entirely understood; therefore, the monuments are valuable research laboratories for learning about these systems and their current condition. The monuments must have a sophisticated knowledge of these resources and their condition, and these findings must be effectively communicated to the public, as they would ultimately decide the fate of these resources.
- Geology within the San Francisco Volcanic Field. The violent, dramatic history of
  the San Francisco Volcanic Field transformed the landscape in and around the Flagstaff
  Area National Monuments. Through this explosive history, each of the monuments tells
  its own story of adaptation and change.
- Climate Change. Climate change is evolving and will continue to impact not only the
  natural and cultural resources of the Flagstaff Area National Monuments but the world
  as a whole. Reducing the carbon footprint of the Flagstaff Area National Monuments,
  providing awareness of climate change through education, maintaining ongoing
  research and monitoring of these changes, and initiating climate change adaptation are
  ways the monuments are dedicated to understanding, documenting, and responding to
  climate change.

The following interpretive themes have been identified for Walnut Canyon National Monument:

- Human Occupation. Walnut Canyon preserves a unique expression of the Northern Sinagua cultural landscape and provides insights into a resourceful, socially complex community.
- Ancestral Homelands and Cultural Traditions. Several contemporary American
  Indian tribes trace their migration and lineage through the homesites at Walnut
  Canyon and maintain specific ancestral claims to these dwellings. Present day lifeways,
  beliefs, and stories are reflected in these physical places. The plants and animals of the
  canyon remain important to contemporary American Indian tribes in their continuing
  traditional practices and connections to their ancestral homelands.
- Ecological Processes and Biodiversity. The water-sculpted meanders, steep walls, and deep gorge of Walnut Canyon create a mosaic of microenvironments where ecological communities overlap. People have long recognized the exceptional value of this biological hot spot—readily available resources to sustain a family, a perfect place to study the effects of geography on plants and animals, and an intimate sanctuary that resonates with life.
- Geologic Processes. This stunning canyon is the latest manifestation of the continuous recycling process of uplift, erosion, and deposition within the greater history of continent-building and the evolution of unique regional landforms.
- Habitat Preservation. Walnut Canyon National Monument protects a small, critical portion of a much larger natural system near a growing urban population and is home to and a refuge for diverse and sensitive wildlife. Their survival depends on sufficient healthy habitats and minimal human interference and impacts across political boundaries.
- Cultural Resource Preservation. Walnut Canyon National Monument's history
  records evolving attitudes toward heritage preservation, from amassing collections,
  to systematic excavation of sites, to today's philosophy of less intrusive research and
  preservation strategies.



## **Part 2: Dynamic Components**

The dynamic components of a foundation document include special mandates and administrative commitments and an assessment of planning and data needs. These components are dynamic because they will change over time. New special mandates can be established and new administrative commitments made. As conditions and trends of fundamental and other important resources and values change over time, the analysis of planning and data needs will need to be revisited and revised, along with key issues. Therefore, this part of the foundation document will be updated accordingly.

### **Special Mandates and Administrative Commitments**

Many management decisions for a park unit are directed or influenced by special mandates and administrative commitments with other federal agencies, state and local governments, utility companies, partnering organizations, and other entities. Special mandates are requirements specific to a park that must be fulfilled. Mandates can be expressed in enabling legislation, in separate legislation following the establishment of the park, or through a judicial process. They may expand on park purpose or introduce elements unrelated to the purpose of the park. Administrative commitments are, in general, agreements that have been reached through formal, documented processes, often through memorandums of agreement. Examples include easements, rights-of-way, arrangements for emergency service responses, etc. Special mandates and administrative commitments can support, in many cases, a network of partnerships that help fulfill the objectives of the park and facilitate working relationships with other organizations. They are an essential component of managing and planning for Walnut Canyon National Monument.

For more information about the existing administrative commitments for Walnut Canyon National Monument, please see appendix B.

## **Assessment of Planning and Data Needs**

Once the core components of part 1 of the foundation document have been identified, it is important to gather and evaluate existing information about the park's fundamental and other important resources and values, and develop a full assessment of the park's planning and data needs. The assessment of planning and data needs section presents planning issues, the planning projects that will address these issues, and the associated information requirements for planning, such as resource inventories and data collection, including GIS data.

There are three sections in the assessment of planning and data needs:

- 1. analysis of fundamental other important resources and values
- 2. identification of key issues and associated planning and data needs
- 3. identification of planning and data needs (including spatial mapping activities or GIS maps)

The analysis of fundamental and other important resources and values and identification of key issues leads up to and supports the identification of planning and data collection needs.

#### **Analysis of Fundamental Resources and Values**

The fundamental resource or value analysis table includes current conditions, potential threats and opportunities, planning and data needs, and selected laws and NPS policies related to management of the identified resource or value.



Fundamental Resource or Value	Archeological Resources
	People in the Environment. The Northern Sinagua adapted to varied environmental exposure created by the tight meanders of the canyon, canyon alcoves, and the concentration of available resources and water.
Related Significance Statements	Connections from Past to Present. Natural and cultural resources within the monument are significant to a number of contemporary American Indian tribes as evidenced by oral history, archeological study, and continuing traditional practices. Today's visitors experience an intimate connection to communities of the past, both through traditional knowledge shared by contemporary tribes and by visiting ancestral homes in Walnut Canyon.
	Conditions
	<ul> <li>All maintained archeological sites are inventoried and assessed and have been treated to maintain good condition (e.g., installation of drip edge to reduce erosion and ledge cutting).</li> </ul>
	Approximately 500 archeological sites need condition assessments and required documentation.
Current Conditions	Vandalism and graffiti have occurred at archeological sites.
and Trends	Soil and slopes stabilized with erosion-control treatment demonstrate healthy herbaceous cover.
	Historic Ranger Cabin has been rehabilitated to provide interpretive opportunities.
	Trends
	<ul> <li>Monitoring program is in place at a number of archeological sites in order to identify trends in the future.</li> </ul>

Fundamental Resource or Value	Archeological Resources		
Threats and Opportunities	<ul> <li>Threats</li> <li>Fire vulnerability is high due to the health of surrounding forests (dead and downed trees) and warming temperatures associated with ongoing climate change.</li> <li>Sites are vulnerable to vandalism, particularly as staff capacity fluctuates.</li> <li>Need for greater formal interpretation about archeological site etiquette to build visitor understanding and protection ethic.</li> <li>Storm intensity, soil erosion, and site damage is accelerating with climate change.</li> <li>Impact of residential development at inholdings and neighboring private land could impact views and soundscape.</li> <li>Resource impacts from "unauthorized" access and vandalism.</li> <li>Neighboring land uses can contribute to increases in artificial light and noise which can negatively affect the setting at the park unit.</li> <li>Opportunities</li> <li>Work in partnership with US Forest Service, City of Flagstaff, and Coconino County to protect archeological resources on public lands in and around the monument (Walnut Canyon Study Area).</li> <li>Work with tourism bureaus and outlets to share information and educational opportunities.</li> <li>Partner with other federal, state, local, and private entities, including friends group, to expand existing preservation and education efforts.</li> <li>Engage volunteer "site stewards" to increase monitoring episodes and create a connection with local partners, including friends groups.</li> <li>Expand educational outreach with area school groups.</li> <li>Continue efforts to expand visitor access to Ranger Cabin and First Fort.</li> <li>Retrofit, replace, and maintain park infrastructure to use night sky friendly lighting and quieter machinery and equipment.</li> </ul>		
Data and/or GIS Needs	<ul> <li>Light detection and ranging (LiDAR) needed for development of base data.</li> <li>Update archeological overview and assessment of Walnut Canyon National Monument.</li> <li>Visitor use data.</li> <li>Tribal/ethnographic studies.</li> <li>Conduct comprehensive condition assessments to help develop appropriate and critical preservation strategies.</li> <li>Update List of Classified Structures (LCS) records.</li> <li>Visual resource inventory to assess the condition, value, and risks to scenic views and visual settings important to the monument.</li> <li>Continuous collection of credible weather data (temperature and precipitation at a minimum) that helps validate changes in climate over time.</li> </ul>		

Fundamental Resource or Value	Archeological Resources	
Planning Needs	<ul> <li>Integrated pest management plan (underway 2014).</li> <li>Fire management plan amendment.</li> <li>Visitor use management plan.</li> <li>Collections management plan.</li> <li>Preservation treatment and management plan.</li> <li>Comprehensive interpretive plan and long-range interpretive plan.</li> <li>Scenery conservation plan using visual resource inventory.</li> <li>Climate change adaptation planning (e.g., climate change scenario planning), including integrated vulnerability assessments for cultural resources.</li> <li>Resource stewardship strategy (update from 2001).</li> <li>Archeological overview and assessment.</li> </ul>	
Laws, Executive Orders, and Regulations That Apply to the FRV and NPS Policy-level Guidance	Laws, Executive Orders, and Regulations That Apply to the FRV  Antiquities Act of 1906 (16 USC 431–433)  National Historic Preservation Act of 1966, as amended (16 USC 470 et seq.)  Attional Environmental Policy Act of 1969, as amended (42 USC 4321 et seq.)  American Indian Religious Freedom Act of 1978 (42 USC 1996)  Archaeological Resources Protection Act of 1979 (16 USC 470aa-mm)  Native American Graves Protection and Repatriation Act of 1990 (25 USC 3001 et seq.)  Executive Order 11593, "Protection and Enhancement of the Cultural Environment"  Executive Order 13007, "Indian Sacred Sites"  "Curation of Federally-Owned and Administered Archaeological Collections" (36 CFR 79)  Secretarial Order 3289, "Addressing the Impacts of Climate Change on America's Water, Land, and Other Natural and Cultural Resources"  NPS Policy-level Guidance (NPS Management Policies 2006 and Director's Orders)  Director's Order 12: Conservation Planning, Environmental Impact Analysis, and Decisionmaking and DO-12 Handbook  Director's Order 28: Cultural Resource Management  Director's Order 28: Archeology  Director's Order 24: NPS Museum Collections Management  Director's Order 71A: Relationship with American Indian Tribes  Department of the Interior's Standards and Guidelines for Archeology and Historic Preservation  The Secretary of the Interior's Standards for the Treatment of Historic Properties with Guidelines for Preserving, Rehabilitating, Restoring, and Reconstructing Historic Buildings  NPS Management Policies 2006 4.9, 4.10, 5.3.1.7  Director's Order 47: Soundscape Preservation and Noise Management	

Fundamental Resource or Value	Natural Landscape and Setting			
Related Significance Statements	Biodiversity. Walnut Canyon and its meandering topography and ecological communities overlap to form ecotones, bringing together plants and wildlife usually separated by elevation. This creates a rare integration of flora/fauna zones.			
Current Conditions and Trends	<ul> <li>Millennial drought during 2000–2003 and subsequent bark beetle infestations killed a large percentage of coniferous trees in the surrounding Coconino National Forest.</li> <li>Large-scale conifer mortality has resulted in an unprecedented accumulation of dead and downed wood/wildland fuel over the last 10 years.</li> <li>Active monitoring program underway for the Mexican spotted owl, golden eagle, and peregrine falcon (threatened and endangered species focused).</li> <li>Risk analysis completed to evaluate use areas prone to rockfall.</li> <li>Recent assessment of Arizona walnut tree population age class distribution within the caryon.</li> <li>Boundary fences have been improved to include wildlife passes/corridors to support access and migration patterns.</li> <li>Lack of Walnut Creek flow due to upstream dam and ongoing water diversion has impacted the quality of riparian areas and caused habitat loss.</li> <li>Determination of fire regime condition has been completed for vegetation resources.</li> <li>Nitrogen deposition may disrupt soil nutrient cycling and affect biodiversity of some plant communities. Wet nitrogen deposition warrants moderate concern based on Air Resources Division benchmarks and analysis.</li> <li>Ozone warrants moderate concern based on Air Resources Division benchmarks and analysis. Ozone-sensitive plants in the monument include ponderosa pine and quaking aspen.</li> <li>Presence of peregrine falcons observed in area is stable and healthy.</li> <li>The population of Arizona walnut trees within the monument is successfully reproducing and stable.</li> <li>The combination of high-elevation, excellent air quality, low population density, and frequent cloud-free weather at the Flagstaff area monument provides visitors with excellent night sky viewing conditions.</li> <li>Park managers are pursuing an International Dark Sky Park Designation from the International Dark-Sky Association.</li> <li>Trends</li> <li>Ongoing coordination, fuel management, and treatment partnership with Gra</li></ul>			

Fundamental Resource or Value	Natural Landscape and Setting				
Threats and Opportunities	<ul> <li>Threats</li> <li>Risk of severe to extreme wildfire due to vegetation condition is moderate but increasing due to rising temperatures from climate change.</li> <li>Climate change is impacting forest habitat and contributing to changes and degradation of ecosystems.</li> <li>Poaching and unauthorized access pose threats to flora and fauna.</li> <li>Habitat of riparian area critically impacted by continued use of Lower and Upper Lake Mary dams.</li> <li>Planned expansion of nearby shooting range would impact acoustic landscape for visitors and wildlife; gunfire from existing range is already audible.</li> <li>Potential development of existing inholding could impact the character of the canyon and impact visitor experience.</li> <li>Increased overflights could impact canyon soundscape.</li> <li>Ongoing or increasing air pollution may potentially damage biodiversity and some plant communities.</li> <li>Any increases in nearby artificial light could impact the night time environment and night sky resources.</li> <li>The projected increase in mean annual temperature (+4°F to 5°F by 2050) and increase in drought events, storm intensity, and storm frequency due to a changing climate would impact natural hydrologic regimes, geomorphic processes, and biotic responses.</li> <li>Opportunities</li> <li>Partnering with the US Forest Service and the City of Flagstaff to increase flood flows below Upper and Lower Lake Mary and improve the condition of the Walnut Creek riparian corridor.</li> <li>Develop interpretation and education about the ecotones within the monument.</li> <li>Continue existing partnerships with US Forest Service and park friends group for collaborative resource management, planning, and educational activities.</li> <li>Pursue potential development of "Citizen Stewards" program to expand the research capacity for data collection and resource improvement activities.</li> <li>Retrofit, replace, and maintain park infrastructure to use night sky-friendly lighting and quieter machinery and equipment.</li></ul>				
Data and/or GIS Needs	<ul> <li>Continue to monitor Mexican spotted owl for data on specified characteristics in designated Mexican spotted owl critical habitat (Douglas-fir/Gambel oak vegetation).</li> <li>Light detection and ranging (LiDAR) needed for development of base data.</li> <li>Monitoring of Riparian conditions (geomorphology, groundwater, and vegetation) to continue to monitor flows in Walnut Creek, Cherry Creek, and standing pool levels in the Cherry Canyon Pools. Need to understand local groundwater seepage, perching, and persistence in the Walnut Creek stream deposits.</li> <li>Monitor ponderosa stands for status and trend of pre-settlement trees and development of old-growth habitat characteristics.</li> <li>Continue to monitor natural acoustic conditions to identify changes due to activities on neighboring land (like the Northern Arizona Shooting Range) and potential impacts on wildlife and the acoustic environment.</li> <li>Air quality monitoring to assess the presence of air pollutants.</li> <li>Special studies to determine impacts of nitrogen deposition and ozone on plant communities.</li> </ul>				

Fundamental Resource or Value	Natural Landscape and Setting			
Data and/or GIS Needs (continued)	<ul> <li>Continuous collection of credible weather data (temperature and precipitation at a minimum) that helps validate changes in climate over time.</li> <li>Visitor use data.</li> <li>Tribal/ethnographic studies.</li> <li>Continuous collection of (or access to) credible meteorological data to validate local climate change and to better understand natural resource responses to this change (e.g., storm event responses in Walnut Creek, alteration of wildfire frequency, proliferation of nonnative species).</li> <li>Visual resource inventory.</li> </ul>			
Planning Needs	<ul> <li>Resource stewardship plan update.</li> <li>Visitor use management plan.</li> <li>Fire management plan amendment.</li> <li>Comprehensive interpretive plan and long-range interpretive plan.</li> <li>Climate change adaptation planning (e.g., climate change scenario planning), including integrated vulnerability assessments for natural resources.</li> <li>Environmental assessment and other compliance for new visitor contact facility and adaptive reuse of existing structure.</li> <li>Resource stewardship strategy (update from 2001).</li> </ul>			
Laws, Executive Orders, and Regulations That Apply to the FRV and NPS Policy-level Guidance	<ul> <li>Laws, Executive Orders, and Regulations That Apply to the FRV</li> <li>National Environmental Policy Act of 1969, as amended (42 USC 4321 et seq.)</li> <li>Endangered Species Act of 1973, as amended (16 USC 1531–1544)</li> <li>National Invasive Species Act of 1996 (16 USC 4701)</li> <li>Lacey Act of 1900, as amended (16 USC 3371–3378)</li> <li>Migratory Bird Treaty Act of 1918 (16 USC 703-712)</li> <li>Bald and Golden Eagle Protection Act of 1940 (16 USC 668–668c)</li> <li>Federal Noxious Weed Act of 1974, as amended (7 USC 2801 et seq.)</li> <li>Executive Order 13112, "Invasive Species"</li> <li>Executive Order 11988, "Floodplain Management"</li> <li>Secretarial Order 3289, "Addressing the Impacts of Climate Change on America's Water, Land, and Other Natural and Cultural Resources"</li> <li>Clean Air Act of 1977 (42 USC 7401 et seq.)</li> <li>NPS Policy-level Guidance (NPS Management Policies 2006 and Director's Orders)</li> <li>Director's Order 12: Conservation Planning, Environmental Impact Analysis, and Decisionmaking and DO-12 Handbook</li> <li>Director's Order 14: Resource Damage Assessment and Restoration</li> <li>Director's Order 17: Natural Resource Protection</li> <li>Director's Order 77: Natural Resource Protection</li> <li>Director's Order 13A: Environmental Management Systems, if the park uses the rationale of reducing its own operational emissions through the existing environmental management system as a response to climate change and natural resource protection.</li> <li>NPS Management Policies 2006 4.9, 4.10, 5.3.1.7</li> <li>Director's Order 47: Soundscape Preservation and Noise Management</li> </ul>			

## **Analysis of Other Important Resources and Values**

Other Important Resource or Value	Historic Resources			
Current Conditions and Trends	<ul> <li>Conditions</li> <li>Rehabilitation of the 1904 Ranger Cabin is almost complete.</li> <li>The Island Trail has undergone major repair and improvement.</li> <li>Interpretive displays and information at the visitor contact facility are out of date and do not reflect appropriate descriptions.</li> <li>Interpretive materials are currently being updated.</li> <li>The CCC-era museum and housing have been assessed and determined to be in fair to good condition.</li> <li>Mission 66 structures have been evaluated for preservation integrity and condition and determined to be in fair to good condition or appropriate.</li> <li>Vegetation and fuel conditions surrounding historic resources are in good condition. Vegetation clearing and fuels reduction is ongoing.</li> <li>Rodent entry into structures creates the potential for employee illness (hantavirus); staff must monitor for effective exclusion and trap to remove mice, wood rats, etc.</li> <li>Headquarters Area Historic District is listed in the national register. This cultural landscape is in fair condition and needs to be monitored. A cultural landscape inventory has been completed for this site.</li> </ul>			
	<ul> <li>Trends</li> <li>Increased visitation at Ranger Cabin through guided activities.</li> <li>Improvements are being made to the Historic Island and Rim Trails.</li> <li>The CCC-era structures have improved to good condition.</li> <li>Threat of severe wildfire to park facilities and historic structures is decreasing with implementation of fire management projects to reduce fuels and restore forest health.</li> </ul>			
Threats and Opportunities	<ul> <li>Threats</li> <li>Resource loss from structural and wildland fire.</li> <li>Rodent and bat entry creates potential health and safety issues for staff and visitors.</li> <li>Existing structures lack automated fire suppression systems and resilient egress alternatives for safety and efficiency.</li> <li>Resource impacts from vandalism and unauthorized access.</li> <li>Increased storm intensity and frequency are projected across the United States due to climate change. This could increase the vulnerability of historic resources to damaging wind and/or flood events.</li> <li>Opportunities</li> <li>Improve visitor accessibility by modifying existing multi-era visitor center.</li> <li>Centennial opportunity to build broader support for variety of stewardship projects.</li> </ul>			
	<ul> <li>Increase interpretation at Ranger Cabin and visitor center.</li> <li>Continue to improve the Ranger Cabin historic landscape.</li> </ul>			
Data and/or GIS Needs	<ul> <li>Update comprehensive condition assessment (tied to historic structure report and historic structure preservation guide).</li> <li>Visitor use data.</li> <li>Energy use data for buildings.</li> <li>Tribal/ethnographic studies.</li> <li>Detailed documentation of Mission 66 visitor center.</li> <li>Update List of Classified Structures (LCS) records.</li> <li>Visual resource inventory.</li> </ul>			

Other Important Resource or Value	Historic Resources			
Planning Needs	<ul> <li>Environmental assessments for a new visitor center and adaptive reuse of the CCC portion of the visitor center.</li> <li>Park asset management plan (update).</li> <li>Comprehensive interpretive plan and long-range interpretive plan.</li> <li>Historic resources – fire protection planning.</li> <li>Climate change adaptation planning (e.g., climate change scenario planning), including integrated vulnerability assessments for cultural resources.</li> <li>Resource stewardship strategy (update from 2001).</li> <li>Visitor use management plan.</li> <li>Complete cultural landscape report for Headquarters Area Historic District.</li> </ul>			
Laws, Executive Orders, and Regulations That Apply to the OIRV	<ul> <li>Laws, Executive Orders, and Regulations That Apply to the OIRV</li> <li>Antiquities Act of 1906 (16 USC 431–433)</li> <li>Historic Sites Act of 1935, as amended (16 USC 461–467)</li> <li>Management of Museum Properties Act of 1955 (16 USC 18f through 18f-3)</li> <li>National Historic Preservation Act of 1966, as amended (16 USC 470 et seq.)</li> <li>"Curation of Federally-Owned and Administered Archaeological Collections" (36 CFR 79)</li> <li>Executive Order 11593, "Protection and Enhancement of the Cultural Environment"</li> <li>Secretarial Order 3289, "Addressing the Impacts of Climate Change on America's Water, Land, and Other Natural and Cultural Resources"</li> <li>NPS Policy-Level Guidance (NPS Management Policies 2006 and Director's Orders)</li> </ul>			
and NPS Policy-level Guidance	<ul> <li>NPS Management Policies 2006 (chapter 5) "Cultural Resource Management"</li> <li>Director's Order 24: NPS Museum Collections Management</li> <li>Director's Order 28: Cultural Resource Management</li> <li>Director's Order 28A: Archeology</li> <li>NPS Museum Handbook, parts I, II, and III</li> <li>The Secretary of the Interior's Standards and Guidelines for Archeology and Historic Preservation</li> <li>Director's Order 13A: Environmental Management Systems, for park building operational emissions reduction</li> </ul>			



#### **Identification of Key Issues and Associated Planning and Data Needs**

This section considers key issues to be addressed in planning and management and therefore takes a broader view over the primary focus of part 1. A key issue focuses on a question that is important for a park. Key issues often raise questions regarding park purpose and significance and fundamental and other important resources and values. For example, a key issue may pertain to the potential for a fundamental or other important resource or value in a park to be detrimentally affected by discretionary management decisions. A key issue may also address crucial questions that are not directly related to purpose and significance, but which still affect them indirectly. Usually, a key issue is one that a future planning effort or data collection needs to address and requires a decision by NPS managers.

The following are key issues for Walnut Canyon National Monument and the associated planning and data needs to address them:

- Visitor Access. Visitor use and access needs to be evaluated against the current set of closures. Except for developed visitor use areas, most of Walnut Canyon National Monument is closed to unguided visitor entry. "Discovery Hikes" led by staff are offered periodically to provide additional opportunities for visitors to explore and experience the monument. There is both staff and public interest in evaluating the current closures to determine if additional areas may be opened to unescorted visitor use without harming monument resources. A visitor use management plan would involve the public and, probably, the development of special regulations.
- Existing and Proposed Tribal Uses. Traditionally associated tribes request the ability
  to collect a variety of plants for traditional uses, and the Hopi Tribe seeks to be able to
  gather eaglets. Currently, the National Park Service is developing an agencywide policy
  to guide how parks authorize collection of plants in parks. No authority for collecting
  eaglets currently exists.
- Shooting Range. In July 2010, the Arizona Game and Fish Department identified and purchased an 160-acre parcel of land to build a shooting range. The shooting range is less than 1 mile from the southeast boundary of Walnut Canyon National Monument, and additional facilities are planned for the property. The monument is habitat for a number of rare and sensitive wildlife species, including Mexican spotted owl, peregrine falcon, northern goshawk, golden and bald eagles, wild turkey, black bear, and mountain lion. Most of these species use habitat within 1 to 2 miles of the shooting range and may be affected by the gun fire, increased vehicle traffic, and reduced habitat connectivity. Gun fire is audible from all visitor use areas when the range is in use, impacting the acoustic environment and soundscape. However, sound level testing in 2010 found noise levels during a test firing to be in compliance with state and local ordinances. The Arizona Game and Fish Department constructed large earthen berms for sound abatement, but the shooting is still audible. The National Park Service has sound monitoring devices stationed within the monument to record and determine decibel thresholds from gunfire. If the decibels exceed state and local ordinances, the National Park Service would discuss other sound abatement options with the Arizona Game and Fish Department. There is a need to continue acoustic environment monitoring of shooting range.
- Riparian Corridor. In 2001, the City of Flagstaff, the National Park Service, and the Coconino National Forest signed a stipulation recognizing and confirming the water rights of each party within the Walnut Creek watershed. Each party agreed to not object, dispute, or challenge these rights in the Little Colorado River Adjudication. Additionally, the parties agreed to cooperate to meet the stipulation objectives. The City of Flagstaff made a one-time contribution of \$100,000 to a trust account for studies to identify best management practices and evaluate methods that may increase the likelihood of flood flows and improve the inner-canyon environment in the monument. In 2014, the parties approved \$45,000 to fund hydrology data collection. Riparian conditions monitoring and air quality monitoring would benefit the understanding and managing of the riparian corridor.

- Entrance Road. The entrance road from Interstate 40 to the developed area of the monument is owned by the US Forest Service and maintained by the National Park Service. The National Park Service is interested in acquiring the road in the future. Until then, an agreement would outline the responsibilities of each agency. Planning is needed to determine the responsibilities of the National Park Service and the US Forest Service for the entrance road.
- Acquiring the Inholding. A key inholding within Walnut Canyon National Monument remains to be acquired. The current owners bought the land in 1988 from the Atchison, Topeka, and Santa Fe Railroad Company. The 237-acre parcel contains the national register-listed Santa Fe Dam and numerous cliff dwellings and petroglyph sites. The property also contains crucial riparian, Mexican spotted owl, and golden eagle habitat. The owner is interested in selling the property but several issues, including valuation of the parcel and the need to decommission the dam, remain to be resolved. Planning is needed to acquire this private inholding.
- Climate Change. The Southwest, including Walnut Canyon National Monument, is one of the areas most affected by climate change. The monument has experienced drought and soil erosion, which has affected the monument's FRVs (archeological, historical, and natural resources). Drought and bark beetle infestations in the early 2000s caused extensive dieback of coniferous trees at Walnut Canyon. This and numerous other cases of tree dieback around the world are consistent with climate change. Under continued warming, forest drought stress could continue to cause substantial tree dieback. Under some modeled climate change scenarios, fire frequencies could increase up to 25% by 2100. Past warming has reduced snowpack widely, which may continue to reduce summer stream flow and water supplies. The average annual temperature for the region that includes Walnut Canyon is projected to increase 2°F to 3°F by 2050 and 3°F to 5°F by 2100. Additional climate-related impacts to natural and cultural resources and park operations are likely to occur in the future, along with changes in park visitation and associated needs. Climate change adaptation planning is needed to address these potential impacts.

#### **Planning and Data Needs**

To maintain connection to the core elements of the foundation and the importance of these core foundation elements, the planning and data needs listed here are directly related to protecting fundamental resources and values, park significance, and park purpose, as well as addressing key issues. To successfully undertake a planning effort, information from sources such as inventories, studies, research activities, and climate change vulnerability assessments may be required to provide adequate knowledge of park resources and visitor information. Such information sources have been identified as data needs. Geospatial mapping tasks and products are included in data needs.

Items considered of the utmost importance were identified as high priority, and other items identified, but not rising to the level of high priority, were listed as either medium- or low-priority needs. These priorities inform park management efforts to secure funding and support for planning projects.

Data Needs – Where Information Is Needed Before Decisions Can Be Made				
Related to a FRV or OIRV?	Data and GIS Needs	Priority (H, M, L)	Notes	
Historic Resources	Documentation for Mission 66 structures	Н	In order to move forward on the new visitor contact facility, documentation is needed for sections of the Mission 66 structure before it is removed.	
Natural Landscape and Setting	Continue acoustic environment monitoring of shooting range	Н	A commercial shooting range is being developed by the Arizona Game and Fish Department within 1 mile of the park boundary. The National Park Service is greatly concerned about noise impacts on visitor experience and rare wildlife species/ habitat. Soundscape data are needed to document these impacts and to determine if additional noise mitigation is legally required by the Arizona Game and Fish Department.	
Archeological Resources, Natural Landscape and Setting, and Historic Resources	Visitor use data	Н	Visitor use data, including use patterns, off-trail use, and visitor expectations, are needed in order to address multiple, complex, interrelated issues and prevent resource degradation. These data would also guide a visitor use plan and allow staff to enhance opportunities for visitor understanding of the park purpose and significance.	
Archeological Resources, Natural Landscape and Setting, and Historic Resources	Visual resource inventory	Н	To assess the condition, value, and risks to scenic views and visual settings important to the monument.	
Natural Landscape and Setting	Riparian conditions monitoring (geomorphology, groundwater, and vegetation)	Н	Riparian corridors are crucial for sustaining native biodiversity within the arid Colorado Plateau region. Vegetation and wildlife habitat along the Walnut Creek corridor have been greatly impacted by upstream dams and water diversion, and species are at risk of being lost from the monument. Climate change is likely to exacerbate these impacts. Monitoring information is needed to develop mitigation strategies with upstream land managers.	
Natural Landscape and Setting	Air quality monitoring and special studies	М	To assess the presence of air pollutants and the damage they may be causing to vegetation.	
Archeological Resources, Natural Landscape and Setting, and Historic Resources	Tribal/ethnographic studies	М	Ethnographic research is essential to preserve, manage, and interpret cultural and natural resources in an effective, culturally informed manner.	
Natural Landscape and Setting	Mexican spotted owl data	L	The entire monument is designated as critical habitat for the Mexican spotted owl, a threatened species. Monitoring information is required under the Mexican Spotted Owl Recovery Plan and is needed to support Endangered Species Act consultations for any NPS actions that could affect the Mexican spotted owl or its habitat. This species should also be examined in a climate change vulnerability assessment.	

Data Needs – Where Information Is Needed Before Decisions Can Be Made			
Related to a FRV or OIRV?	Data and GIS Needs	Priority (H, M, L)	Notes
Historic Resources	Energy use data for buildings	L	Energy use data for each building would help with analysis of energy use, calculation of carbon footprint, and achievement of sustainability goals.
Archeological Resources and Natural Landscape and Setting	Light detection and ranging (LiDAR) needed for development of base data	L	Remote sensing data are needed to establish baseline geographic and topographic information for the park. LiDAR would be used to provide a benchmark for climate change effects in the park and for identification and monitoring of archeological sites and other significant natural and cultural resources.

Planning Needs – Where A Decision-making Process Is Needed			
Related to a FRV or OIRV?	Planning Needs	Priority (H, M, L)	Notes, Including which Planning Need This Data Need Relates To
	Entrance road planning	Н	Planning is needed to clarify responsibilities about management of the entrance road from the US Forest Service.
	Acquisition of inholding	Н	Planning is needed to acquire a 237-acre private inholding that contains the national register-listed Santa Fe Dam and numerous cliff dwellings and petroglyph sites.
Archeological Resources and Natural Landscape and Setting	Fire management plan amendment	Н	An updated fire management plan is needed to incorporate a variety of changing conditions, including different fuel loads and expanding vegetation types, climate change, new data and science to support management regimes, and changes in fire management on adjacent lands. An update is critical to protect and prevent future degradation of natural, archeological, and other cultural resources, and would address complex, interrelated issues.
Archeological Resources, Natural Landscape and Setting, and Historic Resources	Comprehensive interpretive plan and long-range interpretive plan (update)	Н	An updated comprehensive interpretive plan / long-range interpretive plan is required to address new technology, observed and anticipated climate change impacts, improve relevancy for future audiences, enhance opportunities for youth engagement, and tie interpretive goals and programming to foundation outcomes for the three Flagstaff Area National Monuments. Partnership opportunities with the public, tribes, Flagstaff schools, Northern Arizona University, and other agencies would be a key component planning effort.
Natural Landscape and Setting, and Historic Resources	Environmental assessment and other compliance for new visitor contact facility and adaptive reuse of existing structure	Н	A new visitor contact facility is called for in the park's general management plan and funding may be available in fiscal year 2019. Required compliance, including documentation of the current Mission 66 portion of the visitor contact facility to be removed, must be completed.

Planning Needs – Where A Decision-making Process Is Needed				
Related to a FRV or OIRV?	Planning Needs	Priority (H, M, L)	Notes, Including which Planning Need This Data Need Relates To	
Archeological Resources, Natural Landscape and Setting, and Historic Resources	Visitor use management plan	Н	A plan is needed to address visitor use and resource protection goals related to visitor impacts. The plan would address who is visiting, expectations, new audiences, and relevancy for the next generation; the plan would include addressing safety concerns for bicycles and vehicles and providing interpretive opportunities for large groups.	
Archeological Resources, Natural Landscape and Setting, and Historic Resources	Resource stewardship strategy (update from 2001)	М	The National Park Service currently does not have a comprehensive condition assessment or long-term management strategy for cultural and natural resources within the monument.	
Archeological Resources, Natural Landscape and Setting, and Historic Resources	Climate change adaptation plan	М	Outcomes from this effort could be integrated in park planning and management to bring appropriate climate change adaptation into those documents (fire management plan, resource stewardship strategy, visitor use management plan, etc.). This planning process would allow the national monument to explore the range of climate futures that are plausible based on the latest modeled projection and to identify the associated impacts and management implications.	
Historic Resources	Complete cultural landscape report for Headquarters Area Historic District	М	Per "NPS-28: Cultural Resource Management Guideline" and the National Historic Preservation Act, a cultural landscape report needs to be completed for the Headquarters Area Historic District to provide landscape treatment guidance.	
Archeological Resources	Preservation treatment and management plan	М	This plan would identify resource impacts and prioritize efforts to preserve and protect archeological sites in frontcountry vs. backcountry.	
Archeological Resources	Collections management plan	L	Since the last plan in 1994, the collections have quadrupled in size, made numerous moves, and since 2011 reside primarily in a private institution (the Museum of Northern Arizona). This planning document is required under the Checklist for the Protection and Preservation of Museum Collections because it records the current state of a museum program and recommends actions needed for programmatic growth and improvement in all areas including security, fire protection, and environmental conditions.	
Historic Resources	Park asset management plan	L	The current park asset management plan was last updated in 2009. A revised plan would ensure that an updated strategy and roadmap is available to efficiently allocate limited resources to the highest priority assets.	
Archeological Resources	Archeological overview and assessment	L	An update to the 1986 archeological surveys is needed to reflect changed conditions, improved technology, and discovery of new sites.	

### **Part 3: Contributors**

## **Walnut Canyon National Monument**

Lisa Baldwin, Archeologist

Kayci Cook Collins, Superintendent

Kat Eisenman, Administrative Assistant

Gwenn Gallenstein, Museum Curator

Mike Haubert, Law Enforcement Ranger

Michael Monk Jones, GIS Specialist

Joshua Kleinman, Compliance Program Manager

Lisa Leap, Chief of Resources

Hank Mallery, Interpretive Ranger

Janet Phillips, Administrative Officer

John Portillo, Chief Ranger

Holly Richards, Interpretive Ranger

Angela Saner, Facility Management Systems Specialist

Don Sharlow, Facility Manager

Cecilia Shields, Chief of Interpretation

Matt Snider, Trails Maintenance Worker

Caleb Waters, Maintenance Supervisor

Paul Whitefield, Natural Resource Specialist

## **Friends of Flagstaff Monuments Representatives**

Bern Carey

Pamela Foti

Carl Taylor

Kim Watson

## **NPS Intermountain Region**

Liza Ermeling, Landscape Architect

Art Hutchinson, Chief of Planning

#### Other NPS Staff

Christine Bruins, Community Planner, Denver Service Center, Planning Division

Tabitha Carver-Roberts, Contract Editor, Denver Service Center, Planning Division

Rebecca Corning, Contract Librarian, Denver Service Center, Planning Division

Pam Holtman, Quality Assurance Coordinator, Washington Support Office, Park Planning and Special Studies

Wanda Gray Lafferty, Contract Editor, Denver Service Center, Planning Division

John Paul Jones, Visual Information Specialist, Denver Service Center, Planning Division

Laura Pernice, GIS Specialist, Denver Service Center, Planning Division

Larissa Read, Project Manager, Denver Service Center, Planning Division

Nancy Shock, Foundation Coordinator, Denver Service Center, Planning Division

## **Appendixes**

## **Appendix A: Presidential Proclamation and Legislative Acts** for Walnut Canyon National Monument

#### PROCLAMATIONS, 1915.

1761

BY THE PRESIDENT OF THE UNITED STATES OF AMERICA

November 30, 1915.

#### A PROCLAMATION

WHEREAS, certain prehistoric ruins of ancient cliff dwellings National Monument, situated upon public lands of the United States, and located in what Arts. Presented. is commonly known as Walaut Canyon, about eight miles southeast of the city of Flagstaff, Arizona, are of great ethnologic, scientific, and educational interest, and it appears that the public interests would be promoted by reserving these relies of a vanished people, with as much land as may be necessary for the proper protection thereof, as a National Mounment;

Now, therefore, I, WOODROW WILSON, President of the United Armons, States of America, by virtue of the power in me vested by section vol. 34, p. 25.

two of the Act of Congress approved June 8, 1906, entitled "An Act for the Preservation of American Antiquities" do proclaim that there are hereby reserved from an appropriation and was at all bands and the second section of the property of the process of all bands are not all bands and the second section of the process are hereby reserved from appropriation and use of all kinds under all of the public land laws, subject to all prior valid adverse claims, and set aside as the Walnut Canyon National Monument, all those certain tracts of land, in the State of Arizona, more particularly described as follows, to-wit;

The southwest quarter of section twenty-five, the south half of section twenty-six, the north half of section thirty-five, and the northwest quarter of section thirty-six, township twenty-one north, range eight east, Gila and Salt River Meridian, as shown upon the

diagram hereto attached and made a part of this proclamation.

The reservation made by this proclamation is not intended to press prevent the use of the lands for forest purposes under the proclamation establishing the Coconino National Forest, but the two reservations shall both be effective on the land withdrawn, but the National Monument hereby established shall be the dominant reservation, and any use of the land which interferes with its preservation or protection as a National Monument is hereby forbidden.

Warning is hereby given to all unauthorized persons not to appro- ment, etc. priate, injure, remove, or destroy, any feature of this National Monu-ment, or to locate or settle on any of the lands reserved by this proclamation.

In WITNESS WHEREOF, I have hereunto set my hand and caused the seal of the United States to be affixed.

Done at the City of Washington this thirtieth day of November in the year of our Lord one thousand nine hundred and [SEAL.] fifteen, and of the independence of the United States the one hundred and fortieth.

WOODROW WILSON

By the President, ROBERT LANSING Secretary of State.

Description.

Coconino National

2469

53 STAT.]

EXCLUDING CERTAIN LANDS FROM THE COCONINO NATIONAL FOREST AND ADDING THEM TO THE WALNUT CANYON NATIONAL MONU-MENT-ARIZONA

BY THE PRESIDENT OF THE UNITED STATES OF AMERICA

September 24, 1938 [No. 2300]

Coconino National Forest, Ariz. Preamble, 39 Stat. 1761.

#### A PROCLAMATION

WHEREAS the hereinafter-described lands comprising a part of the Coconino National Forest, in the State of Arizona, are adjacent to the Walnut Canyon National Monument, established by proclamation dated November 30, 1915; and

WHEREAS such lands have situated thereon various objects of historic and scientific interest, and are also required for the proper care and management of the objects of historic and scientific interest now being protected by the said monument:

NOW, THEREFORE, I, FRANKLIN D. ROOSEVELT, President of the United States of America, under and by virtue of the authority vested in me by section 1 of the act of June 4, 1897, 30 Stat. 11, 34, 36 (U. S. C., title 16, sec. 473), and section 2 of the act of June 8, 1906, c. 3060, 34 Stat. 225 (U. S. C., title 16, sec. 431), do proclaim that, subject to all valid existing rights, the followingdescribed lands in the State of Arizona are hereby excluded from the said Coconino National Forest and are hereby added to and made a part of the said Walnut Canyon National Monument:

Certain lands ex-cluded from, added to Walnut Canyon Na-tional Monument, 30 Stat. 36.

16 U.S. C. § 473. 34 Stat. 225. 16 U. S. C. § 431.

Gila and Salt River Meridian-Arizona

T. 21 N., R. 8 E., sec. 26, SE¼NE¼, lot 3, S½NW¼, sec. 36, NE¼, N½S½, SE½SE¼;
T. 21 N., R. 9 E., sec. 31, W½NE¼, E½NW¼, NE½SW¼ and lots 1 to 5, inclusive, containing 913.16 acres.

Warning is hereby expressly given to all unauthorized persons not

to appropriate, injure, destroy, or remove any feature of this monument and not to locate or settle upon any of the lands thereof.

The Director of the National Park Service, under the direction of the Secretary of the Interior, shall have the supervision, management, and control of the monument as provided in the act of Congress entitled "An act to establish a National Park Service, and for other purposes," approved August 25, 1916, 39 Stat. 535 (U. S. C., title 16, secs. 1 and 2), and acts supplementary thereto or amendatory thereof.

IN WITNESS WHEREOF I have hereunto set my hand and caused

the seal of the United States to be affixed.

DONE at the City of Washington this 24" day of September in the year of our Lord nineteen hundred and thirty-eight, SEAL

and of the Independence of the United States of America the one hundred and sixty-third.

FRANKLIN D ROOSEVELT

By the President: CORDELL HULL Secretary of State. Description.

Warning against un-authorized acts.

Supervision.

39 Stat. 535. 16 U. S. C. §§ 1, 2.

UNITED STATES DEPARTMENT OF THE INTERIOR

CODE OF FEDERAL REGULATIONS TITLE 41 -- PUBLIC LANDS: INTERIOR

Chapter I .- Dureau of Land Management

Appendix -- Public Land Orders

Public Land Order 1269

(Arizona 07289)

ARIZONA

WITHDRAWING PUBLIC LANDS AS A MATERIAL SITE AND FOR THE GONSTRUCTION OF AN APPROACH ROAD IN CONNECTION WITH THE WALNUT CANYON NATIONAL MOMUMENT

By virtue of the authority vested in the President and pursuant to Executive Order No. 10355 of May 26, 1952, it is ordered as follows:

Subject to valid existing rights, the hereinafter described pubile lands in Arizona are hereby withdrawn from all forms of appropriation under the public-land laws, including the mining and mineralleasing laws, and reserved for use of the Department of the interior for the following purposes:

a. As a source of materials for road construction for the Walnut Canyon National Honoment Approach road:

Gile and Salt River Meridian

T. 21 N., R. 8 W.

mec. 23, EtSEENEE

sec. 24, HISHENNE

The tracts described contain 40 acres.

b. For the location of a right-of-way for the proposed Walnut Conyon National Monument approach road:

A strip of land 500 feet on either side of the centerline of the Walnut Canyon National Monument approach road through the following legal sub-divisions:

Gila and Salt River Meridian

Cocomino National Forest

T. 21 N., R. B E.,

wee. 14, ENNUE, WENEE, SEE, HEESWE

sec. 13, Wasut .

sec. 23. NEWNEY

sec. 24, SWt, WINWE, SEENWE

sec. 25. NW

The areas described aggregate 330 scres.

This order shall take precedence over but not otherwise affect the existing reservation of the lands for national forest purposes.

## SEC. 208. WALNUT CANYON NATIONAL MONUMENT BOUNDARY 16 USC 431 not MODIFICATION.

(a) Purpose.—The purpose of this section is to modify the boundaries of the Walnut Canyon National Monument (hereafter in this section referred to as the "national monument") to improve management of the national monument and associated resources.

(b) Boundary Modification.—Effective on the date of enactment of this Act, the boundaries of the national monument shall be modified as depicted on the map entitled "Boundary Proposal—Walnut Canyon National Monument, Coconino County, Arizona", numbered 360/80,010, and dated September 1994. Such map shall be on file and available for public inspection in the offices of the Director of the National Park Service, Department of the Interior. The Secretary of the Interior, in consultation with the Secretary of Agriculture, is authorized to make technical and clerical corrections to such map.

(c) Acquisition and Transfer of Property.—The Secretary of the Interior is authorized to acquire lands and interest in lands within the national monument, by donation, purchase with donated or apprepriated funds, or exchange. Federal property within the boundaries of the national monument (as modified by this section) is hereby transferred to the administrative jurisdiction of the Secretary of the Interior for management as part of the national monument. Federal property excluded from the monument pursuant to the boundary modification under subsection (b) is hereby transferred to the administrative jurisdiction of the Secretary of Agriculture to be managed as a part of the Coconino National Forest.

culture to be managed as a part of the Coconino National Forest.

(d) ADMINISTRATION.—The Secretary of the Interior, acting through the Director of the National Park Service, shall manage the national monument in accordance with this title and the provisions of Iaw generally applicable to units of the National Park Service, including "An Act to establish a National Park Service,

(e) AUTHORIZATION OF APPROPRIATIONS.—There are hereby authorized to be appropriated such sums as may be necessary to carry out this section.

## **Appendix B: Inventory of Administrative Commitments**

Name	Agreement Type	Start Date / Expiration Date	Stakeholders	Purpose	Notes
Agreements Listed Below Apply to All Flagstaff Area National Monuments					
Law Enforcement Agreements between USFS and NPS	Memorandum of understanding (MOU)	11/22/2011 – 10/31/2016	USFS and NPS	National, regional, and local agreements exist that allow law enforcement operations on each other's lands.	MOU for NPS sites within AZ, TX, NM, OK, and in the southwestern region of USFS, law enforcement and investigations.
MOU with Coconino County Sheriff's Department	MOU	5/12/2011 – 5/12/2016	Coconino County Sheriff's Department	Outlines areas of responsibility within the national monument and provides for deputizing NPS park rangers through the Coconino County Sheriff's Department. This MOU authorizes park protection staff to enforce state laws and use state criminal justice system.	MOU renewable every five years.
Interpretive Partnership	USFS interagency agreement	5/15/2014 – 9/30/2014	USFS and NPS	This partnership, which has been in operation for several years, coordinates interpretive activities on NPS and USFS lands and encourages consistent messages through shared staffing.	
MOU with Museum of Northern Arizona	MOU	6/2011 – 6/2021 (renewable upon expiration)		Provides storage space for collections and office space for the Flagstaff area monument's curator in exchange for 15% of the curator's time.	Allows the museum to store and care for various artifacts from the three Flagstaff Area Monuments, while retaining NPS ownership of the collection.
Cooperative Agreement Western National Parks Association (WNPA)	Cooperative agreement			Allows WNPA to operate a bookstore in each of the Flagstaff area monuments and headquarters, with support provided to NPS from those sales.	Agreement is regionwide for all parks that have WNPA as their cooperating association. Regional director is signatory to the agreement.

Name	Agreement Type	Start Date / Expiration Date	Stakeholders	Purpose	Notes
Friends of Flagstaff Area National Monuments (FOM)	Friends group agreement	1/6/2011 – 1/6/2016	FOM board members	FOM is the primary nonprofit support organization—to raise community awareness, raise funds for approved projects, support events and activities.	
Fire Agreements with Grand Canyon National Park / Coconino National Forest and Summit Fire Department	Intra-agency annual work plan / Grand Canyon National Park	4/4/2014 – Five years	USFS, Summit Fire Department, Grand Canyon National Park, park neighbors	Agreements provide for structural (Summit) and wildland fire suppression (Grand Canyon National Park, USFS) and emergency medical response (Summit).	*National master interagency agreement on general terms and conditions for implementing service first interagency agreements.
	Interagency USFS annual operating plan	4/4/2014 – Annual			
	Interagency for wildland firefighting	5/6/2010 – Five years			
	Service 1st*	2/22/2012 – Five years			
Cooperative Law Enforcement Agreement between NPS / Flagstaff Area National Monuments and City of Flagstaff	Cooperative agreement number P12AC10702	10/1/2012 – 8/31/2017	NPS, City of Flagstaff Police Department	Provides dispatch services for enforcing laws and officer safety.	Five-year cooperative agreement with City of Flagstaff.
Information Technology Agreement with Grand Canyon National Park	Shared services agreement	Annual per fiscal year	Park employees	Agreement provides funding to Grand Canyon National Park for information technology support and services to the Flagstaff area monuments.	Agreement is renewed annually; costs are based on number of computers.

Name	Agreement Type	Start Date / Expiration Date	Stakeholders	Purpose	Notes		
Agreements Li	Agreements Listed Below Apply to Only Walnut Canyon National Monument						
MOU for Lake Mary - Walnut Creek Watershed	MOU and charter	MOU signed 12/2012; charter signed 12/2012 – 12/2022	City of Flagstaff (mayor), USFS Coconino National Forest (forest supervisor), Flagstaff Area National Monuments (superintendent)	The parties agree to meet the objectives identified in the stipulation by identifying best management practices and evaluating methods that would increase flood flows through Walnut Canyon National Monument.	As part of the stipulation, the City of Flagstaff made a one-time contribution of \$100,000 to a trust account that may be used to fund studies that identify best management practices and that evaluate methods that may increase the likelihood of flood flows in Walnut Canyon National Monument.		
William Wells Special Use Permit	Special use permit	1/1/1997 – 12/31/1998	William Wells, NPS, USFS, City of Flagstaff Water	Allows permittee to operate and maintain a waterline across the northwest corner of Walnut Canyon National Monument in connection with grazing operations; the waterline runs across the monument just inside the northwest corner, then follows FS303 on the north side to water storage tanks on the ranch north of the monument.	Originally established as a special use permit, the proper permitting instrument to continue this use may be a right-of- way.		

## Appendix C: Tribes Traditionally Associated with Walnut Canyon National Monument

#### Fort McDowell Yavapai Nation

PO Box 17779

Fountain Hills, AZ 85268

#### Havasupai Tribe

PO Box 10

Supai, AZ 86435

#### Hopi Tribe of Arizona

PO Box 123

Kykotsmovi, AZ 86039

#### Hualapai Indian Tribe

PO Box 179

Peach Springs, AZ 86434

#### **Kaibab Band of Paiute Indians**

HC 65, Box 2

Fredonia, AZ 86022

#### Navajo Nation

PO Box 7440

Window Rock, AZ 86515

#### San Carlos Apache Tribe of Arizona

PO Box 0

San Carlos, AZ 85550

#### San Juan Southern Paiute Tribe of Arizona

PO Box 1989

Tuba City, AZ 86045

#### Tonto Apache Tribe of Arizona

Tonto Reservation #30

Payson, AZ 85541

#### White Mountain Apache Tribe

PO Box 700

Whiteriver, AZ 85941

#### Yavapai-Apache Nation

2400 West Datsi Street

Camp Verde, AZ 86322

#### Yavapai-Prescott Indian Tribe


530 East Merritt


Prescott, AZ 86301-2038

#### Zuni Tribe of the Zuni Reservation

PO Box 339

Zuni, NM 87327-0339





## Intermountain Region Foundation Document Recommendation Walnut Canyon National Monument

May 2015

This Foundation Document has been prepared as a collaborative effort between park and regional staff and is recommended for approval by the Intermountain Regional Director.

RECOMMENDED

Kayci Cook Collins, Superintendent, Walnut Canyon National Monument

Date

APPROVED

Sue E. Masica, Regional Director, Intermountain Region

Date





As the nation's principal conservation agency, the Department of the Interior has responsibility for most of our nationally owned public lands and natural resources. This includes fostering sound use of our land and water resources; protecting our fish, wildlife, and biological diversity; preserving the environmental and cultural values of our national parks and historic places; and providing for the enjoyment of life through outdoor recreation. The department assesses our energy and mineral resources and works to ensure that their development is in the best interests of all our people by encouraging stewardship and citizen participation in their care. The department also has a major responsibility for American Indian reservation communities and for people who live in island territories under U.S. administration.

WACA 360/128170 May 2015

## **Foundation Document • Walnut Canyon National Monument**

