



Welcome to the Land of Giants

Rising from 1,300 feet (396 m) to 14,494 feet (4,418 m), the highest elevation in the lower 48 states, Sequoia and Kings Canyon National Parks protect a spectacular elevational range. Dramatic shifts from warm foothills to cool forests to the cold High Sierra can be found here.

The extremely varied conditions in the parks make it home to a wide diversity of plants and animals. The parks encompass steep roads, trails that climb mountains, and cold rivers that plunge down from epic heights. This is not one, but two national parks—Sequoia and Kings Canyon—managed by the National Park Service as one unit.

Look for evidence of past fires and storms. The 2021 KNP Complex Fire burned along much of the Generals Highway. Record-breaking precipitation in winter 2022-2023 fell on burned slopes that had been cleared of vegetation. The resulting mudslides caused significant damage to park highways and roads.

Crews continue to work on repairs in 2024. Road construction is likely to cause driving delays through the spring. In addition, some roads are still closed for the winter season. Please have patience as the parks work to safely maintain roads and continue recovery from past damage.

Find a Visitor Center			
Visitor Center	Park Area	Until May 24	
Foothills Visitor Center	Foothills	9 am to 4:30 pm	
Giant Forest Museum	Giant Forest	9 am to 4:30 pm	
Kings Canyon Visitor Center	Grant Grove	9 am to 4:30 pm	

See page 8 for Generals Highway construction information.

Getting Around the Parks

Drive Distances and Times					
	Foothills Visitor Center	Grant Grove Village	General Sherman Tree	Giant Forest Museum	Travel times can be longer
Foothills Visitor Center		26 mi (42 km) or 87 mi (139 km)* 50 min – 120 min	18 mi (28 km) 70 minutes	16 mi (25 km) 60 minutes	than noted in this chart due to Generals Highway construction (see page 8) or when chain requirements are in effect due to snow or ice (see page 8).
Grant Grove Village	26 mi (42 km) or 87 mi (139 km)* 50 min – 120 min		29 mi (47 km) 60 minutes	31 mi (49 km) 65 minutes	
General Sherman Tree	18 mi (28 km) 70 minutes	29 mi (47 km) 60 minutes		2 mi (3.5 km) 10 minutes	
Giant Forest Museum	16 mi (25 km) 60 minutes	31 mi (49 km) 65 minutes	2 mi (3.5 km) 10 minutes		

^{*} Via Routes 180, 63, 216 and 198 when Generals Highway is closed due to construction (see page 8) or snow.

Table of Contents

Visitor Center Hours 1
Drive Times 1
Vehicle Length Restrictions 1
Services and Facilities 2

Campgrounds 2
Experience Wilderness 3
Sequoia National Forest 3
Maps 4–5

Ranger Recommendations 4–5
Safety and Regulations 6
Accessibility in the Parks 6
Información en Español 7

vww.nps.gov/

Current Conditions

www.nps.gov/seki/planyourvisit/conditions.htm

Important Information

Free Public Wi-Fi

Foothills Visitor Center Kings Canyon Visitor Center

EMERGENCY — **DIAL** 911

Emergency calls can be made on any cellular network, even if you do not have service for regular calls.

Gasoline and Charging Stations

There is no gas or charging station available in the parks. Gas may be available in Sequoia National Forest. Call ahead of time to check: Hume Lake (559) 305-7770 or Stony Creek Lodge (877) 828-1440.

Road Closures (subject to change)

- Moro Rock/Crescent Meadow Road is closed until snow melts off
- Panoramic Point Road
- Highway 180 into Cedar Grove
- Mineral King Road
- Redwood Mountain Road
- Crystal Cave Road

Vehicle Emergencies and Towing

The parks do not tow or repair vehicles. If you are blocking traffic, call 911 or contact the emergency communications center at (559) 565-3341, ext. 9.

Vehicle Length Restrictions

and Recommendations		
Road	Length Limit	
Generals Highway: Foothills Visitor Center to Potwisha Campground	24 feet¹ 7.3 m	
Generals Highway: Potwisha Campground to Giant Forest	22 feet¹ 6.7 m	
Moro Rock / Crescent Meadow Road	22 feet² 6.7 m	

 ${}^{1}Recommendation, {}^{2}Restriction \ (longer \ vehicles \ not \ allowed)$

Parking in Giant Forest 8
Highway Construction 8
Driving in Snow 8
Sequoia Parks Conservancy 8

Welcome! Ask for printed information in other languages.

¡Bienvenido! Solicite información impresa en español.

Bienvenue! Demandez des informations imprimées en français.

Wilkommen! Fordern Sie gedruckte Informationen in deutscher Sprache an.

Benvenuti! Richiedi informazioni stampate in italiano.

Sequoia and Kings Canyon National Parks (559) 565-3341

Mailing Address

Sequoia and Kings Canyon NPs 47050 Generals Highway Three Rivers, CA 93271

E-mail

seki_information@nps.gov

Web

nps.gov/seki

Free Public Wi-Fi **Foothills Visitor Center** Kings Canyon Visitor Center



Emergency - Dial 911

Park Fees

Pay your entrance fee at park entrance stations. Annual and lifetime passes cover this fee. Pass and photo ID are required for access.

7-day Passes

Single Vehicle	\$35
Motorcycle	\$30
Individual	

Sequoia and Kings Canyon Pass

Annual Pass. (access only to Sequoia and Kings Canyon NPs)

Interagency Annual and Lifetime Passes

Annual Pass\$80
Lifetime Senior Pass \$80 (for US Residents / Citizens aged 62+)
Annual Senior Pass\$20 (for US Residents / Citizens aged 62+)
Annual Military PassFree (for active-duty military and dependents)
Lifetime Military PassFree (for Gold Star family members or veterans)
Access Pass Free (for people with permanent disabilities)

Other Passes Honored

Golden Age, Golden Access, Volunteer, and 4th Grade (Every Kid Outdoors)

The Fees You Pay Make a Difference!

The parks use these funds for projects that protect and improve visitor services such as:

- Maintaining campgrounds Educating students
- Improving accessibility
- Fare-free Sequoia Shuttle



Services and Facilities

Sequoia National Park

Foothills

Foothills Visitor Center

- Park Store (SPC)
- Free public Wi-Fi
- Picnic area nearby



Giant Forest

Giant Forest Museum

- Park Store (SPC)
- Self-issue wilderness permits











Check visitor centers for schedules.

Services are subject to change based on conditions

Lodgepole Village

Village Shops

Wuksachi

Wuksachi Lodge

Lobby open 24 hours

Wuksachi Lodge's

• Gift shop: 8 am to 5 pm

Open to the public

Peaks Restaurant & Pizza Kitchen

Bar open for lunch & dinner

To inquire about lodging availability,

SPC = Sequoia Parks Conservancy

call (559) 625-7700 or visit

www.visitsequoia.com/lodging

Breakfast: 7 am to 10 am

Lunch: 11:30 am to 3 pm

Dinner: 5 pm to 10 pm

- Market and gift shop: through May 9, 10 am to 5 pm; starting May 10, 9 am to 6 pm.
- Lodgepole Grill (tentatively opens May 10): 9 am to 6 pm







• Park Store (SPC)

• Free public Wi-Fi



Kings Canyon

National Park

Grant Grove Village

Kings Canyon Visitor Center

• Self-issue wilderness permits



Village Shops

- Market: 9 am to 5 pm
 - Gift shop (some weekends): hours vary
 - Post office: weekdays, 9 am to 12 pm and 1 pm to 4 pm











- Breakfast: 7 am to 10 am
- Lunch: 11:30 am to 3 pm
- Dinner: 4 pm to 8 pm



John Muir Lodge Lobby open 24 hours



▲ Camping

Reservations are required except for 20 sites at Azalea Campground that are first-come, first-served until May 8. Campsites hold up to six people and each site has a picnic table, fire ring with grill, and a metal food storage box. Check-in and checkout are at noon.

Campsite Fee

\$32 per night



Make a reservation (877) 444-6777

(877) 833-6777 TDD Customer Service: (888) 448-1474



Install the

Recreation.gov app www.recreation.gov/mobile-app

Camping Information

Open campgrounds have flush toilets.

Quiet Hours (No Generator Use) Quiet hours are 10 pm to 6 am.

Dump Stations

Potwisha Campground, year-round Lodgepole Campground, opens May 22)

Campfires must be out cold before you leave your campsite.

Roadside Camping

Roadside camping is not permitted in the parks. Camp only in designated campground sites.

Propane and Fuel Canisters Please recycle fuel canisters at home.

No Shows

Sites that remain vacant by noon on the second day of a reservation may be released for new reservations.

Kings Canyon National Park Campground Options

Campground Status

Azalea

Potwisha

Until May 8: 20 firstcome, first-served sites. May 8 - May 21: 20 reservable sites. Campsites are not cleared of snow.

Payment for first-come, first-served sites at Azalea is through the Recreation.gov app. Download the app before arrival. Payment can be made when no internet connection is available.

Open May 22: Crystal Springs and Sunset Campgrounds, and all sites at Azalea Campground.

Sequoia National Park **Campground Options**

Scheduled to open Lodgepole May 22

Open year-round


All other campgrounds are closed.

See map on pages 4-5 for campground

Campgrounds are subject to closure due to weather or natural events.

Experience Wilderness







Wilderness is untrammeled, natural, and undeveloped. Sequoia and Kings Canyon National Parks are 97% designated Wilderness. Magnificent glacial canyons, broad lake basins, lush meadows, and sheer granite peaks—hallmarks of the most rugged portion of the High Sierra—form the core of the largest expanse of contiguous wilderness in California, which is visited and valued by people from around the world. With a wilderness permit solitude is just a long hike away.



Wilderness Permits

Until May 24, all overnight wilderness permits are self-issued in-person at a self-issue permit station.

Due to winter storm damage in early 2023, access to some entry points to wilderness are different than past years.

Self-issue Wilderness Permitting Stations for Overnight Travel

Permits are available 24 hours a day at kiosks outside the stations below. Open hours are listed if assistance is needed.

Area	Permit Station	Open Hours if assistance is nee
Foothills	Wilderness Office Follow the path south of the visitor center to the Wilderness Office across the rear parking lot.	Variable from 8 am to 4 pm
Giant Forest/ Lodgepole	Giant Forest Museum	See page 1
Grant Grove	Kings Canyon Visitor Center	See page 1

Food Storage Storing all food in an animal resistant storage containe is highly

recommended. These containers weigh less than 3 pounds (1.3 kg), hold up to 5 days of food, and fit in a backpack. Rent containers at park visitor centers.

Rental Cost \$5 for three nights \$2 per additional night

Wilderness Safety

Water

Park waterways may contain bacteria, including Giardia. Properly filter or treat water before drinking.

Hypothermia

Hypothermia can occur yearround. Stay warm and eat snacks. Symptoms include shivering, exhaustion, confusion, memory loss, slurred speech, and fumbling hands. If symptoms appear, drink warm sugary drinks, and get into dry clothes, sleeping bags, or shelter.

Hiking at Altitude

Most trails in the parks are above 5,000 feet (1,524 m) in elevation. People unaccustomed to high altitudes may need to acclimate to low oxygen levels, which can cause shortness of breath and dehydration. Plan for a slow ascent and drink lots of water.

Leave a Detailed Itinerary

Create a detailed itinerary of your backpacking trip. Your itinerary should include your start date, time, name of trailhead, camping locations. and your estimated return date. Leave this itinerary with a trusted responsible person.

Emergency - Dial 911

Sequoia National Forest

Due to road damage from 2022-2023 winter storms, Mineral King and Cedar Grove access is

limited. Check with staff at an open permit station for the most current information.

Sequoia National Forest and Giant Sequoia National Monument have over 1.1 million acres (4,452 sq. km) of recreational opportunities. The forest offers 52 developed campgrounds, more than 1,147 miles (1,846 km) of trails, over 314,448 acres (1,273 sq. km) of wilderness, 222 miles (357 km) of Wild and Scenic Rivers, 2,617 rivers and streams, world-class whitewater rapids, 158 ponds and lakes, boating, fishing, biking, horseback riding, and more.

Services and Facilities

Seguoia National Forest, **Hume Lake District**

Office located in Dunlap, CA Open 8 am - 4:30 pm, Monday through Friday (559) 338-2251 or visit their website: https://www.fs.usda.gov/recarea/sequoi



Creek

Campgrounds Closed through May 9

recarea/?recid=79569

Landslide

- Big Meadows Stony Creek Hume Lake Upper Stony
- Princess Fir Group Cove Group Tenmile

Contact the Hume Lake Office.

Wilderness Camping

Dispersed Camping

Dispersed camping is available, but restrictions apply. Contact the Hume Lake Office of Sequoia National Forest for more information. Permits for portable stoves or fires are required and are available online at:

permit.preventwildfiresca.org

Montecito Seguoia Lodge (559) 565-3388 Closed through May 13

When open, this lodge has cabins, a restaurant, a hotel, and Wi-Fi

Hume Lake Village (559) 305-7770 Gas pumps are not always ope

Stony Creek Lodge (559) 565-3909 Closed through May 8

When open, this area has room

Call ahead before traveling here.

rentals, a market, and a gas station. **Boyden Cavern**

Boyden Cavern is closed until Highway 180 reopens in summer.

Highway 180

Highway 180 is closed past the Hume Lake Road junction. Walking, hiking, and biking are not allowed on closed California highways.





National Parks vs National Forests

campgrounds.

🖣 Sequoia and Kings Canyon National Parks Pets are not allowed on trails. Pets are allowed in developed Pets on a leash no longer than 6 feet (1.8 m) are allowed in

Collecting objects is not

parking lots, picnic areas, and 6 feet (1.8 m).

You may keep a few cones

Collecting artifacts such as

arrowheads, beads, or pottery

or rocks for personal use.

shards is prohibited.

Requoia National Forest

allowed in parks. This includes natural objects, such as pine Collect cones, rocks, plants, animals, Resources and cultural artifacts such as

Pets

Hunting

Not in the parks. You are responsible for understanding & complying with all applicable state, local, and federal firearms laws before

arrowheads, beads, or pottery

Only seasonally with a license. Call 559-243-4005 or

learn more online: wildlife.ca.gov/hunting Get over-snow-vehicle (OSV)

route information at

USFS Hume Lake Office in

Snowmobiling

Not allowed.

Wood cutting is prohibited, though campers may gather **Cutting Wood** downed wood when not in sequoia groves.

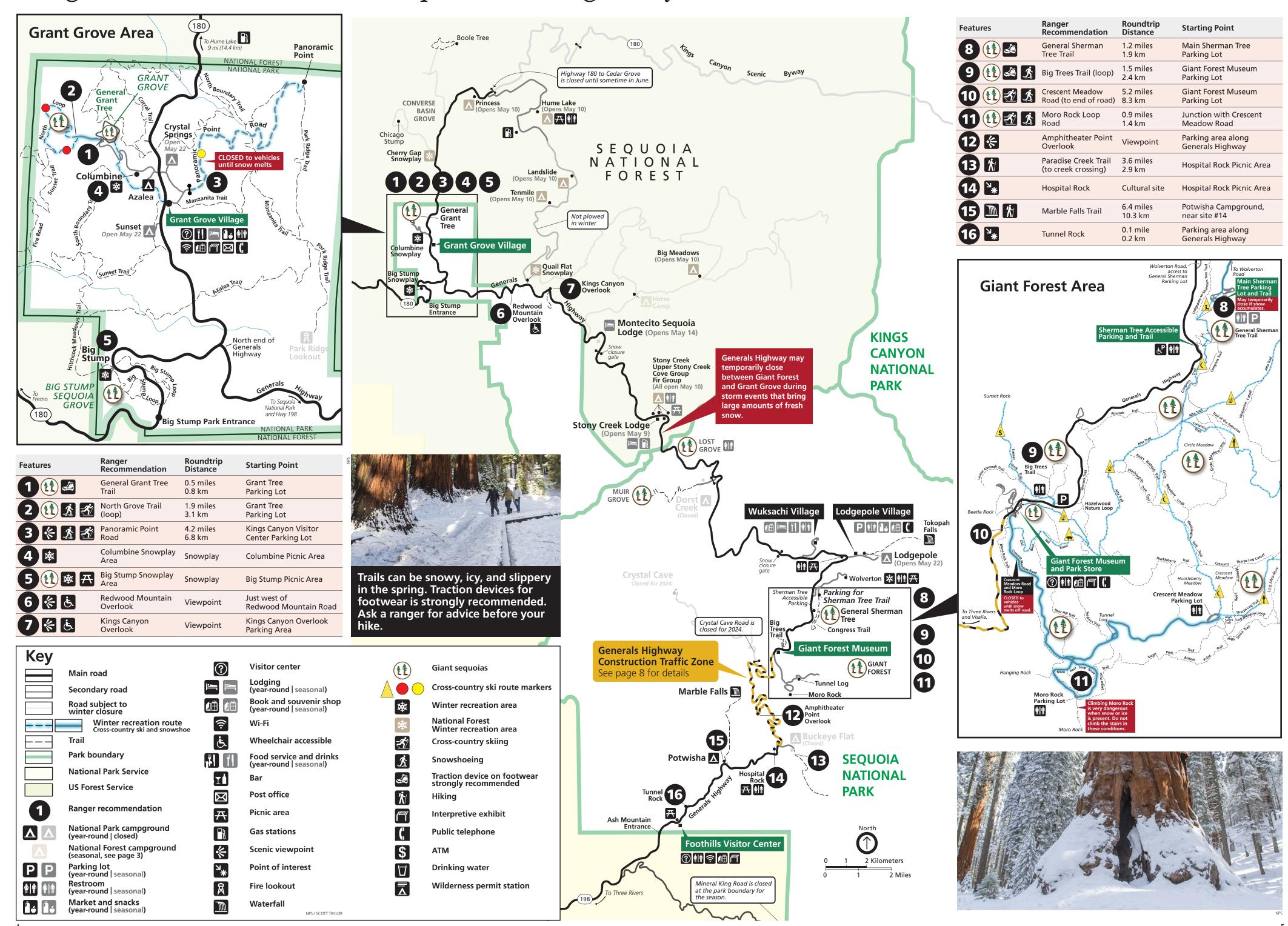
entering the parks.

Dunlap. Allowed. Please contact the nearest Forest Service office for guidance and a permit.

Not allowed within the parks. Restrictions apply. **Dispersed Car**

Camping

Ranger Recommendations for Sequoia and Kings Canyon National Parks



Keep Yourself and the Parks Safe



Snow Play Safety

- Slide feet first
- · Consider wearing a helmet
- Don't slide near rocks, trees, branches, or people
- After sliding, move out of the path of others coming after you
- Avoid hard-packed snow or ice. Speed and direction can become out of control.



River Safety

Drowning is the primary cause of death in the parks. Rivers present a great

danger due to their swift currents and slippery rocks. Do not leave children unattended.





while here. Weather conditions can change quickly and unexpectedly. If clouds are rolling in or precipitation starts falling, consider returning to the trailhead earlier than planned.



Drones

Launching, landing, or operating remotely piloted aircraft (such as model

airplanes, quadcopters, or drones) is



Be Mountain Ready

When away from your vehicle, it is important to be prepared. Carry multiple

layers of clothing, a warm hat, warm gloves, a rain jacket, and warm and waterproof footwear. Manage your clothing to avoid getting hot and sweaty while also not getting too cold. Wet clothes will not keep you warm – they often make you colder.

Firearms

Parks or to bring one into any federal

building. Hunting and trapping are

illegal in the parks.

It is illegal to discharge a

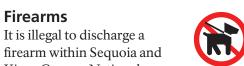
Kings Canyon National



Tree Hazards

Branches and trees may fall, whether dead or alive, and when there is no wind.

Keep eyes and ears open. Run if you hear cracks or snapping from roots, trunks, or branches. Don't linger under dead, cracked, or broken hanging branches or trees with rotten bases.



Pets

Pets are not permitted on any trails in the parks. Pets in designated areas must be

kept on a maximum 6-foot (1.8 m) leash at all times. Pick up and dispose of all pet waste. Do not leave pets unattended or in vehicles.

Keep Wildlife Wild

You Are in Black Bear Country

Even in winter bears can still be active, particularly in the foothills. Bears will grab unattended food and break into cars when food is visible. Bears have a keen sense of smell and are attracted to human food as well as hand sanitizer, cosmetics, toiletries, trash, cleaning supplies, and child safety seats. Bears that have had human food can become bold and persistent in attempts to obtain human food and may have to be killed. A fed bear is a dead bear. Food storage is the key to protecting humans and bears.



Wildlife Viewing Safety

Wildlife Viewing

Viewing wildlife is an amazing opportunity that comes with responsibility. Give animals room to move. Stay a minimum distance of 25 yards (23 m) from most wildlife and 50 yards (46 m) from predators like bears and mountain lions. In general, if a wild animal reacts to your presence, you are too close. Remember that wildlife are wild and can be unpredictable when they are disturbed or surprised. Use binoculars or a zoom lens from a safe distance and move back if an animal approaches you. Keep Wildlife Wild and observe from a safe distance.



Black Bears

If you see a black bear, don't let it approach you, your food, picnic area, or campsite. Wave your arms, make loud noises, and throw small rocks towards it. Keep a safe distance but be persistent. Report to the nearest ranger.

50 yards (46 m)

> 25 yards (23 m) is about two bus-lengths

Mountain Lions and Bobcats


These animals normally run away when seen. However, if you see one and it does not run away, follow these tips for a safe encounter:

- Do not run; running may trigger a pursuit.
- Pick up children.
- Try to appear as large as possible, do not crouch down.
- Hold your ground, or back away slowly, while facing the animal. If it acts aggressively, wave your
- hands, shout, and throw stones and sticks at it.
- If attacked, fight back!
- Report all sightings.

Food Storage

Metal food storage boxes are provided to properly store food and odorous items when not in use. Store all food, coolers, and anything with an odor, including flavored drinks. If a food storage box is unavailable, food items must be stored inside your car trunk or low in the vehicle, out of sight, and with all windows closed. Always keep a clean campsite and deposit all trash in dumpsters. While picnicking, never move away from coolers and tables when food is out. Stay within arm's length of food.





Accessibility: Parks for All



Accessibility Guide

Looking for information about accessibility accommodations for people with disabilities? Ask for a free Accessibility Guide at any park visitor center or download it online.

25 yards (23 m)



Assistive Listening Devices At Kings Canyon Visitor Center in Grant Grove, assistive listening

devices and audio description are available for the park film. Ask at the information desk for a receiver.



Braille Park Map Borrow a Braille version of the official park map at park visitor centers.

Outdoor exhibits along the Grant Tree Trail have Braille text and tactile features. Kings Canyon Visitor Center and Hospital Rock Picnic Area have tactile interpretive exhibits.



Borrow a Wheelchair Borrow a manual wheelchair at Kings Canyon Visitor Center

or at Giant Forest Museum. Be prepared to provide your address and phone number. Wheelchairs may be used anywhere in the parks but must be returned to where they were borrowed by closing time.

Exploring in the Digital Age

We have an app for that! Download these apps to help plan your visit, find the perfect hike, or reserve a campsite. Need Wi-Fi to download? Find free public Wi-Fi at Foothills and Kings Canyon Visitor Centers.

www.nps.gov/seki/planyourvisit/accessibility.htm



National Park Service (NPS) App Find maps, information, and

an events calendar on this app. Once downloaded, search for Sequoia and Kings Canyon National Parks and download content for offline use.



UniDescription App

This app translates the map of the parks into acoustic media, designed for people who are blind, visually impaired, print dyslexic, or who prefer learning through sound.



Recreation.gov App This app is your on-the-

go solution for making reservations or purchasing passes. Return to your favorite spot or find a new one by searching for the location that is right for you.

Bienvenido al país de los gigantes

A una altitud de 1,300 pies (396 m) a 14,494 pies (4,418 m), la mayor elevación en los 48 estados contiguos, estos parques protegen una espectacular cordillera elevada. Dentro de nuestros límites se encuentran impresionantes transiciones, desde las cálidas estribaciones hasta los bosques frescos y la fría High Sierra. En esos parques tienen su hogar diversas plantas y animales. que viven en condiciones extremadamente variadas. Los parques abarcan empinados caminos, senderos que trepan por las montañas y ríos que se desploman desde alturas épicas. En sus recorridos, busque evidencias de incendios y tormentas pasadas.

El incendio KNP ardió a lo largo de casi toda el Generals Highway en 2021; después, el invierno de 2022-2023 trajo una precipitación sin precedentes. La lluvia y la nieve que cayeron en las laderas quemadas causaron daños significativos a las carreteras y caminos del parque. Ahora hay cuadrillas trabajando en la reparación pero es probable que la construcción de caminos cause demoras en el tráfico durante todo el verano. Tenga paciencia mientras trabajamos para restablecer el acceso seguro a los parques.

Manténgase usted mismo y el parque a salvo



Jugando en la Nieve

Cuando estas en el trineo: Deslizar pies primero

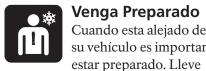
- Considere usar un casco No deslizar cerca de piedras,
- arboles, ramas, o gente • Después de deslizar, por favor despejar el camino para evitar los que siguen detrás.
- Evite nieve compacta o hielo. Puede perder control de su velocidad y dirección.



Armas de fuego

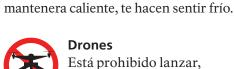
Es ilegal disparar armas de fuego en los parques, así como introducirlas

en cualquier edificio federal. Es ilegal cazar y atrapar animales en los parques.



Venga Preparado Cuando esta alejado de su vehículo es importante

varias capas de ropa, un gorro abrigado, guantes abrigados, una chaqueta impermeable y calzado abrigado e impermeable. Maneja tu ropa apropiadamente para evitar el calor y el sudor y al mismo tiempo no pasar demasiado frío. Ropa mojada no te



Está prohibido lanzar, aterrizar y operar aeronaves de piloto remoto, como modelos de avión, cuadricópteros y



Cambios de Clima Por favor de revisar el clima antes de venir a los parques y estar atento a

cambios en el clima cuando estes en el parque. El clima puede cambiar rápido e inesperadamente. Si se nubla o si empieza a llover, considere regresar al comienzo del sendero antes de lo planeado.



Mascotas

No se permiten mascotas en ningún sendero de los parques. Pueden tenerse

mascotas en las áreas designadas, con una correa de máximo 6 pies (1.8 m) en todo momento. Recoja y deseche todos los desechos de su mascota. No deje desatendidas sus mascotas ni adentro de vehículos que puedan sobrecalentarse fácilmente.



Peligros con los árboles Pueden caer ramas y

árboles, ya sea muertos o vivos, y cuando no

haya viento. Tenga los ojos abiertos y escuche con atención. Corra si escucha crujidos o chasquidos de raíces, troncos o ramas. No se entretenga debajo de ramas muertas, rajadas o rotas y colgantes, ni de árboles con la base podrida.



Seguridad en ríos El ahogamiento es la causa principal de muerte

en los parques. Los ríos

representan un gran peligro debido a las rápidas corrientes y a las rocas resbalosas. No deje desatendidos a los niños.

Almacenamiento de comida

Se le proporcionan cajas

metálicas para que guarde

adecuadamente los alimentos y

artículos que tengan olor cuando

no los esté usando. Guarde bien

todos los alimentos, las neveras

portátiles y cualquier cosa

bebidas saborizadas. Si no

con olor, incluso los asientos

de seguridad para niños y las

dispone de una caja para guardar

alimentos, debe guardarlos en el

maletero de su auto, o en la parte

vista y con las ventanas cerradas.

baja del vehículo, fuera de la

Mantenga siempre limpio el

campamento y deseche toda

la basura en los contenedores.

aleje de las neveras portátiles ni

brazo de distancia de la comida.

de las mesas cuando la comida

esté afuera. Manténgase a un

Cuando esté de picnic, no se

Conserve la fauna silvestre

drones.

Está en tierra de osos. Los osos se apoderan de la comida desatendida y entran a la fuerza en los autos donde ven alimento. Los osos tienen un refinado sentido del olfato y se sienten atraídos por la comida de los humanos, así como por el desinfectante de manos, los cosméticos, los artículos de tocador, la basura, los artículos de limpieza y los asientos de seguridad para niños. Los osos que han probado alimento humano pueden volverse agresivos y peligrosos, y tienen que ser sacrificados. Un oso alimentado es un oso muerto. Guardar los alimentos es la clave para proteger a humanos y osos.

Observación de la fauna y seguridad

Observar la fauna

Observar la fauna es una oportunidad maravillosa que implica responsabilidades. Dé espacio a los animales. La mejor forma de estar a salvo al observar la fauna es darles a los animales espacio para moverse. Manténgase a por lo menos 25 yardas (23 m) de distancia de la mayoría de los animales y a 50 yardas (46 m) de depredadores, como osos y pumas. En general, si un animal salvaje reacciona a su presencia, usted está demasiado cerca. Recuerde que los animales salvajes pueden ser impredecibles cuando se sienten perturbados o

sorprendidos. Use binoculares o una lente de zoom a una distancia prudente y retroceda si el animal se le acerca. Conserve la fauna silvestre y obsérvela desde una distancia prudente.

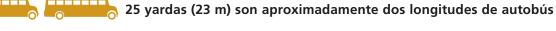
Los osos negros Si ve a un oso negro, no permita que se le acerque a usted, a su comida ni a su área de picnic o de campamento. Agite los brazos, haga ruidos fuertes y arroje piedras pequeñas en su dirección. Mantenga una distancia prudente, pero sea persistente.

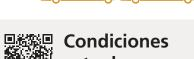
Los pumas y los gatos monteses normalmente corren cuando son

vistos. Sin embargo, si usted ve a un puma o un gato montés y éstos no corren, siga estos consejos para que el encuentro sea seguro:

- No corra; correr podría provocar una persecución.
- Recoja a sus niños.
- Trate de aparecer lo más grande posible; no se acuclille.
- Manténgase firme o retroceda lentamente, dándole la cara al
- Si el animal actúa agresivamente, agite los brazos, grite y arroje piedras o palos en su dirección. ¡Si lo ataca, defiéndase!
- Reporte todas las observaciones.









Guía de accesibilidad

actuales

Encuentre la guía de accesibilidad gratuita en cualquier centro de visitantes del parque o en

EMERGENCIAS: LLAME AL 911

Kings Canyon Visitor Center

Estado de las carreteras

Wi-Fi pública gratuita

Foothills Visitor Center

Información importante

(559) 565-3341, (oprima 1, después 1)

Normas viales

Gasolina

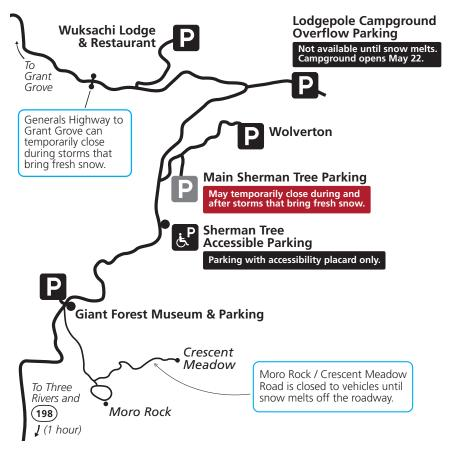
Dentro de los límites del parque no se dispone de gasolineras. Hay gasolina disponible dentro del Sequoia National

- Hume Lake (559) 305-7770
- Stony Creek Lodge (559) 565-3909

Cierre de carreteras

- Highway 180 a Cedar Grove
- · Mineral King Road • Moro Rock/Crescent Meadow Road (Cerrado cuando hay nieve)
- Crystal Cave Road
- Redwood Mountain Road

Parking in Giant Forest





Any storm in the mountains can bring fresh snow and ice to roadways and trails. Driving conditions in Giant Forest or Grant Grove can be very different than conditions on lower elevation roads.

Black ice is common when temperatures are above freezing during the day and below freezing at night. Drive slowly.

Whenever snow or ice is present on roadways, tire chain requirements can be in effect.

Chains can be purchased Chain Requirement Levels or rented from businesses in nearby towns.



Tire chains or traction devices must be installed on your vehicle, except...

if your vehicle has at least two snow-tread tires* on the drive wheels. Tire chains must still be carried in the vehicle in case they are needed.

Las cadenas para llantas o los dispositivos de tracción deben instalarse en su vehículo, excepto...

si su vehículo tiene al menos dos neumáticos para nieve en las ruedas motrices. Las cadenas para llantas tienen que estar adentro en el vehículo en caso de ser necesitadas.

Tire chains or traction devices must be installed on your vehicle, except...

if your vehicle is tread tires* on all four wheels. Tire chains must still be carried in the vehicle in case they are

Las cadenas para llantas o los dispositivos de tracción deben instalarse en su vehículo, excepto...

si su vehículo es AWD/4WD con neumáticos para nieve en las cuatro ruedas. Las cadenas para llantas tienen que estar adentro en el vehículo en caso de ser necesitadas.

Tire chains or traction devices must be installed on all vehicles. No exceptions.

Se deben instalar cadenas para llantas o dispositivos de tracción en todos los vehículos. Sin excepciones.

*Snow-tread tires say "MS," "M+S," "M/S," "mud and snow," or have an image of a snowflake inside a three-peaked mountain on the sidewall of the tire.



AWD/4WD with snow-

needed.

Be a Champion for Your Parks

Remember your visit with a purchase from one of the park **stores.** Park stores inside visitor centers offer books and other keepsakes such as postcards, magnets, and t-shirts. Every purchase makes Sequoia Parks Conservancy's work possible.

Park Store Locations

- Foothills Visitor Center
- Giant Forest Museum
- Kings Canyon Visitor Center
- Visitor Center at Lake Kaweah
- Or shop virtually store.sequoiaparksconservancy.org





Adventure awaits with Sequoia

to explore within our parks. Join

only thing missing is you!

Parks Conservancy. There is so much

guides on a nature walk, astronomy

program, or custom adventure. The

Become a Friend of Sequoia Parks Conservancy. When you become a Friend of Sequoia Parks Conservancy with a donation of \$35 or more, you support our many education, conservation, restoration, and preservation projects. As a Friend, you will stay connected through special programs, events, and offers throughout the year. You will also receive 15% off purchases at retail locations throughout Sequoia and Kings Canyon National Parks, through our online store, and in hundreds of parks and public lands throughout the country.

www.sequoiaparksconservancy.org/become-a-friend.htm

@SequoiaParksConservancy

Support SPC!

Sequoia Parks Conservancy (SPC)

is the official nonprofit partner

National Parks. Their mission is

to fund and enable projects and

programs that protect, preserve,

and provide access to the natural

and cultural resources of the parks.

www.sequoiaparksconservancy.org/support-a-program.html

to Sequoia and Kings Canyon









In order to complete important

Generals Highway Construction



safety repairs to Generals Highway, there will be road closures and

traffic delays tentatively scheduled to begin April 29. See the map below for the section of road affected.

April 29 – May 23 May 24-June 21* (subject to change) (subject to change) **Road Closure Times** Day(s) **Traffic Delays Only** Sunday No Closures Short traffic signal delays 8:30 am - 12 noon Monday 1 pm - 5:30 pm 8 am – 6 pm Up to 30-minute delays Tuesday – 8 am – 6 pm **Thursday** Short traffic signal delays before 8 am and after 6 pm 8:30 am – 12 noon **Friday** 1 pm – 5 pm Saturday Short traffic signal delays No Closures When closures are not in effect, traffic signals will cause short delays

* On Memorial Day weekend, May 24-27, there will only be short traffic signal delays.

