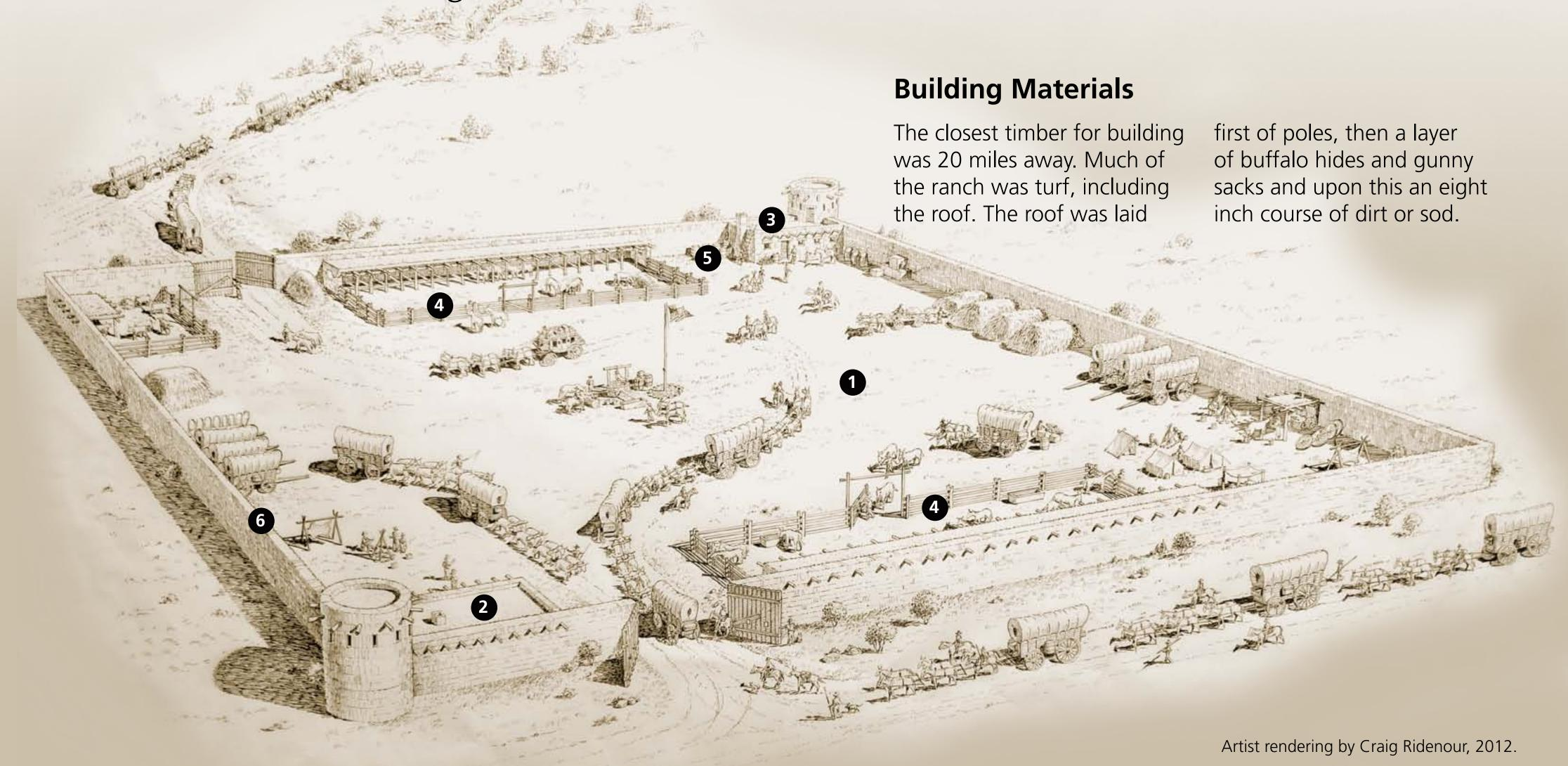


# The Ranch at Cimarron Crossing

The Santa Fe Trail passed by here bringing people and goods along the trading route. Just to the south, the river formed the border with Mexico. Traders and travelers required accomodations, supplies, and protection. This ranch was established in 1866-1868 to meet those needs. At full force there were 12 armed men at the Cimarron Crossing station.

The ranch sat in the midst of a vast open plain, covered only with cactus on the higher ground and with grass in the river bottoms as high as a man on horseback. Buffalo could be seen in any direction, and for an hour at a time the river might be heard roaring in the night from the crossing of great herds. Wolves could be heard from darkness until dawn.




#### **The Ranch Complex**

Every part of the building was not only secure against fire and weather, but also proof against bullets. It included:

- 1 the kaavl (corral) was 100 steps square
- 2 the main building was 40 by 16 feet and joined a two-story round tower
- 3 the corner of the kaavl was a stage driver's lobby and similar tower
- 4 the remainder of this enclosure furnished stables for 40 mules
- enough water in barrels to withstand a siege
- 6 walls that were two feet thick

# More to Explore



Kansas Heritage Center, Dodge City

## Robert M. Wright

Robert Wright owned this ranch from 1866-1868 along with two others on the Santa Fe Trail. He was one of the founders of Dodge City and had several businesses in the area. Wright Park, in Dodge City, is named for him.

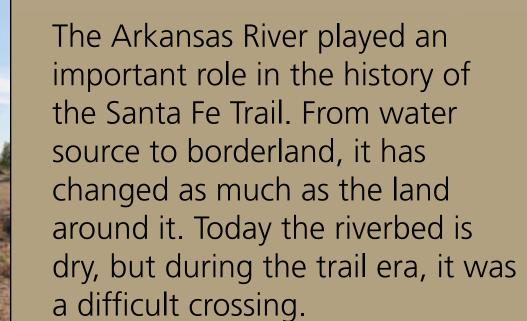


intrusions onto their homelands. Tension between settlers, traders, and the military increased, including an attack on a wagon train crossing here in June 1867.



Western History Collection, University of Oklahoma Libraries

## Changed Environment





Cimarron Crossing Park

Boot Hill Museum

#### Local Tour Route

Take advantage of these local tour options to retrace the Santa Fe Trail in the greater Dodge City area:

Audio Tour (cell phone): 505-428-6429

: (smartphone):



**Media Tour** 

Learn more at www.nps.gov/safe and santafetrail.org

oncell.mobi