#### Obed Wild & Scenic River Junior Ranger Handbook

National Park Service U.S. Department of the Interior

www.nps.gov/obed





This belongs to:

#### To become a Junior Ranger, complete the following activities.

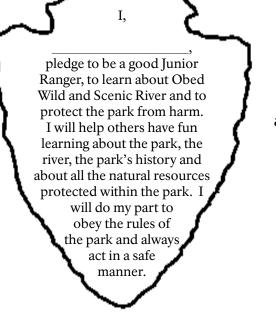
1. **Ages 5 - 6 years old** - Complete at least five activities in this booklet with Obediah the Owl in the corner. Obediah is named after a longhunter, Obediah Terrell, who named the Obed River after himself.

2. **Ages 7- 8 years old** - Complete at least seven activities in this booklet with Obediah the Owl in the corner.

3. **Ages 9 years old and up** - Complete all the activities in this booklet.


Come into the Obed Visitor Center. Have a ranger sign your book. You will receive your junior ranger completion award.





PARK RANGER SIGNATURE

Date your book with the Eastern National Passport Stamp at Obed Wild and Scenic Visitor Center.



### Can You Canoe the Obed River?

What should you take with you when going canoeing on the Obed River? Circle the items that you need to take along on your trip. Write these items on the list below.

1	7
2	8
3	9
4	10
5	11
6	12

#### **Activity-Animal Tracks**

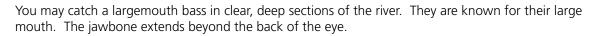
The animal tracks are from animals common to the Obed Wild and Scenic River's stream banks. Can you identify them? Draw a line from the name of the animal to the animal photo and then to the correct animal track.



4

### **Fish Identification**

Fishing is a popular river sport. But what kinds of fish do you think are caught in our national river? Below are just a few of the many types of fish you will find.



Smallmouth bass are also found in clear, deep sections of the river. They can be identified by three to five dark lines radiating back from the eye.


Bluegills can be found in shallow, shady areas along the shoreline. A bluegill is a type of sunfish that has a small body and a small mouth.

Muskellunge live in large pools and often stay around woody debris. A muskellunge is a large fish that is easily identified by its long, large snout.

Catfish are also found in deep sections of a river. You can tell a catfish by its forked tail, whiskers and its lower jaw, which is shorter than its upper jaw.

Drum fish can adapt to a variety of habitats. They are usually found in shallow water and can be identified by a drumming sound they make with their air bladder.

Now that you know a few of the fish in the Obed Wild and Scenic River streams, can you identify them from the drawings below? Write their names on the line next to the fish.






#### **Obed Wild and Scenic River Word Search**

N	Z	С	D	Е	R	к	L	N	N	Y	Ρ	J	Ρ	Ρ
L	Y	н	R	G	Е	Α	G	N	Е	М	0	Е	0	н
I	Е	S	0	D	v	Y	N	0	Е	W	т	G	I	в
L	0	J	F	I	I	A	I	в	G	к	т	D	N	Y
L	0	Е	Y	R	R	ĸ	к	Е	т	0	Е	I	т	K
Y	в	0	Е	в	Y	R	I	D	Е	0	R	R	т	Е
в	Е	N	L	Y	R	Α	н	R	М	L	S	в	R	Е
L	D	Α	L	L	0	Р	в	I	L	R	F	т	A	R
U	I	С	A	L	М	I	D	v	Е	Е	0	т	I	С
F	A	W	G	I	Е	D	F	Е	н	v	R	Е	L	S
F	н	к	U	L	A	S	Р	R	С	0	D	J	0	Y
F	Е	G	D	I	R	в	т	т	Е	N	R	Α	в	D
R	н	N	к	Е	Е	R	С	R	Α	Е	L	С	Q	D
S	Z	D	N	U	0	R	G	Р	М	A	С	Z	в	A
G	N	I	в	М	I	L	С	т	F	A	R	J	N	D

ALLEY FORD BARNETT BRIDGE CAMPGROUND CANOE CLEARCREEK CLIMBING DADDYS CREEK DEVILS BREAKFAST TABLE EMORY RIVER HELMET HIKING JETT BRIDGE KAYAK LILLY BLUFF LILLY BRIDGE NEMO OBEDIAH OBED RIVER OVERLOOK PFD POINT TRAIL POTTERS FORD RAFT RAPIDS

#### Connect the dots to see WHOOOO this is!





39 38 37

#### **Facts About Barred Owls**

Obediah the barred owl is Obed Wild and Scenic River's Junior Ranger mascot. Barred owls grow up to 25 inches tall, and have brown barred streaks of color on their feathers. Owls are mostly nocturnal and they eat mice, rats, squirrels, bats, small birds, frogs, lizards, and many insects. They can often live up to 23 years in captivity. Barred Owls, like Obediah, can be seen throughout eastern North America. Their most common call sounds like some one asking, "Who cooks for you, who cooks for you all"? Listen at night and you just might hear him!

# Visit Lilly Bluff Overlook

Walk the short trail to Lilly Bluff Overlook and view the river scene. Check the correct answer listed below each question.



- \_\_\_\_Obed River \_\_\_\_Emory River
- \_\_\_\_Clear Creek \_\_\_\_Clinch River
- 2. What created the 400-foot canyon that you see from Lilly Bluff Overlook?

\_\_\_Ice \_\_\_\_Volcanoes

\_\_\_Earthquakes

\_\_\_\_Water Erosion

- 3. What is the surrounding land that you are looking at from Lilly Bluff Overlook called?
- \_\_\_\_Rocky Mountains
- \_\_\_\_Smoky Mountains Cumberland Plateau
- \_\_\_\_Tennessee Valley

4. What is the type of rock that you see from Lilly Bluff Overlook?

- \_\_\_\_Sandstone
- \_\_\_\_Granite
- \_\_\_Quartz
- \_\_\_Limestone







Lilly Bluff Scavenger Hunt

Answer the following questions by looking at the wayside exhibits at the Lilly Bluff Overlook:

1.) Name the four different trails that are listed on the big Lilly Bluff Trails wayside exhibit.

B.) C.)	
D.)	

2.) How many miles long is the Bridge Trail?\_\_\_\_\_

- 3.) In the Wild and Scenic wayside exhibit at the end of the trail, which of the following does not belong?
  - a.) American Indians b.) Logging c.) Farming d.) Gristmill e.) Recreation
- 4.) On the Obed Watershed wayside exhibit, which animal is not depicted? a.) River Otter b.) Turtle c.) Dragonfly d.) Pig
- 5.) Obed's watershed is over \_\_\_\_\_ square miles in size.
- 6.) What comes in between Cliffs and Forested Slopes?
  - a.) Upland Outcrop b.) Boulder Fields
  - c.) Clear Creek d.) None of the Above

#### When you visit the Obed...

You may encounter many different situations in the park. Circle the things you *should* do to obey park rules. Use the list below for helpful hints.

Dispose of trash properly. View wildlife from a distance. Pick a flower. Keep my dog on a leash. Feed a bear. Open fire with no one around. Chopping on a live tree. Picnic at table. Let my dog off lease to chase wildlife. Leave trash along the stream. Carving into tree.





#### Help Keep Obed Clean

It is important for us to try our best to keep Obed Wild and Scenic River clean and free of litter. We would like for the people who visit us to be able to enjoy the beautiful land and for our children and grandchildren to enjoy a healthy and beautiful environment also. Unfortunately, there are some people who leave their trash lying on the ground when they visit our park.

One of the easiest things to do to help your park is to pick up litter. It's safest to do this wearing gloves and using a pick up tool or a reacher. Put each piece of trash in a box or garbage bag, then recycle or throw away when you're done.

The recycle bins at Obed WSR are bright blue with labels for plastic, glass, and aluminum. Circle the items that can be recycled below:



Discover a strong sense of self, positive values and understanding of your important role in caring for the environment, wildlife and our Earth's natural resources by volunteering your time. There are many ways to help care for your national parks, from one-time to reoccurring volunteer opportunities for youth, families, groups and individuals!

Sign up today by contacting the Volunteer Coordinator at (423) 346-6294 or by email at obri\_information@nps.gov.

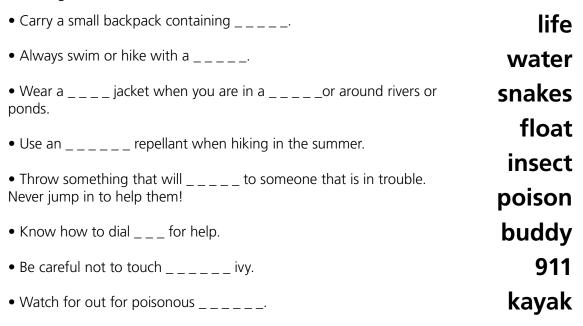






# Safety First!

Obed Wild and Scenic River is a free flowing river. You can canoe, raft, fish or swim in the river, but there are certain things you must do to be safe. Here are some tips to make your trip a safe one. Use the words at the lower right to fill in the blanks in these statements.





#### **Picture This!** Take Only Pictures and Leave Only Footprints...

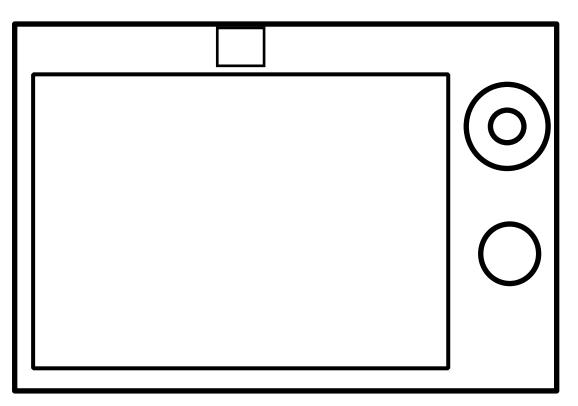


Draw a picture of the most interesting thing you saw while visiting the Obed Wild and Scenic River. It may have been a tree, bird, mammal, fish, person or a place.

Park visitors should never pick up or collect anything to take home with them. You can remember your visit by taking pictures of the things you see.

Help keep the park beautiful! Pick up trash at your campsite and along trails. Leave only your footprints behind.

Draw your picture in the camera viewer below of something that you saw at Obed Wild and Scenic River.



#### **Obed's Rich History**

Read the story below. Use the words at the bottom of the page to fill in the blanks. Each space represents one letter.

Obed Wild and Scenic River has a rich history. There has been human activity in this area for thousands of years. Prehistoric \_\_\_\_\_ left their mark visible with the various artifacts found along the Cumberland Plateau. Some of these may be seen in the park visitor center. Prehistoric people did not stay in this area, but used it for hunting and fishing.

During the past couple of centuries human activity has developed to include industries such as \_\_\_\_\_, \_\_\_\_, \_\_\_\_, and improvements in transportation. Several sections of the Obed have foundations where grist and saw mills existed and often thrived. Pictured on this page are examples of the Howard \_\_\_\_\_\_Mill and the Nemo \_\_\_\_\_\_Mill. Unfortunately, both of these mills were destroyed in the great \_\_\_\_\_\_ of 1929.

#### Words to use:

Congress	homesteads
mining	Obediah
Indians	logging
Grist	flood
long hunters hikers	Lumber





Left: Nemo Mill photo courtesy of Michael R. O' Neal. Right: Howard Mill photo courtesy of Noah Howard.

#### Find it on the Obed Map

Directions: Answer the following questions by looking for answers on the Obed map.

1.) What is the name of the bridge that is in between Barnett Bridge and The Grunch?

- a.) Potter's Ford Bridge
- b.) Jett Bridge
- c.) Clear Creek Bridge
- d.) Nemo Bridge
- 2.) How many picnic table symbols do you see on the map?
- a.) One
- b.) Two
- c.) Three
- d.) Four
- 3.) Which of the following is a rapid that is NOT listed on the map? a.) Devil's Pitchfork b.) Canoe Hole c.) Wooten's Folly d.) Jack Rock Falls

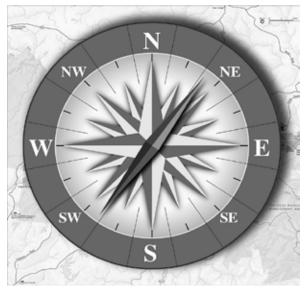
4.) What is the name of the only campground on the map?

- a.) Jellystone
- b.) Frozen Head c.) Yogi Bear's Campground
- 5.) What is the name of the junction just above Daddy's Creek?
  - a.) Obed Junction b.) Petticoat Junction
  - c.) Conjunction Junction d.) None of the Above
- 6.) Catoosa Road will take you to which section of the park?
  - a.) Devil's Breakfast Table b.) Lilly Bluff
  - c.) Nemo d.) Adams Bridge

7.) What is the name of the rapid that is between the Obed Junction and Clear Creek Junction?

a.) Camel Rock Rapid b.) Ohmigod! d.) Widow Maker c.) The Grunch





d.) Rock Creek



National Park Service U.S. Department of the Interior



**Obed Wild & Scenic River** 

This certifies that

# Has successfully met the requirements of becoming a Junior Ranger at the Obed Wild and Scenic River.

# National Park Service Ranger/Date



