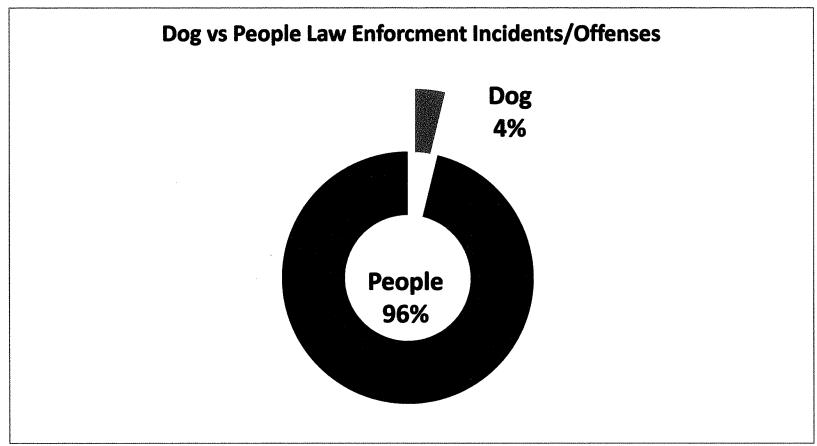
Appendix 1: 2001 to 2010 Ranger/USPP Law Enforcement Header Category Counts (Access Database)



Source: 2001 to 2010 GGNRA Law Enforcement Incidents/Offenses (Access Data Base)

Appendix 2: 2007 to 2008 DEIS Reported "Bite Attacks", Hazardous Conditions/Rescues, Wildlife Disturbances

	"Bite/						Hazardous Conditions						Wildlife Distur-				
	Attacks"												bances				
												ena se non tenare documento.			No incompensa in the Colonia de la Colonia d	e samo er vasta se e e e e e e e e e e e e e e e e e e	
SF	19	53%	18	375	33		94	855	26		50	900	29	Jana A	. 9	92%	30
Fort Funston	5	14%	7	19%	12	23%	16	43%	15	41%	31	47%	1	0.03	1	3%	2
Ocean Beach	5	14%	6	16%	11	21%	2	5%	9	24%	11	17%	24	65%	8	22%	32
Sutro Heights	0		0		0		1	3%	0		1	2%	0		0		0
Fort Miley	0		0		0		0		0		0		0		0		0
Lands End	2	5%	0		2	4%	2	5%	0		2	3%	0		0		0
Baker Beach	1	3%	0		1	2%	0		0		0		0		0		0
Fort Point	0		0		0		1	3%	0		1	2%	0		0		0
Crissy Field	4	11%	1	3%	5	9%	9	24%	1	3%	10	15%	4	11%	0		4
Fort Mason	2	5%	0		2	4%	3	8%	1	3%	4	6%	0		0		0
Marin	18	dest	2		20	65%	5	0.57	0.	055	- 5	0.00	6			13%	
Fort Baker	0		0		0		0		0		0		0		0		0
Marin Headlands Rodeo Beach &	0		1	3%	1	2%	1	3%	0		1	2%	0		0		0
Lagoon	1	3%	0		1	2%	0		0		0		2	5%	2	5%	4
Alta Ave	0		0		0		1	3%	0		1	2%	0		0		0
Oakwood Valley	0		0		0		0		0		0		0		0		0
Tennessee Valley	0		1	3%	1	2%	1	3%	0		1	2%	0		0		0
Muir Beach	0		0		0		1	3%	0		1	2%	0		0		0
Stinson Beach	17	46%	0		17	32%	1	3%	0		1	2%	4	11%	0		4
San Matteo	0	0%	0	0.0	0	0%		5%	Ü	(1)		24.5	- 0	0.		0%	0
Milagra Ridge	0		0		0		0		0		0		0		0		0
Mori Point	0		0		0		1	3%	0		1	2%	0		0		0
Sweeney Ride	0		0		0		0		0		0		0		0		0
Cattle Hill	0		0		0		0		0		0		0		0		0
	37		16		53		40		26		66		35		11		46

Items highlighted in Orang are questionable; I couldn't find evidence to the support in the Ranger/USPP law enforcement that was provided in my FOIA.

Also, the Park Service could not provide a listing of the law enforcement case number that support the counts.

Total Counts by Dog and People		
Year	(All)	sover-energical state and state
Class 2	(All)	
Sort	(All)	
Row Labels	Count of In	cident Type
Dog	5140	4%
People	129772	96%
(blank)		
Grand Total	134912	
Total Counts by Dog and People by Category of I	STANDARD CONTRACTOR OF THE STANDARD OF THE STA	
Year	(All)	
Class 2	(All)	
Row Labels		cident Type
Dog	5140	3.8%
A - Safety Related Incidents	393	
C - Park Damages	31	
D - Public Nuisance & Complaints	143	
E - Regulation Violations	4573	
People	129772	
A - Safety Related Incidents	28144	
B - Personal Damages	3450	
C - Park Damages	9603	
D - Public Nuisance & Complaints	3800	
E - Regulation Violations	27312	
J - Other Activities/Incidents	20681	
H - Assistance/Calls	25822	
F - Other Law Enforcement	4524	
I - Occasion/Escort	6436	
Grand Total	134912	

Total Counts by Dog and People by Type of Incident											
Class 2	(All)							and the second s			ANTONIO MARTINI DE CARRON MARTINI DE CARRON DE CAR
Count of Incident Type	Column La	bels									
Row Labels	2001	2002	2003	2004	2005	2006	2007	2008	2009	2010	Grand Total
Dog	397	2002 407	2003 653	2004 757	2005 370	305	606	2008 546	658	2010 441	10tai 5140
A - Safety Related Incidents	41	407	32	757 42	31	38	47	36	44	441	393
ANIMAL ABUSE - DOG	1	40	32	42	ЭΙ		47	30	1	2	
DEATH - DOG	4					1 1			1	2	5 1
DOG BITE / ATTACK	28	28	24	30	25	28	31	24	34	30	282
DOG BITE / ATTACK DOG BITE / ATTACK - HORSE	20	20	1	30	1	20	31	24	34	1	202 5
DOG BITE/ASSAULT	1				1	2					1
DRUGS - PETS	•							1			1
FUGITIVE - PET								1			1
HAZARDOUS CONDITION - CLIFF - DOG							2	1	1	1	Α
HAZARDOUS CONDITION - CEIT - DOG							2	1	-		1
INJURED - PERSON W PET							1	-			1
INJURED - PET	1	1			1	1	1	1			6
INJURED/SICK PERSON	*	-		1	-	1	•••	•			2
SEARCH & RESCUE - CLIFF - DOG	10	6		2	3	3	7	4	6	4	45
SEARCH & RESCUE - CLIFF - DOG & PEOPLE		1		1	J	•	1	1	1		5
SEARCH & RESCUE - DOG		3	6	5	1		3	1	1	4	24
SEARCH & RESCUE - DOG & PEOPLE			1		_	1	1	1	-	•	4
SEX OFFENDER - PET			_			_	_	1			1
WARRANT/WANTED - PET		1		3				_			4
C - Park Damages	3	1	2	1	6	1	7	3	6	1	31
DOG - UNATTENDED OR LOST									1		1
FAILURE 2 PICK UP - DOG	3	1	2	1	4	1	7	1	4	1	25
RESOURCE VIOLATION - PET		-	_	_	-	_	•	1	1	_	2
VANDALISM - PETS								1			1
WILDLIFE DISTURBING - DOG OR PET					2			_			2

Class 2	(All)										A RECOGNIZATION OF THE PROPERTY OF THE PROPERT
Count of Incident Type	Column Lai	bels									
Row Labels	2001	2002	2003	2004	2005	2006	2007	2008	2009	2010	Grand Total
D - Public Nuisance & Complaints	18	29	9	14	16	16	10	8	11	12	143
COMPLAINT - DOG	13	11			1	3	2		1	3	34
COMPLAINT - DOG ATTACK							1				1
COMPLAINT - DOG vs HORSE							1				1
COMPLAINT - DOG WALKER										1	1
COMPLAINT - LEASH LAW			3	1		3		1	3	1	12
COMPLAINT - NOISE - PET					2						2
COMPLAINT - PET		3		3	9	5	2	4	4	3	33
DISORDERLY - DOG									1		1
DISORDERLY - NOISE DOG		1	1								2
DISORDERLY - PETS								1	1	2	4
DOG - UNATTENDED OR LOST	5	14	5	10	4	5	4	2	1	2	52
E - Regulation Violations	335	337	610	700	317	250	542	499	597	386	4573
FALSE ID - PET/DOG	3				1	4	2	2	3		15
LEASH LAW/AREA CLOSED TO PETS	330	314	584	684	290	204	488	455	504	316	4169
OTHER PET VIOLATIONS	2	23	26	15	26	37	50	41	87	67	374
PERMIT VIOLATION - PET						3					3
RESISTING ARREST - PET				1							1
TRAFFIC VIOLATION - PET						2					2
WARRANT/INTERFERRING - PET							2	1	3	3	9
		1175	1173	1350	1333	1287	1233	1190	1345	1440	
People	14483	3	6	2	4	4	0	3	2	5	129772
A - Safety Related Incidents	3238	2698	2758	2990	2961	3023	2717	2513	2666	2580	28144
ACCIDENT - BICYCLE & MOTOR VEHICLE	3	4	3	5	3	8	7	4	11	8	56
ACCIDENT - BICYCLE INJURY	23	38	22	33	20	34	33	33	40	34	310
ACCIDENT - BOAT		2	5	1	4	2	1				15
ACCIDENT - MOTOR VEHICLE	38	48	45	45	28	27	26	32	39	35	363

ACCIDENT - MOTOR VEHICLE - DUI

Draft GGNRA Dog Management Plan

Total Counts by Dog and People by Type of Incident											
Class 2	(All)	9 (1994) 2 (1.2-0.004) PROTOS PARCOTA MATERIA (1994)	2004 101 NO 2000 00 10 10 10 10 10 10 10 10 10 10 10	ann de la companya d		estra escentia de escentrativa escentrati	437344494444444444444444444444444444444	8500-000-00-00-00-00-00-00-00-00-00-00-00	1239-1-230-22-11-23-12-23-23-23-23-23-23-23-23-23-23-23-23-23	201000002515000000000000000000000000000	
Count of Incident Type	Column La	bels									
						asir izati			i Historia	Forest Was 14	Grand
Row Labels	2001	2002	2003	2004	2005	2006	2007	2008	2009	2010	Total
ACCIDENT - MOTOR VEHICLE - HIT & RUN	17	23	24	15	19	19	17	8	17	14	173
ACCIDENT - MOTOR VEHICLE - NPS	51	46	21	26	31	18	37	31	23	36	320
ACCIDENT - MOTOR VEHICLE - PROPERTY DAMAGE											
ONLY	73	71	55	80	49	53	57	46	46	61	591
ACCIDENT - MOTOR VEHICLE - TRUST	8		1	1	1		1	2		1	15
ARSON	2	1		1	1	2				1	8
BOMB THREATS	2			2		1					5
BURGLARY	26	20	18	30	17	30	18	11	12	21	203
COURT ORDER		1		2	1	3		3			10
DEATH - ACCIDENTAL/NOT SPECIFIED	1		1					3		1	6
Death - Drowning	1	1			1	4			2	3	12
DEATH - FALL	1	1		1			1	1		1	6
DEATH - HOMICIDE					1						1
DEATH - HORSE		1									1
DEATH - INVESTIGATION	8	2	3	11	5	10	8	5	9	10	71
DEATH - MOTOR VEHICLE ACCIDENT				2							2
DEATH/INJURY - NPS ANIMAL	1	2		2	1		3		2	3	14
DISORDERLY - FIGHTING/THREATS	22	6	3	1	6	4	3	4	1	2	52
DOMESTIC VIOLENCE / DISPUTES	27	20	32	26	39	22	13	40	27	26	272
DRUGS	1029	586	591	702	658	548	547	652	785	626	6724
DRUGS - CLOSED AREA			1	2		3	1		3	1	11
DRUNKENESS	81	73	95	104	76	80	56	75	64	51	755
EXPLOSIVES - FIREWORKS	36	65	43	50	50	68	52	60	34	27	485
EXPLOSIVES (NOT FIREWORKS)	5	3	4	14	15	4					45
FIRE - BONFIRE	127	213	174	383	507	575	335	163	162	96	2735
FUGITIVE	4	3	1	1	1	1	2	3	1		17
HAZARDOUS CONDITION	90	71	78	82	75	94	101	77	84	68	820
INJURED - INSECT/RAT/RACCOON/COYOTE BITE		3	1	2		1	3	1		1	12

Total Counts by Dog and People by Type of Incide	ent										
Class 2	(All)										
Count of Incident Type	Column Lal	bels									
Row Labels	2001	2002	2003	2004	2005	2006	2007	2008	2009	2010	Grand Total
INJURED - NPS MEMBER	17	2002 15	2003 8	200 4 14	2003 18	14	2007 19	2008 16	2009 14	2010	10tai 157
INJURED - NPS VOLUNTEER	1/	15	0	14	10	14	2	10	14	22	2
INJURED/SICK PERSON	330	280	306	266	201	240	2 254	236	263	277	2653
K-9 SEARCH (E.G. BOMB, DRUGS)	9	280 57	52	67	126	146	254 154	230 81	92	138	922
MISSING PERSON	54	48	52 55	48	28	44	49	45	92 45	30	922 446
	30	40 24	24	46 33	28 29	36	49 33	45 36	45 27	38	
PSYCHIATRIC RESTRAINING ORDER				33	2 9 5	30 4		30 1	27		310 24
SEARCH & RESCUE - BOAT	1	1	3		5	4	3	1	2	4	
	2	1	1	0	-		4				2
SEARCH & RESCUE - CLIFF	3	8	3	9	5	4	1	4	40	20.	37
SEARCH & RESCUE - OTHER	16	26	11	15	23	19	13	14	19	23	179
SEARCH & RESCUE - WATER	28	43	67	31	70	69	42	42	47	55	494
SUICIDE ATTEMPTS & SUICIDES	6	9	13	9	13	11	4	9	11	8	93
SUSPCIOUS PERSON/ITEM	397	396	435	356	355	331	315	340	325	331	3581
TRAFFIC - DUI	18	12	5	6	13	14	51	52	95	100	366
TRAFFIC - DUI - NPS EMPLOYEE										1	1
TRAFFIC VIOLATION	325	191	266	225	219	206	216	209	198	187	2242
VIOLENCE - ASSAULT	47	81	87	80	75	71	88	68	61	51	709
VIOLENCE - KIDNAPPING										2	2
VIOLENCE - ROBBERY	8	4	3	1	1	1	5	7		9	39
VIOLENCE - SEXUAL	1	3	7	1	5	2	4	4	1	4	32
VIOLENCE/ABUSE - CHILD	2		1								3
VOYURISM				2							2
WARRANT/WANTED	202	120	148	116	81	93	57	32	41	90	980

WARRANT/WANTED - CAMPING

WARRANT/WANTED - TRAFFIC

WEAPONS

B - Personal Damages

LARCENY - CAR

Draft GGNRA Dog Management Plan

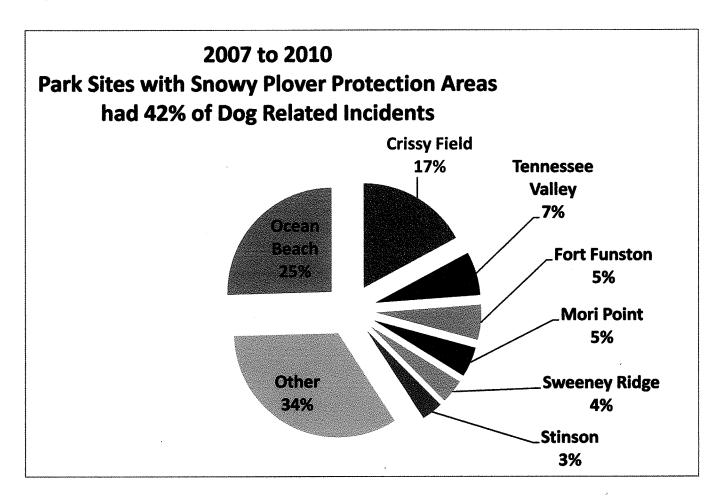
Total Counts by Dog and People by Type of Inciden											
Class 2	(All)										
Count of Incident Type	Column La	bels									
Row Labels	2001	2002	2003	2004	2005	2006	2007	2008	2009	2010	Grand Total
MOTOR VEHICLE THEFT	30	36	50	73	77	62	69	49	30	27	503
OTHER THEFT & FRAUD	178	123	125	169	137	156	136	128	136	122	1410
TAMPERING	1	5	7	4	5	8	10	9	9	4	62
C - Park Damages	1008	879	1078	1031	963	901	1047	998	857	841	9603
ABANDONED PROPERTY	319	258	480	388	385	306	262	310	251	277	3236
ANIMAL & WILDLIFE INCIDENTS	152	90	83	109	70	64	157	132	99	46	1002
DAMAGE	54	58	66	86	67	105	90	96	50	72	744
DUMPING/SANITATION	92	113	116	146	146	114	80	73	105	89	1074
FIRE - OTHER	34	19	14	27	17	23	29	21	11	9	204
FIRE - WILDLAND	7	4	2	3	1	1	1		1		20
LITTERING	3	7	5	5	4	5					29
OTHER THEFT & FRAUD - GOVERNMENT	31	35	32	16	34	36	42	25	8	14	273
RESOURCE - ARPA	5	1	1	1	2	2	1	3	8	5	29
RESOURCE VIOLATION	40	24	30	31	33	38	32	35	30	56	349
SMOKING VIOLATION		1	1	1	1		1		2		7
VANDALISM	248	238	209	173	175	190	242	260	249	253	2237
WILDLIFE VIOLATION	23	31	39	45	28	17	110	43	43	20	399
D - Public Nuisance & Complaints	390	388	436	469	405	379	356	344	340	293	3800
CAT BITE						1					1
COMPLAINT - OTHER	21	19	32	23	18	16	19	17	28	15	208
DISORDERLY	136	120	143	168	154	127	161	147	136	143	1435
DISORDERLY - NOISE	167	182	171	135	129	132	86	107	94	79	1282
INTERFERRING	7	6	11	16	14	11	20	21	21	21	148
LOITERING		1	1	3	1	6	2	1	1	3	19
LOST CAT		1									1
OTHER SEXUAL OFFENSES	28	39	50	95	63	60	38	28	35	19	455
PAN HANDLING	2	2	2								6
TRUANCY(JUVENILE)	6		2	5	2	1	5	3	1		25

Total Counts by Dog and People by Type of Incident											
Class 2	(All)		and the second second second second second	NA 912 CONTRACTOR STATE OF THE	COLUMN STREET,		CONTRACTOR STATES		2007-0-0-0-0-0-0-0-0-0-0-0-0-0-0-0-0-0-0		
Count of Incident Type	Column La	bels									
	nukonda <u>n k</u> ad			a ja Sauki ini a	Nad <u>al</u> a				i Zatelekiak	24 <u>2.342</u> 3	Grand
Row Labels	2001	2002	2003	2004	2005	2006	2007	2008	2009	2010	Total
URINATING IN PUBLIC	21	10	16	23	24	25	24	15	24	12	194
VAGRANCY		5		1						1	7
VENDING	2	3	8				1	5			19
E - Regulation Violations	2905	2248	2225	2989	2967	2716	2731	2605	3085	2841	27312
AIRCRAFT VIOLATION	2		1	2	1		2	3	3	2	16
BICYCLE - CLOSED AREA		2	2	7	15	9	15	2	6	8	66
BICYCLE VIOLATION	47	25	22	21	23	19	19	16	23	18	233
BOAT VIOLATION	8	5	3	5	3	5	2	1	5		37
CAMPING - CLOSED AREA		1		1	1		1				4
CAMPING VIOLATION	354	365	385	431	374	369	372	365	332	275	3622
CLOSED AREA/TRESPASS/OFF ROAD	232	193	239	331	383	283	292	232	221	281	2687
COMMERCIAL	4										4
FAILURE 2 OBEY A LAW								1			1
FALSE ID	9	4	6	8	7	4	6	4	6	3	57
FISHING	82	95	167	194	270	152	131	92	150	70	1403
FISHING - CLOSED AREA				3	1						4
HORSE VIOLATION	2										2
LIQUOR LAW	211	105	111	210	200	182	234	286	241	224	2004
Other							3	2		1	6
PARKING VIOLATION	621	381	401	448	431	414	576	576	693	686	5227
PEDESTRIAN VIOLATION					1						1
PERMIT VIOLATION	31	46	54	76	84	63	84	87	85	70	680
RESISTING ARREST	1		1			1	2		1		6
SELECTIVE ENFORCEMENT	1213	968	803	1192	1104	1137	914	860	1250	1142	10583
SKATE BOARD VIOLATION	29	46	28	37	59	64	63	63	51	46	486
SOLICITATION	2	1		6	3	5	2	5	10	6	40
WARRANT - TRAFFIC VIOLATION	29	1		_	-	-	8	7	5	6	56
WARRANT/WANTED - CAMPING	28	10	2	17	7	9	5	3	3	3	87

Total Counts by Dog and People by Type of I	ncident										
Class 2	(All)										and the second s
Count of Incident Type	Column La	bels									
Row Labels	2001	2002	2003	2004	2005	2006	2007	2008	2009	2010	Grand Total
J - Other Activities/Incidents	3404	2273	1579	2084	2302	1774	1693	1417	1519	2636	20681
1ST AMENDMENT							1	1	1	1	4
ADMINISTRATIVE							9	9	8	9	35
ALARM OFF	1212	1155	912	1383	1532	1275	1414	1180	1270	1094	12427
CANCELLED							28	22	18	13	81
Case Number Missing									4	7	11
INVALID CASE NUMBER							13	14	11	4	42
OTHER LAW ENFORCEMENT									1		1
PARK SERVICE	2146	1016	656	681	758	492	226	190	204	1506	7875
Problem					1						1
UNAUTHORIZED USE								1			1
Unfounded	46	102	11	20	11	7			٠	2	199
UNSECURED INSTALLATION							2		2		4
H - Assistance/Calis	1830	1792	2055	2463	2613	2664	2442	2699	3592	3672	25822
911 Call	154	130	4	13	12	19	8	24	17	31	412
911 HANG UP	248	247	377	361	344	280	202	199	271	234	2763
ASSIST CITIZEN & OTHER	1428	1415	1674	2089	2257	2365	2232	2476	3304	3407	22647
F - Other Law Enforcement	620	556	573	550	373	412	361	376	366	337	4524
DEATH - BONES			1			1		1			3
DEATH - NATURAL CAUSES		6	4	1	1	1	1		2		16
DEMONSTRATION	1	4	1	2	1	1	4	2		1	17
INVESTIGATION	3										3
Other	1		5	6	3	4					19
OTHER LAW ENFORCEMENT		1	1	3		3					8
PROPERTY - LOST&FOUND	417	363	398	359	241	276	237	269	307	257	3124
UNSECURED INSTALLATION	198	182	163	179	127	126	119	104	57	79	1334
I - Occasion/Escort	798	649	721	582	409	617	583	528	671	878	6436
ESCORT	61	64	26	22	16	11	7	37	16	18	278

		bels									
Row Labels	2001	2002	2003	2004	2005	2006	2007	2008	2009	2010	Grand Total
OCCASION	737	585	694	560	392	606	576	491	655	860	6156
OCCASION - PET			1		1						2

The TWO Snowy Plover Protection Areas Alone Represent42% of Dog-Related Incidents



GGNRA Area	Dog Related Incidents
Crissy Field	385
Tennessee Valley	151
Fort Funston	122
Mori Point	105
Sweeney Ridge	84
Stinson	74
Other	758
Ocean Beach	572
Grand Total	2251

Almost all these incidents relate to Failure to Leash and Area Closed to Pets violations that have little to do with public safety concerns.

Dog Visit Estimates and '01-'06 "Bite/Attack" Ratio

Dog Visit Estimates

^	_	R E	_	Λ
u	u	N	ĸ	Д

50%	
14%	
33%	
28%	
	14% 33%

Bay Area Population				
	2008 Census	2002 Survey		
San Francisco	808,976	663,931	75%	
Marin	248,794	197,104	69%	
San Mateo	712,690	545,061	44%	
Alameda	1,474,368	1,089,169	29%	
	3,244,828	2,495,265		
Estimated Dog Owners	908,552			
Estimated Dogs Owners that take to GG	454,276			

Experience with Dog per 2002 GONRA	Prone Survey!			
Visitors with Experience with Dog Walk	ing			
Seen dogs in GGNRA	-	52%		
Seen dogs off-leash		39%		
Added to experience (if seen)		27%		
Distracted (if seen)		22%		
no-impact (if seen)		49%		
Support by Ownership	Support	Орр	ose	
Dog Owners for Off-Leash		51%	45%	
Non Dog Owners for Off-Leash		35%	56%	
Overall		40%	53%	

	Yearly Visit Estimate		
		Individuals	
ken dog (if have dog)	50%	454,276	37,709,444
,	19%	86,312	31,504,035
ekly	20%	90,855	4,724,470
nthy	22%	99,941	1,199,288
mi-annual	31%	140,826	281,651
	92%		

	Dog Bites per			
Estimated Bites per Visit	GGNRA	Visits/Year	Visits/6 Years	Visit/Bite
Dog Bite Ratio (estimates)		37,709,444	226,256,665	1,362,992

1 dog bite/attack per 1,362,992 GGNRA dog visit

Key:

Data in Blue is from the 2002 Public Opinion Research Telephone Survey Regarding Golden Gate National Recreation Area Pet Management Issues

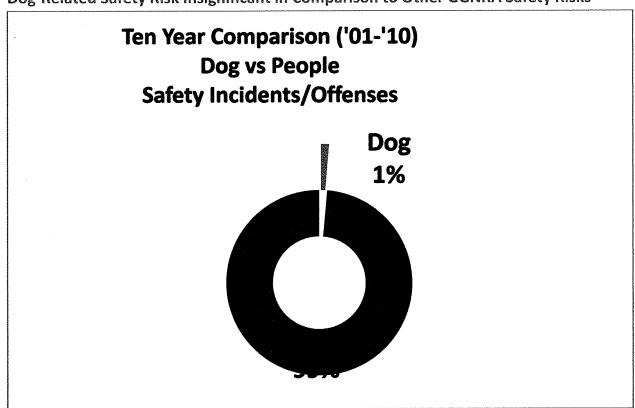
Data in Tan is from the 2008 US Census Report

Estimate are based on calculations from the Population Survey and the US Census

- o more babies and children receiving serious injuries from unsocialized and frustrated dogs
- more new born infants entering homes with family dogs completely unsocialized to babies
- o more stigmatization of dogs because of irresponsible dog owner care
- Abandoning or euthanizing their dogs, which not only impacts the dogs, but also the health and wellbeing of people and the community

In my opinion, keeping an unsocialized and frustrated dog in a home is not humane and is the equivalent of keeping a loaded gun. Only euthanizing dogs or people choosing not to have dogs would truly reduce the overall public safety risk related to dog ownership. In my opinion that is an extreme and unnecessary alternative considering the benefits people and the community receive from our canine companions, particularly considering the overall low safety risk related to responsible dog ownership.

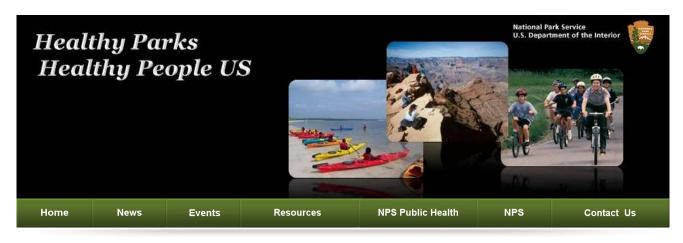
Dog-Related Safety Risk Insignificant in Comparison to Other GGNRA Safety Risks



The 2001 to 2010 GGNRA Law Enforcement Records (Ranger/USPP Headers) list all of the reported incidents/offenses (incidents) with the ranger or USPP officer's brief description of the incident. The Ranger/USPP Headers do not indicate a significant number of safety-related incidents from dog recreation. I summarized and categorized the Ranger/USPP Headers, and found that between 1 and 2 percent of GGNRA safety-related incidents were dog-related. These incidents include incidents at all GGNRA sites not just the sites covered by the DEIS plan. These counts seem insignificant considering some 15% or 450,000 people in the Bay Area enjoy walking their dogs in the GGNRA (estimated from the 2002 Population Survey and 2008 US Census Report) and the nuisance type severity of most dog-related incidents. The level of severity for most other incidents is unclear from the

DEIS Public Health and Safety "No Action" Impact Statements

Row Labels	A2 - Moderate Impact	A3 - Minor Impact	A4 - Other Non-issue Impact
Marin	2	3	3
Alta Trail, Orchard Fire Road and Pacheco Fire Road		1	
Fort Baker			1
Homestead Valley			1
Marin Headlands Trails	1		
Muir Beach		1	
Oakwood Valley			1
Rodeo Beach/South Rodeo Beach		1	
Stinson Beach	1		
Other		1	
New Lands		1	
San Mateo		2	2
Milagra Ridge		1	
Mori Point			1
Pedro Point Headlands		1	
Sweeney Ridge			1
SF	9		2
Baker Beach to Golden Gate	1		
Crissy Field WPA	1		
Fort Funston	1		
Fort Mason	1		
Fort Miley			1
Fort Point	1		
Lands End	1		
Ocean Beach	1		
Sutro Heights Park			1
Grand Total	11	6	7







Watch the live webcast of the Director's remarks on April 5 at 9:00-9:45 am PDT and on April 6 at 11:45 am-12:15 pm PDT via USTREAM

Welcome











Healthy Parks Healthy People US

The National Park Service *Healthy Parks Healthy People US* initiative seeks to raise understanding and awareness about how open spaces and natural places can promote the health and well-being of all species and the planet we share. Human health focus areas of the initiative include physical activity, nutrition, social cohesion, and mental health promotion.

In September 2010, NPS Director Jon Jarvis established a NPS Health and Wellness Steering Committee to help explore the unique role of our agency in promoting health.

The Steering Committee has commissioned three priority actions to address the unique contribution that open spaces and natural places make to public health:

- Convene a Healthy Parks Healthy People US 2011 meeting, April 5-6 in San Francisco to forge new
 partnerships and strengthen connections between public lands and public health.
- Illuminate opportunities for research, demonstration and communications to promote the health of all species and the planet we share.
- Actively support new and ongoing collaborative approaches to health promotion.

MATICONAL ACAD METATOR METATOR

nps.gov

EXPERIENCE YOUR AMERICA"

P



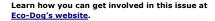
Donate
eNews
Foster an Animal
Report Animal Abuse
Shop
Volunteer
Current Issues
Advertise in Animal Chronicles
Special Funds
Wish List

New Laws about Walking Dogs in the San Francisco Bay Area

The Golden Gate National Recreation Area has released a draft plan to greatly limit dog walking. If the plan is enacted, off-leash dog walking will be prohibited in some areas, including Homestead Valley and parts of the Marin Headlands, and dogs will be banned entirely in other places, such as Muir Beach and South Rodeo Beach.

The Marin Humane Society supports off-leash dog recreation with responsible supervision, including keeping dogs under voice control, and stewardship of the environment.

The Marin Humane Society has joined <u>Eco-Dog</u>, a coalition of San Francisco Bay Area non-profits to promote the co-existence of responsible off-leash dog recreation. So far, the group includes the San Francisco SPCA, Crissy Field Dog Group, Fort Funston Dog Walkers, Marin Unleashed, Pacifica Dog, and SF Paws.



The 90-day public comment period will continue until April 14 . You can make comments at the <u>National Park's website</u>.

Sign the petition

Please sign the petition to let politicians and federal officials know how you feel about the GGNRA's Draft Dog Management plan. The petition is not a substitute for sending in comments. Please do both.

Attend the May 4th Letter Writing Workshop at the Mill Valley Community Center - details <u>here</u>.

How do you feel about this issue? Take our online poll

Recent News Coverage

San Francisco Chronicle: Federal plan would ban, leash dogs in many parks

"Dog owners in the Bay Area will get their chance Friday to chew over a voluminous management plan for man's best friend on Golden Gate National Recreation Area."

Marin Independent Journal:

Plan could cut back where dogs are allowed in Marin

"It would cost roughly \$900,000 to implement the plan over its first five years as signs are installed and enforcement is ramped up, assuming it gains approval from the National Park Service's regional director."

Contact | Site Map | Privacy & Security | Terms of Use

Copyright 2010 The Marin Humane Society. All rights reserved. 171 Bel Marin Keys Blvd., Novato, CA 94949 USA



National Park Service U.S. Department of the Interior



Golden Gate National Recreation Area **Site Index**

Golden Gate National Recreation Area

36 CFR §4.10: Travel on Park Roads & Routes 12-November-2008

America's Best Idea 27-August-2009

Black Heritage Month Kick-Off Event 22-January-2008

Cliff House & Sutro Baths 26-October-2005

Cliff House & Sutro Baths 26-October-2005

Contact Us 20-October-2005

Cover Letter 17-June-2009

Dog Management Plan/Draft Environmental Impact Statement (Plan/DEIS) 13-

January-2011

Earth Hour 21-March-2008

Enclosure 17-June-2009

Events - SF Oil Spill 16-July-2010

Frequently Asked Questions 20-October-2005

Get To Know 29-October-2010

GMP Open Houses 07-June-2008

Golden Gate National Recreation Area 20-October-2005

GoldenGateNPS 09-October-2009

Hot Topics 04-April-2007

Hundreds of volunteers at Coastal Cleanup Day. 15-September-2007

In Celebration of Brian O'Neill 14-May-2009

Marin Headlands 30-June-2006

Marin Headlands/Fort Baker Map 4 10-June-2008

Milagra Ridge 4 01-November-2005

Milagra Ridge 25-October-2005

Muir Beach & Muir Beach Overlook 24-July-2006

Nike Missile Site 30-June-2006

No New News on Assault on Canine at Fort Funston 26-August-2010

Ocean Beach Fire Rings 4 09-October-2008

Oil Spill in San Francisco Bay 08-November-2007

Phleger Estate 03-November-2005

Plan Ahead for Park Activities During 4th of July Holiday at GGNRA 26-August-2010

Point Bonita Lighthouse 25-October-2005

Point Bonita Lighthouse brochure 25-October-2005

PTMP_Main_Post_Update_comments_cover_ltr 2009

PTMP_Main_Post_Update_comments_enclosure 2009

Rancho Corral de Tierra 04-December-2010

RCDT: Fact Sheet 04-December-2010

RCDT: Frequently Asked Questions 04-December-2010

Regional Award of Merit for Muir Woods Shuttle 01-November-2008

```
Species of the Year 11-February-2011
 Stinson Beach 28-October-2005
 Stinson Beach 28-October-2005
 Teacher Workshop 2011 Agenda 4 13-April-2011
 Twitter: GoldenGateNPS 09-October-2009
 View of the hundreds of volunteers at Ocean Beach 15-September-2007
 Be A Junior Ranger 26-July-2006
 For Kids 02-November-2005
 Game: Battle for the Dunes 405-September-2007
 Game: Mission Quilt 24-August-2007
 How to Build a Fire 10-May-2006
 Jr. Ranger Activity Book - Alcatraz Island 🔑 07-August-2006
 Junior Ranger Activity Book: Marin Headlands 4 16-January-2009
 Park Fun 27-July-2006
 wedapp 4 10-May-2006
For Teachers
 new Golden Gate Bridge Magic Window "A" 🔑 15-January-2010
 2009 School program brochure 4 18-August-2009
 2009-2010 school program application form 💾 18-August-2009
 2011 Teacher Institute Flyer (amended) 49-April-2011
 Activity: Dichotomous From Top to Bottomous 4 05-February-2008
 Alcatraz Uncovered 21-July-2006
 Alcatraz Uncovered Curriculum 4 10-December-2010
 Alcatraz Uncovered Field Journal English 🚈 10-December-2010
 Alcatraz Uncovered Field Journal Spanish 🔑 10-December-2010
 Anti-Imperialist 4 01-August-2009
 Anti-War-Buffalo-Soldier 201-August-2009
 Anti-War-Filipino 4 01-August-2009
 Artillery, Bricks & Co. 21-July-2006
 Background notes for geologic investigations at Point Bonita 48-February-2010
 Beach Ball Earth 4 29-December-2009
 Beach Ball Earth Activity 4 16-December-2009
 Bingo clue list spanish 🖺 18-September-2007
 BS_Main_Lesson_2008-02-04 4 01-August-2009
 BS Presidio Tour 2008-01-18 💆 01-August-2009
 BS_PrimarySources_2008-01-18 — 01-August-2009
 BS_TrdngCds_2008-01-18 \( \bigsim \) 01-August-2009
 Buffalo-Soldiers_exhibit 201-August-2009
 Buffalo-Soldiers_powerpoint 01-August-2009
 Buffalo-Soldiers_Primary-Sources 4 01-August-2009
 Buffalo-Soldiers_Radio-Play 101-August-2009
 Buffalo-Soldiers-in-the-American-West 4 01-August-2009
 Buffalo-Soldiers-Part1 01-August-2009
 Buffalo-Soldiers-Part2 101-August-2009
 Buffalo-Soldier-Story_video ■ 01-August-2009
 Checking for Understanding and Assessment 20-January-2007
 Chert and Pillow Basalt World Distributions 26-October-2007
 Chert FAQ 24-August-2007
```

```
Citations for Concept Mapping 4 06-November-2007
Cookie Tectonics 20-January-2007
Cookie Tectonics Lesson Plan 4 08-June-2007
Cookie Tectonics Lesson Plan - Chinese 2007
Cookie Tectonics Lesson Plan - Spanish 4 08-June-2007
Cookie Tectonics Script 2 03-August-2007
Cookie Tectonics Video 03-August-2007
Curriculum Materials 05-December-2006
Curriculum: Alcatraz Uncovered 202-February-2008
Curriculum: Alcatraz Uncovered--Chinese 4 02-February-2008
Curriculum: Artillery, Bricks, & Co. (English) 203-October-2008
Curriculum: AZ Uncovered Student Inquiry Book--Chinese 4 02-February-2008
Curriculum: AZ Uncovered Student Inquiry Book--English 22-February-2008
Curriculum: AZ Uncovered Student Inquiry Book--Espanol 202-February-2008
Curriculum: Into the Redwood Forest 4 05-March-2008
Curriculum: Redwood Animal Guide 24-January-2008
Curriculum: Redwood Plant Guide 4 30-January-2008
Curriculum: Redwood Student Journal 24-January-2008
Curriculum: Sensible Habitats 22-January-2008
Curriculum: sh-Student Inquiry Book--English 22-January-2008
Curriculum: sh-Student Inquiry Book--Espanol 22-January-2008
Data Sheets and Rock Charateristics and Information Sheets 25-October-2007
Describing Rocks 26-October-2007
Describing Rocks handout 4 05-January-2010
Developing an Essential Question 25-May-2007
Diabase FAQ 29-August-2007
Dissonant Voices Teacher Institute 02-April-2010
DV 2 flyer - word 19-March-2010
DV 2 institute flver 19-March-2010
Edible Geology 20-January-2007
Edible Geology Charts 207-January-2010
Edible Geology Lesson Plan 4 08-June-2007
Edible Geology Lesson Plan - Chinese 🔑 08-June-2007
Edible Geology Lesson Plan - Spanish 4 08-June-2007
Edible Geology Worksheet - English 🔑 03-August-2007
Edible geology worksheet and key - Spanish 2 16-November-2007
Edible Geology Worksheets 22-January-2010
Education Vision 21-July-2006
Egret at Rodeo Lagoon 21-October-2009
Electronic Toolkits 22-May-2008
Elementary 21-July-2006
Evaluation Plan 203-November-2007
Executive Report-Evaluation Findings 4 13-November-2007
Field Observation Worksheet 25-October-2007
For Teachers 02-November-2005
Franciscan Complex Crossword 205-January-2010
Franciscan Rock Information Cards 🖺 02-November-2007
Franciscan Rocks of the Marin Headlands poster 24-August-2007
```

```
Franciscan_Geology_Glossary 4 16-November-2007
Geo-lingo Bingo Cards 4 13-June-2007
Geo-lingo Bingo Clue List 4 13-June-2007
Geo-lingo Bingo Clue Strips 4 13-June-2007
Geo-lingo Bingo Instructions 2 13-June-2007
Geologic Investigation Advertisements for Point Bonita 16-February-2010
Geology of the Golden Gate Headlands Field Guide 4 30-January-2007
Geology of the Golden Gate Headlands Poster 24-August-2007
Geology Resources 20-January-2007
Geo-speak 09-June-2007
Golden Gate Bridge Magic Window "B" 🔑 14-January-2010
Golden Gate Bridge Magic Window A 4 07-January-2010
Golden Gate Bridge Poster Magic Window "A" 4 14-January-2010
Golden Gate Bridge Poster Magic Window lesson 4 14-January-2010
Golden Gate Bridge poster magic window lesson plan 4 14-January-2010
Golden Gate Bridge Poster Magic Windows 4 16-December-2009
Golden Gate Bridge Poster Magic Windows lesson plan 🚈 14-January-2010
Granite and Granodiorite FAQ 29-August-2007
Graywacke Sandstone FAQ 29-August-2007
Green Gardens 405-December-2006
Headlands-Rotation 19-September-2008
Here's the Dirt! 21-July-2006
Honorable Duty 17-July-2009
Honorable-Duty_Online-Resources 4 01-August-2009
Honorable-Duty-Bibliography 4 01-August-2009
How to make a Magic Window 4 08-June-2007
Humanity for Habitats 21-July-2006
I Have Tectonics Card Graphics 4 13-June-2007
I Have Tectonics Card Text 4 13-June-2007
I Have Tectonics Directions 2 13-June-2007
I Have Tectonics Script 4 13-June-2007
I have tectonics spanish 🔑 18-September-2007
Imperialist 4 01-August-2009
Inquiry Spectrum 25-October-2007
Into the Redwood Forest 21-July-2006
June 2009 Teachers Institute Flyer 💾 16-April-2009
June 2011 Teacher Institute 2 11-March-2011
Lab Observation Worksheet 25-October-2007
Lesson plan for edible geology activity 16-December-2009
Lesson plan for Magic Windows — 16-December-2009
Lesson plan for Tectonic Vacation Project 15-January-2010
Lesson-Plans Honorable-Duty © 01-August-2009
Limestone FAQ 29-August-2007
Magic Window Golden Gate Bridge B 4 07-January-2010
Magic Window Inquiry Worksheet 💾 08-June-2007
Magic Windows 20-January-2007
Magic Windows Activity 4 16-December-2009
Magic windows worksheet spanish 🖺 18-September-2007
```

```
MAHE driving directions to VC 401-December-2009
Marin Headlands Driving Map 4 01-December-2009
Marin Headlands Rotation Animation 19-September-2008
National Park Labs: Milagra Ridge 🚈 05-December-2006
National Parks Labs: Presidio of San Francisco 49 05-December-2006
Nature's Classroom 21-July-2006
New Beach Ball Earth lesson plan 🖰 15-January-2010
New Edible Geology Lesson Plan 4 07-January-2010
New Golden Gate Bridge magic window A 🖺 15-January-2010
new Golden Gate Bridge Magic Window 'B" 4 15-January-2010
new Rock Talk Crossword Puzzle 4 19-February-2010
Newest Beach Ball Earth lesson plan 4 19-January-2010
Nuclear Reactions: Atomic Diplomacy in the Marin Headlands 09-June-2011
Online Games 10-July-2006
Other Resources 21-July-2006
Outdoor Labs in Pre-service Science Curriculum 20-January-2007
PAC 2011 application 🗠 20-August-2010
PAC 2011 program application 23-August-2010
PAC 2011 Program Brochure 🖺 10-August-2010
PAC Golden Gate education program application 10-August-2010
PAC_registration_2008-2009 \( \big| \) 13-September-2008
PARK Teachers at Golden Gate National Parks 13-November-2007
PARK Teachers Evaluation 03-November-2007
PARK Teachers Partner Essays 13-November-2007
Parks As Classrooms Registration Form 29-August-2007
Parks As Classrooms School Programs 2008-2009 22-August-2008
Petal Pushers 19-August-2008
Pillow Basalt FAQ 03-August-2007
Pilot Assessment 4 06-November-2007
Plan A Field Trip 21-July-2006
Planning a Place-based Inquiry Experience for Teachers 26-October-2007
Point Bonita Geologic Investigation Map 2 10-November-2009
Point Bonita Historical Information Map 4 01-December-2009
Point Bonita Topo Map 201-December-2009
Point Bonita Virtual Tour English 11-February-2010
Point Bonita Virtual Tour Spanish 11-February-2010
Point of Inquiry 30-June-2009
Post Assessment MARCH 06 🖺 03-November-2007
Post Assessment NOV 05 🔑 03-November-2007
Post Session Wrapup 🖺 25-October-2007
Pre Assessment MARCH 06 🗠 03-November-2007
Pre Assessment NOV 05 4 03-November-2007
Presidio-Marin Headlands Geology Map 26-October-2007
Program Day Checklist 4 01-December-2009
Pro-War-Buffalo-Soldier 401-August-2009
Questioning Artifacts - Federal Prison Artifact chart 4 07-May-2008
Questioning Artifacts - Indian Occupation artifact chart 407-May-2008
Questioning Artifacts - Military artifact chart 207-May-2008
Questioning Artifacts - Observation worksheet 4.07-May-2008
```

```
Questioning Artifacts Curriculum 22-May-2008
Questioning Artifacts-artifact inquiry worksheet 4.07-May-2008
Questioning the Franciscan Rocks lesson plans 4 15-January-2010
Riprap Geology Introduction 2 26-October-2007
Riprap-Lesson Plans 4 01-November-2007
Rock history cards 24-August-2007
Rock identification cards 24-August-2007
Rock Observation Cards 2 05-January-2010
Rock Talk Crossword Puzzle 205-January-2010
Rocks on the Move - Point Bonita Investigation Team Form 2 16-January-2010
Rocks on the Move - Teacher's Program Day Checklist 🚈 16-January-2010
Rocks on the Move and Traveling Trunks curriculum overview 4 16-January-2010
Rocks on the Move at Point Bonita 23-August-2010
Rocks on the Move at Point Bonita Geologic Investigation Advertisements 🕒 19-
January-2010
Rocks on the Move at Point Bonita: Keepers of the Light and Land 04-August-2009
Rocks on the Move at Point Bonita: Teachers' Resource Page 01-December-2009
Rocks on the Move at Rodeo Lagoon 29-October-2009
Rocks on the Move caregiver's note - Multilingual 4 19-January-2010
Rocks on the Move Curriculum Guide 10-November-2009
Rocks on the Move Geologic Advertisements at Point Bonita 4 16-January-2010
Rocks on the Move Investigation Sites 10-November-2009
Rocks on the Move Investigations-English 🕒 25-November-2009
Rocks on the Move Investigations-Spanish 25-November-2009
Rocks on the Move Point Ponita curriculum map 4 16-January-2010
Rocks on the Move: Beach Ball Earth 05-January-2010
Rocks on the Move: Plate Tectonics and Landscapes 21-July-2006
Roles and Responsibilities during your Marin Headlands fieldtrip 🖰 16-January-2010
ROTM Roles and Responsibilities 401-December-2009
Secondary 21-July-2006
Sensible Habitats 21-July-2006
Serpentinite FAQ 27-June-2007
Service Learning 21-July-2006
Spanish version - Rock History Cards 18-September-2007
Subduction Construction Flash 26-September-2008
Subduction Construction Game 04-September-2007
Survey Assessment 2 66-November-2007
Teaching Techniques and Tools 20-January-2007
Team investigation form 4 16-February-2010
Tectonic Decal Information Sheets group 3 29-December-2009
Tectonic Information Decals group 2 29-December-2009
Tectonic Information Sheets group 1 29-December-2009
tectonic plate map 4 14-January-2010
Tectonic Travel Decals Spanish group 1 29-December-2009
Tectonic Travel Decals Spanish group 2 29-December-2009
Tectonic Travel Decals Spanish group 3 29-December-2009
Tectonic Travel Jeopardy 16-January-2010
Tectonic Travel Journal template 15-January-2010
Tectonic Travels Crossword 605-January-2010
```

```
Tectonic Vacation Project 29-December-2009
 Tectonic Vacation Project lesson plan 15-January-2010
 template for Point Bonita geologic investigation map 占 18-February-2010
 Template for Tectonic Travel Journal 15-January-2010
 The Story Behind Cookie Tectonics 08-June-2007
 The Story Behind Edible Geology 08-June-2007
 The Story Behind I Have Tectonics 20-January-2007
 The Story Behind Magic Windows 08-June-2007
 Training on Evaluation-Part 1 13-November-2007
 Training on Evaluation-Part 2 13-November-2007
 Training on Evaluation-Part 3 16-November-2007
 Traveling Trunk rock identification key 16-January-2010
 Video - Cookie Tectonics 1 08-September-2007
 Video: Cookie Tectonics 29-August-2007
 Video: Cookie Tectonics Demonstration 24-August-2007
 Welcome to PARK Teachers Geology 20-January-2007
History & Culture
 A Guide to Architectural Styles at Golden Gate 24-June-2009
 Adolf Sutro 16-November-2006
 Alcatraz Blueprint Collection GOGA 18298 4 04-November-2008
 Alcatraz CLI Statement of Significance 29-November-2007
 Alcatraz CLI Physical History Part 2 4 29-November-2007
 Alcatraz CLI Physical History Part 3 29-November-2007
 Alcatraz Occupation 24-January-2007
 ALctraz CLI Physical History Part 1 29-November-2007
 Allen Christie PPIE Collection, GOGA 32469 4 11-March-2011
 American "Third System" Period, 1850-1884 04-April-2007
 An Integrated System of Guns 01-May-2007
 Angel Island, 1846 - 1876 23-April-2007
 Archaeology at the Golden Gate 03-May-2011
 Architectural History Overview 14-September-2009
 Archival Collection: Finding Aids 04-November-2008
 Army Life at Fort Cronkhite 30-May-2007
 Bateria de Yerba Buena, 1797 03-April-2007
 Battery Chamberlin brochure 20-April-2010
 Battery Chamberlin Preservation 19-April-2010
 Battery Townsley 30-May-2007
 Battery Townsley Preservation 02-October-2007
 Bear Flag Revolt, June 1846 03-April-2007
 Black Point Battery Archaeological Records GOGA 16050 10-August-2009
 Bridging the Past 20-January-2011
 Buffalo Soldiers 17-November-2008
 Cannons of the American "Third System" Period 24-April-2007
 Cannons of the Spanish Empire, 1628 - 1846 03-April-2007
 Castillo de San Joaquin, 1793 03-April-2007
 Chapter 1 🗠 27-November-2007
 Chapter 10 20-October-2010
 Charles Wofford Seacoast Artillery Collection GOGA 35315 10-August-2009
 Coast Guard CLI Physical History Part 1 29-November-2007
 Coast Guard CLI Physical History Part 2 29-November-2007
```

```
Coast Guard CLI Statemente of Signficance 29-November-2007
Coast Guard HSR App A & B 🗠 20-October-2010
Coast Guard HSR App C & D P 20-October-2010
Coast Guard HSR Bibliography 20-October-2010
Coast Guard HSR Intro 20-October-2010
Coast Guard HSR Part I P 20-October-2010
Coast Guard HSR Part II 20-October-2010
Cold War Era, 1952-1974 04-April-2007
Collections 08-July-2009
Colonial Revival Style 14-July-2009
Congressman Phillip Burton 03-February-2009
Creation of Golden Gate National Recreation Area 09-March-2009
Cultural Resource Management 27-July-2006
Cultural Resource Publications 26-November-2007
Defender of the Gate ch 1-3 21-September-2009
Defender of the Gate, appendix - index 21-September-2009
Defender of the Gate, ch 11 -14 21-September-2009
Defender of the Gate, ch 15-17 21-September-2009
Defender of the Gate, ch 18-20 \( \begin{aligned} \text{21-September-2009} \end{aligned} \)
Defender of the Gate, ch 21 & special studies 21-September-2009
Defender of the Gate, ch 4 -7 21-September-2009
Defender of the Gate, ch 7-10 \( \begin{aligned} \text{21-September-2009} \end{aligned} \)
Defender of the Gate, Chapter 1-3 21-September-2009
Defender of the Gate: The Presidio of San Francisco, A History from 1846 - 1995 -
Introduction - Ch. 3 11-May-2009
El Presidio de San Francisco, 1776-1846 03-April-2007
Elmer Lawrence SF EQ&F Photograph and Postcard Collection, GOGA 40028 💾 11-
Erwin Thompson Alcatraz Map Study Collection GOGA 18360 🖺 04-November-2008
Ethnohistory of the Coast Miwok 2 14-October-2010
Events - PPIE 16-July-2010
Fire Control (Aiming the Guns) 10-May-2007
Fort Baker 24-May-2007
Fort Baker CLI Physical History 🗠 29-November-2007
Fort Baker CLI Statement of Significance 29-November-2007
Fort Baker Cultural Landscape Report 🖺 21-August-2007
Fort Baker Historic Resource Study Chapter 25-February-2010
Fort Baker, Barry & Cronkhite HRS Illustrations 1-10 🖺 25-February-2010
Fort Baker, Barry & Cronkhite HRS Illustrations 11-21 25-February-2010
Fort Baker, Barry & Cronkhite HRS Maps 25-February-2010
Fort Baker, Barry, Cronkhite HRS Bibliography 25-February-2010
Fort Barry 10-February-2009
Fort Barry Balloon Hangar Historic Structure Report 4 05-November-2008
Fort Barry Balloon Hangar HSR 🔑 27-November-2007
Fort Barry HRS chapter 25-February-2010
Fort Cronkhite 29-May-2007
Fort Cronkhite Historic Furnishings Report 🔑 27-November-2007
Fort Cronkhite HRS chapter 🖺 25-February-2010
Fort Mason 04-May-2010
```

```
Fort Mason (page 2/2) 04-May-2010
Fort Mason CLI Statement of Significance 29-November-2007
Fort Point Abbreviated Historic Structure Report (2006) 5-November-2008
Fort Point, 1846-1876 05-April-2007
Fort Winfield Scott 26-April-2007
Fortifications on Alcatraz 06-April-2007
Forts Baker, Barry & Cronkhite Historic Resource Study 4 04-November-2008
GGNRA Event Ephemera Collection, GOGA 12262 2 11-March-2011
GGNRA Scope of Collections Statement 20-January-2011
GGNRA Time Line 10-March-2009
Glossary of Military Terms 24-April-2007
GOGA 35286 Nike Missile Manuals Collection with table 🖺 11-March-2011
GOGA Admin History Chapter 2 27-November-2007
GOGA Admin History Chapter 3 27-November-2007
GOGA Admin History Chapter 4 27-November-2007
GOGA Admin History Chapter 5 💾 27-November-2007
GOGA Admin History Chapter 6 27-November-2007
GOGA Admin History Chapter 7 27-November-2007
GOGA Admin History Chapter 8 27-November-2007
GOGA Admin History Chapter 9 27-November-2007
GOGA Admin History Epilogue 27-November-2007
GOGA Admin History Title and summary 27-November-2007
Greek Revival Style 24-June-2009
Harbor Defenses of San Francisco, 1891-1945 04-April-2007
History & Culture 27-July-2006
Italianate Style 25-June-2009
James Family Papers GOGA 40085 4 04-November-2008
John Muir 21-November-2006
Katharine S. Frankforter Papers & HEADLANDS, INC. Records GOGA 27066 🖺 01-
Lime Point Military Reservation 25-February-2010
Lime Point, 1866-1869 05-April-2007
Major Dana Crissy 21-November-2006
Marc S. Boatwright Alcatraz Indian Occupation Collection GOGA 35158 🕒 04-
November-2008
Marin Headlands - San Francisco Bay Geology Study Collection GOGA 32490 🖺 04-
November-2008
Mines and Submarine Defenses 01-May-2007
Mission Revival Style 25-August-2009
Muir Woods Collection, GOGA 32470 💾 11-March-2011
National Historic Landmarks 16-October-2007
Nike Ajax & Hercules Plans & Records Collection, GOGA 35344 💾 10-August-2009
Nike Missile Manual Collection GOGA 35286 🚈 04-November-2008
Ohlone Appendices A B C 20-October-2010
Ohlone Appendices D E F 20-October-2010
Ohlone Bibliography 20-October-2010
Ohlone Chapter 1 20-October-2010
Ohlone Chapter 11 20-October-2010
Ohlone Chapter 2 20-October-2010
```

```
Ohlone Chapter 3 4 20-October-2010
Ohlone Chapter 4 4 20-October-2010
Ohlone Chapter 5 4 20-October-2010
Ohlone Chapter 6 \( \bigsize \) 20-October-2010
Ohlone Chapter 7 4 20-October-2010
Ohlone Chapter 8 \( \bigsize \) 20-October-2010
Ohlone Chapter 9 4 20-October-2010
Ohlones and Coast Miwoks 07-December-2006
Parade Ground Restoration at Fort Baker 19-May-2008
People 15-June-2006
People for a Golden Gate National Recreation Area - PFGGNRA Papers GOGA 35304
№ 04-November-2008
Places 15-June-2006
Point Bonita CLI Physical History Part 1 29-November-2007
Point Bonita CLI Physical History Part 2 29-November-2007
Point Bonita CLI Statement of Significance 29-November-2007
Point San Jose, 1864 06-April-2007
Porch Reconstruction 22-September-2009
Portuguese Dairy Farmers 17-January-2007
Post Diaries, Presidio of San Francisco GOGA 32427 💆 01-April-2009
Preservation 01-October-2007
Presidio of San Francisco Historical Real Estate Files, GOGA 35159 4 08-April-2009
Presidio, 1846 - 1876 06-April-2007
Public Health Service Hospital (Marine Hospital) Records GOGA 35336 2 10-August-
2009
Queen Anne Style 14-July-2009
Restoration of Historic Ceilings 04-October-2007
Roy D. Graves Collection, GOGA 35248 2 11-March-2011
San Francisco 1906 Earthquake & Fire Stereograph Collection GOGA 35176 🕒 04-
San Francisco Bay Discovery Site: Portola Site Acquisition Monument 18-October-
San Francisco Bay Seacoast Defenses 1776-1974 02-April-2007
San Francisco Port of Embarkation National Historic Landmark Nomination Form 💾
10-May-2010
Seacoast Pres Manual Bibliography 27-November-2007
Seacoast Pres Manual Chapter 1 27-November-2007
Seacoast Pres Manual Chapter 10 A 🚈 27-November-2007
Seacoast Pres Manual Chapter 10 B 27-November-2007
Seacoast Pres Manual Chapter 2 27-November-2007
Seacoast Pres Manual Chapter 3 27-November-2007
Seacoast Pres Manual Chapter 4 27-November-2007
Seacoast Pres Manual Chapter 5 A 27-November-2007
Seacoast Pres Manual Chapter 5 B 27-November-2007
Seacoast Pres Manual Chapter 6 27-November-2007
Seacoast Pres Manual Chapter 7 27-November-2007
Seacoast Pres Manual Chapter 8 27-November-2007
Seacoast Pres Manual Chapter 9 27-November-2007
Seacoast Pres Manual Intro 27-November-2007
```

```
SF Parklands - Fort Mason 16-July-2010
 SF Parklands - Sutro Heights 16-July-2010
 Spanish-American War and the Philippine-American War, 1898-1902 24-April-2007
 Stories 01-November-2005
 Sutro District 15-May-2007
 Sutro District CLI Physical History Part 1 29-November-2007
 Sutro District CLI Physical History part 2 29-November-2007
 Sutro District CLI Physical History Part 3 29-November-2007
 Sutro District CLI Physical History Part 4 29-November-2007
 Sutro District CLI Physical History Part 5 29-November-2007
 Sutro District CLI Statement of Significance 29-November-2007
 The 1915 World's Fair 01-February-2007
 The Broderick-Terry Duel 10-September-2009
 The Dipsea Race 28-July-2010
 The History and Significance of the Adolf Sutro Historic District 4 16-November-2006
 The Men Behind the Guns 10-May-2007
 The San Francisco Port of Embarkation 05-February-2007
 The Spanish and Mexican period, 1776 to 1846 02-April-2007
 Title 20-October-2010
 What We Have Nike Pres Plan 27-November-2007
 Whitney Brothers-Cliff House Properties Drawing Collection, GOGA 35155 21-
 March-2011
 World War II Harbor Defenses 01-May-2007
 World War II Mobilization Effort 31-May-2007
 World War II Temporary Construction 14-September-2009
Nature & Science
 A Troubled Future for Golden Gate? 19-July-2008
 About the Project 18-December-2008
 Adapting to Climate Change 24-July-2008
 Alcatraz Sea Level Rise Exhibit Panel 4 30-October-2009
 Amphibians 09-May-2006
 Animals 09-May-2006
 Answers - Living With Trash 07-August-2008
 Beaches 10-June-2006
 Becoming a Carbon Neutral Park 06-August-2008
 Birds 09-May-2006
 Cape ivy control 17-January-2007
 Climate Change 08-May-2008
 Climate Change and National Parks 19-July-2008
 Climate Change in National Parks 2 11-April-2007
 Climate Change in Western National Parks 2 30-October-2009
 Crissy Field 16-January-2007
 Crissy Field Sea Level Rise Exhibit Panel 4 30-October-2009
 Diseases 24-July-2006
 Do You Part Score Card 207-August-2008
 Endangered Birds 16-June-2006
 Endangered Butterflies 11-July-2006
 Endangered Fish 07-July-2006
 Endangered Grassland Plants 25-July-2006
 Endangered Scrubland Plants 31-July-2006
 Environmental Factors 09-May-2006
```

Fire Regime 10-June-2006

Fish 09-May-2006

Forests 10-June-2006

Geologic Activity 10-June-2006

Global-Warming-and-Golden-Gate 19-July-2008

Grasses 10-June-2006

Hawk Hill 17-December-2009

Hydrologic Activity 10-June-2006

Insects, Spiders, Centipedes, Millipedes 10-May-2006

Intertidal and Subtidal Zones 10-June-2006

Keep Wildlife Wild 29-November-2007

Latest Project News 04-February-2009

Lightscape / Night Sky 10-June-2006

Lower Redwood Creek 12-January-2007

Mammals 10-May-2006

Mission Blue Habitat Restoration 16-January-2007

Mori Point 16-January-2007

Muir Beach FAQ 07-May-2009

Muir Beach FAQs 07-May-2009

Muir Beach History 07-May-2009

Muir Beach project actions 07-May-2009

Muir Beach project map <a> 04-August-2009

National Parks and Climate Change 11-April-2007

Natural Features & Ecosystems 09-May-2006

Nature & Science 04-November-2005

Nonnative Animals 26-July-2006

Nonnative Plants 26-July-2006

Nonnative Species 10-June-2006

Oceans 10-June-2006

Other Invertebrates (corals, sponges, worms, etc.) 10-June-2006

Prairies and Grasslands 10-June-2006

Presidio Bluffs Remediation 17-January-2007

Projects - Banducci Restoration 16-July-2010

Projects - Crissy Field Management 16-July-2010

Projects - Mission Blue Butterfly 16-July-2010

Projects - Muir Beach 16-July-2010

Projects - Presidio Remediation 16-July-2010

Projects - Tamalpais Valley 16-July-2010

Quiz - Living With Trash 07-August-2008

Redwood Creek Restoration at Muir Beach 02-December-2008

Reptiles 10-June-2006

Restoration & Management 12-January-2007

Rivers and Streams 10-June-2006

Sand Dunes 10-June-2006

Scrublands 10-June-2006

Sea Level Rise Exhibits 30-October-2009

Soundscape / Noise 10-June-2006

Spreading the Word on Climate Change 23-July-2008

Tamalpais Valley 19-March-2009

Trees and Shrubs 10-June-2006

Upcoming Events & Volunteer Opportunities 17-December-2008

Weather 10-June-2006

Wetlands, Marshes and Swamps 10-June-2006

```
What is Climate Change? 08-May-2008
 Wildflowers 10-June-2006
Park Management
 2003-2004 Projects 09-August-2006
 2009 Superintendent's Compendium 22-September-2009
 2010 Superintendent's Compendium 207-December-2010
 2010 Superintendent's Compendium (Exhibits) 💾 07-December-2010
 Adobe® Acrobat Reader® 29-August-2006
 Agenda: November 18, Open House 📇 12-November-2008
 Agenda: Open House 9/15/09 4 08-September-2009
 Agenda: Open House, May 18, 2010 21-April-2010
 Agenda: Open House, May 19 & 21, 2009 Details 401-May-2009
 Agenda: Open House, November 18 (details) 2 12-November-2008
 Agenda: Public Meeting 09/21/10 2 19-August-2010
 Alcatraz Island Historic Preservation and Safety Construction Project 24-July-2006
 ANPR Background 30-June-2006
 ANPR Brochure 4 30-June-2006
 ANPR Federal Register Notice Jan 2002 4 30-June-2006
 ANPR Press Release January 2002 4 30-June-2006
 ANPR Process Chart 4 07-January-2011
 ANPR Questions and Answers 4 30-June-2006
 ANPR Reference Document Links 4 09-April-2007
 ANPR Reference Documents 4 09-April-2007
 Appendix B: List of Federal Panel members 4 09-April-2007
 Banducci Location Map <a>Banducci</a> 07-August-2006
 Banducci Project Location Map 9 07-August-2006
 Beach Fire and Campfire Regulations 13-October-2008
 Big Lagoon Project Map 4 01-August-2006
 Burners Without Borders 16-October-2008
 Centennial Initiative 2016 15-August-2007
 Centennial Parks to People Initiative 24-August-2007
 Centennial Post to Park Initiative 24-August-2007
 Centennial Strategy 23-August-2007
 Centennial Trails Forever 24-August-2007
 Comments Before Meeting 20-February-2009
 Community Wildfire Protection Projects 22-August-2006
 Completed Plans and Projects 24-July-2006
 Completed Projects 20-July-2006
 Conservation Corps North Bay 03-September-2006
 Construction of a Restroom at Fort Funston 24-July-2006
 Copy of Completed Plans and Projects 24-July-2006
 Current Dog Walking in GGNRA 30-June-2006
 Current Fire Information 08-August-2006
 Current Plans and Projects 10-May-2006
 Declaration for Federal Employment - OF 306 4 15-August-2006
 Defensible Space 22-August-2006
 Dog Management 30-June-2006
 Dog Management Plan/Draft Environmental Impact Statement (DEIS) Newsletter
 13-January-2011
 Doing Business With The Park 27-September-2007
```

Draft Dog Management Plan / Draft Environmental Impact Statement (Table of Contents) 15-February-2011

Draft Dog Management Plan/Draft Environmental Impact Statement Executive Summary $\stackrel{L}{=}$ 13-January-2011

Draft Dog Management Plan/Draft Environmental Impact Statement Map 1 Vicinity13-January-2011

Draft Dog Management Plan/Draft Environmental Impact Statement Map 10 Crissy Field 2 13-January-2011

Draft Dog Management Plan/Draft Environmental Impact Statement Map 11 Fort Point 13-January-2011

Draft Dog Management Plan/Draft Environmental Impact Statement Map 12 Baker Beach 43-January-2011

Draft Dog Management Plan/Draft Environmental Impact Statement Map 13 Lands End/Fort Miley 13-January-2011

Draft Dog Management Plan/Draft Environmental Impact Statement Map 14 Sutro Heights Park 13-January-2011

Draft Dog Management Plan/Draft Environmental Impact Statement Map 15 Ocean Beach 13-January-2011

Draft Dog Management Plan/Draft Environmental Impact Statement Map 16 Fort Funston 4. 13-January-2011

Draft Dog Management Plan/Draft Environmental Impact Statement Map 17 Mori Point 13-January-2011

Draft Dog Management Plan/Draft Environmental Impact Statement Map 18 Milagra Ridge 4 13-January-2011

Draft Dog Management Plan/Draft Environmental Impact Statement Map 19 Cattle Hill/Sweeney Ridge 13-January-2011

Draft Dog Management Plan/Draft Environmental Impact Statement Map 2 Stinson Beach 13-January-2011

Draft Dog Management Plan/Draft Environmental Impact Statement Map 20 Pedro Point 13-January-2011

Draft Dog Management Plan/Draft Environmental Impact Statement Map 21

Vegetation Communities in Marin County 13-January-2011

Draft Dog Management Plan/Draft Environmental Impact Statement Map 22 Vegetation Communities in SF County 13-January-2011

Draft Dog Management Plan/Draft Environmental Impact Statement Map 23
Vegetation Communities in San Mateo County 13-January-2011

Draft Dog Management Plan/Draft Environmental Impact Statement Map 24 Marin County Sites 23-January-2011

Draft Dog Management Plan/Draft Environmental Impact Statement Map 25 San Francisco County Sites 4 13-January-2011

Draft Dog Management Plan/Draft Environmental Impact Statement Map 26 City, County, and State Parks with Dog Use Areas Marin County 13-January-2011

Draft Dog Management Plan/Draft Environmental Impact Statement Map 27 City, County, and State Parks Dog Use Areas San Francisco County 13-January-2011

Draft Dog Management Plan/Draft Environmental Impact Statement Map 3

Homestead Valley 4 13-January-2011

Draft Dog Management Plan/Draft Environmental Impact Statement Map 4
Oakwood Valley/Alta Trail 13-January-2011

Draft Dog Management Plan/Draft Environmental Impact Statement Map 5 Muir Beach 2 13-January-2011

Draft Dog Management Plan/Draft Environmental Impact Statement Map 6 Rodeo Beach 13-January-2011 **Draft Dog Management Plan/Draft Environmental Impact Statement Map 7 Marin**

Headlands Trails 4 13-January-2011

Draft Dog Management Plan/Draft Environmental Impact Statement Map 8 Fort Baker 23-January-2011

Draft Dog Management Plan/Draft Environmental Impact Statement Map 9 Fort Mason 43-January-2011

Draft Dog Management Plan/Draft Environmental Impact Statement Maps 4 13-January-2011

Draft Dog Management Plan/Draft Environmental Impact Statement Vol 1 🕒 13-January-2011

Draft Dog Management Plan/Draft Environmental Impact Statement Vol 2 🕒 13-January-2011

Draft Dog Management Plan/Draft Environmental Impact Statement Vol 2 Content13-January-2011

Draft Dog Management/Draft Environmental Impact Statement (Errata Sheet of Corrections) 23-January-2011

Draft Dog Management/Draft Environmental Impact Statement (NPS Preferred Map Alternative) 43-January-2011

Draft Dog Management/Draft Environmental Impact Statement (Quick Start Guide)

№ 13-January-2011

Draft Dog Management/Draft Environmental Impact Statement for Dog Management at Golden Gate National Recreation Area Now (Preferred Alternatives)

18-January-2011

Easkoot Creek FONSI 4 03-October-2007

Easkoot Creek Restoration EA 4 02-October-2007

Easkoot Creek Restoration Environmental Assessment 4 03-October-2007

Eucalyptus brochure 27-February-2007

Eucalyptus Newsletter 03-February-2007

Example of Thinning Treatment 4 04-November-2009

Extreme Fire Danger and Red Flag Days 26-September-2008

Feb 26 Open House Agenda 🔑 05-February-2008

Federal Laws and Regulations 28-July-2006

Federal Panel Recommendation 4 09-April-2007

Federal Panel Recommendation (FPR) 4 19-April-2007

Federal Panel Recommendation Appendix A 4 09-April-2007

Federal Panel Recommendation to GGNRA 29-October-2010

Federal Register Announcements 10-May-2006

FEIS: Marin Headlands & Fort Baker Transportation Infrastructure & Mgmt Plan (low resolution) 20-March-2009

FEIS: Marin Headlands & Fort Baker Transportation Infrastructure & Mgmt Plan (medium resolution) 20-March-2009

Final Facilitation Team Report to GGNRA 28-March-2008

Finding of No Significant Impact 4 10-October-2006

Fire - Directions to Fire Management Office 4 15-August-2006

Fire - FMU Map - Marin County 4 12-January-2009

Fire - FMU Map - San Francisco & San Mateo Counties 4 12-January-2009

Fire - Fuels Management - Fort Baker Fuel Reduction Project 🕒 31-August-2006

```
Fire - Fuels Management - Wolfback Ridge Fuel Reducation Project 4 31-August-
2006
Fire - Map: Lateral Fire 4 30-August-2006
Fire - Map: Solstice Fire 🔑 30-August-2006
Fire - News - Tam Valley 09/13/04 Public Meeting Notice 2006
Fire - Ocean Beach Fire Regulations 29-August-2006
Fire - Tam Fire Site Bulletin 4 30-August-2006
Fire - Wildland Fire Step-Up Plan 🛂 30-August-2006
Fire and Fuels Planning 08-August-2006
Fire Education 08-August-2006
Fire Education - Activities 08-March-2008
Fire Education - Publications 08-March-2008
Fire Management 08-August-2006
Fire Management Links 02-September-2006
Fire Management News and Highlights 30-August-2006
Fire Management Plan (1993) 2 30-August-2006
Fire Management Plan (1993): Environmental Assessment 1992 🕒 30-August-2006
Fire Management Plan (1993): Figure 1 4 30-August-2006
Fire Management Plan (1993): Figure 2 🚈 30-August-2006
Fire Management Plan (1993): Text and Tables 🕒 30-August-2006
Fire Management Plan (2005): Notice of Intent To Prepare an EIS 2003 🚈 30-August
-2006
Fire Management Plan (2005): Public Scoping Meeting minutes: Marin Sept. 24,
2003 4 30-August-2006
Fire Management Plan (2005): Public Scoping Meeting minutes: Pacifica Sept. 16,
2003 4 30-August-2006
Fire Management Plan (2005): Public Scoping Powerpoint Presentation, Sept. 2003
№ 30-August-2006
Fire Management Plan (2005): Record of Decision 060223 🖺 04-September-2008
Fire Management Plan EIS project home page on PEPC 30-August-2006
Fire Management Plan FEIS - GGNRA on PEPC 09-August-2006
Fire Management Plan: Op Strat (2008) 4 17-September-2008
Fire Management Plan: Op Strat (2008): App. A 🖺 17-September-2008
Fire Management Plan: Op Strat (2008): App. B 💾 17-September-2008
Fire Management Plan: Op Strat (2008): App. C 17-September-2008
Fire Management Plan: Op Strat (2008): App. D 🕒 17-September-2008
Fire Management Plan: Op Strat (2008): App. E 4 17-September-2008
Fire Management Plan: Op Strat (2008): App. E Part 1 💾 17-September-2008
Fire Management Plan: Op Strat (2008): App. E Part 10 🕒 17-September-2008
Fire Management Plan: Op Strat (2008): App. E Part 11 4 17-September-2008
Fire Management Plan: Op Strat (2008): App. E Part 12 💾 17-September-2008
Fire Management Plan: Op Strat (2008): App. E Part 13 4 17-September-2008
Fire Management Plan: Op Strat (2008): App. E Part 14 🕒 17-September-2008
Fire Management Plan: Op Strat (2008): App. E Part 15 🖺 17-September-2008
Fire Management Plan: Op Strat (2008): App. E Part 16 🕒 17-September-2008
Fire Management Plan: Op Strat (2008): App. E Part 17 🚈 17-September-2008
Fire Management Plan: Op Strat (2008): App. E Part 18 🔑 17-September-2008
Fire Management Plan: Op Strat (2008): App. E Part 19 🕒 17-September-2008
Fire Management Plan: Op Strat (2008): App. E Part 2 4 17-September-2008
```

```
Fire Management Plan: Op Strat (2008): App. E Part 20 🖺 17-September-2008
Fire Management Plan: Op Strat (2008): App. E Part 20. Marin County FMU Map
17-September-2008
Fire Management Plan: Op Strat (2008): App. E Part 20. San Francisco and San
Mateo Counties FMU Map 4 17-September-2008
Fire Management Plan: Op Strat (2008): App. E Part 21 🖺 17-September-2008
Fire Management Plan: Op Strat (2008): App. E Part 22. GGNRA FMU Vegetation
Maps 4 17-September-2008
Fire Management Plan: Op Strat (2008): App. E Part 22. Marin County FMU
Vegetation Maps 17-September-2008
Fire Management Plan: Op Strat (2008): App. E Part 22. San Francisco and San
Mateo Counties FMU Vegetation Maps 2 17-September-2008
Fire Management Plan: Op Strat (2008): App. E Part 3 17-September-2008
Fire Management Plan: Op Strat (2008): App. E Part 4 🖺 17-September-2008
Fire Management Plan: Op Strat (2008): App. E Part 5 4 17-September-2008
Fire Management Plan: Op Strat (2008): App. E Part 6 4 17-September-2008
Fire Management Plan: Op Strat (2008): App. E Part 7 17-September-2008
Fire Management Plan: Op Strat (2008): App. E Part 8 4 17-September-2008
Fire Management Plan: Op Strat (2008): App. E Part 9 4 17-September-2008
Fire Management Plan: Op Strat (2008): Appendices 2 17-September-2008
Fire Management Plan: Op Strat (2008): Ch. 1 2 17-September-2008
Fire Management Plan: Op Strat (2008): Ch. 2 🕒 17-September-2008
Fire Management Plan: Op Strat (2008): Ch. 3 17-September-2008
Fire Management Plan: Op Strat (2008): Ch. 4 4 17-September-2008
Fire Management Plan: Op Strat (2008): Chapters 1 - 4 2 17-September-2008
Fire Management Plan: Op Strat (2008): Cover 4 17-September-2008
Fire Management Plan: Op Strat (2008): Fig. 01 🖺 17-September-2008
Fire Management Plan: Op Strat (2008): Introduction 2 17-September-2008
Fire Management Plan: Op Strat (2008): Signatures 17-September-2008
Fire Management Plan: Op Strat (2008): Table of Contents 4 17-September-2008
Fire Management Plan: Operational Strategy - April 2008 17-September-2008
Fire Management Unit Maps 2 09-August-2006
Fire Management Units 09-August-2006
Fire Project Highlight: Fire Protection Enhanced for Marinview Subdivision 🕒 30-
August-2006
Fire Project Highlight: Heavy Duty Chipper 2 30-August-2006
Fire Project Highlight: Homestead Fuel Reduction 4 30-August-2006
Fire Project Highlight: Restoration after Solstice Fire Project Highlight: Restoration After Highlight: Restoration after Solstice Fire Project Highlight: Restoration After Highlight: Restoration After
Fire Project Highlight: Tested by Fire 4 30-August-2006
FIRESafe Marin 21-February-2011
FIRESafe MARIN Projects Homestead Valley 19-August-2006
FIRESafe MARIN Projects Kentfield 19-August-2006
FIRESafe MARIN Projects Marin City 19-August-2006
FIRESafe MARIN Projects Mill Valley 19-August-2006
FIRESafe MARIN Projects Muir Beach 19-August-2006
FIRESafe MARIN Projects Muir Woods Park 19-August-2006
FIRESafe MARIN Projects Sausalito 19-August-2006
FIRESafe MARIN Projects Stinson Beach 19-August-2006
FOIA: 2011 FOIA Log 20-April-2011
```

```
FOIA: NPS 2011-00246 Behm: Fort Mason Tree Inventory & Management Plan 2010
19-April-2011
FOIA: NPS 2011-00246 Behm: Transmittal Letter 19-April-2011
FOIA: NPS 2011-00257 Bowman: 2007 Incident Reports 20-April-2011
FOIA: NPS 2011-00257 Bowman: 2008 Incident Reports 20-April-2011
FOIA: NPS 2011-00257 Bowman: 2009 Incident Reports 20-April-2011
FOIA: NPS 2011-00257 Bowman: 2010 Incident Reports 20-April-2011
FOIA: NPS 2011-00257 Bowman: Transmittal Letter 20-April-2011
FOIA: NPS 2011-00313 Jay: Transmittal Letter 🗠 04-June-2011
FOIA: NPS 2011-00416 Mitchell: Fort Mason Finding Aids 4 04-June-2011
FOIA: NPS 2011-00416 Mitchell: Fort Mason Search 4 04-June-2011
FOIA: NPS 2011-00416 Mitchell: Transmittal Letter 204-June-2011
FOIA: NPS 2011-00436 Bowman: Habitat Restoration for Mission Blue Butterflies
and San Bruno Elfin Butterflies 1991 EA 🖺 02-June-2011
FOIA: NPS 2011-00436 Bowman: Sweeney Ridge EA 4 02-June-2011
FOIA: NPS 2011-00436 Bowman: Transmittal Letter 🗠 02-June-2011
FOIA: NPS 2011-0185 Plater: 2007 GGNRA Incident Reports: Pet-Leash 93 pages
(Redacted & Released) 4 12-March-2011
FOIA: NPS 2011-0185 Plater: 2008 GGNRA Incident Reports: Pet-Leash 880 pages
(Redacted & Released) 4 12-March-2011
FOIA: NPS 2011-0185 Plater: 2009 Incident Reports 771 pages REDACTED 2 12-
FOIA: NPS 2011-0185 Plater: 2010 Incident Reports 673 pages REDACTED 201-
June-2011
FOIA: NPS 2011-0185 Plater: Transmittal Letter 4 12-April-2011
FOIA: Reading Room 12-March-2011
Fort Baker 07-March-2007
Fort Baker Construction (August 20, 2007) 18-September-2007
Fort Baker Construction (September 3, 2007) 4 18-September-2007
Fort Baker Plan 24-July-2006
Fort Baker ROD 28-July-2006
Fort Barry Fuel Reduction 25-October-2007
Fort Barry Fuel Reduction Project 25-October-2007
Fort Mason Long Term Lease 24-July-2006
Fort Mason Pier Two Seismic Retrofit and Structural Repair 24-July-2006
Freedom of Information Act (FOIA) 12-March-2011
Fuels Management 08-August-2006
Fuels Reduction Projects Site Bulletin 占 30-August-2006
GGNRA ANPR Overview 4 19-April-2007
GGNRA Compendium - 2001 4 19-April-2007
GGNRA General Management Plan 24-July-2006
GGNRA legislation 4 28-July-2006
GGNRA Negotiated Rulemaking/NEPA Process Chart 22-October-2010
GGNRA Public Open House, May 20, 2008 07-May-2008
GGNRA Recommendation to NPS Director 4 09-April-2007
GGNRA Situation Assessment Report 2004 22-October-2010
GGNRA specific policies and regulations 28-July-2006
GOGA Cultural Resources 19-April-2007
GOGA Fire Management Plan on PEPC 12-September-2006
```

Golden Gate Annual Report: FY2008 12-August-2009
Golden Gate National Parks Conservancy 16-October-2008

Guide to Making Public Comments 4 31-July-2006

Headlands Institute Campus Improvement and Expansion Plan 12-August-2009 **Headlands Institute Improvements and Expansion Plan Environmental Assessment**06-June-2007

How to Stay Involved 20-July-2006

Institute at the Golden Gate \(\begin{aligned} 24-August-2007 \end{aligned} \)

Interagency Training 08-August-2006

Jobs 15-August-2006

Laws & Policies 23-April-2008

Lower Easkoot Restoration Project 24-July-2006

Lower Redwood Creek Floodplain and Salmonid Habitat Restoration - Banducci Site 24-July-2006

Lower Redwood Creek Interim Flood Reduction Measures & Floodplain Restoration 24-July-2006

Management 02-November-2005

Marin County Fire Department 03-September-2006

Marin Equestrian Plan 24-July-2006

Marin Headlands Flyer 4 24-August-2009

Marin Headlands Flyer Edit 24-August-2009

Marin Headlands Fort Baker Tranportation Plan - Public Participation 17-October-2006

Marin Headlands- Fort Baker Transportation Management Plan 24-July-2006

Marin Headlands Fort Baker Transportation Plan Alternatives 17-October-2006

Marin Headlands Fort Baker Transportation Plan Project Goals 17-October-2006

Marin Headlands Rx Flyer 4 24-August-2010

Marine Mammal Center Site and Facilities Improvement Project 24-July-2006

May 22 Open House Agenda 4 07-May-2007

Mechanical Treatment Projects Marin Drive / Miwok Fire Road 31-August-2006

Mechanical Treatment Projects Marin View 31-August-2006

Mechanical Treatment Projects Tamalpais Valley 31-August-2006

Mechanical Treatment Projects Tennessee Valley 31-August-2006

Mechanical Treatment Projects Upper Tam / Miwok Trail 31-August-2006

Milagra Ridge Flyer 24-August-2009

Milagra Ridge Rx Flyer 🗠 24-August-2010

More about the Division of Planning 20-July-2006

More Info for Feb 26 Open House 205-February-2008

Mori Point Restoration and Trail Plan 24-July-2006

Mori Point Restoration and Trail Plan Errata 4 10-October-2006

Muir_Woods_Fire_2009 1 01-October-2009

National Interagency Fire Center 03-September-2006

National Weather Service Forecast: Muir Beach 09-August-2006

National Weather Service Forecast: Ocean Beach 09-August-2006

Nat'l Fire Plan 21-February-2011

Natural Resources Overview 2 19-April-2007

NAU - ANPR Public Comment Analysis 占 10-April-2007

NAU Public Opinion Telephone Survey 2 31-October-2007

NAU Summary Presentation 10-April-2007

NAU—ANPR Public Comment Analysis 4 19-April-2007

NAU—ANPR Public Opinion Research Telephone Survey 4 19-April-2007

```
Negotiated Rulemaking Background 22-October-2010
Negotiated Rulemaking Process Chart 20-June-2006
Negotiated Rulemaking Questions and Answers Oct03 4 17-July-2006
Negotiated Rulemaking/NEPA Process Chart 17-July-2006
NEPA Definitions and Acronyms 201-August-2006
News: GGNRA-Tam Valley December 2008 20-February-2009
Northern Arizona University (NAU) Reports Summary 4 19-April-2007
NPS Fire and Aviation Management 03-September-2006
Ocean Beach Fire Rings Brochure 6 07-October-2008
Ocean Beach Foundation 16-October-2008
October 27, 2007 Meeting Summary 4 28-March-2008
Open House Agenda 06-April-2011
Open House Agenda 2/23/2010 <u>P</u> 26-January-2010
Open House Exhibit 4 01-March-2010
Open House Information 12-May-2008
Open House Project Information 22-February-2008
Open House Schedule 4 12-May-2008
Open House: November 16, 2010 (Updated) 🖺 10-November-2010
Optional Application for Federal Employment - OF 612 4 15-August-2006
Other Links 28-July-2006
Our Staff & Offices 02-November-2005
Park Maintenance Facilities Interim Relocation Project 24-July-2006
Park Planning and Projects 02-November-2005
Park Statistics 31-July-2006
PGE Jefferson Martin 230 kV Transmission Line Project Settlement Agreement 20-
July-2006
Photos of Construction 24-July-2006
Planning, Projects and Public Involvement 05-April-2007
PRES Trails and Bikeways 4 02-November-2009
Presidio Trails and Bikeways Master Plan 24-July-2006
Presidio Trust 17-September-2008
Public Involvement 30-June-2006
Public Meetings 27-July-2006
Public Open House: February 24, 2009 🖺 11-February-2009
Questionnaire for National Security Positions - SF 86 $\mathbb{L}$ 15-August-2006
Questionnaire for Non-Sensitive Positions - SF 85 🕒 15-August-2006
Ouestions and Comments 12092008 23-February-2009
Recovery Act Fuel Reduction 16-July-2010
Recovery Act Projects 03-November-2009
Redwood Creek Interim Flood Control Measures & Floodplain Restoration 🖰 03-
October-2007
Redwood Creek Vision Statement 4 02-October-2007
References 20-July-2006
Reg Neg QandAs 22-October-2010
San Francisco Public Utilities Commission 17-September-2008
San Mateo County Department of Parks 17-September-2008
Sausalito-Marin City Sanitary District New Administration Building 10-January-2007
Situation Assessment Report_redacted 49 08-October-2010
Southern Marin Fire Protection District 03-September-2006
Spare the Air Program 16-October-2008
```

Special Events After-Hours on Alcatraz Island 08-November-2006

Superintendent's Recommendation to the NPS Director 29-October-2010

Surfrider Foundation 16-October-2008

Sutro EA 27-April-2010

Sweeny Ridge Environmental Assessment 28-July-2006

Tam Events Card 28-November-2008

Tamalpais Community Services District 03-September-2006

Tamalpais Valley 19-February-2009

The Fires of 2004 30-August-2006

Upper Tam Valley ARRA 404-November-2009

Wetland and Creek Restoration at Big Lagoon - Muir Beach 24-July-2006

What happens to my comments once I submit them? 02-August-2006

What happens to my comments once they are submitted? 02-August-2006

What is my role in the planning process? 02-August-2006

Why is commenting important? 02-August-2006

Wildland-Urban Interface 08-August-2006

Your Dollars At Work 02-November-2005

Your Dollars At Work - Alcatraz Island 24-August-2006

Your Dollars At Work - Trails 22-September-2006

Your Dollars At Work - Visitor Facilities 08-August-2006

Park News

75th Anniversary of U.S. Penitentiary Alcatraz 23-July-2009

Additional Project Headlands roadwork to begin April 1 in the Marin Headlands 24-March-2010

Amgen Tour of California 03-February-2009

Archeological Stewardship Program at Lands End 13-May-2011

Archive 23-August-2007

Battery East Project 13-November-2009

Bay Area National Park Projects 23-August-2007

Bay Area National Parks Advise Visitors to Stay Off Beaches Saturday Afternoon 27-February-2010

Biography: Brian O'Neill 14-May-2009

Celebrate Earth Day All Week During National Park Week 21-April-2011

Contact Public Affairs 09-May-2006

Contract Awarded for Conzelman Road Construction in Marin Headlands 17-

December-2009

Conzelman Road Reopening in Marin Headlands 18-November-2010

Cosco Busan Incident Map 2 08-November-2007

Creating Better Parklands 17-September-2009

Deputy Superintendent Selected for Golden Gate National Recreation Area 03-September-2009

Draft Environmental Impact Statement for Dog Management at Golden Gate

National Recreation Area Now Open for Comment 14-January-2011

Draft Environmental Impact Statement for Extension of F-Line Streetcar Service to

Fort Mason Center Now Open for Comment 18-March-2011

Fireworks Program & Holiday Safety Tips in GGNRA on Fourth of July 02-July-2009

Fleet Week "Blue Angels" Traffic Advisory 08-October-2010

General Superintendent Brian O'Neill 1941 to 2009 14-May-2009

Golden Gate National Parks Conservancy Alerts Public to Mail Scam 31-July-2006

Healthy Parks Healthy People 30-March-2011

Lands End Improvements Continue with New Major Gift 07-April-2010

Leaders at Signature Environmental Forum 11-March-2010

```
Lease Awarded for Operation of Diner at Sutro Heights 16-October-2010
Marin Headlands & Fort Baker Transportation Infrastructure & Management Plan 27
-August-2009
Marin Headlands & Fort Baker Transportation Plan: Environmental Document
Released 26-March-2009
Muir Woods Shuttle Receives Regional Transit Award 04-November-2008
New Dias Ridge Trail Benefits Visitors, Wildlife 07-May-2010
News 26-July-2006
News Releases 10-May-2006
News Releases Now Available Via RSS Feed 05-February-2009
Open House: September 15, 2009 02-September-2009
Park Adventures: Fall 2007 🚈 28-August-2007
Park Adventures: Fall 2008 4 16-September-2008
Park Adventures: Fall 2009 占 18-August-2009
Park Adventures: Fall 2010 20-August-2010
Park Adventures: Spring 2007 🖺 13-February-2007
Park Adventures: Spring 2008 4 06-March-2008
Park Adventures: Spring 2009 占 12-February-2009
Park Adventures: Spring 2010 23-February-2010
Park Adventures: Spring 2011 4 18-February-2011
Park Adventures: Summer 2007 4 30-May-2007
Park Adventures: Summer 2008 6 02-July-2008
Park Adventures: Summer 2009 2 30-June-2009
Park Adventures: Summer 2010 [June, July, August] 18-May-2010
Park Adventures: Summer 2011 (June, July, August) 11-May-2011
Park Adventures: Winter 2007/2008 4 04-December-2007
Park Adventures: Winter 2008/2009 18-November-2008
Park Adventures: Winter 2009/2010 💾 17-November-2009
Park Adventures: Winter 2010/2011 (December, January, February 🕒 12-November-
2010
Park Newspaper 24-July-2006
Park Newspaper Archive 04-October-2006
Park Programs - Fall 2006 4 25-August-2006
ParkNews - Fall 2006 4 25-August-2006
Portion of Great Highway Realigned to Continue Cliff Stabilization 08-January-2010
Presido Coastal Trail Improvement Project 17-November-2009
Press Releases 24-August-2006
Project Headlands Press Conference 19-February-2010
Project Headlands roadwork to resume March 1 in the Marin Headlands 09-March-
2011
Project Headlands: 2010–2011 Road Closure Map 2 15-October-2009
Public Comments on the Draft Dog Management Plan for Golden Gate National
Recreation Area Extended by 45 Days to May 30 18-March-2011
Restaurant in GGNRA for Lease 25-February-2010
Road Improvements to Begin this Month in the Marin Headlands 19-February-2010
Salazar Urges Parents to Take Children Out to Parks 15-October-2010
Salute Veterans Enjoy the Land They've Protected 05-November-2010
Search and Rescue Teams Recover Body from Marin Headlands Cliffs 03-September-
Six 'Entrance Free' Days this Summer at Muir Woods 24-June-2009
```

```
Temporary Relocation of the Crissy Field Center During Doyle Drive Replacement
 Project 15-May-2009
 The Black Rock Premiere 29-January-2009
 Tour Operators Notice: Marin Headlands Access Impacts Start in Spring 2010 25-
 September-2009
 Trails Forever: Lands End Project Update 12-October-2006
 Volunteers Respond to President Obama's Call for Service at Golden Gate National
 Parks 25-June-2009
 Women's Leadership Forum 30-April-2009
Photos & Multimedia
 Accessible_Tour_Audio_mp3 4 04-September-2010
 Alcatraz - Accessibility 16-July-2010
 Alcatraz - Federal Prision Period 16-July-2010
 Alcatraz - Gardens 16-July-2010
 Alcatraz - Gardens Restoration Gallery 05-August-2010
 Alcatraz - Indian Occupation 16-July-2010
 Alcatraz - Military Period 16-July-2010
 Alcatraz - Nat'l Day of Service 16-July-2010
 Alcatraz - NPS Period (General) 16-July-2010
 Alcatraz Island Photo Gallery 02-May-2011
 Barnard 7-7-10 Part1 17-December-2010
 Barnard 7-7-10 Part2 17-December-2010
 Cahalan_part1 09-October-2010
 Cahalan_part2 09-October-2010
 Cahalan_transcript_part1 🗠 09-October-2010
 Cahalan transcript part2 4 09-October-2010
 Climate Update iTunes RSS Feed 209-October-2010
 Climate Update RSS 10-09-10 2 09-October-2010
 Climate Update.xml 2 07-December-2010
 Coastal Defenses - Batteries 16-July-2010
 Coastal Defenses - General 16-July-2010
 Coastal Defenses - Nike Sites 16-July-2010
 Coastal Defenses and Artillery Image Gallery 22-July-2009
 Design Volunteers In Parks Gallery 05-August-2010
 Dr. Barnard Transcript - Part 1 17-December-2010
 Dr. Barnard Transcript - Part 2 17-December-2010
 Dr. David Ackerly Interview - Part1 09-October-2010
 Dr. David Ackerly Interview - Part2 309-October-2010
 Dr. David Ackerly Transcript - Part1 209-October-2010
 Dr. David Ackerly Transcript - Part2 4 09-October-2010
 Dr. Emily Limm Interview - Part 1 13-May-2010
 Dr. Emily Limm Interview - Part 2 13-May-2010
 Dr. Emily Limm Interview - Part2 09-October-2010
 Dr. Emily Limm Interview Transcipt - Part 1 13-May-2010
 Dr. Emily Limm Interview Transcipt - Part 2 13-May-2010
 Dr. Emily Limm Transcript - Part1 209-October-2010
 Dr. Emily Limm Transcript - Part2 99-October-2010
 Dr. Johnstone Transcript - Part 1 15-February-2011
 Dr. Johnstone Transcript - Part 2 15-February-2011
 Dr. Noah Knowles Interview - Part1 09-October-2010
```

```
Dr. Noah Knowles Interview - Part 2 09-October-2010
Dr. Noah Knowles Transcript - Part1 2 09-October-2010
Dr. Noah Knowles Transcript - Part2 4 09-October-2010
Events - 1906 Earthquake 16-July-2010
Events - Notable Visitors 16-July-2010
Events - PPIE Gallery 05-August-2010
Events - SF Oil Spill Gallery 05-August-2010
Events - Spanish-American War 16-July-2010
Events - World War I 16-July-2010
Events - World War II 16-July-2010
FOBA_ Accessible _Tour_Transcript.pdf 🗠 04-September-2010
FOBA_ Walking _Tour_Transcript  4 04-September-2010
FOBA_Accessible_Tour_Transcript 04-September-2010
FOBA_Walking_Tour_Transcript 04-September-2010
Fort Baker Accessible Cell Phone Tour 08-May-2010
Fort Baker Walking Cell Phone Tour 08-May-2010
Fort Mason - Accessibility 16-July-2010
Fort Point - Accessibility 16-July-2010
Fort Point - Golden Gate 16-July-2010
Fort Point - Military Period 16-July-2010
Fort Point - NPS Period 16-July-2010
Fort Point Image Gallery 22-July-2009
General Troop Activity and Military Life Gallery Images 22-July-2009
Golden Gate Climate Update 08-May-2010
Golden Gate Climate Update logo 14-May-2010
Hanna_transcript_part1 \( \begin{aligned} & 02-December-2010 \end{aligned} \)
Hanna transcript part2 \( \bigsize 02\)-December-2010
Hannah_10-14-09_part1 1 02-December-2010
Hannah_10-14-09_part2 02-December-2010
Historic and Contemporary Events Image Gallery 22-July-2009
Johnstone 7-10-10 Part1 15-February-2011
Johnstone_7-10-10_Part2 15-February-2011
Limm part1 09-October-2010
Marcus Koenen Interview - Part1 09-October-2010
Marcus Koenen Interview - Part2 09-October-2010
Marcus Koenen Transcript - Part1 🔑 09-October-2010
Marcus Koenen Transcript - Part2 4 09-October-2010
Marin Parklands - Angel Island 16-July-2010
Marin Parklands - Fort Baker 16-July-2010
Marin Parklands - Fort Barry 16-July-2010
Marin Parklands - Fort Cronkhite 16-July-2010
Marin Parklands - Marin Headlands 16-July-2010
Marin Parklands Image Gallery 22-July-2009
Muir Woods - 100th Anniversary NM 16-July-2010
Muir Woods - Accessibility 16-July-2010
Muir Woods - Historic 16-July-2010
Muir Woods Image Gallery 22-July-2009
Multimedia Presentations 12-December-2009
Natural Resources - Scenic Views 16-July-2010
Natural Resources - Wildflowers 16-July-2010
Natural Resources Image Gallery 22-July-2009
```

```
News: Award of Merit, Muir Woods Shuttle 🗐 01-November-2008
News: Award of Merit, Muir Woods Shuttle (RealPlayer) 21-November-2008
Ocean Beach- Accessibility 16-July-2010
Photo Gallery 11-August-2009
Photos & Multimedia 11-August-2009
Presidio - Crissy Field 16-July-2010
Presidio - Fort Scott 16-July-2010
Presidio - General 16-July-2010
Presidio - Letterman Medical Campus 16-July-2010
Presidio of San Francisco Image Gallery 22-July-2009
Projects - Banducci Restoration 16-July-2010
Projects - Banducci Restoration Gallery 04-August-2010
Projects - Coastal Clean-up Day 16-July-2010
Projects - Cool Globes 16-July-2010
Projects - Crissy Field Management Gallery 05-August-2010
Projects - Fort Baker Construction 16-July-2010
Projects - Fort Baker Construction Gallery 04-August-2010
Projects - Historical 16-July-2010
Projects - Mission Blue Butterfly Gallery 05-August-2010
Projects - Mori Point 16-July-2010
Projects - Muir Beach Gallery 05-August-2010
Projects - Presidio Remediation Gallery 05-August-2010
Projects - Tamalpais Valley Gallery 05-August-2010
Projects and Planning Image Gallery 22-July-2009
Reichmuth 7-29-09 part1 21-October-2010
Reichmuth_7-29-09_part1a 21-October-2010
Reichmuth_7-29-09_part2 21-October-2010
Reichmuth 7-29-09 part2a 21-October-2010
Reichmuth_Transcript_Part 1 \(\mathbb{P}\) 21-October-2010
Reichmuth_Transcript_Part 2 4 21-October-2010
Robert Cahalan Interview - Part 1 8 08-May-2010
Robert Cahalan Interview - Part 2 3 08-May-2010
Robert Cahalan Transcript - Part 1 8 08-May-2010
Robert Cahalan Transcript - Part 2 8-May-2010
San Francisco Parklands Image Gallery 22-July-2009
San Mateo Parklands - Mori Point 16-July-2010
San Mateo Parklands Image Gallery 22-July-2009
SF Parklands - Cliff House 16-July-2010
SF Parklands - Fort Funston 16-July-2010
SF Parklands - Fort Mason Gallery 05-August-2010
SF Parklands - Fort Miley 16-July-2010
SF Parklands - Land's End 16-July-2010
SF Parklands - Ocean Beach 16-July-2010
SF Parklands - Sutro Baths 16-July-2010
SF Parklands - Sutro Heights Gallery 05-August-2010
Species of the Year 2011: Mission Blue Butterfly 11-February-2011
Test Image By Trevor Cole 31-October-2008
Trails Forever Gallery 05-August-2010
Troop Activity and Military Life 16-July-2010
Walking_Tour_Audio_mp3.zip 4 04-September-2010
Westerling_7-6-10_Part1 02-December-2010
```

```
Westerling_7-6-10_Part2 02-December-2010
 Westerling_Transcript_Part1 4 02-December-2010
 Westerling Transcript Part2 4 02-December-2010
Plan Your Visit
 10-930 rev 11-07 Special Use Permit Application 21-March-2008
 10-930 rev 11-07, special use permit application 21-March-2008
 1906 Earthquake: The U. S. Army's Role 10-March-2007
 1979 GGNRA Advisory Commission Pet Policy 4 30-June-2006
 1979 Pet Policy 4 30-June-2006
 2008 Superintendents Compendium 26-September-2008
 2009 GGNRA Compendium 22-July-2009
 2010 Compendium Amendment 20-October-2010
 2010 GGNRA Superintendents Compendium 20-October-2010
 36 CFR 2.1 1 30-June-2006
 36 CFR 2.15 30-June-2006
 36 CFR 2.2 4 30-June-2006
 36 CFR 2.34 30-June-2006
 36CFR2.1 4 30-June-2006
 36CFR2.15 20-June-2006
 36CFR2.2 — 30-June-2006
 36CFR2.34 4 30-June-2006
 36CFR7.97 24-September-2008
 Accessibility 02-November-2005
 Accessibility Definitions 06-April-2011
 Accessibility Information - Ocean Beach 22-February-2007
 Alcatraz - Accessibility 16-July-2010
 All Terrain Wheel Chair Form 2 08-June-2011
 All-Terrain Wheelchair request form 20-April-2010
 American Sign Language Interpretation 07-February-2011
 Application form for Fort Mason Chapel weddings. 4 27-September-2007
 Application form for Ocean Beach fire permit. 4 27-September-2007
 Army Life at Fort Cronkhite 31-July-2006
 ASL Request Form 4 08-June-2011 NEW!
 ASL Request Form (fixed) $\mathcal{L}$ 09-June-2011 NEW!
 Assistive Listening Program 31-January-2011
 Audio Description 31-January-2011
 Bajo Tres Banderas 24-August-2006
 Baker Beach Accessibility 02-February-2011
 Batteries to Bluffs Compendium Amendment 4 04-October-2007
 Battery Chamberlin 23-February-2007
 Battery Townsley 31-July-2006
 Beach Accessibility 31-January-2011
 Brochures 02-November-2005
 Buffalo Soldiers 22-August-2006
 Camping at Golden Gate 4 01-August-2006
 Close-up map of the Golden Gate National Parks 🔑 22-August-2006
 Cost estimates for events and filming in GGNRA 13-August-2009
 Crissy Field & Vicinity 2 30-October-2006
 Crissy Field Access 01-April-2009
```

Crissy Field WPA Use Restriction Lifted 01-May-2007 **Designations of National Park System Units 28-July-2006 Directions** 10-May-2006 **Events and Overnights on Alcatraz** 27-July-2006 Federal Register Notice of Proposed Plover Rule 20-November-2007 Fees & Reservations 02-November-2005 Filming and Photography 27-July-2006 Final Rule for Plover Protection in GGNRA 26-September-2008 Fire Rings at Ocean Beach 27-September-2007 Form: Alcatraz Overnight Application (02/2011) 4 02-November-2010 Fort Baker 24-July-2006 Fort Baker Accessibility 03-February-2011 Fort Baker Brochure 24-August-2006 Fort Baker Cell Phone Tour 08-May-2010 Fort Baker History Walk - Horseshoe Cove 23-March-2007 Fort Baker Parade Ground Walk: Innovations in Army Post Life 25-August-2006 Fort Baker Walking Tour Large Print 2 16-March-2011 Fort Baker Walking Tour. 4 16-March-2011 Fort Baker: Publications 08-May-2008 Fort Barry 18-March-2009 Fort Barry History Tour 21-January-2011 Fort Cronkhite 27-July-2006 Fort Cronkhite History Walk 22-August-2006 Fort Mason Accessibility 29-June-2009 Fort Mason Chapel Application 4 13-September-2006 Fort Mason Chapel Weddings 27-September-2007 Fort Mason History Walk 22-August-2006 Fort Mason Map 22-August-2006 Fort Point Accessibility 06-April-2009 Fort Point Accessibility Public Comment 07-May-2009 Fort_Baker_Accessible_Tour_Guide 4 03-September-2010 Fort_Baker_Walking_Tour_Guide 4 03-September-2010 Frequent Flyers 💾 29-December-2007 **GGNRA 2008 Superintendent's Compendium** 2008 30-September-2008 **GGNRA OSPU Cost Recovery Definitions** 13-August-2009 **GGNRA OSPU Cost Recovery Schedule** 13-August-2009 GGNRA OSPU Cost Recovery Schedule for Crissy Field 4 13-August-2009 **GGNRA Outdoor Weddings Information Brochure** 27-September-2007 **Golden Gate National Recreation Area Official Map & Guide** 10-July-2007 Group picnic permit application form. 4 27-September-2007 Horseshoe Cove - A Historic Marina at Fort Baker 21-January-2011 **Large Film and Photography Application** 424-October-2007 **Large Film or Photography Project Application** 4 13-September-2006 **Large Print Brochures** 01-February-2011 **Lodging** 10-August-2006 Los Pioneros de la Aviación (Español) 4 10-March-2007 Main Post Walk 4 12-May-2011 Maps 01-June-2006 Marin County Sites 28-February-2011

```
Marin Headlands Access 07-April-2009
Marin Headlands Map 2 12-May-2011
Marin Headlands Trail Map 4 22-August-2006
Media Access 31-January-2011
Memo to Lift Restriction CF 4 15-May-2008
Memo to Rescind Seasonal Restriction OB 2 15-May-2008
Memorandum May 1, 2008 🖺 01-May-2008
Mori Point 4 10-March-2007
Muir Woods - Accessibility 16-July-2010
Muir Woods Accessibility 07-April-2009
Muir Woods Audio Description 14-February-2011
Muir Woods Large Print Brochure 24-March-2011
Muir Woods National Monument Trail Map 22-August-2006
Muir Woods Trail Map 占 25-August-2006
Natural Presidio 29-December-2007
Nearby Attractions 30-June-2006
Ocean Beach Accessibility 08-June-2009
Ocean Beach- Accessibility 16-July-2010
Ocean Beach Fire Ring Flyer with Accessibility Information 11-April-2007
Ocean Beach Fire Rings (Accessible version) 23-May-2007
Ocean Beach PPA Restriction lifted 17-May-2007
Olema Valley 24-July-2006
Operating Hours & Seasons 02-November-2005
Outdoor Activities 07-September-2006
Overview Map of Golden Gate National Parks 22-August-2006
Pacific West Regional Information Center 28-July-2006
Partner Programs & Services 19-January-2011
Patriotim and Prejudice 10-May-2011
PC SHEET FINAL 4 13-May-2009
PDF MEETING ANNOUNCEMENT 4 02-November-2010
Permit application form for ash scattering in the GGNRA. 🔑 27-September-2007
Permit application form for catered picnics. 4 27-September-2007
Permit Application Forms 23-August-2006
Permit: Outdoor Weddings 27-September-2007
Permit: Picnics 408-May-2009
Permits 02-November-2005
Permits: Ash Scattering 4 30-June-2009
Permits: Outdoor Weddings (PDF) 4 30-June-2009
Phleger Estate Trail Map 4 22-August-2006
Pioneers of Flight 2 10-March-2007
Places to Go, Things to Do 01-November-2005
Plan Your Visit 21-October-2005
Presidio Map - Black & White 4 15-May-2010
Presidio of San Francisco Map 4 01-June-2006
Presidio Pad Map B&W 🔑 05-October-2010
Presidio Pad Map Color 4 05-October-2010
Protecting the Snowy Plover 4 03-November-2006
Public Meeting 4 02-November-2010
Public Meeting (SP) 2 03-November-2010
```

Public Meeting (SP) ms 03-November-2010
pUBLIC mEETING MS 02-November-2010

Public meeting ms standard 02-November-2010

Public Meeting MS(LP) 03-November-2010

Public Meeting(LP) 4 03-November-2010

San Francisco Park Sites 28-February-2011

San Mateo County 28-February-2011

Schedule Of Events 21-October-2005

Self-Guided Brochures 22-August-2006

Small Film and Photography Application 24-October-2007

Small film or photography project application 4 13-September-2006

Special Events Application for GGNRA 13-September-2006

Special Events application form 24-October-2007

Special Events in GGNRA 27-July-2006

Special Events on Alcatraz 27-July-2006

Special Park Uses Event Calendar for the Golden Gate National Recreation Area 10-

March-2009

Stinson Beach Accessibility 31-January-2011

Survivor: Life in an '06 Quake Camp 🖺 23-February-2007

Sweeney Ridge 201-August-2006

Tactile and Braille Features 01-February-2011

Tennessee Valley 06-December-2006

The 1915 World's Fair



Donate →	LogIn→	Register	GO

ome Adoptions Veterinary Hospital Programs & Services Resources Support SF SPCA About Us

Position Statement: Proposed GGNRA Dog Management Plan

Position Statement

The Golden Gate National Recreation Area (GGNRA)'s Draft Dog Management Plan, which was released in January 2011, is overly-restrictive and represents a major departure from the current, balanced use of the park. We encourage all dog-lovers to get involved by attending one of the GGNRA's public meetings or sending a letter to the GGNRA with their concerns.

Contents

Summary What You Can Do Background and History Analysis Conclusion Sources

Summarv

Currently, off-lead areas are restricted to less than 1% of park land. The plan would drastically reduce the space available to off-lead dog recreation and prohibit any sort of dog walking, including on-lead, on new lands unless an unlikely exception is made by the park service.

We believe that responsible dog ownership is entirely compatible with environmental stewardship. Thousands of guardians and their dogs use the park each day. Most are responsible and keep dogs under control. The community, including dog walking groups and the SF SPCA, has come together to create numerous resources and initiatives to encourage responsible dog guardianship. By encouraging responsible guardianship – and enforcing the law against the small minority that are irresponsible – we can protect the GGNRA's environment without the need to overcrowd dogs into an ever-smaller portion of the park.

For thirty years, the current Pet Policy has served the park, its users and the environment well. The GGNRA remains one of the best-preserved and much-beloved collections of open spaces in a major urban area. We readily accept that this plan should evolve over time to adapt to a changing population, but the GGNRA's proposal represents a major departure from the current successful model and is overly-restrictive to dog quardians.

We believe we should be seeking ways to make the San Francisco Bay Area friendlier to dog and cat guardians. The GGNRA's proposal is a step backwards for animal welfare in the Bay Area.

Back to top

What You Can Do

The GGNRA is accepting comments for 90 days on its draft management plan. Here's what you can do to protect open space for dogs and their guardians:

Write a letter to urge GGNRA to amend the plan to provide more off-lead recreation areas for dogs, open new lands to dog walking, engage with community organizations to promote responsible dog guardianship and take a more balanced approach to enforcement.

Mail comments to:

Frank Dean

General Superintendent

Golden Gate National Recreation Area

Building 201, Fort Mason

San Francisco, CA 94123-0022

Or, email comments here: http://parkplanning.nps.gov/projectHome.cfm?projectId=11759

Attend one of the public meetings to comment.

Get involved with Eco-Dog to encourage responsible dog guardianship. Find out more at www.eco-dog.org.

Hurry! The comment period has been extended to May 29, 2011.

Back to top

Background and History

Early 1970s – The Golden Gate National Recreation Area (GGNRA), including land in San Francisco, Marin, and San Mateo Counties, was created as an urban recreational park in 1972. GGNRA was formed "to expand to the maximum extent possible the outdoor recreational opportunities available in this region" and it was supposed to be part of "new national urban recreational areas that will concentrate on serving the outdoor recreational needs of the people of the metropolitan region." Land continues to be added to the GGNRA.

Late 1970s – Local citizens expressed concern when federal regulations prevented traditional activities in areas now managed by the GGNRA, and dog owners lobbied to relax federal off-leash rules. In response, the GGNRA Citizens' Advisory Committee held extensive hearings, which resulted in the 1979 Pet Policy. The Pet Policy outlined off-leash rules and defined specific off-leash areas in San Francisco and Marin Counties.

1983 – Congress mandated that all national parks must abide by the same regulations, but created the option of special rules for exceptions within individual parks. Special rules were created in the GGNRA to allow bicycles on trails and hang gliding at Fort Funston. Although the GGNRA superintendent requested a special rule for off-leash activity, there is no record of a reply. The GGNRA continued to abide by the Pet Policy until 2001.

1990s – The GGNRA began selectively closing coastal areas. In some cases the closures applied only to off-leash activity, and in other cases areas were fenced off and no activity was permitted. These closures included the coastal bluffs at Fort Funston, Ocean Beach from Stairwell 21 to Sloat, West Beach at Crissy Field, and Land's End. among others.

2000 – The GGNRA closed another 12 acres of coastal bluffs at Fort Funston. The dog-owner community reacted and filed a lawsuit to prevent the closure. A federal judge ruled that the U.S. Park Service is required to issue a public notice and allow comment before making a highly controversial change. The Park Service issued a notice, collected comments, and ultimately closed a larger area than initially proposed – and closed it permanently rather than seasonally.

2001 - The GGNRA began enforcing the leash law from the 1979 Pet Policy in all areas of the park. In response to a significant public outcry, the GGNRA began the long process of creating a special rule (see "1983" section above).

2004/2005 - Three individuals from the Crissy Field Dog Group challenged the leash citations they received at Crissy Field and appeared before the same judge who had ruled that the 12-acre closure in 2000 was illegal. The Court again ruled that the GGNRA cannot make a highly controversial change without public notice and comment, and dismissed the citations. The GGNRA ceased enforcing the leash law in areas covered by the 1979 Pet Policy (see "Late 1970s" section above). 2006 to 2010 - In 2006, the GGNRA established a Negotiated Rulemaking for Dog Management committee. After a two-year period of intense negotiations, stakeholders failed to reach a consensus. However, the GGNRA Dog Caucus did submit a Proposed Dog Management Plan at the last rulemaking committee meeting regarding various off-leash/ on-leash and no-dog options.

2011 - The GGNRA released its Draft Dog Management Plan which drastically limits off-leash areas in the park and in some cases prohibits access for dogs altogether, even on-leash.

Back to top

Analysis

We believe that the recommendations in the GGNRA Draft Dog Management Plan are overly-restrictive and represent a major departure from the current,

Currently, off-lead activity is restricted to less than 1% of the park's land. This proposal would drastically reduce the land available for off-lead recreation. The plan is difficult enough in San Francisco and Marin counties, where beloved areas like Fort Funston and Muir Beach will be restricted or off-limits to off-lead dogs. Worse, the plan leaves San Mateo with no GGNRA land that permits off-leash use.

In addition, the proposal that any new lands added to the GGNRA allow no dog walking of any sort (even on-lead) unless a specific exception is made is draconian and ignores the needs of future generations of dog quardians as the region's population grows.

The GGNRA's proposal in the event of "noncompliance" with its rules are heavy-handed and do not engage the community to find solutions. The proposal indicates that if noncompliance is observed, "...the area's management would be changed to the next more restrictive level of dog management. In this case, ROLAs [regulated off-lead areas] would be changed to on-leash dog walking areas and on-leash dog walking areas would be changed to no dog walking areas. This change would be permanent." This approach unnecessarily punishes responsible dog guardians for poor behavior by a small minority. Further, the idea that no area could ever be changed to less-restrictive rules, such as when compliance is good and environmental protection needs are reduced, is one-sided and unfair.

Responsible dog guardianship is entirely compatible with environmental stewardship.

We recognize there are guardians whom we would like to be more responsible with their dogs. But they are few in number - incidents involving dogs in GGNRA are less than 4% of all incidents in the park. Penalizing all dog guardians for the behavior of a truly small minority is not the right approach.

We have worked hard as a community to educate and encourage responsible dog guardianship. Examples include:

Community volunteer efforts to stock dog poop bags and other amenities

Launch of the Eco-Dog website (www.eco-dog.org), a community-funded online resource encouraging and educating about responsible guardianship Community educational collateral and workshops distributed and conducted by local dog walking and advocacy groups

Low-cost and free dog training classes at the SF SPCA, Marin Humane Society and Peninsula Humane Society/SPCA.

We believe this collaborative, educational approach is best and encourage the GGNRA's partnership in these endeavors as a viable alternative to simply closing areas to dogs or placing new restrictions.

The GGNRA's goal has always been to bring the park into compliance with a federal rule (36 CFR 2.15) which bans off-leash dog walking in national parks. But the San Francisco Bay Area has a unique culture, history and community. Instead of trying to force the GGNRA to look like every other national park, the GGNRA board should respect the citizens' commission of 1979 and the unique history of the land.

The proposal also ignores the needs of dog guardians with limited transportation options or with special needs, such as wheelchair access. As evidenced by the work of organizations like Pets Are Wonderful Support who support low-income disabled and senior pet owners and document the health benefits of the human animal bond, this proposed plan would limit access for an entire class of people who have few other options and depend on the current off-leash areas to keep their dogs exercised and healthy.

Back to top

Conclusion

We believe we should be seeking ways to make the San Francisco Bay Area friendlier to dog and cat guardians. The GGNRA's proposal is a step backwards for animal welfare in the Bay Area. We look forward to working with the GGNRA Board to modify its proposal to be more balanced and friendlier to dog guardians.

- 1. GNRA Draft Dog Management Plan/EIS, January 2011, Executive Summary page xiii-xiv.
- 2. Source: GGNRA Data 2001-2006

Adoptions | Veterinary Hospital | Programs & Services | Resources | Support SF SPCA | About Us Copyright © 2011 San Francisco SPCA. All Rights Reserved. Legal



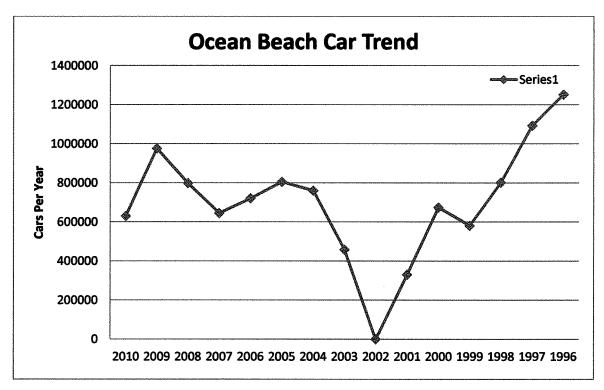


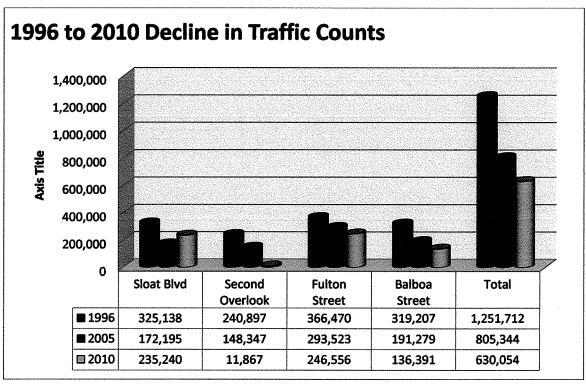




"No Action" Visitors that Dislike Dogs - Highest Level Impact Statements

Row Labels	A1 - Major Impact	A2 - Moderate Impact	A3 - Minor Impact
Marin		2	6
Alta Trail, Orchard Fire Road and Pacheco Fire Road		1	
Fort Baker			1
Homestead Valley			1
Marin Headlands Trails			1
Muir Beach		1	
Oakwood Valley			1
Rodeo Beach/South Rodeo Beach			1
Stinson Beach			1
Other			1
New Lands			1
San Mateo		1	3
Milagra Ridge			1
Mori Point			1
Pedro Point Headlands			1
Sweeney Ridge		1	
SF	1	6	4
Baker Beach to Golden Gate		1	
Crissy Field except WSP in WPA		1	
Crissy Field WPA		1	
Fort Funston	1		
Fort Mason		1	
Fort Miley			1
Fort Point			1
Lands End			1
Ocean Beach - Snowy Plover Protection		1	
Ocean Beach (except for WSP in SPPA)		1	
Sutro Heights Park			1
Grand Total	1	9	14





Off-leash Dogs or Dogs in an Area Closed to Pets Does not Automatically Represent a Significant Safety Risk

