A Public Unaware:

Leveraging Historic Importance to preserve and reuse Fort Hancock

A review of Sandy Hook's military history and National Historic Register status(s) including recommendations accepted by the Fort Hancock 21st Century Committee and forwarded to NPS for consideration to frame and advance preservation and reuse goals for the buildings at Fort Hancock

20 September 2013

Updated to comply with additional Findings and Committee Recommendations from 2 August meeting

1

Historic Context Working Group

• <u>Members:</u>

- Lillian Burry
- Mary Eileen Fouratt
- Tim Hill
- Mike Holenstein
- Guy Hembling
- Dan Saunders
- Dr. Howard Parish
- Shawn Welch coordinator
- Pete McCarthy NPS Support
- Purpose Provide detailed information and historic context analysis to support Fort Hancock 21st Century Committee fact finding, analysis, deliberations and recommendations
- The Committee established the Historical Context Working Group to (1) review the military history of Fort Hancock and Sandy Hook and present it to the Committee, and (2) develop proposals for integrating the mission and reuse of military facilities into reuse plans for Fort Hancock and the Park's interpretation at Sandy Hook.
- Revised slides will show a revision block in the upper right hand corner.

Purpose and Baseline

- <u>Purpose</u> National Historic Register <u>Landmark</u> status is the primary justification for the restoration, preservation and interpretation of the buildings of concern to the Fort Hancock 21st Century Committee.
 - The public is essentially unaware of the National Historic Register Landmark status of Sandy Hook.
- Clearly articulating the National Historic Register Landmark status to the <u>public</u>, prospective <u>partners</u> (via the REFI and other documents), <u>NPS leadership</u> and <u>Congress</u> will better frame the importance of and urgency for preserving the Historic District, which is the "town" of Fort Hancock.
- <u>Baseline Information</u>
 - In 1964, the Sandy Hook Lighthouse was listed on the National Register as a National Historic Landmark.
 - In 1980 <u>The Fort Hancock and the Sandy Hook Proving Ground Historic District</u> was listed on the National Register of Historic Places. The Historic District of 459 acres included "90 significant historic buildings and 13 Batteries dating from the last quarter of the 19th through the first half of the 20th centuries...a vital defense installation for New York city from the Civil War period through the 1950's and 60's Cold War." The District <u>encompassed much</u> <u>of that portion of the northern tip of Sandy Hook</u> that was managed by the National Park Service.
 - In 1982, The Fort Hancock and the Sandy Hook Proving Ground Historic District was nominated and ultimately
 designated as a <u>National Historic Landmark</u>. The National Historic Landmark nomination expanded the area of
 the Historic District to <u>encompass the entire Sandy Hook peninsula</u>. The Sandy Hook Lighthouse was also
 designated a National Landmark in 1964 and is thus a "Landmark within a Landmark".
 - The Chief of Military History, US Army, wrote to the FH21 Committee and DFO in April 2013 recommending the adding of "Fort Hancock" back into the name of the Sandy Hook unit based upon historic documentation and importance to the US Army's history.

The <u>Fort Hancock and Sandy Hook Proving Ground</u> and <u>Sandy Hook Light House</u> are the <u>ONLY</u> National Historic <u>Landmarks</u> within Gateway National Recreation Area.

What is a National Historic Landmark? Revised from 3 August

- ✓ <u>National Historic Landmarks</u> are the historic sites with the <u>highest level of significance</u> and receive the <u>highest level of protection</u> in the federal review process. *
- Section 106 of the National Historic Preservation Act requires that federal agencies consider the effect of their actions on historic properties. *
- ✓ When federal projects have an adverse effect on historic properties, the <u>regulations require</u> that federal agencies consult with the respective State Historic Preservation Office and Interested and Consulting parties on ways to avoid, reduce, or mitigate adverse effect son historic properties. *
- ✓ In the case of <u>National Historic Landmarks</u>, that consultation is <u>elevated</u> <u>automatically</u> to include the Advisory Council on Historic Preservation and the <u>Secretary of the Interior</u>.
 - There are <u>88,812</u> National Register listed <u>Historic Buildings, Sites and Districts</u> in the <u>USA</u>
 - There are <u>5,532</u> National Register listed <u>Historic Buildings, Sites and Districts</u> in New York
 - There are <u>1,647</u> National Register listed <u>Historic Buildings, Sites and Districts</u> in New Jersey
 - A total of <u>2,507</u> sites have been designated as <u>National Historic Landmarks</u> in the USA.
 - A total of <u>271</u> sites have been designated as <u>National Historic Landmarks</u> in New York .
 - A total of <u>57</u> sites have been designated as <u>National Historic Landmarks</u> in New Jersey .

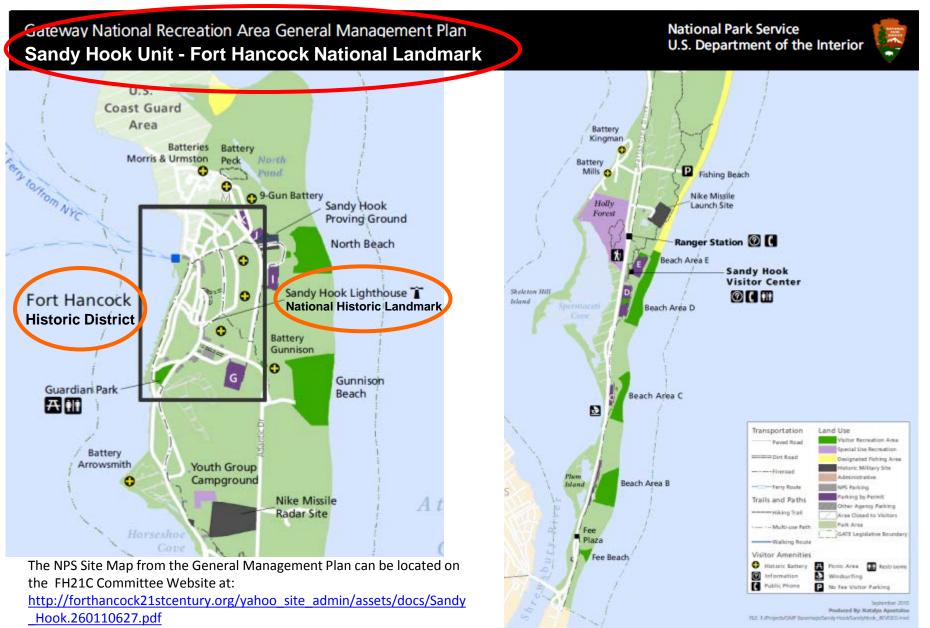
The <u>Fort Hancock and Sandy Hook Proving Ground</u> and the <u>Sandy Hook Lighthouse</u> National Historic Landmarks are in the <u>TOP 3%</u> of National Historic Register properties and districts.

Historic Context Working Group Recommendations

- 1. The Committee and NPS should emphasize the <u>Fort Hancock National Historic Landmark</u> with the <u>Sandy</u> <u>Hook Unit</u> in common NPS public documentation and maps for clarity
 - Apply the Fort Hancock National Historic Landmark designation to frame the greater Sandy Hook Unit
 - Apply the Historic District designation to frame the "main post" section of Fort Hancock as a subset of the greater "<u>Fort Hancock National Landmark and Sandy Hook Unit of Gateway National Recreation Area</u>" include the <u>Sandy Hook Lighthouse National Historic Landmark</u> on the Fort Hancock Historic District Map.
 - Emphasize Fort Hancock Historic District (FHHD) specifically as a "small town" that supported the overall installation (the "Landmark") and that it offers the same "life support, education, cultural and recreation opportunities" to a renewed public presence as it did during its service to the Army
- 2. The Committee should reflect the Historic Landmark and Historic District designations in all future products (such as the REFI) to highlight the high significance (**Top 3% of Historic Register Sites**) and importance of preservation and reuse, highlighting how the "District" is a subset of and supports the larger "Landmark" and garners its importance from the overall "Landmark" designation.
- 3. NPS should ensure both the National Historic District and the National Historic Landmark designations are correctly nested and identified on all maps, documents and signs describing Sandy Hook.
 - NPS create a brochure to synthesize the history of Sandy Hook and the Historic Landmark (Fort Hancock) and develop a plan for a broad dissemination to inform the public of the rich history so contained and legal protection mandates
- 4. NPS should ensure the General Management Plan (GMP) fully describes and ascribes the Fort Hancock and Sandy Hook Proving Ground National Landmark status to the entirety of the Sandy Hook Unit.

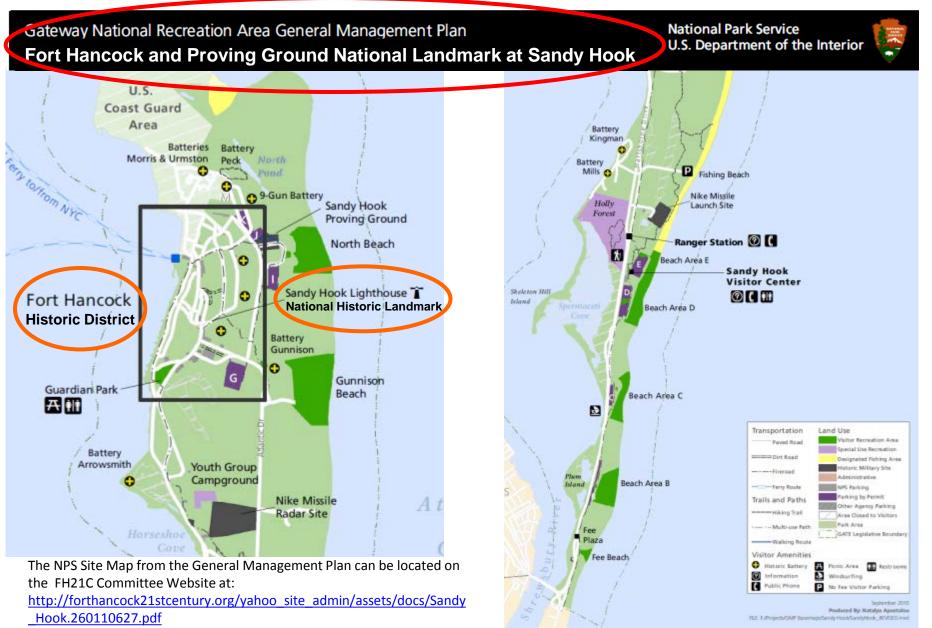
Example Sandy Hook Map Update

Fort Hancock National Landmark at Sandy Hook - Option A



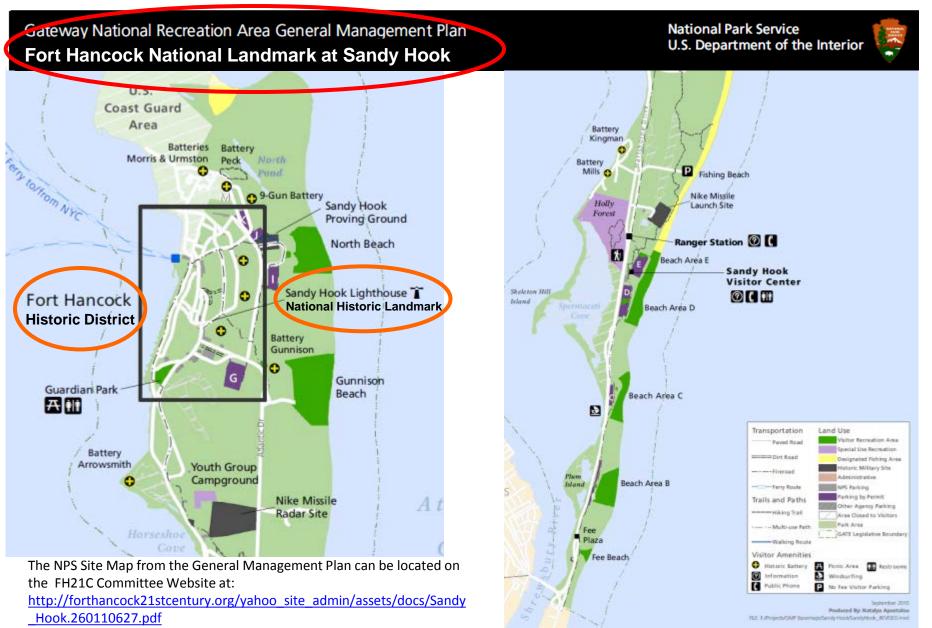
Example Sandy Hook Map Update

Fort Hancock National Landmark at Sandy Hook – Option B



Example Sandy Hook Map Update

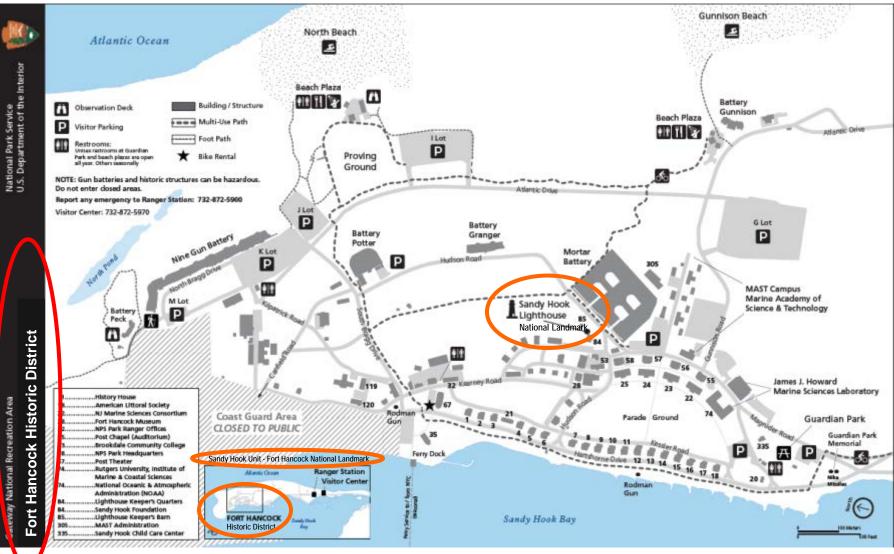
Fort Hancock National Landmark at Sandy Hook - Option C



8

Example Fort Hancock Map Update

Fort Hancock Historic District



The Current NPS Site Map from the General Management Plan can be located on the FH21C Committee Website at: http://forthancock21stcentury.org/yahoo_site_admin/assets/docs/Fort_Hancock_Tear_Off_Map.260105636.pdf

Historic Context Working Group Recommendations

- 5. The NPS should identify the significance of the Historic Landmark status when building and presenting President's Budget justification material for congress for one time capital investment in restoration of historic structures within the Committee's purview.
- 6. NPS should facilitate the reinstatement of an appropriate museum within the Fort Hancock Historic District (FHHD) that supports the original intent of the enabling legislation (interpretation of Sandy Hook's history) and the intent of the former Army/NPS facility on main post Fort Hancock (i.e., FHHD). This will provide:
 - A resource to <u>Partners</u> that are re-using selected main post buildings
 - A physically accessible source of information for <u>Partners</u> and the <u>Public</u> that is greater than "sign post level" detail related to the history of the greater Fort Hancock (the Historic District and Landmark) and other key facets of the Sandy Hook peninsula.
 - Provides the ability for the <u>Partners</u> and the <u>Public</u> to see rare historic artifacts and documents directly related to the history of the Sandy Hook peninsula within the Fort Hancock/Sandy Hook boundaries
 - Provisioning of a small gift shop within the Museum, similar to the previous museum gift shop run by Eastern National, will further support <u>partners</u>, the <u>public</u> and historic <u>interpretation</u>.

National Register of Historic Places Designations

Revised from 3 August

- Sandy Hook contains several National Historic Designations:
 - The Fort Hancock U.S. Life Saving Station Historic <u>DISTRICT</u>.
 - The Fort Hancock and Sandy Hook Proving Ground Historic <u>DISTRICT</u>
 - The Fort Hancock and Sandy Hook Proving Ground Historic LANDMARK
 - Sandy Hook Light House LANDMARK
 - Sandy Hook Archeological <u>SITE</u>
- Searches must be conducted separately using "Fort Hancock" and "Sandy Hook" to get all sites within the Sandy Hook unit.
- The most significant and encompassing designation is the <u>LANDMARK</u>.
- The <u>LANDMARK</u> designation for Fort Hancock applies to the entire Sandy Hook peninsula.
- Each of these designations can be found on NPS websites .
 - Detailed information is found on the NPS National Register of Historic Places pages
 - These documents are over 50 pages each, well researched and foot noted.
 - These documents were the primary justifications for the Secretary of the Interior to confer National Landmark status to Fort Hancock and the whole of Sandy Hook.

Finding National Historic Districts and Landmarks

- The National Register of Historic Places is on-line and contains key information on each approved nomination to the register.
- To find a nomination and additional detailed information on Historic Districts and Historic Landmark sites, the webpage at the right must be accessed.
- There are two different NPS search pages related to historic sites.
- The one at right will retrieve key National Register documentation.
- The other NPS search webpage will reveal status reports and summation pages only.
- There are over 88,000 sites, buildings and districts listed on the Register.
- Only ~2,500 landmarks are listed.

nps.gov			Park Service artment of the Interior
	National Register of Historic Places NPS Focus		
HOME			
BROWSE	Resource Name		
ADVANCED SEARCH			
DOWNLOAD CENTER			
ABOUT		⊙and Onot Oor	
STATUS	Geographic Location		
HELP	State and Cour	ntv	
Contact Us		Oand Onot	Oor
Find A Park	State and City		
History & Culture		⊙and Onot	Oor
Nature & Science	NPS Park Name		
Education & Interpretation			
	Terrà Terrà (To start: type in a search term abo	ove like lighthouse or monument.)	
Freedom of Information	Act Privacy Policy	Disclaimer	Accessibility
Last updated: 07/13/13			73

Finding National Historic Districts and Landmarks

• The results of a search for Sandy Hook will bring you to the page below:

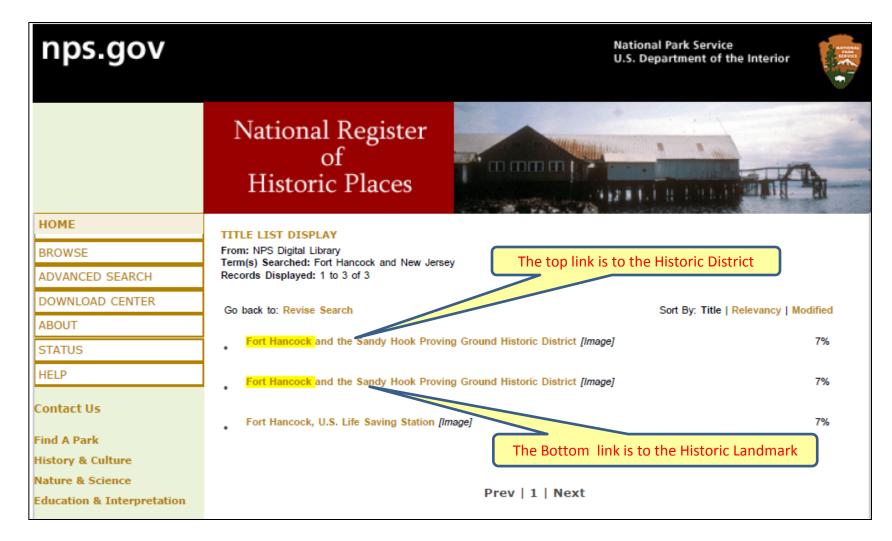
Revised from 3 August

nps.gov		National Park Service U.S. Department of the Interior
	National Register of Historic Places	
HOME	TITLE LIST DISPLAY	
BROWSE	From: NPS Digital Library	The ten link is to the Historic District
ADVANCED SEARCH	Term(s) Searched: sandy hook and New Jersey Records Displayed: 1 to 5 of 5	The top link is to the Historic District
DOWNLOAD CENTER	Go back to: Revise Search	Sort By: Title Relevancy Modified
ABOUT	Go back to, Revise Search	Soft By. The Relevancy Modified
STATUS	Fort Hancock and the Sandy Hook Proving	Ground Historic District [Image] 8%
HELP	Fort Hancock and the Sandy Hook Proving	Ground Historic District [Image] 8%
Contact Us Find A Park	Sandy Hook Archeological Site [Image]	8%
History & Culture	Sandy Hook Light [Image]	The Bottom link is to the Historic Landmark
Nature & Science	•	
Education & Interpretation	Sandy Hook Light [Image]	8%
		This is the Light House Historic Landmark Prev 1 Next

This material can be located on the NPS Website at: <u>http://nrhp.focus.nps.gov/natreghome.do?searchtype=natreghome</u>

Finding National Historic Districts and Landmarks

• The results of a search for Fort Hancock will bring you to the page below:



What is a Historic District?

• The basic definition of a Historic District is:

A district possesses a significant concentration, linkage, or continuity of sites, buildings, structures, or objects united historically or aesthetically by plan or physical development

• The NPS further states:

A district derives its importance from being a unified entity, even though it is often composed of a wide variety of resources. The identity of a district results from the interrelationship of its resources, which can convey a visual sense of the overall historic environment or be an arrangement of historically or functionally related properties. For example, a district can reflect one principal activity, such as a mill or a ranch, or it can encompass several interrelated activities, such as an area that includes industrial, residential, or commercial buildings, sites, structures, or objects. A district can also be a grouping of archeological sites related primarily by their common components; these types of districts often will not visually represent a specific historic environment.

National Historic District Documentation

- The webpage to access the Historic District nomination information is at the right.
- Two URLs are located on this page as well as additional nomination information.
- One URL provides the Historic District nomination package (detailed description of the site).
- The other URL provides photographs of the Historic District buildings.
- This page is only accessed as the result of a search. The link to the page changes each time a search from the search page is performed.
- It is very easy to miss the differences in these two pages.

National Register of Historic Places Interplaces HOME PUL RECORD DISPLAT ROWAL ADVANCED SEARCH CHURECOND DISPLAT COMPLICAD CENTER Classe for it of is high Signal Liney ADVANCED SEARCH Construction COMPLICAD CENTER Classe for it of its high Signal Liney ADVANCED SEARCH Construction Construction Classe for its high Signal Liney ADVANCED SEARCH Construction Construction Classe for its high Signal Liney Construction Construction Signal Register Construction Construction Signal Register - Construction Signal Register Construction Signal Register Construction Signal Register Reserver Construction Signal Register - Construction Signal Register Reserver Construction Signal Register - Construction Signal Register Reserver Construction Signal Register - Construction Signal Register Reserver Construction Signal Register Reserver Construction Signal Register Reserver Const	nps.gov			National Park Service U.S. Department of the interio	
FULL RECOND DISPLAY ADVANCED SEARCH COVENCIAD CENTER ABOUT STATUS Its J Contact US Kitsony & Calture Market & Science Downer & Science Dial Days			of 👘 🔤		
BROWSE Correct Description Description <td>HOME</td> <td>FULL RECORD DI</td> <td>SPLAY</td> <td></td> <td></td>	HOME	FULL RECORD DI	SPLAY		
DOWNLOAD CENTER Status ADUT Status STATUS III. Contact US III. Kind A Park III. Status III. Education & Later status I. Crosse the option for Addamentation Number & Science III. Education & Later status III. Education & Later status Bright QVe and plaque status Object III. Education & Later status Bright QVe instatus IVI. III. Education & Later status IIII. IVI. Education de la contense IVI. E	BROWSE				
DOWNLOAD CENTER Go lack to Title List [Review Seach ABOUT Status STATUS Image: Status Hill D Status Status Status Status Status Kalar A Park Status	ADVANCED SEARCH				
STATUS Providenced viewing install Djyke knowser plagin. TREP . Croces the option for Automatization Contact US . Loces the option for Automatization Name & Science . Sociel City and plagin help Detections & Interpretation . Croces the option for Automatization Detections & Interpretation . Sociel City and plagin help Divide thread . Croces the option for Automatization Divide thread . Croces the option for Automatization Detections & Interpretation . Croces thread Divide thread . Croces thread <t< td=""><td>DOWNLOAD CENTER</td><td>Go back to: Title L</td><td>st Revise Search</td><td></td><td>Next Postoria</td></t<>	DOWNLOAD CENTER	Go back to: Title L	st Revise Search		Next Postoria
Status I. Cooke the option for Autoinstatistion File D I. Shoke the option for Autoinstatistion Status & Science I. Shoke the option for Autoinstatistion Status & Science I. Shoke the option for Autoinstatistion Status & Science I. Shoke the option for Autoinstatistion Status & Science I. Shoke the option for Autoinstatistion Status & Science I. Shoke the option for Autoinstatistion Status & Science I. Shoke should 20 seconds Status & Science I. Science the option for Autoinstatistion Status & Science I. Science the option for Autoinstatistion Status & Science I. Science the option for Autoinstatistion Status & Science I. Science the option for Autoinstatistion Status & Science I. Science the option for Autoinstatistion Status & Science I. Science the option for Autoinstatistion Status & Science I. Science the option for Science status Status & Science I. Science the option for Autoinstatistion URL Inter/Infort/fort.Science.nps.gov/doces/NRHP/Prevt/ScienceScience URL: Inter/Infort.forcus.nps.gov/doces/NRHP/Protos/Science.science Science & I. Altoinstate access Restrictions:	ABOUT				
Contact. Us it takes about 20 seconds it take will open in a tere breseer window it take will o	STATUS	The second secon	For advanced viewing install D	Vu browser plugin.	
Contact Us Iteles abox 20 seconds A box 10(vs and plags help A box 10(vs and plags help Find A Park Choose format: Pro 1 0(vs <l< td=""><td>HELP</td><td>Barry Barr</td><td>1. Choose the option for Au</td><td>scinetallation</td><td></td></l<>	HELP	Barry Barr	1. Choose the option for Au	scinetallation	
Find A Park A beaut D(Vu and plages help Discuss format: PC 1 DVU Education B: Interpretation Choose format: PC 1 DVU For advanced viewing install D(Vu browser plages. A beaut D(Vu and plages help Decise format: PC 1 DVU Choose format: PC 1 DVU Explicit D(Vu and plages help Advanced Viewing install D(Vu browser plages. A beaut D(Vu and plages help Decise format: Advanced D(Vu and plages help Decise format: Advanced D(Vu and plages help Decise format: Decise D(Vu and plages help Decise D(Vu and plages help Decise D(Vu and plages help	Contract U.S.	7 L-R D1:	2. takes about 20 seconds		
History & Culture Nature & Science Choose format: JPG 10000 Begin D000 install Education & Interpretation For advanced viewing install D000 involve phagin.	condct us	And the second second	3. About D(Ve and plugin I	help	
About 20 interpretation JPD 1000 About 20 interpretation Image: A Science Education & Interpretation Image: A Science Education & Interpretation Image: A Science Education & Interpretation Image: A Science Image: A Science Education & Interpretation Image: A Science		Chores format	Burla Bills Install		
Education & Interpretation Ed			Degin Ofve metas		
For advanced viewing install DJVW browser plugin. Choose format UPC 1 DJVW Drotsee format Drotsee format UPC 1 DJVW Drotsee format Subject: EVENT Subject: MILITARY Subject: SOCIAL HISTORY					
1. bites about 20 seconds Choose format JPG 1 Option Labout D(Vu and phages help					

Historic District indicator

National Historic District Documentation

- When the top URL is opened, a PDF document package of the Historic District Nomination is opened.
- The top of the first page of the Historic District document is pasted below.
- The Historic District appears to have been approved on 24 April 1980 and posted to the Register.

Form No. 10-306 (Rev. 10-74)			
UNITED STATES DEPARTMEN NATIONAL PARK		FOR NPS USE ONLY	
NATIONAL REGISTER OF		RECEIVED OCT 1 0 1979	PR 2 4 1980
INVENTORY NOMI FOR FEDERAL PR	•	DATE ENTERED	11 L 4 1980
	NS IN HOW TO COMPLETE A	ATIONAL REGISTER FORMS	
1 NAME HISTORIC	,		
Fort Hancock and the S AND/OR COMMON	andy Hook Proving Groun	nd Historic District	
Fort Hancock		· · · · · · · · · · · · · · · · · · ·	
2 LOCATION NJ	34		
Sandy Hook, State Rout		NOT FOR PUBLICATION CONGRESSIONAL DISTRIC	CT
Highlands Flint Hanc	and vicenity	3	
STATE	CODE	COUNTY	CODE
New Jersev		Monmouth	25

Key Points in National Historic District Nomination

• The overarching language of the Historic District Nomination follows:

Fort Hancock and the Proving Ground Historic District, located at Sandy Hook, New Jersey, is part of the Sandy Hook Unit of Gateway National Recreation Area. A section (97.1 acres) at the north-western part of the Hook, which is under the jurisdiction of the U.S. Coast Guard, is historically part of the Fort Hancock and Proving Ground Area, but is not part of the Historic District. The District extends from the entrance of Fort Hancock (see enclosed USGS map and Site Plan of Fort Hancock) to the boundary line between the Coast Guard and the District, making a total of approximately 380 acres. It contains 90 significant historic buildings and 13 Batteries dating from the last quarter of the 19th through the first half of the 20th centuries. These structures reflect the history of the U.S. Army's Ordnance Department Proving Ground and Fort Hancock Military Reservation, a vital defense installation for New York City from the Civil War period through the 1950's and 60's Cold War.

There are eight significant sites (79 acres) south of Fort Hancock, which are located outside the contiguous boundary of the District: Nike Radars; Nike Silos; Battery Kingman, Battery Mills, Battery Arrowsmith; Radar Equipment Site; and TNT Igloos and the Water Treatment and Pumping Plant Station Complex.

- The nomination separates a portion called the "Fort Hancock Historic District" from the overarching Fort Hancock and Sandy Hook. The contiguous portion of the district is essentially the Main Post area. Many facilities and fortifications outside of the contiguous section are also part of the district. The District excludes the US Coast Guard Station and the majority of the acreage of the entire Fort Hancock area.
- A Historic District is focused on buildings and structures which is a subset of the entire location which is the "installation" known as Fort Hancock.

National Historic Landmark Documentation

- The webpage to access the Historic Landmark nomination information is at the right.
- Two URLs are located on this page as well as additional nomination information.
- One URL provides the Historic Landmark nomination package (detailed description of the site).
- The other URL provides photographs of the Historic District buildings.
- There are two differences to this page form the Historic District page.
- One is the top URL accesses the Historic Landmark nomination
- The other is the notation that indicates this is the Historic Landmark system information
- This page is only accessed as the result of a search. The link to the page changes each time a search from the search page is performed.

nps.gov		National Park Service U.S. Department of the Interior
		ll Register of ic Places
HOME BROWSE ADVANCED SEARCH	FULL RECORD DS Current Record: 2 of	SPLAY 7 3 In NPG Digital Library
DOWNLOAD CENTER	Go back to: Title L	Jet Review Search Province Record Next Record
ABOUT	1	
STATUS	Toronto - Al	For advanced viewing install DJVu browser plugin.
HELP	ALCONT.	1. Choose the option for Autoinstallation
	12232	2. Lakes about 20 seconds
Contact Us	Charles and the second second	3. About DVvs and plugin help
Find A Park	Choose format	
History & Culture Nature & Science	JPC DIVU	Begin Djvu instat
Education & Interpretation		
		For advanced viewing install DJVu browser plugin.
	Chennethen	1. Choose the option for Autoinstatiation
	Contraction of the local division of the loc	2. takes about 20 seconds
	Choose format	3. About Djivle and plugin help
	THE LEAN	Tegin Dyva Install
	Fort Hand	cock and the Sandy Hook Proving Ground District [Image]
	URL:	http://pdfhost.focus.nps.gov/docs/NHLS/Text/80002505.pdf Unix will open in a new broker window
	URL:	http://pdfhost.focus.nps.gov/docs/NHLS/Photos/80002505.pdf
	Publisher:	Unk will open in a new browser window National Park Service
	Published:	04/24/1980
	Access:	Public access
	Restrictions:	All Rights Reserved
	Format/Size:	Physical document with text, photos and map
	Language:	eng: English
	Note:	NJ 36
	Item No.:	80002505 NHLS (National Historic Landmark System)
	Subject:	EVENT
	Subject:	ENGINEERING
	Subject:	MILITARY
	Subject:	SOCIAL HISTORY
	Subject:	DISTRICT

Historic Landmark notation

National Historic Landmark Documentation

- When the top URL is opened, a PDF document package of the Historic LANDMARK Nomination is produced.
- The two forms look very similar, and one must be very careful to see the differences between the District and Landmark nomination forms.

NPS Form 10-900 (7-81)	National Historic Landmarks Nomination Federal Agency Nomination Revised November 9, 1982	OMB NO. 1024-0018
United State National Park	es Department of the Interior	EXP. 12/31/84
	Register of Historic Places	received
See instructions	ry—Nomination Form in How to Complete National Register Forms –complete applicable sections	date entered
1. Name		nd Historic District
1. Name	e	nd Historic District
1. Name	e Fort Hancock and the Sandy Hook Proving Groun Fort Hancock	nd Historic District
1. Name	e Fort Hancock and the Sandy Hook Proving Groun Fort Hancock	nd Historic District not for publication
1. Name historic and/or common 2. Loca	Fort Hancock and the Sandy Hook Proving Groun Fort Hancock tion Sandy Hook, State Route 36	

Key Points in National Historic Landmark Nomination

• The Historic Landmark Nomination as submitted in 1982 follows:

Fort Hancock and the Proving Ground Historic District, at Sandy Hook, New Jersey, is part of the Sandy Hook Unit of Gateway National Recreation Area. A section (97.1 acres) at the north-western part of the Hook, which is under the jurisdiction of the U.S. Coast Guard, is historically part of the Fort Hancock and Proving Ground Area, and is part of the Historic District. The District includes the entire area of Sandy Hook including all National Park Service, United States Coast Guard, United States Army and State of New Jersey Property. It contains approximately 110 significant historic buildings and 16 Batteries dating from the last quarter of the 19th through the first half of the 20th centuries. These structures reflect the history of the U.S. Army's Ordnance Department Proving Ground and Fort Hancock Military Reservation, a vital defense installation guarding New York City from 1895 through the 1950s and 60s Cold War era until 1974.

- This document states all of Sandy Hook, to include the US Coast Guard Station, Army Reserve (which operated some historic facilities at Fort Hancock into the 1990s), State of New Jersey and other tenant organizations constituted the entire <u>Landmark</u>.
- The Landmark name is "FORT HANCOCK AND SANDY HOOK PROVING GROUND HISTORIC DISTRICT" and the date of addition to the register as a historic landmark is 17 Dec 1982.
- NPS list of New Jersey National Landmarks: <u>http://www.nps.gov/nhl/designations/Lists/NJ01.pdf</u>

National Park Service

Kids

Page 5

About Us

Teachers

Get Involved

Page 4



Find a Park Discover History

ry Explore Nature

Page 1

Page 6

e Working with Communities

Page 2

Page 7

QUICKLINKS

Home	

About NHL Program

NHL Benefits

Contacts

Overview

Eligibility

Initial Inquiry

Researching a Site

Compiling Research

Drafting a Nomination

Submittal of Nomination

Editorial Review

Committee Review

National Historic Landmarks Program

Page 3

Page 8

Page 1: What is a National Historic Landmark?

A National Historic Landmark (NHL) is a historic building, site, structure, object, or district that represents an outstanding aspect of American history and culture. There are over 2,500 properties designated National Historic Landmarks.

NHLs may:

· be a property with the strongest association with a turning point or significant event in our nation's history.

· be the best location to tell the story of an individual who played a significant role in the history of our nation.

 \cdot be an exceptional representation of a particular building or engineering method, technique, or building type in the country

· provide the potential to yield new and innovative information about the past through archeology.

The National Historic Landmarks Program is a Federal designation program.

This material can be located on the NPS Website at: <u>http://www.nps.gov/history/nhl/tutorial/About/About1.htm</u>. Additional material can be located at: <u>http://www.nps.gov/history/nhl/whatis.htm</u> and the brochure can be found at <u>http://www.nps.gov/history/nhl/publications/Brochure.pdf</u>

Fort Hancock and Sandy Hook Key Findings (1 of 5)

- Sandy Hook has served military purposes beginning in the late 1600s.
- Government and Military ownership prevented development of the Sandy Hook peninsula beyond that required for effective defensive fortifications (gun and missile batteries), support facilities and the Sandy Hook Proving Ground.
- The buildings that the FH21 Century Committee are charged with developing recommendations for viable reuse and preservation were all built and operated during the time when the Military Reservation was an active Army installation named "Fort Hancock".
- The naming of the Sandy Hook Military Reservation as "Fort Hancock" in 1895 coincides with the start of construction of these buildings.
- Fort Hancock and Sandy Hook Proving Ground Historic District is listed as a <u>National Historic</u> <u>Landmark</u>.
 - This is the <u>second highest level</u> of <u>historic designation</u> in the United States of America.
 - The highest level is <u>National Monument</u> there are 108 designated.
 - Fort Hancock and Sandy Hook Proving Ground Historic Landmark District and the Sandy Hook Light House are the only Landmarks in Gateway.

Key Findings (2 of 5)

- The public is generally unaware of the two historic designations, their significance, and that Fort Hancock and Sandy Hook are essentially the same geographic location within the designation "National Historic Landmark".
- NPS is charged directly in GNRA enabling legislation to inventory and evaluate all sites with potential historic and cultural significance and develop programs for restoration and interpretation.
- The Historic Landmark designation makes Fort Hancock and Sandy Hook at large the most significant historic property in Gateway. By the standards of the Historic Preservation Act, the preservation and interpretation of the Fort Hancock and Sandy Hook Proving Ground Landmark (all of Sandy Hook Unit) should be the top NPS preservation priority within Gateway.
- National Historic Landmarks are nationally significant historic places designated by the Secretary of the Interior because they possess exceptional value or quality in illustrating or interpreting the heritage of the United States. Federal projects that affect <u>National Historic</u> <u>Landmarks are held to a higher standard of review to ensure that the significance of the</u> <u>resource is protected</u>.

^{*} Source: Daniel Saunders, Administrator & Deputy State Historic Preservation Officer New Jersey Historic Preservation Office

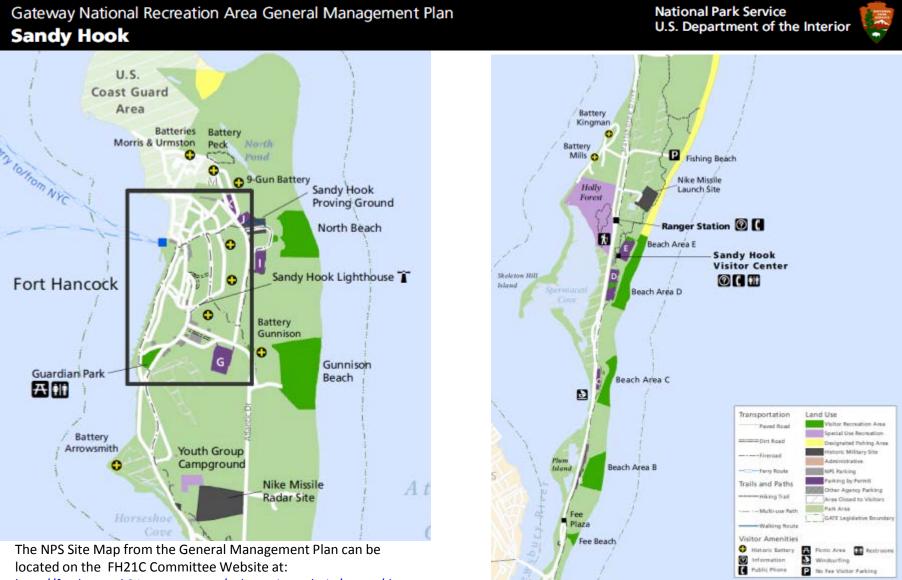
Key Findings (3 of 5)

- The administrative legislation requires NPS to specifically name the "World War Veterans Park at Miller Field".
 - An NPS naming citation <u>World War Veterans Park at Miller Field</u> is found on the Entrance Sign and at <u>http://www.nps.gov/gate/planyourvisit/thingstodostatenisland.htm</u>



- A congressional attempt to rename Great Kills as "World War II Veterans Memorial Park at Great Kills" was unsuccessful due to the lack of a military connection to the specific location. <u>http://www.gpo.gov/fdsys/pkg/CRPT-106srpt212/html/CRPT-106srpt212.htm</u>
- The Army formed a museum in 1968 and the NPS maintained that museum until approximately 2008. The NPS currently does not appear to have plans to reopen the museum at Fort Hancock and its building is now available for re-use.

NPS GNP map of Sandy Hook - Key Findings (4 of 5)

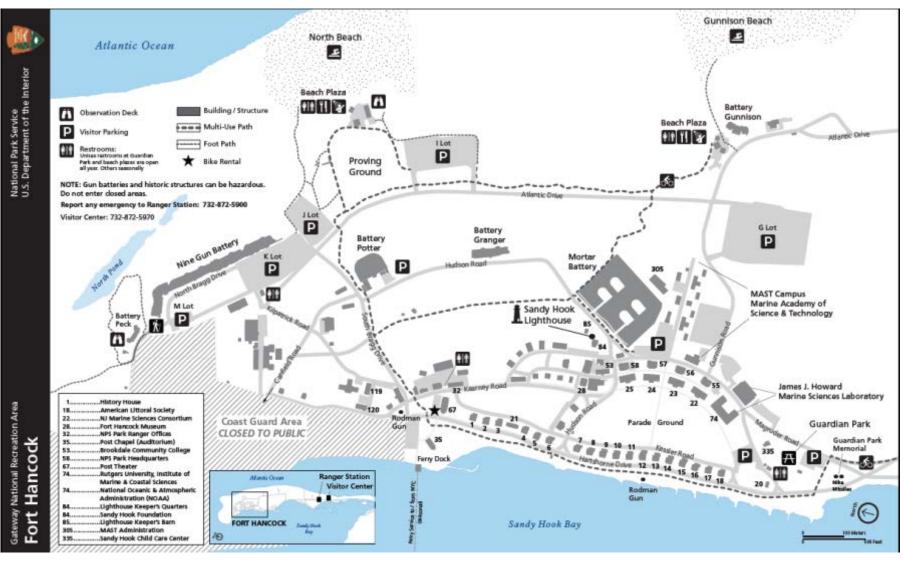


http://forthancock21stcentury.org/yahoo_site_admin/assets/doc s/Sandy_Hook.260110627.pdf

Produced By: Natalya Aportolas

THE E-Projects/GWP Datemaps/Genily Plank/Genily/Back REVICED even

NPS public map of "Fort Hancock" - Key Findings (5 of 5)



The NPS Site Map from the General Management Plan can be located on the FH21C Committee Website at: http://forthancock21stcentury.org/yahoo_site_admin/assets/docs/Fort_Hancock_Tear_Off_Map.260105636.pdf

Key Tenents of Recommendations

- 1. Aligned with the Historic District and Historic Landmark status
- 2. Effectively provide a vehicle to educate the public about these important designations.
- 3. Strongly supported by historic documentation
- 4. Within the framework of authority granted to NPS under its enabling legislation
- Support the intent of preserving the significant buildings and features that are the charge of the Fort Hancock 21st Century Federal Advisory Committee
- 6. Are low/no cost over time (digital publishing is a huge cost savings over traditional paper)
- 7. Can be implemented over time as opposed to all at once (i.e., sign replacement)
- 8. Provide resources and understanding to the public and prospective partners of the overall relationship of Sandy Hook and Fort Hancock to the Nation's defense needs over more than two centuries
- 9. Include the historic <u>Sandy Hook</u> name within any overarching recommendation so as not to disorient the public at large and to maintain the clear relationship of the Historic Landmark and the Sandy Hook name.

Historic Context Analysis

Backup Material

Next Steps

- Continue to gather important historic documents to better frame the linkage and history of the entire Sandy Hook Peninsula.
- Explore options to garner an awareness of the public's general knowledge of Fort Hancock and Sandy Hook and their historic and cultural relationship.
- Update the Committee on relevant findings at the 2 August FH21C meeting.
- The Working Group will develop and present options to the full Committee not later than October that:
 - Frame the historic Fort Hancock and Sandy Hook relationship using source documents.
 - Outline capabilities and restraints as they impact the development of recommendations.
 - Provide recommendation(s) to the full committee that support the primary reason for the reuse of the main post cantonment area – that these are all historic buildings IAW the provisions of the Historic Preservation Act.

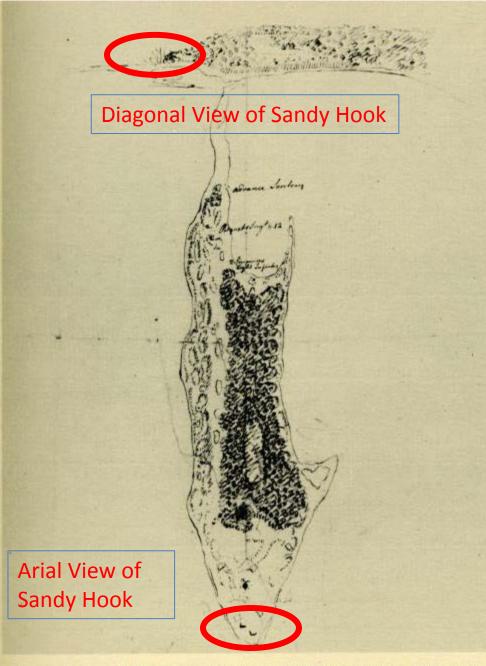
Early History (1 of 3)

- On 10 Dec 1680, Richard Hartshorne purchases all rights to "Sandy Hook" from the local Indian leaders for 13 Shillings.
- Establishment of defenses were requested in 1689 during the French and Indian Wars.
- Concerns for defenses were again expressed in 1693 and in 1711 the NY General Assembly proposed beacons to warn of enemy approach.
- The "high Lands of Never Sincks" beacon was activated in 1711 and again in 1746.
- On 16 May 1762, Robert and Esik Hartshorne transferred 4 acres of land to build the Sandy Hook Light House. This light house and eleven others were ceded to the Federal Government on 7 August 1789. This lighthouse became "The Sandy Hook Lighthouse".
- The British Army garrisoned Sandy Hook in 1778 with light infantry and gun batteries.

Early History (2 of 3)

- The British Army garrisoned Sandy Hook in 1778 with light infantry and gun batteries.
- Gun Batteries are circled in red at north end of Sandy Hook.
- Map has two views, one is a diagonal from above, the other is a plan view from directly above (traditional orientation).

This material is extracted from "<u>Another Look: At</u> <u>Nauvoo to the Hook</u>" by George H. Moss Jr., published 1990 by Ploughshare Press, Sea Bright, New Jersey. Citations are from page 31.



Manuscript map of British defenses at Sandy Hook, 1778, showing positions of Advance Sentry, two companies of Light Infantry, and Gun Batteries (at the tip of the Hook).

William L. Clements Library.32

Early History (3 of 3)

- Four major land acquisitions established Sandy Hook as federal property:
 - 7 August 1789 approximately 4 acres for the lighthouse were ceded to the federal government (NJ ceded interest in 1790).
 - 1 March 1804 NJ ceded jurisdiction of northern Sandy Hook. The Federal government then acquired the property by deed from Richard Hartshorne on 26 Feb 1806.
 - 17 June 1817 NJ releases to and gives full ownership of the "...land hereinafter described and conveyed (as Sandy Hook)..." to Richard Hartshorne.
 - 17 June 1817, Richard Hartshorne and his wife deeded the remaining Sandy Hook property to the Federal Government. The boundary of this transfer was confirmed on 12 March 1846 by NJ state legislation, and all remaining property was ceded to the Federal Government by New Jersey at this time.
- In 1838 the Superintendent of Lighthouses wrote "I believe the woodland near Sandy Hook belongs to the War Department. I can give no permission for the keeper of Neversink to take posts from it for his fence."

This material is primarily extracted from "<u>Another Look: At Nauvoo to the Hook</u>" by George H. Moss Jr., published 1990 by Ploughshare Press, Sea Bright, New Jersey. Citations are from pages 41, 57.

First Fortifications and a Proving Ground

- 19 June 1817 President James Monroe visited Sandy Hook and examined it for potential fortifications improvements as a result of the War of 1812.
- First plans for a large granite fortification at Sandy Hook were drafted in 1847, with construction beginning in 1859. East section was complete on 27 Feb 1861 when work was suspended.
- 7 May 1866, Secretary of War approved further plans to continue construction of the granite fort structure. The fort was referred to as "The Fort at Sandy Hook" on Corps of Engineers maps and stationary. The fort was never completed.
- The Sandy Hook Proving Ground was formally established by General Order on 7 August 1874. The proving ground continued in operation until 1920 when operations shifted to Aberdeen Proving Ground, Maryland.
- Though operated separately under different statutory authorities, the Sandy Hook Proving Ground was a tenant of the greater Fort Hancock, sharing facilities and infrastructure while both pursued separate missions – one an "operating force" mission for Defense of New York Harbor and the other a "generating force" mission for Research, Development, Test and Evaluation (RDT&E).

This material is primarily extracted from "<u>Another Look: At Nauvoo to the Hook</u>" by George H. Moss Jr., published 1990 by Ploughshare Press, Sea Bright, New Jersey. Citations are from pages 39, 40, 59, 60, 61.

Army General Orders

- Army orders provide documentation of the naming of Sandy Hook/Fort Hancock.
- General Order #57, 30 Oct 1895:

WAR DEPARTMENT, Washington, October 30, 1895. By direction of the President, the fortifications at Sandy Hook, New York Harbor, will hereafter be known and designated as Fort Hancock, in honor of the late Major-General Winfield Scott Hancock, United States Army.

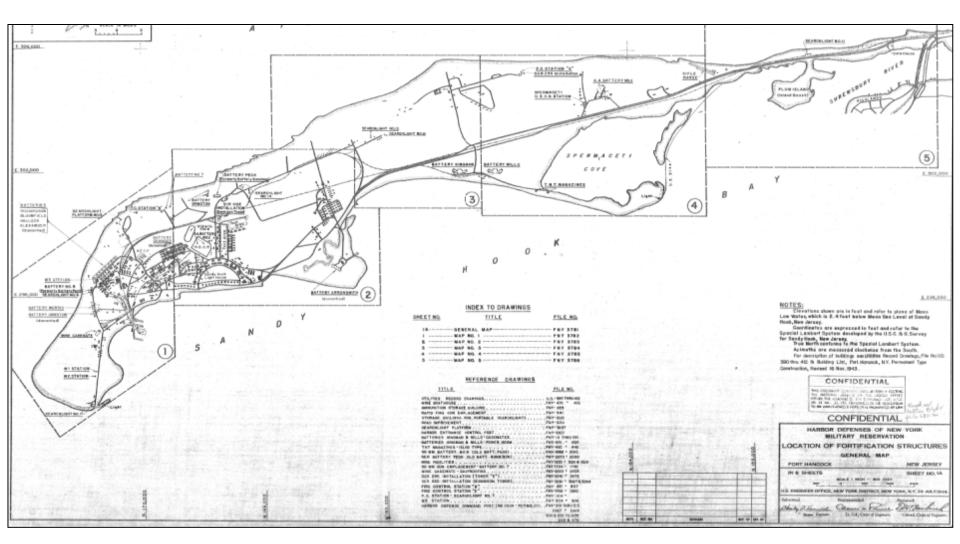
• General Order #50, dated 27 November 1922.

i. The Coast Defenses of Sandy Hook.
 (1) Fort Hancock, N. J. (Head- (2) Fort Tilden, N. Y. quarters).

 These two orders establish that the Harbor Defense Fortifications at Sandy Hook be known and designated as "Fort Hancock". The 1922 broadens the definition of Sandy Hook by defining the Coast Defenses of Sandy Hook to include both Fort Hancock and Fort Tilden.

Information from 1944 Harbor Defense of NY Project Plans

• The map below shows Fort Hancock overall as seen by the Army in 1944.



Information from 1944 Harbor Defense of NY Project Plans

• The extract below from sheet 20 and 21 of the 1944 NY Harbor Defense (HD) Projects show that Fort Hancock, NJ had 1,676 acres, was acquired by the Army in 1806 as a US Military Reservation.

8 Fort Hancock, 1676 1806 U.S. Military New Jersey. Reservation	8-B-8
--	-------

• Fort Hancock, as can be seen below, was acquired by the Army before Fort Wadsworth and Fort Hamilton. It was the oldest installation in the HD of NY.

10	Ft. Wadsworth	226	1847	U.S. Military Reservation	8-B-10
11	Ft. Hamilton	189.68	1814	U.S. Military Reservation	8-B-11
			ny mstanation.		

• The number on the far right of each document "snapshot" is the order number of installations in the Harbor Defenses (HD) of NY.

Information from 1944 Harbor Defense of NY Project Plans

- There were 27 separate tracts of real property that made up the Harbor Defenses of New York.
- Of interest and included as portions of GNRA are the following tracts of real property within the 1944 defined Harbor Defenses of New York:

9	Miller Field, New York.	213.65	1919	U.S. Mili- tary Reser vation		
9A	Swinburne Island	.561	7/6/43	Note 1	Btry Site	С-В-9А
9B	Hoffman Island			Note 1	S.C. SLT	8-B-9B

14	Fort Tilden	309.9	1917	U.S. Military	8-B-14
	e			Reservation	

Public and For Profit Use from 1800's into the early 20th Century

- The Federal Government and specifically the War Department actively prevented public and private use of the Sandy Hook Peninsula from its purchase into the 1960s.
- Requests for a "Dock and Ferry House" in 1850, a Ferry Service in 1859 and a soldier's home in 1875 were all denied by the War Department.
- In 1879 the Secretary of War approved removal of sand, but the Sandy Hook commander disapproved the request.
- In 1879 Mr. George O. Glavis requested to build an aquarium and the Ordnance Department denied the request.
- In 1853 the New York and Sandy Hook Telegraph Company was granted a concession.
- In 1858, American Telegraph Company acquired NYSHT Company, which was then acquired by Western Union, continuing operations into the late 1800's.
- The initial request for a railroad right of way was submitted in April 1856.
 - Permission was granted by President Lincoln in March 1864 "to make and use a railroad track" on government property at Sandy Hook.
 - The Army took over the railroad in the 1890s and all public use was prohibited.

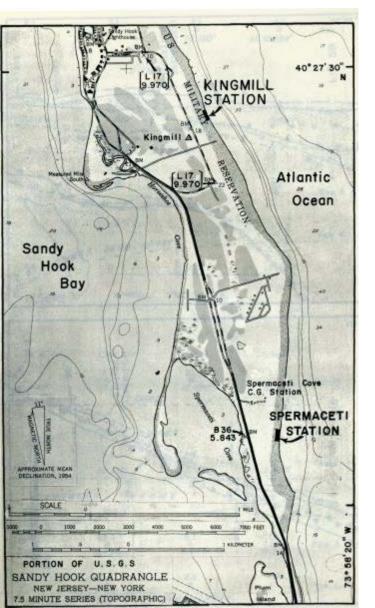
This material is primarily extracted from "<u>Another Look: At Nauvoo to the Hook</u>" by George H. Moss Jr., published 1990 by Ploughshare Press, Sea Bright, New Jersey. Citations are from pages 41, 42, 43-49, 50, 56.

State Parks, National Parks, and an Army Museum

- State Park requests began in 1928 and a formal appeal was submitted to the War Department in 1934. The request was denied based upon defense needs.
- 8 January 1962 the State of New Jersey through an agreement with the Department of the Army obtained formal control of 460 acres to make "Sandy Hook State Park" at the entrance to the peninsula.
- 15 January 1969, Department of the Interior announced the Secretary "endorsed.... legislation establishing a national seashore for the Sandy Hook area..."
- On 24 May 1968 an official Army Museum opened in the Guard House at Fort Hancock that was dedicated to "The Preservation of the History of the Sandy Hook Peninsula"
 - The museum and most of its contents were given to the Department of the Interior when Fort Hancock was closed as an active military installation in 1976.
 - Under NPS control, the museum contained a small gift shop operated by Eastern National, where reproduction historic insignia, gifts and books could be purchased.

This material is primarily extracted from "<u>Another Look: At Nauvoo to the Hook</u>" by George H. Moss Jr., published 1990 by Ploughshare Press, Sea Bright, New Jersey. Citations are from pages 65, 68.

USGS and Columbia University Maps from the early 1960s



- The overall reference on both maps is "Sandy Hook" and "Military Reservation" for the entire Peninsula.
- The main cantonment area (FHHD) shows the naming "Fort Hancock" on the map at right.

Map on Right is from Technical Report No. 3, Department of Geology, Columbia University, 1962 as sponsored by the Office of Naval Research Geography Branch (US Navy). This is a USGS base map adjusted to show tidal stations.

Map on left is from Technical Report No. 4, Department of Geology, Columbia University, 1964 as sponsored by the Office of Naval Research Geography Branch (US Navy).



End of major military presence at Fort Hancock

- The 16th Air Defense Artillery Group of the Army Air Defense Command (ARADCOM) was deactivated at Fort Hancock on 15 August 1974.
- The Army formally closed Fort Hancock on 31 December 1974.
- The National Park Service officially opened at Fort Hancock on 1 January 1975 as the "Sandy Hook Unit of the Gateway National Recreation Area".
- The last Army Reserve units, which occupied buildings 24, 25, and the mess hall buildings number 55, 56 and 57, left Fort Hancock in 1981-82.
 http://archive.org/stream/historicstructur00krol/historicstructur00krol/historicstructur00krol_djvu.txt
- An Army Reserve History of the 1st Brigade,78th Division (exercise) cites a departure date of 11 November 1983.

http://books.google.com/books?id=tGAarOMP5VMC&pg=PA437&lpg=PA437&dq=army+reserve+at+fort+hancock+new+jersey&source=bl&ots=XD0WsrJrVM&sig=ToQcqU6xR9Rft3hK vduRh_0dsxg&hl=en&sa=X&ei=lYzZUdr-N8XF4APiu4AY&ved=0CIUBEOgBMAs#v=onepage&q=army%20reserve%20at%20fort%20hancock%20new%20jersey&f=false

Army Budget Documents from 1990s

- 1990's construction documents presented as part of the President's Budget to Congress for funding specific remediation, demolition and safety construction work as proposed under the Defense Environmental Restoration Program (DERP) at multiple locations throughout what the Army referred to as Fort Hancock at Sandy Hook.
- This document excerpt shows the naming convention of Fort Hancock, Sandy Hook, NJ.

1.	COMPONENTS ARMY	FY 1991	MILITARY	CONSTRUCTI	ON PROJEC	T DAT	2. DATE 16 Sept.	1991
3. INSTALLATION AND LOCATION Fort Hancock, Sandy Hook N.J.				4. PROJEC		E		
5.	PROGRAM ELEM	ENT 6.	CATEGORY CODE BD/DR	7. PROJEC CO2NJO		•	ROJECT COST	(\$000)

• A similar document can be found in the backup charts of this briefing.

<u>Chief of Military</u> <u>History, US Army</u>

Letter from the Chief of Military History that outlines the historic naming convention and provides recommendation to the Committee and NPS to add the name "Fort Hancock" back into the overall name of Sandy Hook.



DEPARTMENT OF THE ARMY THE U.S. ARMY CENTER OF MILITARY HISTORY 102 4TH AVENUE FORT LESLEY J. McNAIR, DC 20319-5060

APR 1.0 2013

Chief of Military History

MEMORANDUM FOR Fort Hancock 21st Century Federal Advisory Committee and the Superintendent, Gateway National Recreation Area, ATTN: Linda Canzanelli, 210 New York Avenue, Staten Island, New York 10305

SUBJECT: Fort Hancock and Sandy Hook, New Jersey Naming Convention

1. The Sandy Hook Unit of Gateway National Recreational Area includes property and structures that are significant to the history of the United States Army. The entire unit while under Army control was officially designated "Fort Hancock". I encourage the Federal Advisory Committee to include a recommendation to the National Park Service to add Fort Hancock to the Sandy Hook unit's name, i.e., Fort Hancock-Sandy Hook. Given the changes brought on by Super-Storm Sandy, the timing for making this name change is most appropriate.

2. The U.S. Army had a presence within the current park's boundaries from the earliest days of the republic, and continuously from the Civil War through the late-Cold War. Extant structures provide evidence of the Army's role in defending the nation's seacoast with Third System and Endicott System fortifications and in protecting our airspace with anti-aircraft guns and Nike missiles. The installation was also a cradle for Army technological development as the location of the Ordnance Proving Ground from 1874 to 1919. Finally, the extant cultural resources of the main post cantonment provide a glimpse of life in a garrison community during the nineteenth and twentieth centuries.

3. Reflecting the many connections between the Army's historical community and the National Park Service, including our mutual interest in preserving historical resources and educating the public about our nation's past, I request your favorable consideration to recommend to the National Park Service to use the actual Army name for the installation, "Fort Hancock", in the naming of the Sandy Hook unit.

ROBERT J. DALESSANDRO Chief of Military History

Enabling Legislation for GNRA – Establishment

• The following documentation from the Establishment portion of GNRA legislation identifies the units of GNRA.

(a) Composition and boundaries

The recreation area shall comprise the following lands, waters, marshes, and submerged lands in the New York Harbor area generally depicted on the map entitled "Boundary Map, Gateway National Recreation Area," numbered 951–40017 sheets 1 through 3 and dated May, 1972:

(1) Jamaica Bay Unit—including all islands, marshes, hassocks, submerged lands, and waters in Jamaica Bay, Floyd Bennett Field, the lands generally located between highway route 27A and Jamaica Bay, and the area of Jamaica Bay up to the shoreline of John F. Kennedy International Airport;

(2) Breezy Point Unit—the entire area between the eastern boundary of Jacob Riis Park and the westernmost point of the peninsula;

(3) Sandy Hook Unit—the entire area between Highway 36 Bridge and the northernmost point of the peninsula;

(4) Staten Island Unit—including Great Kills Park, World War Veterans Park at Miller Field (except for approximately 26 acres which are to be made available for public school purposes), Fort Wadsworth, and the waterfront lands located between the streets designated as Cedar Grove Avenue, Seaside Boulevard, and Drury Avenue and the bay from Great Kills to Fort Wadsworth;

(5) Hoffman and Swinburne Islands; and

(6) All submerged lands, islands, and waters within one-fourth of a mile of the mean low water line of any waterfront area included above.

Enabling Legislation - Establishment

• The boundaries are specified in legislation, and the Secretary of the Interior is authorized to make minor adjustments and then publish them in the Federal Register.

(b) Boundary revisions: notification of Congressional committees; publication in Federal Register

The map referred to in this section shall be on file and available for public inspection in the offices of the National Park Service, Department of the Interior, Washington, District of Columbia. After advising the Committee on Natural Resources of the House of Representatives and the Committee on Energy and Natural Resources of the Senate in writing, the Secretary of the Interior (hereinafter referred to as the "Secretary") is authorized to make minor revisions of the boundaries of the recreation area when necessary by publication of a revised drawing or other boundary description in the Federal Register.

Enabling Legislation - Administration

• The legislation requires the specific naming of Miller Field for all maps, records, documents, etc.

(2) The portion of the Staten Island Unit of the recreation area known as Miller Field is hereby designated as "World War Veterans Park at Miller Field". Any reference to such Miller Field in any law, regulation, map, document, record, or other paper of the United States shall be considered to be a reference to "World War Veterans Park at Miller Field".

• This appears to be the only tract of land with a naming convention specified in statute.

•	Additionally, the principle visitor's center (a	a building) for GNRA is required to be named	d the
	"William Fitts Ryan Visitor's Center".	(b) William Fitts Ryan Visitor Center; designa- tion	
		(1) The Secretary shall designate the principal visitor center within the recreation area as the "William Fitts Ryan Visitor Center" in com- memoration of the leadership and contributions which Representative William Fitts Ryan made with respect to the creation and establishment of this public recreation area. To inform the public of the contributions of Representative Ryan to the creation of the recreation area, the Secretary shall provide such signs, markers, maps, interpretive materials, literature, and programs as he deems appropriate. Not later than December 31, 1980, the Secretary shall take such additional actions as he deems appropriate to recognize and commemorate the contribu- tions of Representative Ryan to the recreation area.	
		area.	

Enabling Legislation - Administration

- The requirement to preserve the buildings for future generations is part of the overall Historic District designation under the National Historic Preservation Act of 1966, As amended through 2006 (NHPA).
- In addition to the requirements of the NHPA, the enabling legislation for GNRA states the following:

(g) Sandy Hook and Staten Island Units; programs for preservation, restoration, interpretation, and utilization of sites and structures

In the Sandy Hook and Staten Island Units, the Secretary shall inventory and evaluate all sites and structures having present and potential historical, cultural, or architectural significance and shall provide for appropriate programs for the preservation, restoration, interpretation, and utilization of them.

General Order #57, 30 Oct 1895

GENERAL ORDERS,) HEADQUARTERS OF THE ARMY, ADJUTANT GENERAL'S OFFICE, No. 57. Washington, October 30, 1895. The following orders have been received from the War Department: WAR DEPARTMENT, Washington, October 30, 1895. By direction of the President, the fortifications at Sandy Hook, New York Harbor, will hereafter be known and designated as Fort Hancock, in honor of the late Major-General Winfield Scott Hancock, United States Army. DANIEL S. LAMONT, Secretary of War. BY COMMAND OF MAJOR GENERAL MILES: GEO. D. RUGGLES, Adjutant General.

General Order #50, dated 27 November 1922 (1 of 3)

CO

[G. O. 50.]

GENERAL ORDERS. No. 50.

WAR DEPARTMENT. WASHINGTON, November 27, 1922.

Coast defenses, limits defined and headquarters designated .--1. Section II, General Orders, No. 62, War Department, 1908; Section I, General Orders, No. 74, War Department, 1909; Section I, General Orders, No. 176, War Department, 1910; Section II, General Orders, No. 93, War Department, 1911; Section I, General Orders, No. 38, War Department, 1912; paragraph 39, Special Orders, No. 293, War Department, 1912; paragraph 31, Special Orders, No. 76, War Department, 1913; paragraph 22, Special Orders, No. 172, War Department, 1913; paragraph 1, Special Orders, No. 8, War Department, 1914: paragraph 5, Special Orders, No. 230, War Department, 1914; paragraph 2, Special Orders, No. 164, War Department, 1915; paragraph 21, Special Orders, No. 50, War Department, 1916: paragraph 1, Special Orders, No. 267, War Department, 1916; paragraph 144, Special Orders, No. 205, War Department, 1917: paragraph 13, Special Orders, No. 150, War Department, 1918; Section III, General Orders, No. 73, War Department, 1920; and all other orders or instructions in conflict with paragraphs 2 and 3 hereof are rescinded.

2. Under the provisions of paragraph 2, AR 90-40, the limits of the several coast defenses are defined and the headquarters thereof designated as follows:

a. The Coast Defenses of Portland.

(1) Fort Williams, Me. (4) Fort McKinley, Me. (2) Fort Preble, Me. (Head- (5) Fort Levett, Me. quarters). (6) Fort Lyon, Me. (3) Fort Baldwin, Me. b. The Coast Defenses of Portsmouth. (1) Fort Constitution, N. H. (2) Fort Foster, Me. (Headquarters). (3) Fort Stark, N. H. c. The Coast Defenses of Boston. (1) Fort Banks, Mass, (Head- (5) Fort Warren, Mass, t Standish, Mass.

141	T. OLT	THURS'	pruse' (116	au (0)	LOU
	qu	arters).		(6)	For
(2)	Fort	Heath,	Mass.	(7)	Fort

(3) Fort Strong, Mass,

(4) Fort Duvall, Mass.

21843*---23

- (7) Fort Andrews, Mass.
- (8) Fort Ruckman, Mass.
 - (9) Fort Revere, Mass.

50

General Order #50, dated 27 November 1922 (2 of 3)

[6. 0. 50.]	
2	3 [G. O. 50.]
d. The Coast Defenses of New Bedford.	 n. The Coast Defenses of the Cape Fear. (1) Fort Caswell, N. C. (Hend-
 e. The Coast Defenses of Narragansett Bay. (1) Fort Adams, R. I. (Head- (3) Fort Getty, R. I. quarters). (4) Fort Greble, R. I. (2) Fort Wetherill, R. I. (5) Fort Philip Kearny, R. I. f. The Coast Defenses of Long Island Sound. 	 quarters). o. The Coast Defenses of Charleston. (1) Fort Moultrie, S. C. (2) Fort Sumter, S. C. (Headquarters). p. The Coast Defenses of Sarannah.
 Fort H. G. Wright, N. Y. (3) Fort Michie, N. Y. (Headquarters). (4) Fort Mansfield, R. I. Fort Terry, N. Y. g. The Coast Defenses of eastern New York. 	 Fort Screven, Ga. (Head- (2) Fort Fremont, S. C. quarters). <i>q. The Coast Defenses of Key West</i>. Key West Barracks, Fla. (2) Fort Taylor, Fla. (Headquarters).
 Fort Totten, N. Y. (Head- (2) Fort Schuyler, N. Y. quarters). h. The Coast Defenses of southern New York. 	 r. The Coast Defenses of Pensacola. (1) Fort Barrancas, Fla. (2) Fort Pickens, Fla. (Headquarters). (3) Fort McRee, Fla.
 Fort Hamilton, N. Y. (2) Fort Wadsworth, N. Y. (Headquarters). 	 The Coast Defenses of Mobile. Fort Morgan, Ala. (Head- (2) Fort Gaines, Ala. quarters).
 The Coast Defenses of Sandy Hook. Fort Hancock, N. J. (Head- (2) Fort Tilden, N. Y. quarters). 	 t. The Coast Defenses of Galveston. (1) Fort Crockett, Tex. (Head- (2) Fort San Jacinto, Tex. quarters). (3) Fort Travis, Tex.
 j. The Coast Defenses of the Delaware. (1) Fort Du Pont, Del. (Head- (3) Fort Delaware, Del. quarters). (4) Fort Saulsbury, Del. (2) Fort Mott, N. J. 	 u. The Coast Defenses of San Diego. (1) Fort Rosecrans, Calif. (2) Fort Pio Pico, Calif. (Headquarters). (3) San Diego Barracks Calif.
 (2) Fort Molt, N. J. k. The Coast Defenses of Baltimore. (1) Fort Howard, Md. (Head- (2) Fort Smallwood, Md. 	 v. The Coast Defenses of Los Angeles. (1) Fort MacArthur, Calif. (Headquarters).
quarters). 1. The Coast Defenses of the Potomac. (1) Fort Washington, Md. (2) Fort Hunt, Va. (Head-	 10. The Coast Defenses of San Francisco. (1) Fort Miley, Calif. (2) Fort Baker, Calif. (3) Fort Barry, Calif. (5) Fort Funston, Calif.
quarters). m. The Coast Defenses of Chesapeake Bay. (1) Fort Monroe, Va. (Head- (2) Fort Wool, Va. quarters). (3) Fort Story, Va.	 x. The Coast Defenses of Puget Sound. (1) Fort Worden, Wash. (4) Fort Casey, Wash. (Headquarters). (5) Fort Ward, Wash. (2) Fort Flagler, Wash. (6) Fort Townsend, Wash. (3) Fort Whitman, Wash.

General Order #50, dated 27 November 1922 (3 of 3)

[G. O. 50.]	4
y. The Coast Defens	es of the Columbia.
121	 (3) Fort Canby, Wash. (4) Grays Harbor, Wash. (5) Willipa Bay, Wash.
z. The Coast Defe	
And an	(3) Fort De Russy, Hawaii.
aa. The Coast Defen	ses of Pearl Harbor.
(1) Fort Kamehameha, Ha- waii.	
ab. The Coast Defenses of	f Manila and Subic Bans.
 Fort Mills, P. I. Fort Drum, P. I. Fort Hughes, P. I. 	(4) Fort Frank, P. I.(5) Fort Wint, P. I.
ac. The Coast De	fenses of Balboa.
 Fort Amador, Canal Zone. Fort Grant, Canal Zone. 	
ad. The Coast Defe	enses of Cristobal.
 Fort De Lesseps, Canal Zone. Fort Randolph, Canal Zone, 	
3. The headquarters of each Hawaiian, Philippine, and Panar designated by the commanding cerned. Any change in the head defenses will be reported by lette the Army. [A. G. 323.53 (9-28-22).]	na Canal Departments will be officer of the department con- quarters of one of these coast er to The Adjutant General of
BY ORDER OF THE SECRETARY OF	WAR:
5 6 OFFICIALI: P ROBERT ^{IC} . BEGIS, The Adjutant General.	HN J. PERSHING, General of the Armies, Chief of Staff.
WASHINGTON :	GOVERNMENT PRINTING OFFICE : 1922

Fiscal Year 1991

<u>Army Budget Document for</u> <u>Fort Hancock Remediation</u>

This document serves an example of the Army's continued use of the location naming convention of Fort Hancock for work performed across the Sandy Hook peninsula as presented for funding to Congress with the 1991 President's Budget justification documents.

Notice the naming convention of "Fort Hancock, Sandy Hook, NJ" in the installation and location block of the form.

CODE CON/HTW CO		PROJECT TI	TLE				
CODE CON/HTW CO: 9. COST EST:	JECT NU						
9. COST EST			PROJECT	COST (\$000)			
ITEM		QUANTIT	UNIT	COST			
	U/M	QUANTIT	COST	(\$000)			
CONSTRUCTION COST CONTINGENCIES (10%) CONSTRUCTION CONTRACT COST SUPERVISION & ADMINISTRATION (8%)				553 55 608 49			
TOTAL CONSTRUCTION CWE				657			
DESIGN (6%)				40			
FEASIBILITY COST				16			
SITE INVESTIGATION/DATA GATHERING REAL ESTATE PUBLIC PARTICIPATION/LOCAL COOPERATION CULTURAL RESTORATION INVESTIGATION LABORATORY SUPPORT ENVIRONMENTAL/REGULATORY COMPLIANCES HEALTH, SAFETY & QA/QC PLAN PROJECT MANAGEMENT		2 5 1 2 6					
TOTAL IMPLEMENTATION COST				713			
 DESCRIPTION OF PROPOSED CONSTRUCTION 10.1 Removal and disposal of thirty three one (1) aboveground storage tank in 	e (33)	undergrou g disposa	and stora l of con	age tanks and tents.			
10.2 Test and analysis of tank contents	, soil a	and borin	js.				
10.3 Backfill and site grading of any a	rea dist	turbed by	tanks r	emoval.			
10.4 Removal and disposal of two (2) 5 gal. containers.							
10.5 Removal, treatment and disposal of contaminated water from missile si	approx. lo.	imately 2	0,000 ga	1. of lead			

53

Encl. 6

Finding National Historic Districts and Landmarks

National Monuments:

Total of 108 National Monuments

http://en.wikipedia.org/wiki/List_of_National_Monuments_of_the_United_States

National Historic Landmarks

Total of 2,507 Landmarks as of March 2013

http://www.nps.gov/nhl/designations/listsofnhls.htm

http://en.wikipedia.org/wiki/List of U.S. National Historic Landmarks by state

National Historic Sites and buildings:

88,441 total listings1,677,773 total contributing resources1,176 properties listed in Fiscal Year 2012

List of all sites research page: http://www.nps.gov/history/nr/research/

http://www.nps.gov/nr/

http://www.nps.gov/nr/about.htm

https://en.wikipedia.org/wiki/National Historic Sites (United States)