Fort Union National Monument





You'll find our national parks all across the United States, from the cold coast of Alaska to the swampy tip of Florida. Many parks offer visitors the chance to become a Junior Ranger. With the program, you'll discover each park's wild beauty and colorful human history. You'll even receive a special badge. The more parks you visit, the more Junior Ranger badges you can collect.

So get out your walking shoes, your water bottle, and your sun hat...it's time to go exploring!



TAKE CARE WHILE YOU ARE HERE!

- **Trail Smarts:** Please stay on the gravel trail. Most of the flagstone at Fort Union is original and very bumpy, and the adobe walls and foundations are fragile.
- **Artifact Facts:** Please leave any historic items, such as beads, buttons, or bullets, where you find them. It's the law! And it ensures that other visitors enjoy them, too.
- **Wild Side:** Keep a respectful distance from wild animals. Be especially alert for rattle-snakes, and report any you see to a park ranger.
- **Stormy Weather:** Watch out for approaching storms. If you can hear thunder, then lightning is getting closer. Return to the visitor center immediately.



Fort Union National Monument

JUNIOR RANGER GUIDE

Discovering Fort Union





The place where you stand now was once bustling with activity. Soldiers practiced their army drills on the parade grounds. Blacksmiths hammered horseshoes and wagon wheels. Post traders exchanged news in English and Spanish.

Fort Union was built shortly after the U.S.-Mexican War, providing a major military outpost on the Santa Fe Trail. Here soldiers worked to enforce United States policies in the New Mexico Territory. First built in 1851, the fort was reconstructed twice in different locations. Today as you visit Fort Union National Monument, you can see traces of all three sites.

We invite you to explore the grounds of Fort Union and imagine what it would have been like to live and work here long ago. You can learn more by completing the activities in this guide. In the process, you'll also qualify to become a Junior Ranger. You can work alone, with a parent, or even with friends. When you are finished, bring your guide to a park ranger to receive your badge and certificate.


- If you are 6 years old or younger, complete at least 4 activities.
- If you are between 7 and 10 years old, complete at least 6 activities.
- If you are 10 years old or older, complete all of the activities.

First Things First	1				
What three words come to	2				
mind first when you think of Fort Union?	3				

Only a tew Have This Sort of View

If you could fly over Fort Union, it would look something like it does in this aerial photograph. Can you find where you're standing? Mark that spot with an X. Then label the features in the photograph choosing from the list below:

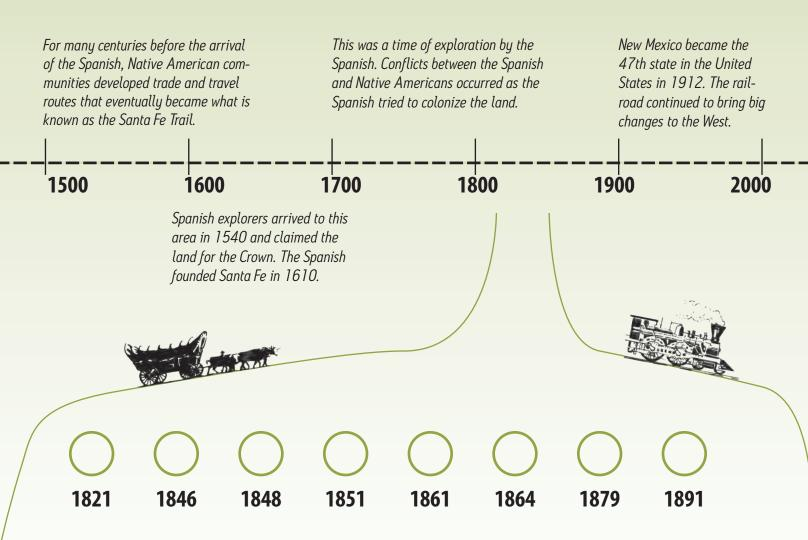
Earthwork, Santa Fe Trail, Visitor Center, Turkey Mountains, Ocaté Volcanic Field



W. A.V	What else can you see in this photograph? What do you like best about this view?
SE	

FORT UNION TIMELINE

Many important events occurred before, during, and after Fort Union was in operation. Read about some of the events that shaped Fort Union's history below. Then create your own Fort Union timeline by writing the number of each event in the correct circle on the timeline below.



EVENTS

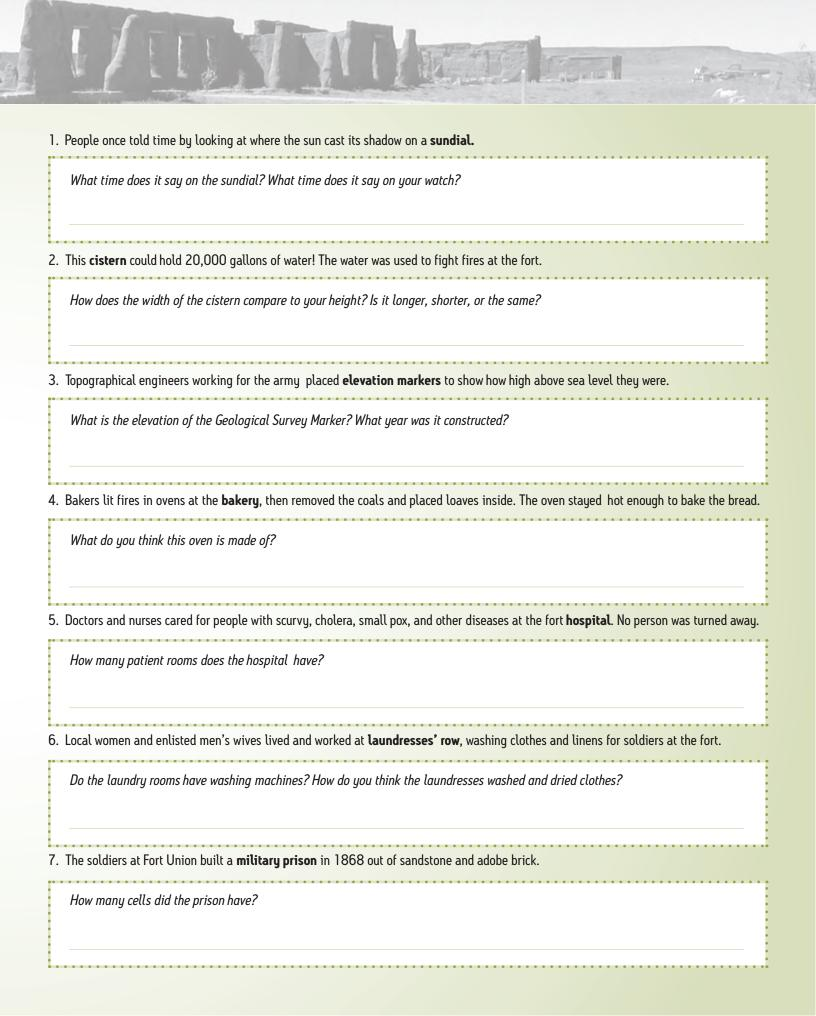
- 1) The United States declares war on Mexico. (1846)
- 2 After the Civil War breaks out, Fort Union's second fort is built, providing a Union base for supplies. (1861)
- 3 The Atchison, Topeka, and Santa Fe Railway reaches Fort Union and use of the Santa Fe Trail ends. (1879)
- 4 Mexico declares independence from Spain and the Santa Fe Trail officially opens for trade. (1821)
- 5 The U.S. invasion of Mexico ends with the Treaty of Guadalupe Hidalgo. The United States claims much of what is now the American Southwest. (1848)

- 6 Fort Union is abandoned 12 years after the railroad arrived. (1891)
- 7 Fort Union is established as the main military base in the Southwest to protect military freight, trade, and commerce on the Santa Fe Trail. (1851)
- 8 Colonel Christopher "Kit" Carson leads a campaign against the Mescalero Apache and Diné in the "Long Walk" to Bosque Redondo. (1864)

Fort Scavenger Hunt

Fort Union was like a small city, complete with a bakery, mercantile, hospital, homes, and corrals. Use the diagram below to help you navigate the fort grounds in order to locate each of the places and objects in bold on the following page. Once you find each one, answer the questions. Be sure to stay on the gravel trails at all times and do not climb on any structures during your hunt.



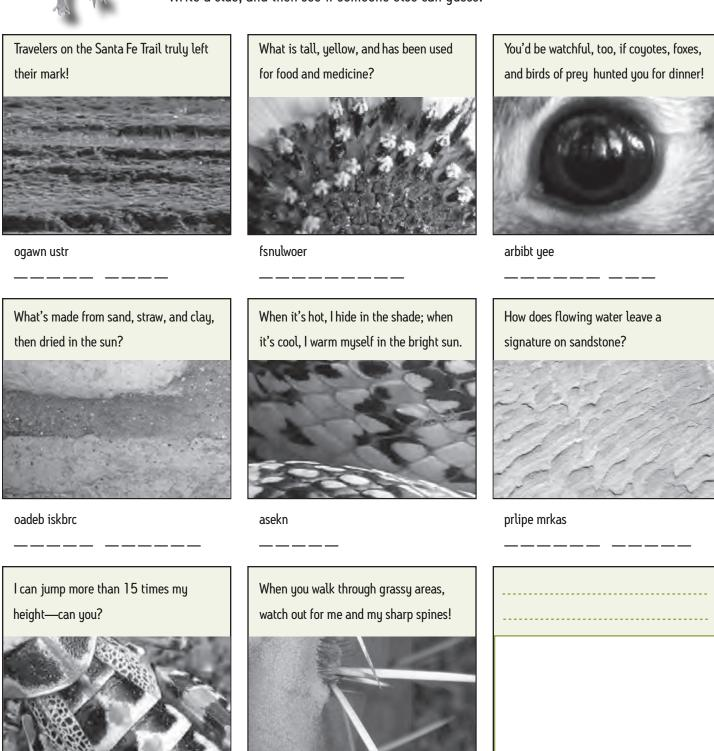




spohgsaperr

What Is It?

Look carefully at the pictures below. Can you guess what each one is? Hint: They are all close-up views of things you can find at Fort Union. Unscramble the letters to find out what the items are. Did you guess right? Draw your own close-up picture in the empty box. Write a clue, and then see if someone else can guess!



lkpyirc arep

Can someone else guess?





Over the centuries, the sounds of many different languages have filled this valley. Home to the Jicarilla Apache and other Native Americans for thousands of years, this land was then taken over by Spain, Mexico, and finally the United States. When Fort Union was at its peak, English and Spanish were the most common languages spoken on the post.

Can you speak Spanish? Try saying the names of the following items in Spanish. Draw a line from the Spanish word to its English translation, then write the word in Spanish.

Caballo (Kah-buy-oh)



Oxen

Guantes (Want-ehs)



Pala (Pah-lah)



Shovel

Gloves

Bueyes (Bway-es)



Soldado (Sol-dah-doh)



Horse

Money

Soldier

Dinero (Dee-nehr-oh)



The Santa Fe Trail

The Santa Fe Trail was once a main east-west travel corridor, extending from Missouri to northern Mexico. In the early and mid-1800s, activity on the trail was at its peak with merchants and traders conducting international business. Military forts were established to protect this commerce and the trail was also busy with freighters transporting military supplies. Wagon ruts all around Fort Union remind us of this time.

July 2, 1858

Iron Spring

At mid-day we stopped and let the horses graze and drink. We had our usual rations of bread, bacon, coffee, and sugar.

What did you have for lunch today?

Bent's Fort Lama

Colorado

Iron Spring

Fort Union

Santa Fe



June 22, 1858

Lamar

The weather has been something terrible. This afternoon dark clouds from the west brought thunder, lightning, rain, hail, and such strong winds that we had to chain the wagons together so they wouldn't topple over.

What kind of weather did you experience at Fort Union?

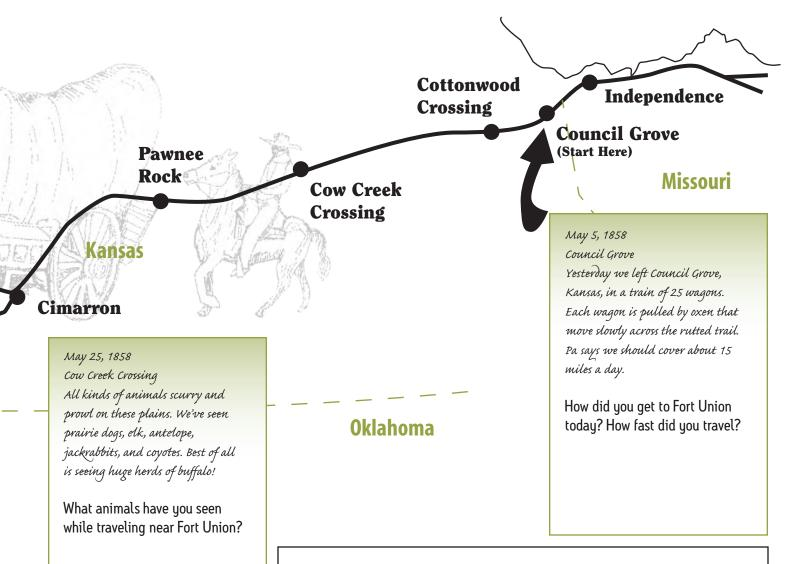
June 10, 1858

Cimarron

At times I think this is a very bleak and desolate place. The plains seem to go on forever. There are almost no trees. It can make a person feel lonely inside.

How does the land around here make you feel?

What would it have been like to travel with your family on the Santa Fe Trail? **Start at Council Grove** in eastern Kansas and **experience the journey as you follow along by reading fictional journal entries** written by a teenager. **Then write your own present-day observations** in the spaces provided.



MATH PUZZLER: How Long Will It Take?

Imagine you are a freighter carrying military supplies down the Santa Fe Trail to Fort Union. If you are traveling at a rate of 17 miles per hour, and you have 34 miles left to go, how long will it take you to get to Fort Union?

Hint: Distance=Rate x Time d = (r) (t)

Trail Listeners

Fort Union once buzzed with the activity of soldiers, animals, civilian workers, and more. What sounds would you have heard then? What sounds do you hear now?

WRITING SOUNDS Choose a sound you've heard today, or that you think you might have heard in 1865. How would you spell that sound if you were to write it on paper?		COUNTING SOUNDS Close your eyes. Lift your finger every time you hear a sound. Count sounds you could have heard 150 years ago on your left hand and sounds you could not on your right. Which hand gets to five first?
IMAGINING SOUI Close your eyes and image 1865. What sounds might		e standing here in
EYES OPEN, EYES SHUT Listen carefully to the sounds around you. Now close your eyes. Listen again. Do you notice more sounds when your eyes are open or closed?		ANIMAL NOISES Listen for an animal (even a bird or insect counts!). What sounds does it make? Can you make those noises? Can you guess what is making the sound? Write your guess here.



Fort Union lies in a semi-arid region known as the High Plains. Read about common weather conditions in this area, and then record your own weather observations in the space provided.

The Rain Shadow Effect

The Sangre de Cristo Mountains to the west give this region its dry climate. Imagine the clouds that blow in from the Pacific Ocean as big sponges full of moisture. As the clouds rise over the mountains, the cooler air acts like a hand, squeezing out their moisture as rain or snow. As the clouds descend, the "hand" lets go and the clouds hold on to any remaining moisture. This "rain shadow effect" keeps the area around Fort Union dry.

Lightning

Lightning is common on the High Plains, especially during the summer. When the prairie is tinder-dry during a hot summer, lightning can easily start wildfires.

Leftover Dry Air

Leeward Slope

Windward Slope

MILL

Moist Wind from Pacific Ocean

Sangre de Cristo Mountains

Fort Union

Ocaté Volcanic Field

Compass Connection

AG at the Carl March and amount of	Comment the letters returned admits
After the start of the Civil War, the post commander	A Connect the letters going clockwise,
at Fort Union ordered the construction of a	and then connect the numbers
second fort because the original was	going counterclockwise, to
poorly located in case of an enemy	see a diagram of the
attack. Men worked with picks	Earthwork.
and shovels 24 hours a day for more than 6 months	В
Tot filote thair o filotitus	
until the Earthwork	1 8
was complete.	0
J	C • D
	□ 7 ○
The	
Earthwork	E
(sometimes	
called the Star	5
Fort today) was never	
used as intended though;	6
Fort Union was	
never attacked.	
	G
Why do you think a fort would	
be built in this shape?	

In Your Own Words

In the space below, write a descr	iption and draw a pi	cture of your favorite part of u	your visit to Fort Union.
		Draw a picture here.	**************************************
Last Things Last What three words now come			
to mind when you think about Fort Union?			

Fort Union National Monument



Written by Sara St. Antoine
Designed and illustrated by Boelts Design
Map by Paul Mirocha
Edited by Melissa Urreiztieta
Special thanks to the staff at Fort Union National Monument
for their care and direction with this project.

Published by Western National Parks Association
Copyright 2008 Western National Parks Association
This publication was produced with funds donated by Western National
Parks Association and is intended for educational purposes only.
To learn more about WNPA visit www.wnpa.org.
To learn more about Fort Union National Monument
visit www.nps.gov/foun.



Junior Ranger Pledge

As a Junior Ranger,
I promise to explore the rich history
of the Southwest, respect nature,
and help protect all
National Park sites.