RANGER REPORTS

Forensic Evidence—Human Fatality along the Mary Mountain Trail of Yellowstone National Park on August 25, 2011

prepared by

Kerry Gunther, Wildlife Biologist (Bears) Yellowstone National Park

January 12, 2012

A preliminary report of the DNA and forensic evidence from Wallace fatality was completed on November 25, 2011. That report contained results of all DNA analysis completed as of that date. On January 6, 2012, additional DNA results were completed and received from the laboratory. The following final report presents the new DNA results as well as all previous DNA and forensics evidence collected as part of the investigation. This report (January 12, 2012) supersedes the November 25, 2011 report.

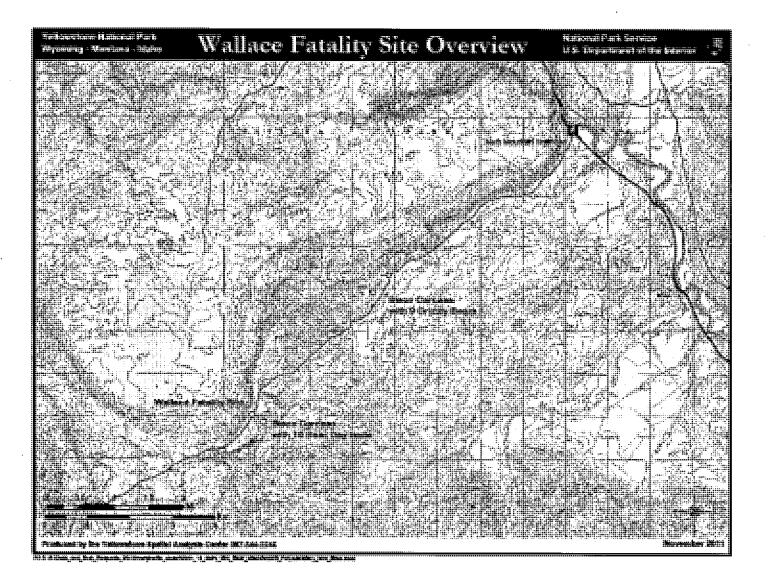
Incident Summary

On the afternoon of August 26, 2011, two hikers reported to the Canyon Backcountry Office that they had observed a human body on the Mary Mountain Trail, approximately 5 to 6 miles (mi) or 8 - 9.7 killometers (km) from the Canyon side of the Mary Mountain trailhead. The hikers reported that the body had been covered with duff. Ranger and Bear Management Office personnel from Yellowstone National Park flew by helicopter to an area west of the estimated fatality site and began hiking east on the trail looking for the body. There were tracks of a female grizzly with a least one yearling on the hiking trail approximately 1.6 km (1 mi) west of where the body was later found. At approximately 1800 hours the body of 59-year-old John Wallace of Chassell Michigan was located next to the Mary Mountain hiking trail, approximately 8 km (5 mi) from the trailhead (Figure 1). The victim was found lying on his left hip and back [UTM: 12T, 532599 E, 4941253 N (NAD 83)]. The victim's feet were in the hiking trail with his body lying to the up-hill (west) side of the trail (Figure 2). The body had been partially consumed and exhibited canine bite wounds and other injuries consistent with a bear attack. There were defensive wounds on the victim's arms and hands. Bruising associated with some of the wounds indicated that Mr. Wallace was alive at the time some of the wounds were inflicted. The body had been cached by a bear, there were bear tracks in the dust in the hiking trail adjacent to the body, and bear scats were found near Mr. Wallace and some of his possessions. A bear had cached the victim by scrapping up dirt, duff, and grass, as well as several of Mr. Wallace's belongings (including his pack, rain jacket, heavy long-sleeved shirt, and lunch container), over the top of the body. Two water bottles (one empty and one 3/4 full) were found near the victim. A partially eaten power-bar was found under the victim. The victim's lunch had not been consumed and was still inside a closed plastic container inside a plastic bag. There was a blood spot in the dirt and a piece of cloth from the victim's boxer shorts approximately 12.5 meters (m) or 13.6 yards (yds) southwest of the body. The blood spot and piece of cloth from

the boxer shorts appeared to be the location where the attack started, but this cannot be determined for certain. A trail of matted-down grass led from the blood spot and piece of cloth in a northeasterly direction to the body. Along the trail of matted-down grass lay a whistle, then further northeast a hat and bandana, then the body. Two bear scats were found on either side of the hat and bandana. Heavy rain and hail from Thursday afternoon (8/25/11) had obliterated all but a few fresh tracks in the dust on the hiking trail. Two grizzly bear yearling size hind foot impressions and one partial adult grizzly bear front foot impression were found in the trail a few meters south of the victim's feet. When found, Mr. Wallace was not wearing his daypack, and the packs' main compartment zipper and hip-belt buckle were both open, suggesting that he may not have been wearing his pack when attacked. Two obvious bear trails (paths of matted-down grass) led from the victim and through downfall to an area of lodgepole pine regeneration west of the trail. The area around the incident site contained abundant bear foods including clover, yampa, elk thistle, strawberry, and a bison carcass. The bison carcass [UTM: 12 T, 532870 E, 4941071 N (NAD 83)] was found approximately 330 m (360.9 yds) southeast of Mr. Wallace's body. There were 16 bear day beds around the bison carcass and one bear day bed in the lodgepole pine regeneration above the body. The bison carcass was not visible from the hiking trail and had not previously been reported to park personnel. There was also a second bison carcass [UTM: 12 T, 535434 E, 4944112 N (NAD 83)] near Violet Creek approximately 2.4 km (1.5 mi) from where Mr. Wallace's body was found. Nine different grizzly bears including a female with two cubs-of-the-year had been observed by a day-hiker at the Violet Creek bison carcass on August 22, 2011, three days before Mr. Wallace was killed. The Violet Creek bison Carcass was reported by a park concession employee to park personnel several days after Mr. Wallace had been killed. A photo provided by the concession employee showed 5 bears feeding on the bison carcass, including what was likely the female grizzly known as the Wapiti sow and her two cubs. Additional bears not visible in the photo, were reported to be near but not on the carcass.

Subsequent investigation indicated that Mr. Wallace had arrived at the park by himself sometime on Wednesday August 24, 2011. Mr. Wallace's wife, who had stayed home in Michigan, stated that she had talked to her husband over the phone on that evening. Several witnesses reported seeing a man with a bright colored pack and driving a vehicle similar to Mr. Wallace's, at the Mary Mountain trailhead on the morning of Thursday, August 25, 2011. Mr. Wallace carried a distinctive bright orange pack. The two hikers discovered Mr. Wallace's body at approximately 1030 hours on Friday, August 26, 2011. After discovering the body, the hikers walked back to the trailhead and reported what they saw to the Canyon Backcountry Office. Based on witness accounts at the trailhead, the estimated time it would take an average hiker to hike 5 miles (at 2 -3 miles per hour), and the fact that Mr. Wallace had not yet consumed his lunch, the fatality likely occurred sometime late in the morning on Thursday, August 25, 2011. The manner in which extra camping gear, equipment, and trail guidebooks were stored in Mr. Wallace's vehicle indicated that he was an organized, well planned hiker. A conversation Mr. Wallace had with the concession employee that checked him into the Canyon Campground indicates that Mr. Wallace was knowledgeable about bears. Family members stated that Mr. Wallace was a competent, experienced backcountry hiker and outdoorsman. It is not unusual for experienced outdoorsman to understand and accept the risks associated with hiking alone in bear country. Many hikers in Yellowstone National Park hike alone

Figure 1. Overview of the Wallace fatality site along the Mary Mountain trail in the Hayden Valley of Yellowstone National Park on August 25, 2011.



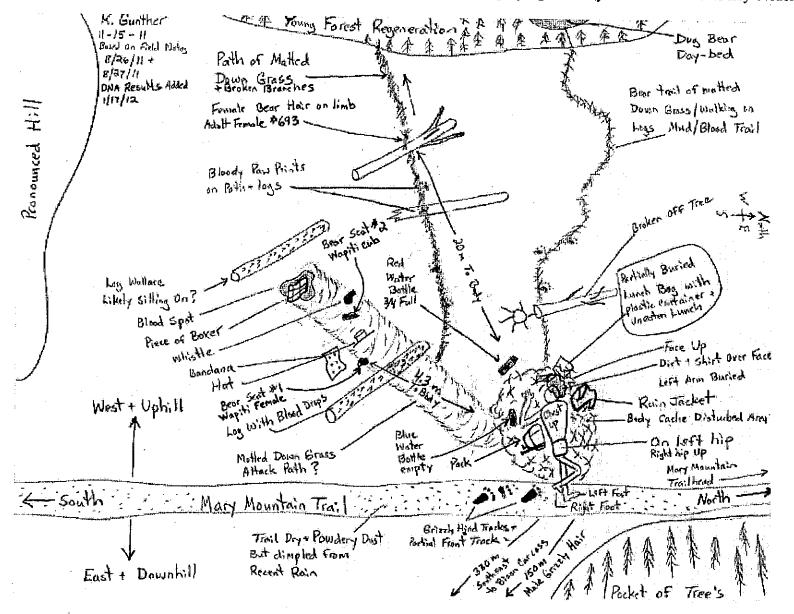


Figure 2. Sketch of Wallace fatality site along the Mary Mountain trail displaying the body location and other key evidence.

Forensic Evidence

Forensic evidence collected as part of the investigation included bear track measurements and bear bite wound measurements, as well as bear hair, bear scat, and bear saliva for DNA (genetic) analyses. Measureable tracks were found in the dust on the trail near the victim's body on the day the body was recovered. New fresh bear tracks were found on the trail at the body cache site on the morning after the body was recovered. Partial but un-measureable bloody bear tracks were found on logs near the body. Canine bite wounds that could be measured were found on the victim's back. Bear scats were collected near the victim's body and possessions scattered near the body. Bear hair was collected from the victim's body, from staubs on logs near the victim's body, and from the soil of the cache pile on top, under, and immediately adjacent to the victim's body. Saliva was swabbed from bite wounds on the victim's body and clothing.

Bear tracks are not 100% reliable as a method for identifying individual bears. An individual bear can leave different sized track impressions depending on the type of substrate (sand, fine dirt, dust, hard packed ground, wet ground, mud, snow, etc.) the track impressions are left in. The bears gate (walking, running, loping, standing on two legs) and the amount of weight or pressure placed on each foot will also affect the size of the foot pad impression left on the ground. There is significant overlap in track sizes between bears of the same sex and age classes and some overlap between bears of different sex and age classes. Also, the actual foot pad measurements taken from captured bears often don't match 100% with measurements of the foot pad impressions from the same bear left in dirt or mud, because the bear's foot pad flattens out as an increasing amount of weight or pressure is placed on the foot as it strikes the ground.

Likewise, bite wounds are not a 100% reliable method of identifying individual bears because human skin is somewhat elastic. In addition, the amount of pressure of the bite determines how deep the canines penetrate the skin. Any movement by the bear (shaking of the head) or by the person being bitten (pulling away) can tear or stretch the skin and change the shape and distance between canine impressions left in the skin. As with tracks, there is significant overlap in bite wound impressions between bears of the same sex and age class, and some overlap between bears of different sex and age classes.

DNA from blood, tissue, hair, scat, or saliva is the most accurate method of identifying individual bears. However, DNA deteriorates under outdoor environmental conditions, especially wet conditions. Heavy rain and hail that occurred after the fatality likely deteriorated the condition of some of the DNA samples collected. Fire weather data indicate that the Canyon area received 1.4 inches of precipitation between 1400 hours on August 25th and 1400 hours on August 26th. Hair, scat, and saliva samples collected for DNA analysis were sent to two laboratories for analyses:

Wyoming Game and Fish Wildlife Forensic and Fish Health laboratory Biological Sciences Building 1000 E. University Avenue Laramie, Wyoming 82071 The Wyoming Wildlife Forensics Laboratory analyzed bear hair and saliva samples collected as part of the investigation. However, because the Wyoming Wildlife Forensics Laboratory does not specialize in DNA extraction from bear scats, all bear scats as well as subsamples of hair were sent to the Wildlife Genetics International Laboratory which has had a high success rate at extracting DNA from bear scats. The Wildlife Genetics International Laboratory also houses the Interagency Grizzly Bear Study Team (IGBST) DNA database for the Greater Yellowstone Ecosystem. The IGBST DNA database allowed comparison of the genotypes of bears present at the Mary Mountain fatality site to the genotypes of 619 known individual grizzly bears from the Greater Yellowstone Ecosystem to help identify the individual bear or bears involved in the fatality. The IGBST DNA database contains individual genotypes from most bears handled in Yellowstone National Park since the late 1990s.

Bear Track Evidence Collected Prior to the Body Recovery

Hind Foot Track Width - On Friday, August 26, 2011 at approximately 1805 hours, two grizzly hind foot tracks were observed in the dust on the hiking trail near the victim's body. The hind tracks did not have the large wedge instep common to black bear hind tracks. The track width (metatarsal pad) measurements on both tracks were 10 centimeters (cm) or 3.9 inches (in). A 10-cm hind foot track width is consistent with a yearling grizzly bear, subadult grizzly bear, or small adult female grizzly bear. These tracks were too small to be from a large adult male grizzly bear. The tracks looked fresh and dimpling in the dust on the trail indicated that these tracks were made after the most recent rain/hail storm.

Front Foot Track Width – On Friday, August 26, 2011 at approximately 1805 hours, a partial bear front track (3 toes, 2 claws, and partial foot pad) was also found on the trail near the victim's body. Though un-measureable, the toe and claw imprints were suggestive of an adult grizzly bear. This track looked fresh and dimpling in the dust on the trail indicated that this track was made after the most recent rain/hail storm.

Bear Track Evidence Collected After the Body Recovery

On Saturday morning, August 27, 2011, fresh grizzly bear cub tracks were found in the dust in the hiking trail near the site where the victim's body had been cached, suggesting that a female with cubs may have returned to feed on the body. These tracks were left sometime after the body was flown out on Friday, August 26, 2011 at 2000 hours, and sometime before the arrival of the trapping team which was flown in on Saturday morning, August 27, 2011. The tracks led south up the trail from where the body had been cached. The front pad width of these cub tracks measured 7.8 cm (3.1 in) and the hind pad width measured 7.2 cm (2.8 in). Less distinct grizzly bear tracks with a pad width of 11-12 cm (4.3 - 4.7 in) were also observed on the trail. The larger tracks are consistent with an adult female grizzly bear, while the smaller tracks are consistent with a grizzly bear cub-of-the-year.

Another set of grizzly bear tracks of an adult plus at least one cub-of-the-year were found on a bear path heading from the victim's body cache site to a day bed in an area of lodgepole pine

regeneration west of the body cache site. These tracks consisted of mud and blood paw prints on top of logs lying on the ground. These were not complete tracks and could not be measured accurately. These bloody tracks indicated that a female with a cub or cubs had fed on or made contact with Mr. Wallace's body.

In addition, a second path used by a bear was also found heading west from the victim's body cache site. Evidence suggested that a bear ran from the body cache site toward the lodgepole pine regeneration. While running through the blow-down numerous dead limbs were broken from branches of logs lying on the ground. Partial bear tracks on some of the logs contained dried blood. Track size indicated a medium size adult grizzly bear. Bear hair was collected from a broken staub on one of the logs and DNA analyses indicated that the hair came from a female grizzly bear. This hair did not match DNA from the bear scats found at the site, any of the genotypes in the IGBST DNA database, or the genotype of the female grizzly bear (Wapiti sow) involved in the human fatality along the Wapiti Lake trail earlier in the summer. The DNA from this hair was a DNA match with DNA from adult female grizzly bear #693 captured on October 4, 2011, 500 m (546.8 yds) from the fatality site. Adult female grizzly bear #693 was not accompanied by cubs, yearlings, or two-year-olds and had no previous capture history.

Bite Wound Evidence

Upper Canine Width - On Sunday, August 28, 2011, three canine bite wounds on the victim's body were measured at the autopsy in Bozeman, Montana. The center-to-center distance of all three of the upper canine bite wounds on the victim's back measured 60 millimeters (mm) or 2.4 in. Upper canine bite wounds of this size are too large to be from a mountain lion, wolf, or average-sized adult male or female black bear, and too small to be from a large adult male grizzly bear. A 60-mm upper canine width is consistent with an adult female grizzly bear, subadult male grizzly bear, or large adult male black bear. The upper canine puncture wounds were fairly small and somewhat rounded, suggesting that they were inflicted by a young adult bear and not by an old bear with extremely worn or broken upper canines.

Lower Canine Width – Three lower canine bite wounds were measured on the victims back. One of the lower canine puncture wounds tore the skin making the tooth impression less distinct and harder to measure. The centers of the lower canine punctures had to be estimated. The lower canine estimated center-to-center distances were 50 mm (2.0 in), 52 mm (2.1 in), and 55 mm (2.7 in). Lower canine bite wounds of this width size are too large to be from a mountain lion, wolf, or average-sized adult male or female black bear, and too small to be from large adult male grizzly bear. A 50-55 mm lower canine width is consistent with an adult female grizzly bear, subadult male grizzly bear, or large adult male black bear.

Bear Saliva DNA Evidence

Multiple bite wounds on the victim's body and clothes were swabbed with swabs moistened with sterile water to collect saliva of the bear that attacked and/or partially consumed the victim. All of these swabs were non-reactive for DNA. Heavy rain and hail on Thursday afternoon which saturated the victims clothes may have contributed to deterioration of saliva DNA evidence.

Bear Scat DNA Evidence

The Wildlife Genetics International laboratory in Canada was able to get genotypes from two bear scats collected near Mr. Wallace's body. Bear scat number #1 was collected next to the victim's hat and bandana and 4.4 m (4.8 yds) southwest of the victim's body (Table 1). DNA from bear scat #1 indicated that it was from the adult female grizzly bear referred to as the Wapiti sow that had been captured on September 28, 2011. Bear scat #2 was collected next to the victim's hat and bandana and 6.9 m (7.5 yds) west-southwest of the victim's body. DNA from bear scat #2 indicated it was from the Wapiti sow's blonde colored male cub captured on September 29, 2011. DNA from the female bear scat (bear scat #1) collected near the victim's body matches DNA from both hair and scat from the Wapiti sow collected at the Wapiti Lake trail fatality incident site of July 6, 2011. DNA from the male scat (bear scat #2) did not match the genotype of the male bear scat collected at the Wapiti Lake trail fatality incident site, but was consistent with a sibling of that male bear. DNA from the scats of the female and male bears at the Wallace fatality site did not match any of the 619 bears in the IGBST DNA database and were therefore new bears with no known previous management or capture history.

along the Mary Mountain trail in Yellowstone National Park on August 26, 2011.

Table 1. Distance in meters (m) of bear scats #1 and #2 from Mr. Wallace and his possessions

	Distance From						
	Hat and Piece of Torn Cloth						
Evidence	Body	Bandana	Whistle	and Blood Spot			
Bear Scat #1	4.4 m (4.8 yds)	1.3 m (1.4 yds)	6.9 m (7.5 yds)	8.2 m (9.0 yds)			
Bear Scat#2	6.9 m (7.5 yds)	1.3 m (1.4 yds)	4.4 m (4.8 yds)	5.6 m (6.1 yds)			

Bear Hair DNA Evidence

Bear Hair Collected From the Victim's Body and Clothes – The Wyoming lab was only able to get a partial genotype from the bear hair collected from the victim's body and clothes. Microscopic analysis confirmed the hair as being from a bear. Most of the hairs collected from the victim's body and clothes were non-reactive (no DNA extracted). The partial genotype allowed identification of the sex of a bear that had contact with the victim's body. The bear was a male. The partial genotype did not allow identification of the individual bear or bear species (grizzly or black). From this hair we cannot determine if this bear was an adult male, subadult male, yearling male, or male cub-of-the-year. Heavy rain and hail on Thursday afternoon which saturated the victims clothes may have contributed to deterioration of saliva DNA evidence.

Bear Hair Collected From Soil of the Body Cache Site – The hair collected from the soil on top of, under, and around the victim's body was all non-reactive or turned out to be human hair. Heavy rain and hail on Thursday afternoon which saturated the victims clothes may have contributed to deterioration of saliva DNA evidence.

Bear Hair Collected from Logs Along the Bear Trails Leading from the Victim's Body - The Wyoming and Canadian labs were able to get a complete genotype from one set of hair samples collected from a broken-off branch on a log along a bear path 20 m (21.9 yds) west of the victim's body. The DNA indicates that the hair on the staub of this log was left by adult female grizzly bear #693 which was captured on October 4, 2011, 500 m (546.8 yds) from the Wallace fatality site. The DNA from this hair does not match the DNA collected from the bear hair (Wapiti sow's hair) snagged on the eye glasses of the victim (Mr. Matayoshi) in the Wapiti Lake

trail fatality incident, and did not come from offspring of the bear involved in the Wapiti incident.

The Wyoming and Canadian labs were also able to get a genotype from bear hair collected from a staub next to a bear day bed approximately 150 m (164 yds) southeast of Mr. Wallace's body. The daybed was associated with a bison carcass and may not be directly related to the fatality incident. The DNA from this hair is from a male grizzly bear. The DNA from this hair did not match the DNA from the hair collected from the staub 20 m (21.9 yds) from Mr. Wallace's body, two bear scats found near the victim's body, or bear hair snagged on the eye glasses of the Wapiti Lake trail incident victim (Mr. Matayoshi). This bear was also not offspring of the bear involved in the Wapiti Lake trail fatality incident. The DNA from this male bear was a match with the genotype of a male grizzly bear in the IGBST DNA database. The hair in the database was collected remotely from a hair snare at Clear Creek on the east side of Yellowstone Lake during a research project in 2008.

Summary of Track Evidence Related to the Mary Mountain Incident

- Sometime after the last rain following the fatality and before Mr. Wallace's body was located by park personnel at approximately 1800 hours on Friday August 26, 2011, a small adult female grizzly bear, yearling grizzly bear, or subadult grizzly bear left hind foot tracks in the hiking trail next to the victim's body. The width of the hind foot tracks was 10 cm.
- Sometime after the fatality but prior to the body being removed, a female grizzly bear visited the body and left bloody tracks on logs heading west from the victim's body cache site. Hair from this bear was snagged on the staub of a log approximately 20 m (21.9 yds) from the body cache site. DNA providing both an individual genotype and sex of the bear (female) was obtained from this hair.
- Sometime after the fatality but prior to the body being flown out, a female grizzly bear with a least one cub-of-the-year visited the victim's body and left partial bloody paw prints on logs along a path leading from the body to the young forest regeneration to the west of the body cache site.
- Sometime after Mr. Wallace's body was flown out at 2000 hours on Friday, August 26, 2011, and sometime prior to the arrival of the trapping team on the morning of August 27, 2011, a grizzly cub-of-the-year left fresh tracks in the dust on the trail next to the body cache site. The front tracks measured 7.8 cm (3.1 in) and the hind foot tracks measured 7.2 cm (2.8 in). These tracks match the foot pad measurements of the dark colored grizzly cub-of-the-year captured at the Wapiti trap site on September 29, 2011 (Wapiti sow's dark colored cub).
- On September 22, 2011, yearling male grizzly bear #688 was observed along the Natural Bridge road. The bear's tracks measured 10.0 cm (3.9 in) in the dirt, the same as the hind foot tracks found in the trail next to Mr. Wallace's body on August 26, 2011, the day the body was found. A female grizzly bear with one large yearling and one small yearling was observed multiple times in Hayden Valley during summer 2011. Yearling male #688 is the larger of the two yearlings. The adult female and the smaller yearling were not captured during the fatality investigation. No DNA from grizzly bear #688 was found at the Wallace fatality site.

• *Conclusion:* Based on track evidence, an adult female with cubs and an adult female with yearlings or a subadult or small adult female grizzly bear were present at the Wallace fatality site. Bloody cub paw prints indicate that an adult female with cubs likely fed on or made contact with Mr. Wallace's body.

Summary of Bite Wound Evidence Related to the Mary Mountain Incident

- As evidenced by canine bite wounds on the victim's body, an adult female grizzly bear, subadult male grizzly bear, or large adult male black bear bit Mr. Wallace on the back. As evidenced by defensive wounds on Mr. Wallace's hands and arms and bruising associated with some of the wounds on his body, Mr. Wallace was alive when the attack was initiated.
- *Conclusion:* Based on bite wound evidence, an adult female grizzly bear, subadult male grizzly bear, or large adult male black bear attacked Mr. Wallace.

Summary of DNA Evidence Related to the Mary Mountain Incident

- Based on bear hair collected from the victim's body, a male bear of unknown age and species made contact with Mr. Wallace (Table 2).
- DNA from the bear known as the Wapiti sow (#2011030) captured on September 28, 2011, is a match with DNA from the female bear scat found along the suspected attack path approximately 4.4 m (4.8 yds) from Mr. Wallace's body. DNA from the Wapiti sow is also a DNA match with the female bear scat collected at the Matayoshi fatality site. In addition, hair collected from the Wapiti sow is also a DNA match with grizzly bear hair snagged on Mr. Matayohi's eye glasses.
- DNA from the Wapiti sows' blonde colored male cub (#2011032) is a match with DNA from the male bear scat found along the suspected attack path approximately 6.9 m (7.5 yds) from Mr. Wallace's body.
- DNA from the Wapiti sows' dark colored male cub (#2011031) is a match with DNA from the male bear scat found at the Matayoshi fatality site.
- DNA from adult female grizzly bear #693 captured on October 4, 2011 approximately 500 m (546.8 yds) from the Wallace fatality site, is a DNA match with the female grizzly bear hair found along a fresh bear path approximately 20 m (21.9 yds) from Mr. Wallace's body.
- DNA from yearling male grizzly bear #688 captured on the Natural Bridge Road on September 21, 2011, and whose on the ground track size impressions matched tracks found in the trail at the Wallace fatality site, did not match with any DNA found at the attack site. Due to the considerable over-lap in track sizes between different individual bears, this yearling bear and its mother cannot be conclusively linked to the fatality site.
- DNA from one additional unmarked individual bear, a male, was collected approximately 150 m (164 yds) southeast of Mr. Wallace's body. Based on DNA, this male bear is not related to either the Wapiti sow or female grizzly bear #693. This male bear hair was collected on a staub at a daybed associated with a bison carcass and therefore cannot be directly linked to the fatality incident. The DNA from this male bear was a match with the genotype of a male grizzly bear in the IGBST DNA database. The hair in the database was collected remotely with a barbed wire hair snare at Clear Creek on the east

side of Yellowstone Lake during a research project in 2008. This bear is not currently and likely has never been captured or radio collared.

• DNA Evidence Conclusion: DNA evidence indicates that the Wapiti Sow (#2011030) and the Wapiti sows' blonde cub (#2011032) were both present at the Wallace fatality site and deposited scats there. By association, we can assume that the Wapiti sows' dark colored cub (#2011031) was present as well. In addition, adult female grizzly bear #693 was also present at the Wallace fatality site. DNA from an additional grizzly bear, an unmarked male, from hair found at a daybed associated with a bison carcass near the fatality location cannot be directly linked to the fatality site. The male bear was never captured during the investigation.

Table 2. DNA results from bear hair and scat samples collected at the Wallace fatality site along the Mary Mountain Trail in Yellowstone National Park, 2011.

	DNA Results							
	Distance			Individual	Match With	Individual		
Evidence	To Body	Genus/Species	Sex	Genotype	Known Bear	Bear		
Bear Hair on Body	0 meters	Ursus/Unknown	Male	No	Not Possible	Not Possible		
Bear Scat #1	4.4 meters	Ursus/arctos	Female	Yes	Yes	Wapiti Sow ^a		
Bear Scat #2	6.9 meters	Ursus/arctos	Male	Yes	Yes	Blond Male Cub of		
Bear Hair on Log	20 meters	Ursus/arctos	Female	Yes	Yes	Wapiti Sow Adult Female Grizzly #693 ^b		
Bear Hair at Daybed Associated with Bison Carcass	150 meters	Ursus/arctos	Male	Yes	Yes ^c /No ^d	Unmarked Research Bear From Clear Creek		

^aThe Wapiti Sow is also the bear known (through DNA) to be involved in the Matayoshi Fatality on July 6, 2011. The Wapiti sow and her two cubs were captured and removed from the ecosystem on September 28, 2011.

^bAdult female grizzly bear #693 was first captured on October 4, 2011, approximately 500 m (546.8 yds) from the Wallace fatality site. Grizzly bear #693 was radio collared and released on site pending results of DNA analysis.

^cDNA match with bear hair collected from a barbed wire hair snare in the Clear Creek drainage on the east side of Yellowstone Lake during a research project in 2008.

^dThis bear has likely never been captured as a research or management bear and is known only from hair collected remotely from a hair snare during a research project.

Aerial Reconnaissance

In an effort to identify grizzly bears using the Hayden Valley area, nine reconnaissance flights were conducted during the 33 day period starting on August 27, 2011, the day after Mr. Wallace's body was discovered, through September 29, 2011, the day the Wapiti sow's cubs were captured. During reconnaissance flights over Hayden Valley, 30 bear sightings and/or radio locations (telemetry) of a minimum of 19 individual bears were documented. Individual bears in the Hayden Valley area included radio collared grizzly bears #155, #211, #281, #321, #394, #448, #481, #688, and #689. In addition, an ear-tagged lone adult female (possibly #205), and an ear-tagged adult female with two yearlings were observed. Six unmarked grizzly bears were also observed in Hayden Valley, including the Wapiti sow and her two cubs-of-the-year, one un-marked subadult grizzly bear, one unmarked average-size grizzly bear, and one large unmarked adult male grizzly bear.

Reconnaissance Flights

August 27, 2011 – Grizzly bears #448 and #481 were radio-located 9.5 and 3.4 miles, respectively, away from the fatality site.

August 30, 2011 – One unmarked subadult grizzly bear was observed 4.5 miles from the fatality site. Grizzly bears #448 and #481 were radio-located 9 and 6-7 miles, respectively, from fatality site. The Wapiti sow and 2 cubs-of-the-year were observed on a bison carcass with 4 wolves in the Sour Creek drainage.

September 2, 2011 – No bears were observed in the Hayden Valley area.

September 4, 2011 – Grizzly bear #155 was located in the Canyon area.

September 10, 2011 – Grizzly #155 was radio-located in Cascade Lake area, grizzly bear #281 was radio-located in Otter Creek drainage, and grizzly bear #394 was radio-located in the Mount Washburn area. An ear-tagged female (possibly grizzly #205) was observed in the Hayden Valley.

September 11, 2011 – An ear-tagged adult female grizzly bear with 2 yearlings was observed between Trout Creek and Elk Antler Creek in the Hayden Valley.

September 27, 2011 – Grizzly bears #155, 211, 281, 321, 394, 688, and 689 were all radiolocated. One uncollared grizzly bear was observed in west side of the Hayden Valley. The Wapiti sow and her cubs were not observed.

September 28, 2011 – The Wapiti sow and her cubs were not observed. No bears were seen in the Hayden Valley.

September 29, 2011 – The Wapiti sow and two cubs, grizzly bear #321 and yearling #689, and one large unmarked grizzly bear were observed or located in the Sour Creek drainage.

Bear Trapping Operations

Bear traps were set at the fatality site of Mr. Wallace on Saturday, August 27, 2011, the day after Mr. Wallace's body was discovered. Initial trapping operations at the fatality site used minimal bait to increase the chances of catching the target bear while minimizing the chances of luring bears that were not involved in the incident to the site. Later, traps were set over a larger perimeter to catch any bears in the area. Some trap sites were used primarily to attract large adult male grizzly bears away from other trap sites to increase the probability of catching females with young and subadults, the sex and age classes of the bears thought to be involved in the incident based on track and bite wound evidence. Bear trapping operations continued through the morning of October 16, 2011.

Traps were set at 10 different locations in the Hayden Valley area (Figure 3). In 173 trap-nights of effort, there were 25 captures of 13 individual grizzly bears. Five adult males, four adult females, 2 yearling males, and two male cubs-of-the-year were captured. Adult male grizzly bear #281 was captured six times, adult male #394 four times, adult male #211 three times, adult female #321 twice, adult female #448 twice, adult male #155 once, adult male #589 once, yearling male #688 once, yearling male #689 once, adult female #693 once, and the unmarked Wapiti female and her two male cubs-of-the-year were captured once each.

Bear Trapping Effort

Bear traps were set at the following locations in an effort to catch the bears involved in the Mary Mountain trail fatality:

Alum Creek trap site: 12 trap-nights. Arnica Creek trap site: 1 trap-night, 4 bait-camera nights. Bridge Creek trap site: 5 trap-nights. Crater Hills trap site: 24 trap-nights, 1 bait/camera night. Grebe trap site: 30 trap-nights. Highland Springs trap site: 6 trap-nights. Mary Mountain fatality site: 15 trap-nights. Natural Bridge road trap site: 12 trap-nights, 13 bait/camera nights. Otter Creek trap site: 30 trap-nights. Wapiti trap site: 38 trap-nights.

Bear Captures

September 2, 2011 – Twenty-five year-old, adult male grizzly bear #155 was captured at the Otter Creek trap site. Weight = 191 kilograms (kg) or 421 pounds (lbs); upper Canine Width = 72 mm, lower Canine Width = 60 mm; front foot pad width = 16.0 cm, hind foot pad width = 14.0 cm. Grizzly bear #155 was first captured as a 2-year old in 1988 in a management action for killing sheep on the Targhee National Forest. The camine width and hind foot pad measurements of adult male grizzly bear #155 are inconsistent with (significantly larger than) the evidence found at the Mary Mountain fatality site. None of the DNA evidence found at the fatality site was from grizzly bear #155.

September 4, 2011 – Nineteen year-old, adult male grizzly bear #281 was captured at the Grebe Pit trap site. Weight = 243 kg (535 lbs); upper canine width = 72.5 mm; lower canine width = 70.9 mm; front foot pad width = 14.6 cm; hind foot pad width = 13.6 cm. Grizzly bear #281 was first captured as a 4-year-old in 1996 after killing sheep in Pindale, Wyoming. The canine width and hind foot pad measurements of adult male grizzly bear #281 are inconsistent with (significantly larger than) the evidence found at the Mary Mountain fatality site. None of the DNA evidence found at the fatality site was from grizzly bear #281.

September 4, 2011 – Fifteen year-old, adult male grizzly bear, #394 was captured at the Grebe Pit trap site. Weight = 230 kg (507 lbs); upper canine width = 72.5 mm; lower canine width = 70.0 mm; front foot pad width = 15.7 cm; hind foot pad width = 15.0 cm). Grizzly bear #394 was first captured as a 5-year-old in 2001 after killing sheep on the Bridger Teton National Forest. The canine width and hind foot pad measurements of adult male grizzly bear #394 are inconsistent with (significantly larger than) the evidence found at the Mary Mountain fatality site. None of the DNA evidence found at the fatality site was from grizzly bear #394.

September 6, 2011 - Adult male grizzly bear #281 was recaptured at the Grebe Pit trap site. Bear #281 was not handled and was released on site.

September 6, 2011 - Adult male grizzly bear #394 was recaptured at the Grebe Pit trap site. Bear #394 was not handled and was released on site.

September 7, 2011 - Adult male grizzly bear #281 was recaptured at the Grebe Pit trap site. Bear #281 was not handled and was released on site.

September 8, 2011 - Adult male grizzly bear #281 was recaptured at the Otter Creek trap site. Bear #281 was not handled and was released on site.

September 14, 2011 – Adult male grizzly bear #281 was recaptured at the Crater Hills trap site. Bear #281 was not handled and was released on site.

September 15, 2011 – Twenty-one year-old, adult male grizzly bear #211 was captured at the Grebe Pit trap site. Weight = 205 kg (453 lbs); all four canines heavily worn and broken; upper canine width = 68.5 mm; lower canine width = 55 mm; front foot pad width = 15.1 cm; hind foot pad width = 13.4 cm. Grizzly bear #211 was first captured inside Yellowstone National Park in 1993 after bluff charging park visitors near Mae West curve. The canine width and hind foot pad measurements of adult male grizzly bear #211 are inconsistent with (significantly larger than) the evidence found at the Mary Mountain fatality site. None of the DNA evidence found at the fatality site was from grizzly bear #211.

September 15, 2011 – Adult male grizzly bear #394 was recaptured at the Grebe Pit trap site. Bear #394 was not handled and was released on site.

September 16, 2011 - Adult male grizzly bear #211 was recaptured at the Otter Creek trap site. Bear #211 was not handled and was released on site. September 16, 2011 – Adult male grizzly bear #394 was recaptured at the Otter Creek trap site. Bear #394 was not handled and was released on site.

September 17, 2011 - Adult male grizzly bear #281 was recaptured at the Sour Creek trap site. Bear #281 was not handled and was released on site.

September 19, 2011 - Adult male grizzly bear #211 was recaptured at the Crater Hills trap site. Bear #211 was not handled and was released on site.

September 21, 2011 – An unmarked yearling male grizzly bear (became bear #688) was captured at the Natural Bridge road trap set. Weight = 45 kg (100 lbs); upper canine width = 51.5 mm; lower canine width = 47.8 mm; front foot pad width = 10.5 cm; hind foot pad width = 9.4 cm. This bear was observed walking in the dirt along the Natural Bridge road on September 22, 2011 and its track prints were measured. The actual hind foot track impression left in the dirt measured 10.0 cm, the same size as the hind track found in the trail next to the victim's body and measured on August 26, 2011. Track measurements are generally wider than the actual pad measurements because the pad flattens out when the animal places weight on its feet. A female grizzly bear with one large yearling and one small yearling were observed multiple times in Hayden Valley during summer 2011. Yearling male #688 is the larger of the two yearlings. The adult female and the smaller yearling were not captured during the investigation. Based on track size alone, this yearling (and by association his mother and sibling) cannot be ruled out as being present at the Wallace site. However, no DNA evidence linking this bear to the Wallace fatality site was ever found.

September 22, 2011 – Nineteen-year-old female grizzly bear #321 (and her unmarked male yearling) were captured at the Wapiti trap site. Weight = 122 kg (269.5 lbs); upper canine width = 65 mm; lower canine width = 55 mm; front foot pad width = 13.6 cm; hind foot pad width = 12.7 mm. Grizzly bear #321 was first captured as a research bear in Yellowstone National Park in 1998. None of the DNA evidence found at the fatality site was from grizzly bear #321.

September 22, 2011 – An unmarked male yearling (became bear #689) was captured at the Wapiti trap site along with his mother, bear #321. Weight = 49 kg (109 lbs); upper canine width = 50 mm; lower canine = 43 mm; front foot pad width = 10.5 cm; hind foot pad width = 10.4 cm. None of the DNA evidence found at the fatality site was from grizzly bear #689.

September 28, 2011 – On Wednesday evening, the unmarked adult female grizzly referred to as the Wapiti sow was captured at the Wapiti trap site. Weight = 113 kg (249.5 lbs); upper canine width = 58.0 mm; lower canine width = 52.9 mm; front foot pad width = 12.1 cm; hind foot pad width = 11.0 cm. The Wapiti sow was estimated to be 6-7 years old. DNA from the Wapiti sow matches DNA from the female bear scat found near some of Mr. Wallace's possessions and 4.4 meters (4.8 yds) from his body. DNA evidence indicates that the Wapiti sow was responsible for the death of Mr. Matayoshi on the Wapiti Lake trail in Hayden Valley on July 6, 2011. The Matayoshi fatality site is approximately 13 kilometers (8.1 mi), straight line distance, from the Wallace fatality site. DNA from the Wapiti sow is a DNA match with hair snagged on Mr. Matayoshi's eye glasses and from a bear scat collected at the Matayoshi fatality site. Although the Wapiti sow had never been previously captured and was not wearing a radio collar or eartags, she was the only feinale with cubs-of-the-year known to be frequenting Hayden Valley during the spring and summer of 2011. The Wapiti sow was also easily recognized by the presence of one of her cubs which had a very distinctive blonde head. The Wapiti sow was primarily observed on the east side of the Yellowstone River in Hayden Valley, but was also observed a few times on the west side of the river (Figure 4).

September 29, 2011 – On Thursday morning, the Wapiti sow's blonde-colored male cub was captured in a trap at the Wapiti trap site. Weight = 20 kg (45 lbs); upper canine width = 42.8 mm; lower canine width = 35.8 mm; front foot pad width = 8.5 cm; hind foot pad width = 7.8 cm. DNA from this bear is a DNA match with the male bear scat found near some of Mr. Wallace's possessions and 6.9 meters (7.5 yards) from his body.

September 29, 2011 – On Thursday morning, the Wapiti sow's dark-colored male cub was captured in a trap at the Wapiti trap site. Weight = 19 kg (42 lbs); upper canine width = 39.5 mm; lower canine width = 35.9 mm; front foot pad width = 7.8 cm; hind foot pad width = 7.2 cm. This bear's track width measurements are consistent with tracks found on August 27, 2011 in the dust on the trail next to where Mr. Wallace's body had been cached by a bear. DNA from this bear is a match with DNA from the male bear scat collected at the Matayoshi fatality site.

September 29, 2011 – Nineteen-year old female grizzly bear #321 was captured at the Wapiti trap site. Her male yearling, grizzly bear #689, was present at the trap site but was not caught. Bear #321 was not handled and was released on site.

October 2, 2011 - Nine-year-old, adult female grizzly bear #448 was captured at the Natural Bridge road trap site. Grizzly bear #448 was already wearing a radio collar (from a research capture in 2010) and was already in the IGBST DNA database. Thus, she was not handled and was released on site. Grizzly bear #448 was first captured as a research bear as a yearling in 2003. None of the DNA evidence found at the fatality site was from grizzly bear #448.

October 4, 2011 – An unmarked, 8-10-year-old adult female grizzly bear was captured at the Highland Springs trap site and became bear #693. Weight = 141 kg (310 lbs); upper canine width = 65.0 mm; lower canine = 60.0 mm; front foot pad width = 12.3 cm; hind foot pad width = 12.3 cm; hind foot pad width = 12.3 cm. DNA from this bear was a match with DNA from bear hair collected on a bear path 20 meters (21.9 yards) from Mr. Wallace's body.

October 4, 2011 – Nine-year-old, female grizzly bear #448 was re-captured at the Arnica Creek trap site. Weight = 126 kg (277 lbs); upper canine width = 59 mm; lower canine = 58 mm; front foot pad width = 12.0 cm; hind foot pad width = 10.8 cm. None of the DNA evidence from the fatality site was from grizzly bear #448.

October 4, 2011 – Nine-year-old, adult male grizzly bear #589 was captured at the Bridge Creek trap site. Weight = 167 kg (368 lbs); upper canine width = 69.5 mm; lower canine = 65.7 mm; front foot pad width = 13.5 cm; hind foot pad width = 12.5 cm. The canine width and hind foot pad measurements of adult male grizzly bear #589 are inconsistent with (significantly larger than) the evidence found at the Mary Mountain fatality site. None of the DNA evidence found at the fatality site was from grizzly bear #589.

Conclusion

On August 26, 2011, the partially consumed and cached body of 59 year-old Mr. John Wallace was found in Hayden Valley next to the Mary Mountain trail. Wounds found on Mr. Wallace's body were consistent with a bear attack. Hayden Valley contains abundant bear foods and is known to have a high density of grizzly bears. Black bears are rarely observed in Hayden Valley. The autopsy indicated that Mr. Wallace had been in good health prior to his death. Defensive wounds on the victim's hands and arms, as well as bruises associated with bite wounds on his body, indicate that Mr. Wallace was alive when attacked by the bear. His good health combined with the presence of defensive wounds and bruising associated with bite wounds, rules out the possibility that he died from natural causes and was later scavenged by bears. A bison carcass surrounded by 16 bear day beds was found 330 m (360.9 yds) southeast of the body. A second bison carcass located approximately 2.4 km (1.5 mi) from the body was being scavenged by at least nine different grizzly bears on August 22, 2011, three days before the attack on Mr. Wallace. Photo evidence indicates that the female grizzly bear known as the Wapiti sow and her two cubs were feeding on that bison carcass on August 22, 2011. DNA evidence indicates that the Wapiti Sow (#2011030) and the Wapiti sows' blonde cub (#2011032) were both present at the Wallace fatality site and deposited scats there. By association, the Wapiti sows' dark colored cub (#2011031) was likely present as well, as cubs are usually accompanied by their mothers. Bloody cub tracks at the site indicate that a female with cubs had likely fed on Mr. Wallace's body. In addition, DNA evidence from hair indicates that adult female grizzly bear #693 was also present at the Wallace fatality site. DNA from an additional grizzly bear, an unmarked male, from hair found at a daybed associated with a bison carcass near the fatality location cannot be directly linked to the Wallace fatality site, but cannot be completely ruled out either. The male bear was not captured during the investigation. In addition to the presence of four individual bears based on DNA evidence, tracks found in the trail near the body on August 26 suggest that a subadult grizzly, independent yearling grizzly, small adult female grizzly (track size smaller than #693), or a female grizzly accompanied by one or more yearlings, were also present at the Wallace attack site. Unless weaned early, yearling grizzly bears are usually accompanied by their mothers. No DNA evidence of these bears was found at the site.

The roles that the Wapiti sow and adult female grizzly bear #693 played in the Wallace fatality and/or consumption of his body are not known, although it is likely, based on the presence of their scats and the bloody cub paw prints, that the Wapiti sow and her cubs scavenged on the body. Given the large number of bears that were utilizing nearby bison carcasses, DNA and track evidence suggesting that several bears were present in close proximity to the fatality site, and the lack of an eyewitness, it is not possible to precisely determine the identity of the bear or bears responsible for the death and/or consumption of Mr. Wallace.



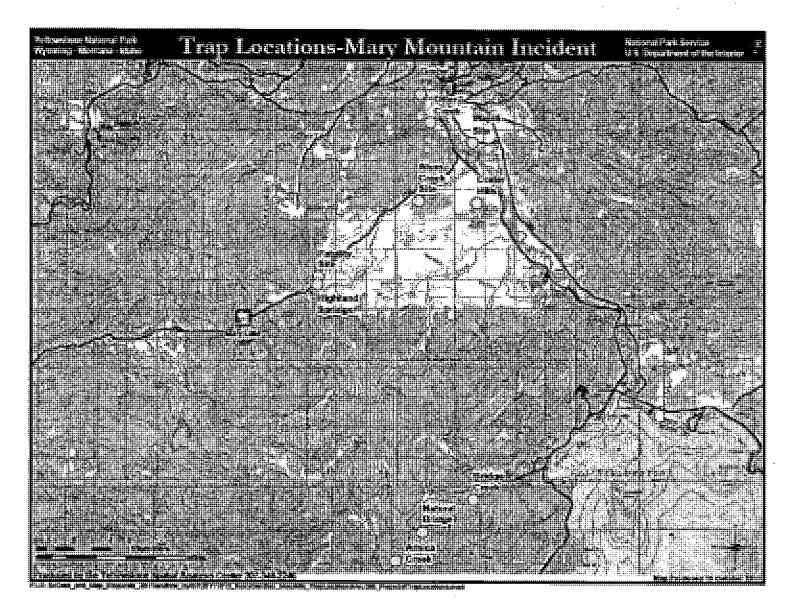



Figure 4. Observations of the female grizzly bear with two cubs-of-the-year known as the Wapiti sow, Hayden Valley area, Yellowstone National Park, 2011.



.

.

r

Acknowledgements

Dave Page, Justin Ivary, Matt Vandzura, Kyle McDowell, and Kerry Gunther conducted the initial investigation of the fatality site on the night the body was found. Dave Page, Pat Navaille Travis Wyman, and Craig Whitman, conducted follow-up investigation of the fatality site the next day. Craig Whitman, Travis Wyman, Lynn Clarke, John Carnes, and Jonathan Ball conducted roadside and helicopter assisted backcountry trapping operations. Chad Dickinson, Seth Thompson, Travis Wyman, and Doug Blanton conducted horse-assisted backcountry trapping operations. Pilots Dave Stradley and Steve Ard along with observers Travis Wyman, John Carnes, Doug Blanton, Dan Stahler, and Josh Irving conducted aerial reconnaissance flights. Colette Daigle-Berg, Bonnie Whitman, and Kerry Gunther collected forensic evidence at the autopsy. Bonnie Whitman, Craig Whitman, and Kerry Gunther sifted through the soil and debris from the body cache pile for bear hair. Mark Haroldson of the Interagency Grizzly Bear Study Team made his staff available for all aspects of the investigation and trapping operations. Kevin Frey provided tooth measurements from skulls of different bear, wolf, and mountain lion sex and age classes for bite wound comparisons. Tyler Coleman assisted with preparation of scat samples for shipment to the laboratories. Mark Bruscino and his staff relayed DNA samples to the Wyoming Wildlife Forensics Laboratory. Nick Herring flew DNA samples to the Wyoming Wildlife Forensics Laboratory. Chris Servheen and Wayne Kasworm assisted with getting DNA samples to the Wildlife International Genetics Laboratory in Canada. Kimberly Frazier of the Wyoming Game and Fish Wildlife Forensics Laboratory conducted DNA laboratory analysis of bear hair and saliva samples and gave up her weekend to complete DNA analysis in a timely manner. Leanne Harris of the Wildlife International Genetics Laboratory conducted DNA analysis of bear scat and hair samples. Wendy Hafer and her staff provided helicopter operations assistance. Many other people assisted with all aspects of the investigation.

Ranger Stephen Roper Report

6

SUPPLEMENTAL CRIMINAL INCIDENT RECORD

SYSTEM AREADATE OF IYellowstone National Park8/26/			CASE INCIDENT NUMBER
i enowstone National Fark	0/20	J I I I	11-4353
NATURE OF INCIDE	NT	RECLASS	IFICATION OF INCIDENT
Fatality Investigation			

TABLE OF CONTENTS:

Summary Report: Ranger Stephen Roper

On-Scene Investigation Team

Ranger Dave Page Report

Reports – Investigative Service Branch (NPS)

On-Scene Photo Log

Assisting Ranger Reports

Stephen Roper	. At 1/2	///
Stight and 466 10/6/	11 1/14/ Terrin 1200	10/13/11
SUBMITTED BY: BADGE # DATE	REVIEWED BY: BADGE #	DATE

SUPPLEMENTAL CRIMINAL INCIDENT RECORD

SYSTEM AREA	DATE OF INCIDENT		CASE INCIDENT NUMBER	
Yellowstone National Park	8/26/11		11-4555	
NATURE OF INCIDENT Fatality Investigation		RECLASS	SIFICATION OF INCIDENT	

SUMMARY: On August 25, 2011, subsequent to receiving a report from visitors of a deceased male body near the Canyon Village side of the Mary Mountain Trailhead, a male identified as John Wallace was located adjacent to the trail approximately six miles from the Canyon Village trailhead in the Hayden Valley. Investigations and autopsy results showed Wallace died due to injuries sustained from by a grizzly bear attack. Evidence collected on-scene included hair and scat samples that were transferred to the park Bear Management Biologist for DNA forensic analysis.

NARRATIVE:

On August 26, 2011, at approximately 1630 hours, I received a report of a body found in the Canyon District in Yellowstone National Park. Snake District Ranger Matthew Vandzura requested that I respond from Grant Village to assist in the investigation. I responded and when I arrived at the Canyon Ranger Station Incident Command Post, I was briefed by Special Agent Dan Kirschner and Operations Chief Ranger Boone Vandzura. I was then assigned lead of investigations.

Initial Report:

Ranger Boone Vandzura informed me that a father and daughter (and the second se

A green Jeep Cherokee, bearing Michigan registration was located at the trailhead of the Mary Mountain Trail on the Canyon Village side. This was the only vehicle unaccounted for from both sides of the trail (Old Faithful and Canyon Village). Ranger Chris Flesch informed me that the Jeep had been parked at this location for over 24 hours, a violation of day use restrictions on in Hayden Valley. Ranger Chris Flesch stated he observed the Jeep at the trailhead on the afternoon of August 25, 2011. Dispatch notified me that the Jeep was registered to John Wallace. A check with Canyon Village Campground Xanterra employees showed that Wallace was currently registered in the campground at site D82. Ranger Mark Plona checked this site but could not locate any occupants. The occupants of adjacent campsites surrounding D82 informed Ranger Mark Plona that they had not seen anyone at site D82 for a day.

Scene Investigation:

At approximately 1800 hours on August 26, 2011, the on-scene team notified me that they located a deceased male body on the Mary Mountain Trailhead. The area of the body located by the on-scene team was consistent with the reported location and general description given by the reporting party of

The on-scene team stated the male body they located matched basic features of a picture of Wallace's Michigan driver's license (provided by Yellowstone National Park Dispatch). The on-scene team also informed me that they located a key to a Jeep in the pants pocket on the body. The on-scene team informed me that the body had

Stephen Roper	. 466	10/6/11	Null Horson 10	200 10/13/1	'/
SUBMITTED BY:	BADGE #	DATE	REVIEWEØ BY: Y BAD	GE# DATE	

SUPPLEMENTAL CRIMINAL INCIDENT RECORD

SYSTEM AREA	DATE OF INCIDENT		CASE INCIDENT NUMBER
Yellowstone National Park	8/26/11		11-4555
NATURE OF INCIDENT Fatality Investigation		RECLASS	IFICATION OF INCIDENT

been partially consumed by an animal and partially buried (by approximately two inches of dirt). Special Agent Justin Ivary informed me that the on-scene team did not observe any bears in the area, but that they had observed bear tracks, bear scat and hair near the body. Special Agent Justin Ivary stated he completed the onscene investigation with Ranger Dave Page. The body was collected in a body bag and flown to a prepared landing zone near the upper falls in Canyon Village. The body was then transported to Canyon Maintenance Yard and held by Assistant Park Coroner Ranger Colette Daigle-Berg and Ranger Amanda Wilson. Assistant Park Coroner Ranger Dennis Lojko assisted Ranger Colette Daigle-Berg.

Subject Investigation:

Special Agent Dan Kirschner, Ranger Dennis Lojko and I contacted Assistant United States Attorney Lee Pico and advised him of the situation. AUSA Pico advised me to impound the Jeep and inventory it per park policy. Ranger Thomas Mazzarisi and Ranger Katie Trewick impounded the vehicle (towed from Mary Mountain Trailhead to the Canyon Maintenance area by Canyon YPSS (Yellowstone Park Service Station)) and completed an inventory of the vehicle. Items located inside the Jeep showed that Wallace had entered the East Entrance of Yellowstone National Park after passing thru Cody, WY on August 24, 2011, at 0745 hours. Other items inside included: Park entrance ticket, 2008 Yellowstone Trip Planner, 2009 entrance ticket, park map, Backcountry reservation 2009, Xanterra Campground reservation 2011, Yellowstone Backcountry trip planner, 2009 Yellowstone newspaper, 2011 Yellowstone newspaper and Falcon Guide Yellowstone hiking book with hikes marked on the routes in ink, including the Mary Mountain Trail (Alum Creek and Nez Perce Creek). The key located in the pants pocket on the body opened the door and started the engine of the Jeep registered to John Wallace that was parked at the trailhead.

I contacted Yellowstone National Park East Entrance Supervisor Dennis Lenzendorf and asked him to review the entrance camera video located at the entrance booths for August 24, 2011, at 0745 hours. Dennis Lenzendorf informed me that after he reviewed the entrance video, he observed a Jeep matching the one observed at the Mary Mountain Trailhead registered to Wallace. Dennis Lenzendorf indicated that based on the video, the Jeep entered the east entrance to the Yellowstone National Park on August 24, 2011, at 0753 hours. Dennis Lenzendorf stated that the video showed a white male in his 50's matching the general description of Wallace operating the Jeep. Dennis Lenzendorf stated the video did not show anybody else in the vehicle.

Assistant Coroner Ranger Colette Daigle-Berg informed me that she positively identified the body located to be John Wallace, based on the totality of information she had. Ranger Colette Daigle-Berg informed me that the Michigan State Police assisted her in notifying Wallace's next of kinger Colette Daigle Ide Friday night (early Saturday morning on August 27, 2011).

On August 27, 2011, I assigned Rangers Mark Plona and Dennis Lojko to interview Canyon Village Campground personnel. Ranger Dennis Lojko interviewed and an August 31, 2011. works in the Campground Registration Desk for Xanterra Parks and Resort and she remembered checking Wallace into the Campground on August 24, 2011. State Stated Wallace informed her that he was a grizzly bear expert and did not want to hear the "Bear Speech" given to all campground registrants concerning

Stephen Roper			ml 1 the		
Sinter	466	18/6/11	Viet Lerin	1200	10/13/11
SUBMITTED BY:	BADGE #	DATE	REVIEWED BY:	BADGE #	DATE

SUPPLEMENTAL CRIMINAL INCIDENT RECORD

SYSTEM AREA	DATE OF INCIDENT		CASE INCIDENT NUMBER	
Yellowstone National Park	8/26/11		11-4555	
NATURE OF INCIDENT Fatality Investigation		RECLASSIFICATION OF INCIDENT		

being in grizzly bear country. Second stated that she gave Wallace the "Bear Speech" anyway and checked Wallace in as normal. Ranger Dennis Lojko showed stated this was the person she had checked in (see witness statement).

Evidence Investigation:

Special Agent Justin Ivary stated he had recovered a digital camera during his initial on-scene investigation that belonged to Wallace. Special Agent Justin Ivary stated he obtained permission from the construction of the construction of the camera. After reviewing this camera, I identified three pictures taken in the northern end of Hayden Valley near the Mary Mountain Trailhead. These pictures showed cloud cover and the open field of the valley. The internal date on the camera was not set. I submitted these pictures to then National Oceanic Atmospheric Administration (NOAA) master forecaster Kelly Allen (phone 307 857-3898) from the Riverton, Wyoming field office for analysis for a possible time frame based on the clouds in the pictures. Kelly Allen stated that based on the cloud cover, she believed the pictures were taken on the morning or evening of Thursday August 25, 2011.

I assigned Ranger Eric Kelsey to document bear signage and brochures offered to visitors entering Yellowstone National Park thru the East Entrance from Cody, Wyoming along Rt. 14/16/20/North Fork Highway. Ranger Eric Kelsey completed this task and collected brochures in this area on September 5, 2011 (submitted into evidence).

I contacted Yellowstone National Park, Tower Backcountry office to locate a signed hardcopy of the backcountry permit issued to Wallace in 2009. They were only able to provide an electronic copy as all hard copies from 2009 were shredded in the spring of 2011 (as normal operating procedure) (see Wallace backcountry permit 2009).

I also contacted the Grant Backcountry Office concerning paperwork from inside the Jeep that indicated Wallace obtained a backcountry permit in 2007. Grant Backcountry Office personnel informed me that their records were only kept for a maximum period of three years and that all paperwork related to backcountry travel for this time period would have been shredded (as their normal operating procedure).

On September 1, 2011, District Ranger Pat Navaille paid the \$150.94 tow bill to YPSS. On the weekend of September 16, 2011, members of Wallace's family picked up the Jeep and property of Wallace.

Phone Interviews:

I received forwarded emails from Deputy Chief Ranger Nick Herring about people who had contacted the park about possibly seeing Wallace at the Mary Mountain Trailhead on August 25, 2011. Below are summaries of my phone interviews with them.

Several attempts, no answer and mailbox stated it was full on number provided. Phone numbers

	·				
Stephen Roper				• • • •	1 1
0 Harris	1111	istila	al-dettaken	12,20	10/12/11
sumercon	966		I WAR NEWAL		10/D///
SUBMITTED BY	BADGE #	DATE	REVIEWED BV	BADGE #	DATE
SUDMITTED DI.	DADGE #	DAID		DADGE #	DATE /

SUPPLEMENTAL CRIMINAL INCIDENT RECORD

SYSTEM AREA	DATE OF INCIDENT		CASE INCIDENT NUMBER	
Yellowstone National Park	8/26/11		11-4555	
NATURE OF INCIDENT Fatality Investigation		RECLASS	IFICATION OF INCIDENT	

Contact with Co-worker on September 2, 2011. Stated his wife knows a friend who worked with and (Wallace's wife) when she was in Glacier National Park. Wife did not want to talk with me and only confirmed with what workstated. Phone numbers and

Interview on September 1, 2011. I received a forwarded phone message from Canyon District Ranger Pat Navaille. Navaille forwarded this message from Deputy Chief Ranger Nick Herring. The message contained a phone number and contact information for a female from Utah who believed she observed Wallace on Thursday August 25, 2011, in the morning near the trailhead of Mary Mountain in Hayden Valley.

On September 1, 2011, at approximately 1900 hours, I was able to contact this female, identified as stated that she was on vacation to Yellowstone National Park with her husband and their two college aged children stated that on the morning of August 25, 2011, at approximately 0730 hours, while stopped near a pullout at the northern end of Hayden Valley north of Alum Creek, she observed a 4x4 SUV parked in a pullout near the river at the Mary Mountain Trailhead. Stated she took note of a white male between 50 and 60 years old with light colored hair because he did not appear to be interested in the dozens of bison that were swimming across the river at this location. Stated there were several cars on the road and numerous people watching the bison, but this male did not even look at them. Stated she observed this male put on a lot of sunscreen and then a brightly colored back pack (possibly yellow) before walking west across the road into the Hayden Valley towards the Mary Mountain Trail.

stated she observed this male to be focused, methodical and purposeful as he tied his boots, prepared his day pack and went into and then out of his vehicle several times before departing **stated** it took the male at least 10 minutes to prepare and she believed he was going on a day hike since he had a smaller pack and no camping items with him that she could see (no tent or sleeping bag). **Stated** stated she did not observe this male to be carrying bear spray. **Stated** she and her family stayed in Cabin P58 in the Canyon Village area the previous night.

Stephen-Roper		0/-1-1/		//
Stephenton 466	10/6/11	Will tenn	1200	10/13/11
SUBMITTED BY: BADGE #	DATE	REVIEWED BY:	BADGE #	DATE /

1

SUPPLEMENTAL CRIMINAL INCIDENT RECORD

SYSTEM AREA	DATE OF 1		CASE INCIDENT NUMBER
Yellowstone National Park	8/20		11-4555
NATURE OF INCIDE Fatality Investigation	NT	RECLASS	IFICATION OF INCIDENT

SUMMARY OF ASSIGNMENTS

ON-SCENE TEAM:

District Ranger Matthew Vandzura Special Agent Justin Ivary-Lead Ranger Dave Page Bear Management Biologist Kerry Gunther Ranger Kyle McDowell

VEHICLE:

Ranger Thomas Mazzarisi Ranger Katy Trewick

1999 Jeep Cherokee

MI/ VIN:

TENT: Ranger Mark Plona -Inventoried, placed into vehicle

VICTIM ID:

Assistant Park Coroner Ranger Colette Daigle-Berg Key in pocket matching vehicle at trailhead, Confirmation ID with Medical Examiner

John Lawrence Wallace DOB 5/24/1952 SSN

NEXT OF KIN: By Ranger Colette Daigle-Berg and Michigan State Police Notify Control Control

CAMPGROUND:

Ranger Dennis Lojko Interview Surrounding sites, Xanterra check in Booth at Canyon Campground

CORONER:

Assistant Coroner Ranger Colette Daigle-Berg

Stephen Roper	10/6/11	Nul Herrin 120	0 10/13/11
SUBMITTED BY: BADGE #	# DATE	REVIEWED BY: BADGE	# DATE /

SUPPLEMENTAL CRIMINAL INCIDENT RECORD

SYSTEM AREA	DATE OF 1		CASE INCIDENT NUMBER				
Yellowstone National Park	8/20		11-4555				
NATURE OF INCIDE Fatality Investigation	NT	RECLASS	IFICATION OF INCIDENT				

Assistant Coroner Ranger Dennis Lojko Body assist Ranger Amanda Wilson

-Guard Body on August 26, 2011 Body to Bozeman on August 26, 201, positive ID during autopsy

NEXT OF KIN:





NOAA:

Master Forecaster Kelly Allen at Riverton WY office 307 857-3898 kelly.allen@noaa.gov Contacted August 28, 2011 for identification of pictures in Wallace's camera (timeframe) Email report: Possibly afternoon or morning of August 27, 2011

BEAR MANAGEMENT:

Kerry Gunther Travis Wyman Craig Whitman

MARY MOUNTAIN TRAILHEADS:

Bear safety signs taken as evidence Ranger John Murray posted Canyon side Ranger Jenny Blake posted Old Faithful side

WEATHER:

Laura Dooley - Lightening Data Ranger Stephen Roper - NOAA printed weather Ranger Dennis Lojko- Canyon Village hand taken weather observation

Stephen Boper			Alati		<u> </u>
Supherlow	466	10/6/11	11 in ton	1200	13/11
SUBMITTED BY:	BADGE #	DATE	REVIEWED/BY:	BADGE #	DATE

Ranger Dave Page Report

FORM NO. 10-344 (Rev. 3-73)	S. DEPARTMEN	r of the interior (er e						
	NATIONAL	PARK SERVICE	- ·						
·	SUPPLEMENTARY C.	ASE/INCIDENT RECO	RÐ						
ORGANIZATION (PARK) NAME			CASE/INCI	DENT	NUME	ER			
Yellowstone National Park				1	1	4	5	5	5
LOCATION OF INCIDENT			DATE OF I	NCIDE	NT			L	!
				М	0.	DA	Y	Y	R.
Mary Mountain Trail, Canyon District				0	8	2	6	1	1
NATURE OF INCIDENT	·								
Fatality – Bear Attack									
COMPLAINANT'S NAME (Victim)		COMPLAINANT'S ADDR	ESS						
WALLACE, John L. (DOB 05/24/1952)	WALLACE, John L. (DOB 05/24/1952) Chassell MI								

INITIAL REPORT AND ACTION TAKEN:

On August 26, 2011, at about 1330 hours, I (David PAGE, Park Ranger LE) received a report from the Canyon Backcountry Office that two hikers were reporting that they had discovered a dead body on the Mary Mountain Trail. Rangers M. Plona, Brian Speeg, and I responded to the Canyon Backcountry Office and met with the two hikers at about 1340 hours. The hikers, a father and daughter, identified as reported that they were hiking on the Mary Mountain Trail when they came upon a dead body on the trail. They reported seeing the lower legs of a male lying on the trail and the upper body extending off the trail. They reported that the upper body was covered by dirt. They also described seeing a daypack and a water bottle. They believed the body was a male adult due to the size of the hiking boots.

Upon discovery of the body, they did not approach any closer than 5-10 yards. They reported that they left the area quickly being concerned that there might be a bear in the area. They both were aware that bears will "cache" or bury food sources (carcasses). They returned to the Mary Mountain Trailhead in Hayden Valley arriving at about 1315 hours. From here they traveled to the Canyon Backcountry Office to report what they had observed. Prior to arriving at the trailhead, they had contacted two hikers, believed to be French nationals, and told them that they should turn around because of what they had discovered. Through broken English, the couple said that they were going only a short distance.

I questioned the **basis** briefly concerning distance of the body from the trailhead and why they were certain that the person was deceased. They reported the position of the lower legs were not of someone alive, and that the upper body was buried. **build the basis** reported the hair stood up on the back of his neck and that it was obvious that the person was deceased. They believed they had hiked about 6 - 7 miles before making the discovery at about 1030 hours. I had Ranger Speeg respond to the Mary Mountain Trailhead to close the trailhead, interview any hikers returning from the trail, and to note the vehicles parked at the trailhead.

At about 1400 hours, I called Deputy Chief Ranger Nick Herring and informed him of the **sector** report. Herring assumed the role of Incident Commander and I was assigned as Operations Chief. We formulated a plan of trail and area closures and accessing the reported area of the body. I contacted the Old Faithful District Ranger Colleen Rawlings and notified her of the situation. I requested that she assign a ranger to close the Nez Perce Trailhead of the Mary Mountain Trail, note the vehicles at the trailhead, and interview any hikers returning to the trailhead.

After retrieving personal and investigative equipment, I met with the helitack crew at the Canyon helicopter landing zone (LZ). I then returned to the Canyon Ranger Station for a briefing with Ranger Boone Vandzura. B. Vandzura was transitioning to the role of Operations Chief. The decision had been made to insert a search team by helicopter to the reported location on the Mary Mountain Trail to locate the body. The team members would be me, Wildlife Biologist Kerry Gunther, Ranger Matt Vandzura, Ranger Kyle McDowell and Special Agent Justin Ivary. M. Vandzura and McDowell were assigned as perimeter protection utilizing lethal rounds in long guns and Gunther and Ivary would have investigation responsibilities. I was assigned to team leader.

The search team assembled at the Canyon LZ and was briefed. The first flight was comprised of Ivary and I, plus a helitack member and the pilot. On the flight in the trail was checked from the air and two passes along the trail were completed. The trail was searched from the air form with two passes made over the more likely area. The aerial search did not produce any sightings of the body, bears, or hikers in the area. We located a meadow that we believed would be west of the described approximate location of the body and landed. A second flight dropped off the remaining search team members at this location.

The team began hiking the trail towards the east, searching the trail and areas to both sides of the trail. Occasionally boot tracks and bear tracks could be scene in the trail. The tracks, both human and bear, were intermittent and not conclusive of consistent direction of travel (M. Vandzura later attributed the boot tracks to be those of the deceased). After traveling about 2 miles, the team observed at a distance what appeared to be lower limbs of a human body lying in the trail. This observation was confirmed as a deceased human body utilizing binoculars at about 1800 hours. Injuries and trauma to the body were visible that would not be conducive to life.

A	conu	nuea next page
SUBMITTED XXXXXXXXXXXXXXXXXXXXXXXXXXXXXXXXXXX	APPROVED BY (SIGNATURE AND DATE)	,
	PAT NAVALULE AULE 291 10/	8/2011
David Page #626 09/21/2011	Multing	

FORM NO. 10-344 (Rev. 3-73)		OF THE INTERIOR							
ORGANIZATION (PARK) NAME			CASE/INC	IDENT	NUME	BER			
Yellowstone National Park				1	1	4	5	5	5
LOCATION OF INCIDENT			DATE OF I	INCID	ENT	1			<u> </u>
Mary Mountain Trail, Canyon District					10. 8	<u> </u>	6	<u> </u>	<u>R.</u> 1
NATURE OF INCIDENT Fatality – Bear Attack	· ·			1.	10		<u> </u>	-	
COMPLAINANT'S NAME (Victim) WALLACE, John L. (DOB 05/24/1952	2)	COMPLAINANT'S ADDR	ESS Chassell M	Π					

SCENE INVESTIGATION: Friday, August 16, 2011

At about 1803 hours, the team cached equipment a short distance (GPS Way Point 015) from the body. A plan was formulated to conduct the scene investigation and provide scene security. The body was approached from the west to avoid the trail and possibly disturbing remaining tracks. Photographs of the body and scene were taken by Ivary.

The body was lying with the feet, clad in leather hiking boots, in the trail. The upper body was extending away from the trail to the west at roughly a 90 degree angle. The upper body, starting near the waist and extending to the head, was covered in dirt and some plant material that had been dug from around the upper body. One arm was partially visible. On the right side, and upon the body, were an orange Kelty day pack and a nearly buried water bottle (nearly empty). Near the head was a water bottle containing what appeared to be a red sports drink. A rain jacket was lying to the left side of the body. A plastic bag containing a plastic sandwich/lunch container was visible in the piled up dirt. Within the dirt and upon the upper body was a long sleeve, medium weight, button-up shirt.

A short distance from the head of the body, a red handkerchief and a brimmed hat was located. Beyond those two items, a whistle and small piece of plaid cloth was found. The small piece of cloth was later identified as a piece the victim's boxer type underwear. All of the items contained what appeared to be blood on them. The above described items were recorded and collected.

Small logs (small diameter tops of fallen trees) that lay between these items and the body had what appeared to be blood stains on them as if something bloody had had contact with the logs. There appeared to be at least one partial bloody/dirt soiled bear track on one of the downed trees. Although a partial track, it appeared it may have been from a medium sized bear. Two areas of pushed down vegetation extended from the body in a westerly direction. The pushed down vegetation appeared to be a path made recently by animals that came and went from the body. The two paths intersected a short distance to the west of the body and dissipated as they continued west and crossed small to medium sized downed trees. Some logs had what appeared to be partial, or smudged, bloody/soiled bear tracks.

Near the body were standing trees and a broken off tree at about 10 - 12'. These trees were checked for signs of a human or an animal trying to climb them. No broken tree limbs, bark, or tracks at the base of the trees were observed. The fatality scene seemed to be confined to the limited area between the trail and the small piece of cloth that was discovered a short distance from the body.

We searched the area extending out and away from the body, **A**nd located and collected five bear scats. On the trail, bear tracks and boot tracks were observed and photographed. The boot track pattern appeared to match the victim's hiking boot. The boot tracks went in a south and westerly direction and returned to the fatality scene. The tracks appeared to be of normal gait and did not show any acceleration or deceleration marks. The tracks were dimpled and appeared to have been rained on. A more distinct boot track, with a different pattern, was observed just to the north and in an easterly direction from the body. This was attributed to the reporting party (White's), as this fit their description of distance when they sighted the body.

The victim's pack was removed from the dirt and searched for identification. No identification was found in the pack. The pack was mostly empty, but did contain a vehicle key that belonged to a Jeep. It was known that a Jeep was parked at the trailhead. This information was relayed to the Incident Command Post. The button-up shirt and dirt was removed. The body was lying partially on his back and left side. The victim's head was intact with visible trauma. The body was turned onto its side and placed in a body bag. An energy bar, extending from its yellow wrapper, was discovered under the left side of the body. The energy bar was partially consumed as if from a human. The wrapper appeared to be manipulated by a human and not torn into, or bitten, by an animal. The items that were in close proximity to body (day pack, jacket, shirt, and water bottles) were placed in the body bag for transport. The body was removed a short distance to a better location away from trees, placed in a cargo net, and then long- lined via the helicopter to the Canyon LZ. This occurred at about 1920 hours.

continued next page

	/	
SUBMITTED BY (SIGNATURE AND DATE)	APPROVED BY (SIGNATURE AND	DATE)
	PAT NAVAILIE	291 10/8/2011
WT P	PAT NORTHING ALIAN.	211 10/01/2011
David Page 4626 09	9/21/2011	
, and the second s		

FORM NO. 10-344 (Rev. 3-73)	.s. department of the National park sei							
	SUPPLEMENTARY CASE/INCL							
ORGANIZATION (PARK) NAME		CASE/INC	IDENT	NUME	BER			
Yellowstone National Park			1	1	4	5	5	5
LOCATION OF INCIDENT		DATE OF	NCIDE	ENT		1		
			M	Ю.	DA	Y	Y	R
Mary Mountain Trail, Canyon District			0	8	2	6	1	1
NATURE OF INCIDENT Fatality – Bear Attack	· · · · · · · · · · · · · · · · · · ·				1 -	<u> </u>	1.2	_ <u>~</u>
COMPLAINANT'S NAME (Victim) WALLACE, John (DOB 05/24/1952)	COMPLA	INANT'S ADDRESS Chassell M	[]					

SCENE INVESTIGATION: Friday, August 26, 2011 - continued

Prior to being flown out, the search team again searched the surrounding area to make sure there were no other victims. The result of this search was negative. The search team was flown out in two trips, and all members were clear of the fatality site and back in the Canyon area by 2015 hours.

SCENE INVESTIGATION: Saturday, August 27, 2011

On the afternoon of August 27, 2011, I (David Page) returned to the fatality site via helicopter with a team to continue the investigation and to begin a bear trapping operation. The team included Bear Management Biological Technicians Travis Wyman and John Carnes, Special Agent Justin Ivary, Interagency Grizzly Bear Study Team member Craig Whitman and Park Ranger Jackie Hampson.

After being flown to the site, we first checked on a bison carcass that was observed during a flight into the scene. This carcass was about 330 yards from the fatality site. The carcass was of a large bull bison and was estimated to be about a week old. There were obvious signs that the carcass had been fed on by grizzly bears. There were numerous bear scats, tracks, and bear paths in the area of the carcass.

There was a bear path in a draw that led back to the fatality site. Along the bear path, a day bed was discovered in a grassy area below the fatality site. This day bed was approximately 120' from the fatality site. Later, a hair sample was recovered from a dead, leaning lodgepole pine tree near the day bed. The hair appeared to be from a bear. It also appeared to be aged and possibly had been on the tree for some time.

Upon arriving at the fatality site, small bear tracks were observed on the trail and on the disturbed soil where the body was discovered. The track size was of a cub of the year. These tracks were new from the time that we left the area the night before, at about 2000 hours.

I assisted Ivary with photographing the scene and locations where evidence had been collected from the previous evening. On the flight in, Ivary had also taken photographs from the helicopter for an aerial view of the scene. After completing this task, Ivary positioned a remote camera with the fatality site and trail in view. I collected bags of dirt from where the body was discovered.

The fatality site, and area surrounding the site, was searched for additional bear hair evidence. Hair samples were collected from down logs near the site of the body. Hairs were few and difficult to locate. A short distance from the site, hair (believed to be bear hair) was discovered and collected from a downed tree with a curved branch. This branch extended and curved above the downed log. This log was on a bear path that led away from the body's location. This path had numerous blood soiled partial bear tracks on downed logs. The hair was caught on the branch at a height of about 31" from the ground and 19" above the top of the downed log. From the height of the hair on the branch it was likely from a medium sized bear stepping over the log.

Wyman discovered what appeared to be a recent day bed digging on the edge of lodgepole pine regrowth. This day bed was in line from the bear path and was about 220' from the fatality site. Near this day bed site, Wyman discovered additional blood soiled tracks on downed logs. These tracks appeared to be from a medium sized bear and a cub of the year due to their size.

These blood soiled tracks would have occurred from the time of the fatality to the time we arrived at the site at 1803 hours on August 26, 2011. After 2000 hours on August 26, 2001, with the removal of the body, there would not have been any blood, fluids, or rain to mix with soil to allow the described tracks to be left on the downed logs.

We completed our tasks and were flown from the scene by helicopter at about 1800 hours.

SUBMITTED BY (SIGNA	TURE AND DATE)		APPROVED BY (SIGNATIORE AND DATE	5)	
d-D	6-5-		PAT NAVAILLE	291	10/8/2011
David Page	#626	09/21/2011	ann .		

BACKCOUNTRY PERMIT

× 1/0	9 M 9	12 11	inerary [Wallace]
E <u>x</u> it			
THs: C)K1 &	OK1	[Lone Star]
People	e: 1 T	ravel	Code: 01 [Foot]
issuer:	claire	estout	(TO) Operator: CL Use: P
P		ace, J	ohn DOB: 5/24/1952
Vehicl	e: MI		[Created: 7/19/2009 1:17:50 PM]
Nights		Site	Restrictions
07/20	07/20	8G1	Stock = Llamas only
07/21	07/22	8T1	
A STREET PROPERTY OF COMPANY		*****	erted from R0137 on 7, 19/2009
Toyley	v a Nigl	hts/Site	elentry, double-click on its line above

12:11:12 08-28-2011


Ξ

BEAR SIGHTING REPORTS

							gt Office Only
YELL 71 Revised						Repor	
			BEAR S	IGHTING	REPORT	Entere	ed by:
TYPE	OF REPORT =	= Sighting \checkmark	Track	Scat	Feed Sit	e Othe	r
1) Sia	ted By				Address		
		3-26-201	/			Am - Sil	5 AM
Lo	cation of Bear	200 undo o	it had Dec	+ marismo	Time 7.40 trailhead 1	4 Harden V	aller
	Check	k Appropriate Location	Type:			v	
		ent Backcou n Road From				<u>.</u>	E NAD 2 N or NAD 8
				ище winu <u>.</u>	-	· · · · · · · · · · · · · · · · · · ·	
	scription of Bea		Dial 3	÷	· · ·	magain and a second second	
А.					own ⇒		
		Unk/Not sure			ale with two-year		e with yearlings
			<u> </u>	group: Fen	ale with two-year	-olds Other	
<i>B</i> .	Identifying Me	arkers:	F m	2	(T		"
•					or of Tags	_ Radio Collar_	#
· <i>C</i> .	Check Below f	for Size and Colo	r of <i>EACH</i> B	ear Observed:			
	Predominant		10-50 pounds	51-100 pour	ds 101-200 pour	nds 201-400 pour	ids Over 400 pou
	1 - Blonde (Wi					······	
·	2 - Gray/Silver	r own (Cinnamon)					
	4 - Light Brow	· · · · · · · · · · · · · · · · · · ·					
	5 - Medium Br	The second se				· ·	
	6 - Dark Brow						
	7 - Black					-	
	8 - Other			· .			
л	Activities of R	ear(s): Preying C)n	. •	Scavengin	On MAR	r Carcass
2.	Walking	· · · ·	Grazing	Running	Fishing		Mating
	Other	. Digging	orani <u>e</u>	Runnig_	1*/sining		
E .	Distance Betw	een Observer and	d Bear(s)? 2	<u>e0yrds</u> ≓	How Long Did	You Observe the	Bear(s)? <u>357</u>
	bear(s) reaction	s) Notice You or	Other People		1 autore B	\Rightarrow u yes. v	what was the
	Dear(s) Teactio	III CAMALCA	un un	ra nam	away; Ca	mevan	then legs
		heck all that ann	v Give deser	intion on hack	of form if possib		. — .
	ident Type: <i>Ch</i>	иоск ан тан арр					ment Action:
Co	nfrontations:		Bea	r/Human Con			
Con Con	nfrontations: nfrontation/Cha	arge	Bea Hur	r/Human Con man Injury		Mgmt	Hazing
Con Con Bea	nfrontations: nfrontation/Cha ar in Developm	arge ent	Bea Hui Uni	r/Human Com man Injury natural foods	flicts:	Mgmt Area (Hazing Closure
Con Con Bea Bea	nfrontations: nfrontation/Cha ar in Developm ar Approached/	arge ent Followed	Bea Hun Uni Pro	r/Human Com man Injury natural foods perty Damage	flicts:	Mgmt Area (Trail/(Hazing Closure Camp Closure
Con Con Bea Bea Bea	nfrontations: nfrontation/Cha ar in Developm ar Approached/ ar in Occupied	arge ent Followed	Bea Hun Uni Pro	r/Human Com man Injury natural foods	flicts:	Mgmt Area (Trail/(Bear V	Hazing Closure Camp Closure Varnings
Con Con Bea Bea Bea	nfrontations: nfrontation/Cha ar in Developm ar Approached/	arge lent Followed BC Camp	Bea Hun Unn Pro Orc	r/Human Com man Injury natural foods perty Damage hards	flicts: - 	Mgmt Area (Trail/(Bear V Bear T	Hazing Closure Camp Closure Varnings Yapping
Con Con Bea Bea Bea End	nfrontations: nfrontation/Cha ar in Developm ar Approached/ ar in Occupied counter	arge ent /Followed BC Camp Dead/Injure	Bea Hun Unn Pro Orc ed Bear	r/Human Com man Injury natural foods_ perty Damage hards Bear Jan	flicts: - 	Mgmt Area (Trail/(Bear V Bear T (Detailed	Hazing Closure Camp Closure Varnings Yapping Descript of Trap Event
Con Con Bea Bea End 4) Rep Loo	nfrontations: nfrontation/Cha ar in Developm ar Approached/ ar in Occupied counter port Filled Out cation:	arge lent Followed BC Camp Dead/Injure t By:	Bear Hun Pro Orc ed Bear	r/Human Con man Injury natural foods_ perty Damage hards Bear Jan Pers	flicts: 	Mgmt Arca (Trail/(Bcar V Bear T (Detailed Hou Hou	Hazing Closure Camp Closure Varnings Yapping Descript of Trap Event urs at jam urs at jam
Con Con Bea Bea Bea End 4) Rep Loo Cas	nfrontations: nfrontation/Cha ar in Developm ar Approached/ ar in Occupied counter port Filled Out cation: se Incident #: _	arge lent Followed BC Camp Dead/Injure t By:	Bear Hun Pro Orc ed Bear	r/Human Com man Injury natural foods perty Damage hards Bear Jan Pers IF Pers BEAR Pers	flicts: 	Mgmt Arca (Trail/(Bcar V Bear T (Detailed Hou Hou	Hazing Closure Camp Closure Varnings Yapping Descript of Trap Event urs at jam urs at jam
Con Con Bea Bea Bea End 4) Rep Loo Cas	nfrontations: nfrontation/Cha ar in Developm ar Approached/ ar in Occupied counter port Filled Out cation: se Incident #: te to BMO:	arge lent Followed BC Camp Dead/Injure t By:	Bea Hun Unn Pro Orc ed Bear	r/Human Com man Injury natural foods perty Damage thards Bear Jan Pers IF Pers BEAR Pers JAM: Pers	flicts: 	Mgmt Area C Trail/C Bear V Bear T (Detailed Hot Hot Hot Hot Hot	Hazing Closure Camp Closure Varnings Tapping Descript of Trap Event urs at jam urs at jam urs at jam urs at jam
Con Con Bea Bea Bea End 4) Rep Loo Cas	nfrontations: nfrontation/Cha ar in Developm ar Approached/ ar in Occupied counter port Filled Out cation: se Incident #: te to BMO: Via:	arge Followed BC Camp Dead/Injure t By: Phone FAX	Bea Hun Unn Pro Orc ed Bear	r/Human Com man Injury natural foods perty Damage hards Bear Jan Pers IF Pers BEAR Pers	flicts: 	Mgmt Area C Trail/C Bear V Bear T (Detailed Hot Hot Hot Hot Hot	Hazing Closure Camp Closure Varnings Yrapping Descript of Trap Event urs at jam urs at jam urs at jam
Con Con Bea Bea End 4) Rep Loo Cas Dat	nfrontations: nfrontation/Cha ar in Developm ar Approached/ ar in Occupied counter port Filled Out cation: se Incident #: te to BMO: Via: Conflicts:	arge Followed BC Camp Dead/Injure t By: Phone FAX	Bear Hun Dro Orc ed Bear Mail	r/Human Com man Injury natural foods_ perty Damage hards Bear Jan Pers IF Pers BEAR Pers JAM: Pers Pers	flicts: 	Mgmt Area C Trail/C Bear V Bear T (Detailed Hot Hot Hot Hot Hot	Hazing Closure Camp Closure Varnings Tapping Descript of Trap Event urs at jam urs at jam urs at jam urs at jam
Con Con Bea Bea Bea End 4) Rep Loo Cas Dat	nfrontations: nfrontation/Cha ar in Developm ar Approached/ ar in Occupied counter port Filled Out cation: se Incident #: te to BMO: Via: Conflicts: Confrontati	arge Followed BC Camp Dead/Injure t By: Phone FAX	Bear Hun Unn Pro Orc ed Bear ed Bear Mail	r/Human Com man Injury natural foods_ perty Damage thards Bear Jan Pers IF Pers BEAR Pers JAM: Pers Pers	flicts: 	Mgmt Area C Trail/C Bear V Bear T (Detailed Hot Hot Hot Hot Hot	Hazing Closure Camp Closure Varnings Tapping Descript of Trap Event urs at jam urs at jam urs at jam urs at jam
Con Con Bea Bea End 4) Rep Loo Cas Dat	nfrontations: nfrontation/Cha ar in Developm ar Approached/ ar in Occupied counter port Filled Out cation: se Incident #: te to BMO: Via: Conflicts: Confrontati	arge lent Followed BC Camp Dead/Injure t By: Phone FAX ions: ons:	Bear Hun Unn Pro Orc ed Bear ed Bear Mail	r/Human Com man Injury natural foods_ perty Damage thards Bear Jan Pers IF Pers BEAR Pers JAM: Pers Pers	flicts: 	Mgmt Area C Trail/C Bear V Bear T (Detailed Hot Hot Hot Hot Hot	Hazing Closure Camp Closure Varnings Tapping Descript of Trap Event) urs at jam urs at jam urs at jam urs at jam

s - 25

YELL 711 Revised 8/05



• A line drawn from under the big toe and across the top of the pad runs through the top 1/2 of the little toe on black bear tracks and through or below the bottom 1/2 of the little toe on grizzly bear tracks.

Case Incident Number (For management activities or incidents):


Detailed description of incident, and area of incident:

`

To report bear incidents call (307) 344-2162 (phone) or (307) 344-2211 (FAX) seven days a week from 8:00 am to 4:30 pm. For emergency situations after hours, contact the Communications Center at (307) 344-2537.

. ·

						21
YELI Revis X REPOR	L711 ed 8/05 T SUBMETTED SEVERAL	DAYS AFTER BEAR SI	2 WALLACE M	VAS DESCOUER	Bear Mgt O Report #: LAJ Entered b	
	E OF REPO <u>RT = Sighting</u>				Other	
1)	Sighted By			Address	Ounci	
	Sighting Date Avg 22	· · · · · · · · · · · · · · · · · · ·		-	x. 500 pm	
	Location of Bear Harden Ve	alles alon	s Violet C	COPK	<u>~ 00 pr</u>	<u> </u>
-	Check Appropriate Locatio	n Type: 🤅 🤇		/		
:	Within Development Backco Associated with Road From		BC Trail he Wild	UTM		E NAD 27 N or NAD 83
	Description of Bear(s):					
	A. Species: Grizzly 🗸	Black	Unknown	ı⇒ 1	otal Number of I	Bears: 9
	Adult <u>6</u> Mating Pair		amily Female	with cubs-of-the-y	vear Female w	ith yearlings
1 bears	Subadult <u>3</u> Unk/Not sure	· _ g	roup: Female	with two-year-old	s Other	
1 bears spotted # 1	3. Identifying Markers:			•		
Adults	Unknown / No Markers	Ear Tag	s Color of	f Tags	Radio Collar	#
Haurs C	Check Below for Size and Col	or of EACH Bea	ar Observed:			
2	Predominant Coat Color	10-50 pounds	51-100 pounds	101-200 pounds	201-400 pounds	Over 400 pound
23456	1 - Blonde (White/Yellow) 2 - Gray/Silver			· · · · · · · · · · · · · · · · · · ·		
5	3 - Reddish Brown (Cinnamon)	-	· · · ·			·····
6.	4 - Light Brown			9	5	
Subadults	5 - Medium Brown			7,8	1.2.34	
	6 - Dark Brown (Chocolate) 7 - Black				- 6	
	8 - Other					
	Activities of Bear(s): Preying ()n		0	·	1
· · · · · · · · · · · · · · · · · · ·			Dermeine	Scavenging O	n unidentific	
,	Walking Digging Digging			Fishing	Bedded N	fating
· · · 2					·	
E .	Distance Between Observer and	1 Bear(s)? <u>1()()</u>	$M \leftarrow \underline{h_{V}}$	w Long Did You	Observe the Bea	
	Did the Bear(s) Notice You or hear(s) reaction?	Other People?	Yes	va 1	\Rightarrow If yes, what	was the
	bear(s) reaction?					
3) In	cident Type: Check all that appl	y. Give descript	ion on back of fe	orm if possible:		· · ·
	nfrontations:		Iuman Conflicts	7 :	Managemen	
	nfrontation/Charge $$ ar in Development		n Injury		Mgmt Haz	
	ar Approached/Followed		ural foods ty Damage		Area Closu	
	ar in Occupied BC Camp		rds	•	Trail/Camp Bear Warn	Closure
	counter		· · · ·		Bear Trapp	ing
	Dead/Injure	d Bear	Bear Jam	(See below)		ipt of Trap Event)
4) Rei	oort Filled Out By:		Personnel		Hours a	t jam
LO	ation:		IF Personnel		Hours a	t jam
Dat	e Incident #: e to BMO:	B,	EAR Personnel AM: Personnel		Hours a	t jam
	Via: Phone FAX		Personnel		Hours at	t jam t jam
						.]апт
Official	Confrontations:		<u> </u>		<u>_</u>	Sub-District:
Use	MEMICACIOID.					LAISTERCE.
Only	Area Mgmt:	Git	Bear Jam Road C	Code #)		· ·
	Dead/Injured Bear:	· · · · · · · · · · · · · · · · · · ·				
				•		



• A line drawn from under the big toe and across the top of the pad runs through the top 1/2 of the little toe on black bear tracks and through or below the bottom 1/2 of the little toe on grizzly bear tracks.

Case Incident Number (For management activities or incidents):

Detailed description of incident, and area of incident:

Was Liking Mary Mountain trail on I'm unsure Aug. 27 by Myself. of Lihile_on got to Violet Creek trail. DASSed creek best avels my (an Creek Creek Was NEW WARM te Sediment water turned and composition CRE Kewarm 11054 NUNIAN believe roek Green Sm tollowed alon reek - ; { 105-< Dotted descendia 0 orizzi \mathbf{o} appin minie rellina could # x See je arizzlies Dawing ŋ hears VC.CC Someth Dulled Somethin ·#| Were UBPAC O_{11} they α ecatio tried evero PXCP deveral. nheit verabhy ഹറി Walking mir egan. αM tanaco Me DOMN hank GN α sitting SAN Me Kerne #1 accompanied one of her re LIAS Cit сŭ Chreass m surprised ance and lioz tabi mvse \$9) gpproaching Subadult (bPacs#5 adult and carcass in the my new hill SGW an I also took a photo of these behind the good teeding by the creek. pours distance To report bear incidents call (307) 344-2162 (phone) or (307) 344-2211 (FAX) seven days a week from 8:00 am to 4:30 pm. For emergency situations after hours, contact the Communications Center at (307) 344-2537.

Continued tran Dear = "" " " These bears were much lighter in color than the other six already at the creek, who were a medium brown. The carcass was starting to attract a caravan of bears, as evidenced by the arrival of bear #6, who was descending the hill next to me, some 40 yards away. We noticed each other simultaneously, both jumping back in surprise. This bear was slightly larger than the others and much darker. He coared and charged me. I had a hatchet in my right hand (I know - big deal) but remained motionless while he charged. He stopped between 15 and 20 yards away, turned tail, and retreated back over the hill. I backed away with extreme clumsiness, tripping over sage brush, down the hill and into the creek. I walked backmards down the creek to where it intersected with Alum, got out, and walked back to the trailhead by the Velloustere River without further incident.

There were a handful of lone bison along the trail, and one gracing nearby the feeding grizzlies. As far as physical traits, bear #1, who appeared to be mother to bears #7 and 8, had a long profile, with her brow gradually sloping down to her snout almost like a black bear. The bear that bluff charged me (#6) was very dark brown and large, but other than that I was too busy imagining myself as cub God to notice any unique identifiers. Bear #4 never participated in feeding as far as I saw. Bear #1 never ran at or charged me; she walked over to where I had been standing and then back to the carcass. Any other details have been lost due to trauma and an effort to not piss my pants. I've submitted photographs (elevant to the incident to park services. Sorry for not reporting the incident earlier; I assumed it was unimportant and trivial.

(: ; [;] ; ;

꽃 (종)

SUPPLEMENTAR	Y CASE/INCIDENT RECORD	
ORGANIZATION (PARK) NAME	T SAGEMOBERT RECORD	CASE/INCIDENT NUMBER
Yellowstone National Park		11-4555
LOCATION OF INCIDENT		DATE OF INCIDENT
Mary Mountain Trail		8/26/2011
NATURE OF INCIDENT		
Unattended Death COMPLAINANTS NAME	COMPLAINANTS ADDRESS	
	COMPENIARITS ADDRESS	
RESULTS OF INVESTIGATION		
Vehicle Inventory of Wallace's Jeep (MI		
The inventory of the vehicle took place at the Canyon ambulance	e bay. Pictures of the vehicle's con	ndition and contents attached to report.
Glove Box:		
1) Brown leather wallet containing items 2-8 CDB 2/26 -	8/31/4	
2) Wallace's Michigan DL Chip \$126		
3) Emergency contact numbers COB \$/26	1-7 -9	in many and an an
4) Chase Visa, Shopko Card, Amazon Visa COB/ 8/26	Fed-	Ex on 8/31/11 by cle
5) VFW card - COB		14
6) Aetna card $-CAB$ 7) \$13.00 cash $-CAB$	* Also inc	uded wedding Rine
 8) Yellowstone entrance ticket (collected as evidence) 	in Broz	haded wedding Ring. on Leather case
a a 1 a a a a a a a a a a a b	VE N	
9) Brown leather Case containing items 10-17 CPB \$/26	* \ 0.17	
10) Gas receipts (collected as evidence) CDB Sr/26 11) \$212.00 cash (52 in \$1, 40 in \$5, 80 in \$10, and 40 in \$20)	9-17	->
12) Note pad with gas mileage records $\frac{8}{26}$ CPB	CDD 8126	Fed-Ex on 8/31/4
13) Small memo pad CDB $S/26$	/	COB
14) Vehicle registration and insurance in vehicle		(DD
15) Tobacco pipe		
16) Small black pocket knife		
17) Other Misc items		
Items 1-7, 9, and 11 were turned over to the coroner, Colette	Daigle Berg	
Front Passenger Side Floorboard		
18) 2011 Yellowstone newspaper (collected as evidence)	0	71 75 71 77
19) Reading glasses and case	17,	24,25,26,27
20) 2 bottles of sunscreen		> Fed Ex on 8/31/11 by CPB
21) Small bottle of germex		
22) Mini tripod 23) National Park Guide Book)	Fed Ex on 8/21/1
24) White Pill box with unknown pills and capsules $CDB = 3$	126-	by CDB
25) Note pad with a hiking checklist $CDB = 8/2.6$	120	0 -12
26) Red Swiss Army knife		
27) Small pocket book – Krishnamurti		
28) Custer State Park guide		
29) Cell Phone manual		
Items 24 and 25 turned over to the Coroner, Colette Daigle-I	serg)	
Center Console:		
30) Cell Phone and black case turned over to Coroner CD a	\$ \$126 > 30 ->	
31) 3 film canisters; one with pennies, one with nickels, and one	with dimes T-e	dEx on 8/31/11 by CPA
32) 7 CD's – classical music		0
33) Silver metal thermos		
34) Red Bandana		
35) Chapstick		
SUBMITTED BY (SIGNATURE AND DATE)	APPROVED BY (SIGNATURE A	ND DATE
Thomas J. Mazzarisi 8/27/2011		
1101103 0. 100220131 0/2/12011		

U.S. DEPARTMENT OF THE INTERIOR NATIONAL PARK SERVICE

SUPPLEMENTARY CASE/INCIDENT RECORD

ORGANIZATION (PARK) NAME	CASE/INCIDENT NUMBER
Yellowstone National Park	11-4555
LOCATION OF INCIDENT	DATE OF INCIDENT
Mary Mountain Trail	8/26/2011
NATURE OF INCIDENT	

Unattended Death COMPLAINANTS NAME

COMPLAINANTS ADDRESS

RESULTS OF INVESTIGATION

Rear Passenger Compartment:

36) Hiking Guide to Yellowstone (collected as evidence)

- 37) Book "Man Swarm"
- 38) 9.5 Patagonia trail shoe
- 39) 9.5 Patagonia slip on shoes
- 40) Large mag-lite flashlight
- 41) 3 tarps (2 orange and 1 brown)
- 42) Mexican style blanket
- 43) Road atlas
- 44) Canyon Village Campground Map (collected as evidence)
- 45) Campground reservation itinerary (collected as evidence)
- 46) 1 large green backpack
- 47) 9.5 camo slip on boots
- /48) Bushnell binoculars and case
- 49) Orange sleeping pad in green stuff sac
- 50) 2 brown hiking style hats
- 51) Light black sleeping bag and stuff sac
- 52) Green Cabelas bivy sac
- 53) Natural air purifier
- 54) Canvas Bag "Yellowstone 2007" containing a bag of quarters, camo flip flops, misc shower items
- 55) Canvas sack with clothes (laundry bag?)
- 56) Peanut Butter jar 1/2 filled with quarters
- 57) Canvas sack containing jumper cables
- 58) Canvas sack containing flat tire tools
- 59) Canvas sack with cleaning supplies
- 60) Green "wilderness" pack with ropes and tent stakes

Rear Compartment:

- 61) Blue 5 gallon water jug
- 62) Plastic garbage bag
- 63) Empty electrolyte drink container
- 64) Cooler containing bananas, bread, cheese, sausage, peanut butter, and a cup
- 65) Green sleeping bag in red stuff sack
- 66) Blue "Outdoor" bag with clothing
- 67) Green Rubbermaid containing the following: Items 68-91
- (68) Phone charger
- 69) Manila envelope containing various Yellowstone literature including: items 70-74 collected as evidence
- 70) Yellowstone park map with 2009 Yellowstone entry pass
- 71) Yellowstone Backcountry Planner newspaper
- 72) 2008 Yellowstone Day Trip Planner
- 73) 2009 Yellowstone backcountry reservation confirmation later
- 74) 2009 Yellowstone newspaper
- 75) Empty black notebook
- 76) Mosquito Netting
- 77) Spare batteries

SUBMITTED BY (SIGNATURE AND DATE)

Thomas J. Mazzarisi 8/27/2011

48 i 68 -> 00 8/31/11 CDB

APPROVED BY (SIGNATURE AND DATE

Thomas J. Mazzarisi 8/27/2011

U.S. DEPARTMENT OF THE INTERIOR NATIONAL PARK SERVICE

SUPPLEMENTARY CASE/INCIDENT RECORD

ORGANIZATION (PARK) NAME	SUPPLEMENTARY CA	SE/INCIDENT H	ECORD	CASE/INCIDENT NUMBER
Yellowstone National Park				11-4555
LOCATION OF INCIDENT				DATE OF INCIDENT
Mary Mountain Trail				8/26/2011
NATURE OF INCIDENT				0/20/2011
Unattended Death				
COMPLAINANTS NAME		COMPLAINAN	NTS ADDRESS	
		1000		
ESULTS OF INVESTIGATION			-	
 8) Petzel headlamp 				
9) Books,				
0) Fire starter kit				
1) Sun glasses			Fed-E	
 Knife sharpener 2 way handheld radio 	# 83,8	7.105	3	on 8/31/4
4) Radio),,,,,,,,,,,,,,,,,,,,,,,,,,,,,,,,,,,,,,	1	
5) Head phones			by COB	
6) Toiletries and first aid kit				
7) Garmin GPS and GPS instruction ma	anual			
8) Blue mesh bag				
9) Whisperlite stove instruction manual	1			
0) Water purification tablets				
 Other misc camping gear 				
	02.102			
 Blue Rubbermaid containing; Items 9 5" fold up knife 	93-102			
4) Cooking utensils				
5) Cutting board				
6) Toilet paper				
7) Waterproof matches				
8) Signal mirror				
9) Coffee mug-silver				
00) Canteen				
01) Towels				
02) Tupperware				
03) Yellow crate containing; items 1	104-111			
04) Green stuff sac	04-111			
05) Ball cap				
06) Rain gear in red stuff sack				
07) MSR water filter bag				
08) Insect repellent				
09) 2.5 gallon gas jug – empty				
10) 3 red camp fuel bottles				
11) Green rope				
12) Second green Rubbermaid conta	nining items 113-120			
13) 2 boxes of cliff bars				
14) 3 boxes of Zone bars				
15) 1 bag trail mix				
16) 1 bag mints				
17) Camping cookware				
18) Various dehydrated backpacker	meals			
Camp stove – whisperlite				
20) Second blue Rubbermaid contain	ning various dried food item	5		
SUBMITTED BY (SIGNATURE AND DATE)		APPROVED B	Y (SIGNATURE AND DA	(E

Log Of Items Removed from campsite D82 and placed into victims vehicle at Canyon Maintenance.

Items collected 08/27/2011 between 1130-1215 by Mark Piona.

01 – orange seat cushion

02 – white, striped chair

03 – five clothes pins

04 – 45' clothes line

06 – white rope hammock

07 – pillow/flowered pillow case

08 - eddie bauer sleeping bag

09 – checkered ground bag

10 - black coleman flashlight

11 – canvas ground pad

12 – plastic ground cover

SUBJECTS NAME: John Wallace	Unattended Death	CASE NUMBER:	11-4555
PHOTOS TAKEN BY:	Mary Mountain Trail	DATE OF PHOTO:	8/26/2011

· · · · ·



SUBJECTS NAME: John Wallace	Unattended Death	CASE NUMBER:	11-4555
PHOTOS TAKEN BY:	Mary Mountain Trail	DATE OF PHOTO:	8/26/2011

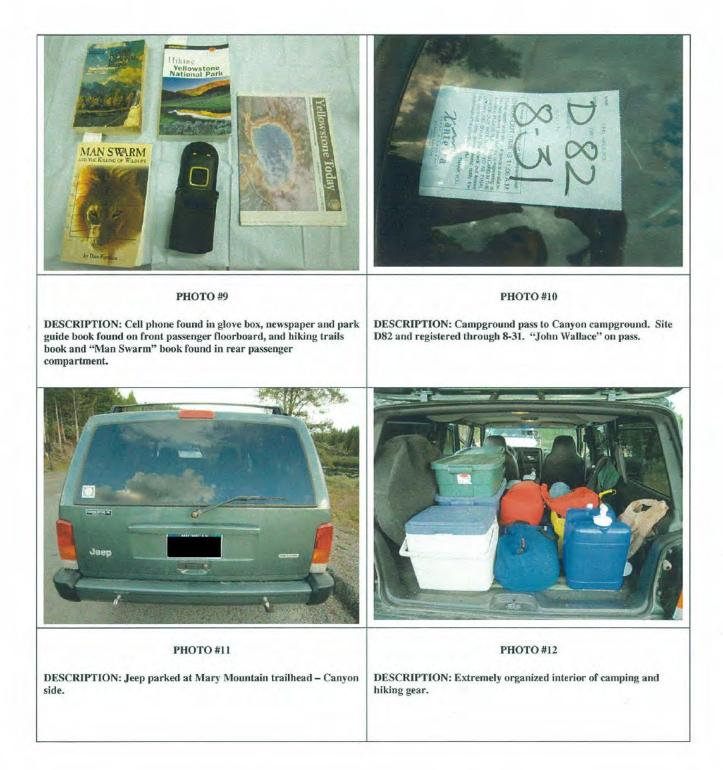
·



SUBMITTED BY (SIGNATURE AND DATE) Tom Mazzarisi #771 8/27/2011	APPROVED BY (SIGNATURE AND DATE)	

SUBJECTS NAME: John Wallace	Unattended Death	CASE NUMBER:	11-4555
PHOTOS TAKEN BY:	Mary Mountain Trail	DATE OF PHOTO:	8/26/2011

"P. . . . e',





United States Department of the Interior

NATIONAL PARK SERVICE P.O. Box 168 Yellowstone National Park Wyoming 82190

August 30, 2011

Dear

Enclosed in this box are some of John's personal items gathered from his vehicle and pack. Also included is his wedding ring. We wanted to return these to you as soon as possible. Our investigators still have his camera and are attempting to get a time stamp for the photos he took. There apparently are a few photos taken from along the trail on his hike in, but no photos from the spot where he died. The investigators are also holding on to his kerchief, his blue hat and his whistle that were found at the scene. I will return the camera as soon as the investigators are done with it. His orange day pack and a few of the items in it were disposed of after the autopsy since they were blood-stained. The rest of his gear is stored in his jeep and we'll return it when the taken for the vehicle.

Here is a list of the items I'm returning now:

- 1. Wallet containing:
 - Michigan driver's license
 - Emergency contact numbers
 - Chase Visa, Amazon Visa, Mich Tech. Federal Credit Union Visa
 - Shopko phone card
 - VFW card
 - Aetna card
 - \$13.00 cash
- 2. Brown leather case containing:
 - Wedding Ring
 - \$212.00 cash
 - Gas receipts, rec. receipt
 - Mich. Tech Fed. Credit Union envelope (empty)
 - Misc. phone numbers
- 3. Tobacco pipe
- 4. Black pocket knife
- 5. Reading glasses and case
- 6. Red Swiss army knife
- 7. Book "The Pocket Krishnamurti"
- 8. Bushnell binoculars and case
- 9. Pantech ATT cell phone and case
- 10. Cell phone charger and case
- 11. Eton handheld radio and case
- 12. Garmin GPS 12 and case
- 13. Ball Cap w/ "Kuai Coffee" logo
- 14. Two small memo books
- 15. Vitamin container w/vitamins

We left his vehicle registration and insurance in his Jeep for the return trip home. Please let me know if there are any other personal items that you may want returned before gets his vehicle back to you.

Sincerely,

Colette Daigle-Berg Tower Ranger Station 307-344-2817 DI-105 (Revised 5/88)

UNITED STATES DEPARTMENT OF THE INTERIOR

0

ORIGINAL - RETAIN BY ISSUING OFFICE

.

BUREAU OR OFFICE

RECEIPT FOR PROPERTY

TEM	PROPERTY	DESCRIPTION (INCLUDE SERIAL NUMBERS, MODEL, ETC.)	QUANTITY	UNIT OF ISSUE	COST
1	D	Green Barly Bac			
2	0	White Male 8			
3					
4		Suspected to be:			
5		Suspected to be: John L. Wallace			
6			5		
7		1/4//orostone NP			
8		CT # 11-4555			
9					
10		8/26/11			
11					
12		Denity anon	-		
13		opg.			
14		Colette Davde Beie			
15		-			
16		Gul	Dispa	tea	
17		0			2
18		*			
19					
20		Daniel Havidon #H1687			
Ci	By: (Name and Different understood that I	Title) Date Issued: B/27/11 am personally responsible for the property listed hereon and that if any of t		ost, stolen. d	lamaged or
destr	oyed through my d of Survey.	simple or ordinary neglect or negligence or gross negligence I can be held	financially diable	as determi	ined by a
	ed Bv: (Name an	Deputy Sherif			~/

DI-105 (Revised 5/88) -

UNITED STATES DEPARTMENT OF THE INTERIOR

ORIGINAL-RETAIN BY ISSUING OFFICE

BUREAU OR OFFICE

RECEIPT FOR PROPERTY

ITEM	IUMBER	DESCRIPTION (INCLUDE SERIAL NUMBERS, MODEL, ETC.)	QUANTITY	UNIT OF ISSUE	COST
1	100	Vasque Hikins Boots -s	ize la		
2	1	Vasque Hiking Boots -s Timex Watch - Analog	D.		
3		Suunto Ctimpass W/ case Ray Ban Sunglasses w/ case Match case W/ matches	Q		
4		Ray Ban Sunclasses 2/ case	\bigcirc		
5		Match case D/ matches	D.		
6		glasses case (Flexon) empty Teep key	O,		
7		Feed Key	\bigcirc		
8		/ 0			
9					
10					
11					
12					
13					
14					
15					
16					
17					
18					
19					
20					
Issued	By: (Name and	Title) Date Issued: Daude Ber 2/28/11		l	
destr	understood that I oyed through my d of Survey.	am personally responsible for the property listed hereon and that if any of the simple or ordinary neglect or negligence or gross negligence I can be held f	e property is lo inancially liable	ost, stolen, e as detern	damaged or nined by a
Receive	ed By: (Name ar	nd Title)		8/2	28/11

RETURN ORIGINAL TO EMPLOYEE UPON TURN-IN OF PROPERTY

DI-105 (Revised 5/88)

UNITED STATES DEPARTMENT OF THE INTERIOR

ORIGINAL - RETAIN BY ISSUING OFFICE

BUREAU OR OFFICE

RECEIPT FOR PROPERTY

N ITEM	PROPERTY	DESCRIPTION (INCLUDE SERIAL NUMBERS, MODEL, ETC.)	QUANTITY	UNIT OF ISSUE	COST
1		Tobacco Pipes			
2		Small black packet knife			
3					
4		reading desses i rase	-		
5		V Swiss Army Knife V Reading glasses z case V Book The Pocket Krishnamurti			
6		~ Ball Cap "Kuai Coffee" logo			
7		Binoculars Bushell Citation + Ca	æ		
8		Phone charger + Case			
9	- 1	Handheid Radio "Eton" + case			
10		GRS Garnin GPS 12 + Case			
11	-				
12					
13					
14					i.
15					
16					
17					
18			-		
19					
20					
T		OTKO - UIS. PATK RANGER ANGUST	- 30, 2		
destro		am personally responsible for the property listed hereon and that if any of the simple or ordinary neglect or negligence or gross negligence I can be held the simple or ordinary neglect or negligence or gross negligence I can be held the simple or ordinary neglect or negligence or gross negligence I can be held the simple or ordinary neglect or negligence or gross negligence I can be held the simple or ordinary neglect or negligence or gross negligence I can be held the simple or ordinary neglect or negligence or gross negligence I can be held the simple or ordinary neglect or negligence or gross negligence I can be held the simple or ordinary neglect or negligence or gross negligence I can be held the simple or ordinary neglect or negligence or gross negligence I can be held the simple or ordinary neglect or negligence or gross negligence I can be held the simple or ordinary neglect or negligence or gross negligence I can be held the simple ordinary neglect or negligence or gross negligence I can be held the simple ordinary neglect or negligence or gross negligence I can be held the simple ordinary neglect or negligence I can be held the simple ordinary neglect or negligence I can be held the simple ordinary neglect or negligence I can be held the simple ordinary neglect ordinary neglect or negligence I can be held the simple ordinary neglect ordinary neglect or negligence I can be held the simple ordinary neglect ordinary neglect or negligence I can be held the simple ordinary neglect ordina			
~	d By: (Name an	Ind Title) Signature and Date:	8130	llig	AS

RETURN ORIGINAL TO EMPLOYEE UPON TURN-IN OF PROPERTY

	EVIDENCE EPORT Page of of of	
Case No. 11-455		
Citation No	Reporting Officer 3A J. 10AMY Supervise	or reviewing
Subject Name	Incident MANY MT. FATALIT	
Item No. Quantity		Serial #ILEO anton
р 		
 /egal Owner Recovered Property fame .ddress	8/26/11 20:10 # Colette Dai	SIEWIK
-		
(drugs, biologicals the foregoing certi	he destruction of the (controlled substances) s, and reagents other than controlled substanc ification in the manner and on the date stated	ces) described in 1 herein;
rugs Destroyed (ite	em #'s)Method	
estroyed by		Date
itness		Date
itness		Date

pove as required by 41 CFR 101-45.505



National Park Service U.S. Department of the Interior Yellowstone National Park PO Box 168 Yellowstone National Park, WY 82190

Evidence Report:

SUBJECT NAME: JOHN WALLACE	INCIDENT: FATALITY	
Case #: 11-4555	Location: Mary Mountain Trail	
Citation #(s):		
Offense Date:	Offense Time:	
Reporting Officer: D. Page	Supervisor Reviewing:	

ITEM #	QUANTITY	DETAILED DESTRIPTION (ITEM, MAKE, MODEL, COLOR, SIZE, CONDITION, WEIGHT, ETC)	STORAGE BIN
11	1	Soil Sample from under body, 08/26/2011, 1920 hrs	

Legal Owner

Name:	Phone #	
Address:		

Chain of Custody

	•			
DATE	TIME	ITEM #	CUSTODY ASSUMED BY	REASON
8/24/201	1926	ALL	Ranger Name/Sig. David Page L.P.	Seizure
Sh6/rai	2230	n	Colette Daugle-Berg Cattle Da al	* Transfer
9/2/2011	1830	11	Kerny Gunther Bear Ment Spece	list Poss-DNA Analyois
	•		0 31	0
			· · · · · · · · · · · · · · · · · · ·	
			· · · · · ·	


I have witnessed the destruction of the (controlled substance), (drugs, biologicals, and reagents other than controlled substances) described in the forgoing certification in the manner and on the date state herein:

Drugs destroyed (item #'s)	Method:				
Destroyed by:	· · · · ·	Date:	/	/	
Witnessed by:		Date:	/	/	
Witnessed by:		Date:	/	/	· · ·

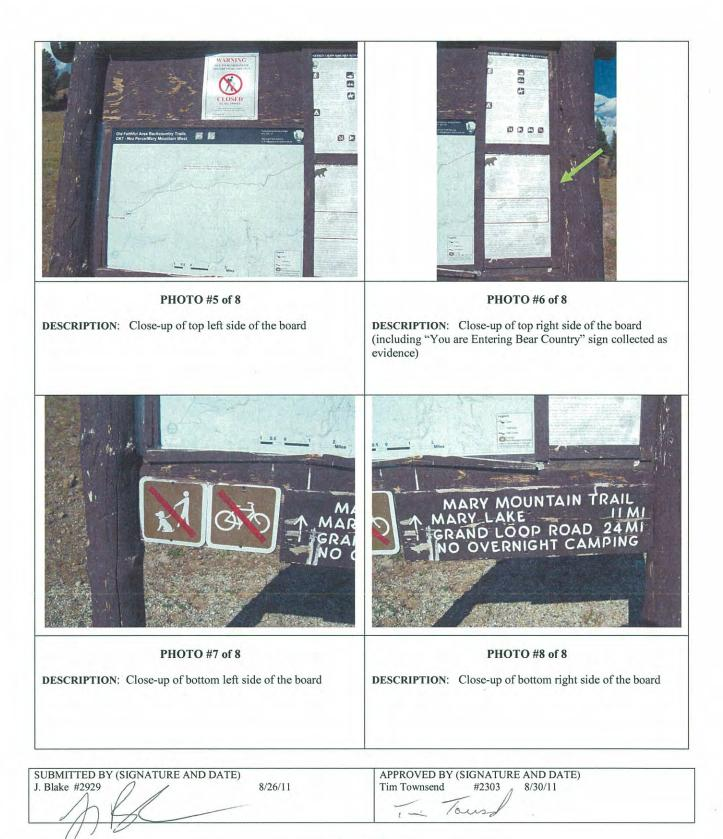
-604 -2010	PU Box 11	9030 After Hay	0170
	Q diner, MT 5 400-848-7333		
	www.ypss.com	, -	tomotive Service Facilities vstone National Park
ase Print			STATION 1
ME	CHSE #	7555	NUMBER 3
RESS	1	PHONE #	
Ý	STATE	ZIP CODE	BY
TEAR MAKE (PMODEL .)	COLOR LICE	NSE NUMBER/STATE MILE	AGE AGE
29 Deep Charlie	e Gan Mi	-/	AGE DATE CS R.C. 11
ERMS AND CONDITIONS: I hereby authorize the be pection, or delivery at my risk. An express mechanics lien is a	knowledged on the above vehicle to se	ecure the amount due for repairs or services ther	y operate the described vehicle for purposes of testing, eto. It is also agreed and understood that you will not be
d responsible for foss or damage to vehicles or articles teft in JTHORIZED BY:	ehicles in case of fire, thaft or any cau	ise beyond your control.	
DWING - RECOVERY - EMERGENCY ROAD	SERVICE	LABOR	
perator	INITIAL	DESCRIPTION	AMOUNT
nit #		alt Cererian	a 19:30
	a 2	plus en se	ene 014 41
spatch #		expired Ul pare	Le / Dolles
me Out	am/pm	ar - real we	NO OGANINE
me In	ām / pm	V (1 b) (man p) (1)	eyen menugase (c. c.
vention of Service Many MT/	Trail (- Conyon	Loth Sign	$(\Box \partial O 3 0 $
	ntan/o	HADERO Back	72 20 45
	MOUNT		
wing Hours			
ate	35		
Subtotal Towing	X:3./2		
ate	—/		TOTAL LABOR
· · · · · · · · · · · · · · · ·	_f	PARTS	
Subtotal Support	PART #	QTY DESCRIPTION	AMOUNT
Stal of Towing& Support	73 2		
% Dispatch Fee (24/7)	=~ 94		
	50.97		· · · · · · · · · · · · · · · · · · ·
RS/Recovery Hours			
ate		nyon FASI	760
Subtotal ERS/Recovery		11100	
ecovery Equipment Charge	/ A<	TH TO	\sim
% dispatch Fee (24/7)		2-11	
RS/Recovery Total		·	
	ed to Specs		TOTAL PARTS
		PAYMENT BY 🗸	ERS/RECOVERY
R removed RR Description:	·	CASH CREDIT CHARGE	LABOR
QTY./ ALLONS NON-TAXABLE ITEMS	AMOUNT	X Q	
STORAGE/MISC.		CREDIT CARD AUTHORIZATION #	SUBTOTAL
USED TIRES (SOLD AS IS!)	······	NHS.	
FUEL: TYPE		CHARGE ACCOUNT SIGNATURE	TOWING/SUPPORT
SUBLET CHARGES W.O. #		CHABGE ACCOUNT PRINT NAME	NON-TAXABLE ITEMS
FREIGHT/TELEPHONE CHARGES		TOWN TRACTIST	TOFAL
TOTAL NON-TAXABLE		PAYMENT COLLECTED BY	1/ 1995 Juli
······································			
	الالاليبة		

PHOTO LOGS

	. (
SUBJECTS NAME:	Mary Mountain Trail Fatality	CASE NUMBER: 11-4555
PHOTOS TAKEN BY: J. Blake	Old Faithful Trailhead	DATE OF PHOTO: 8/26/11



SUBJECTS NAME:	Mary Mountain Trail Fatality	CASE NUMBER: 11-4555
PHOTOS TAKEN BY: J. Blake	Old Faithful Trailhead	DATE OF PHOTO: 8/26/11



SUBJECTS NAME:		Mary Mountain Fatality	CASE NUMBER:	11-4555
PHOTOS TAKEN BY:	Matthew Chuvarsky	Canyon Trailhead	DATE OF PHOTO:	08/26/2011



 SUBMITTED BY (SIGNATURE AND DATE)
 APPROVED BY (SIGNATURE AND DATE)

 Matthew Chuvarsky
 C8817
 09/01/2011

SUBJECTS NAME:	John Wallace	Unattended Death	CASE NUMBER:	11-4555
PHOTOS TAKEN BY:	Ranger K. Trewick	Mary Mountain Trail	DATE OF PHOTO:	8/26/2011



SUBMITTED BY (SIGNATURE AND DATE) Tom Mazzarisi #771 8/27/2011 APPROVED BY (SIGNATURE AND DATE)

- 9/72/11

SUBJECTS NAME:	John Wallace	Unattended Death	CASE NUMBER:	11-4555
PHOTOS TAKEN BY:	Ranger K. Trewick	Mary Mountain Trail	DATE OF PHOTO:	8/26/2011



SUBMITTED BY (SIGNATURE AND DATE) Tom Mazzarisi #771 8/27/2011

APPROVED BY (SIGNATURE AND DATE) phellow 9/22/11

SUBJECTS NAME:	John Wallace	Unattended Death	CASE NUMBER:	11-4555
PHOTOS TAKEN BY:	Ranger K. Trewick	Mary Mountain Trail	DATE OF PHOTO:	8/26/2011



РНОТО #9

DESCRIPTION: Cell phone found in glove box, newspaper and park guide book found on front passenger floorboard, and hiking trails book and "Man Swarm" book found in rear passenger compartment.

РНОТО #10

DESCRIPTION: Campground pass to Canyon campground. Site D82 and registered through 8-31. "John Wallace" on pass.



PHOTO #11

PHOTO #12

DESCRIPTION: Jeep parked at Mary Mountain trailhead - Canyon side.

DESCRIPTION: Extremely organized interior of camping and hiking gear.

SUBMITTED BY (SIGNATURE AND DATE) Tom Mazzarisi #771 8/27/2011

APPROVED BY (SIGNATURE AND DATE)

phallor 9/22/11

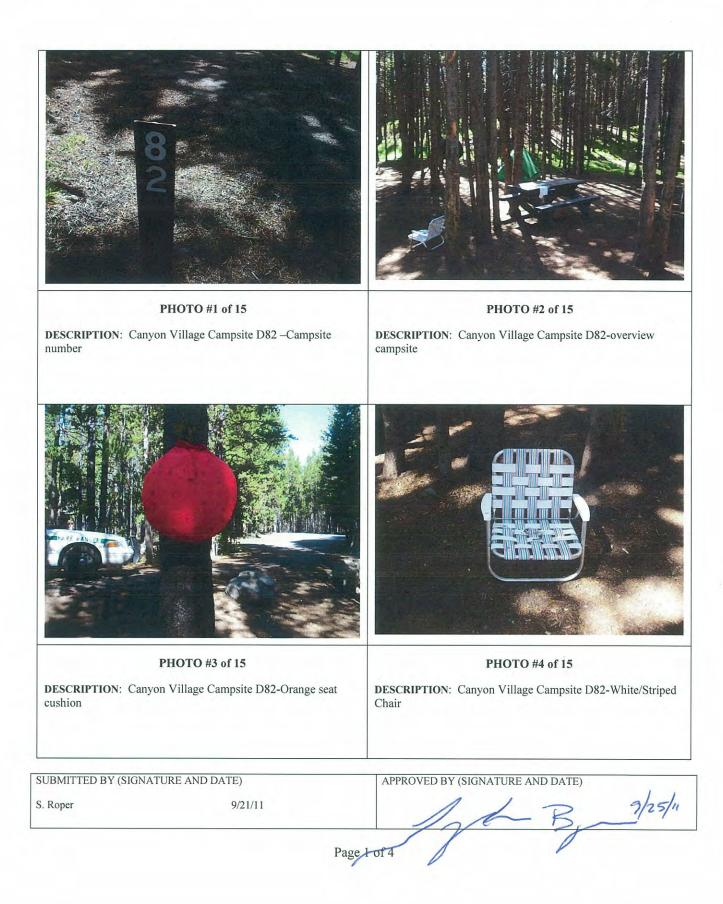


YNP, Canyon Village Campground Site D82 (taken at time of inventory)

CASE NUMBER: 11-4555

PHOTOS TAKEN BY: Ranger M. Plona

DATE OF PHOTO: 8/27/11



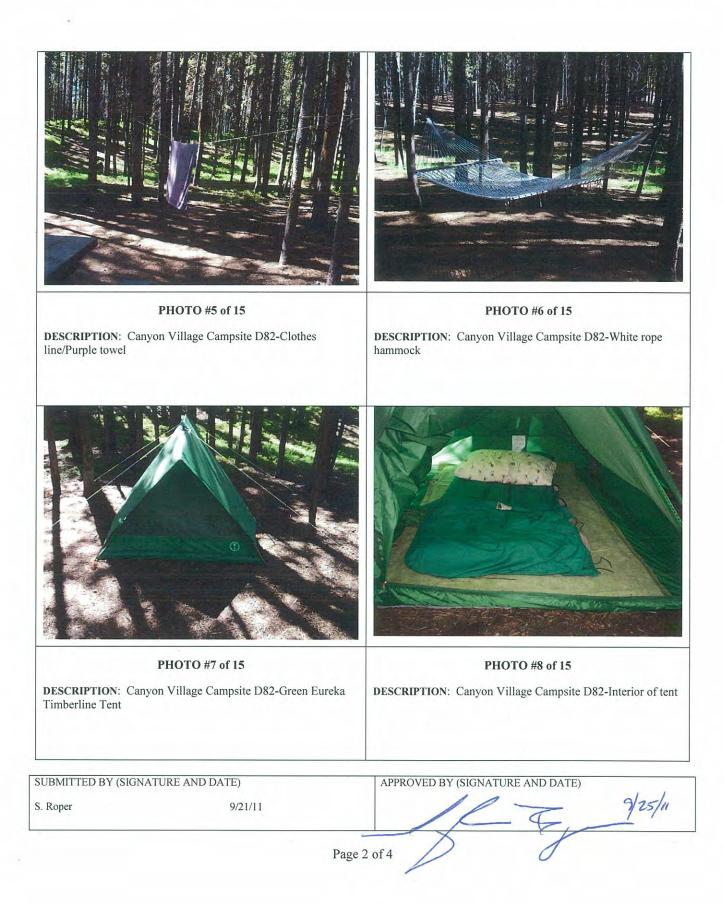
SUBJECTS NAME: Wallace

YNP, Canyon Village Campground Site D82 (taken at time of inventory)

CASE NUMBER: 11-4555

PHOTOS TAKEN BY: Ranger M. Plona

DATE OF PHOTO: 8/27/11



SUBJECTS NAME: Wallace

YNP, Canyon Village Campground Site D82 (taken at time of inventory)

CASE NUMBER: 11-4555

PHOTOS TAKEN BY: Ranger M. Plona

DATE OF PHOTO: 8/27/11






PHOTO #13 of 15	PHOTO #14 of 15
DESCRIPTION: Canyon Village Campsite D82-Canvas Ground Pad	DESCRIPTION: Canyon Village Campsite D82-Interior of tent with all items removed
PHOTO #15 of 15	
DESCRIPTION : Canyon Village Campsite D82-Plastic Ground cover	

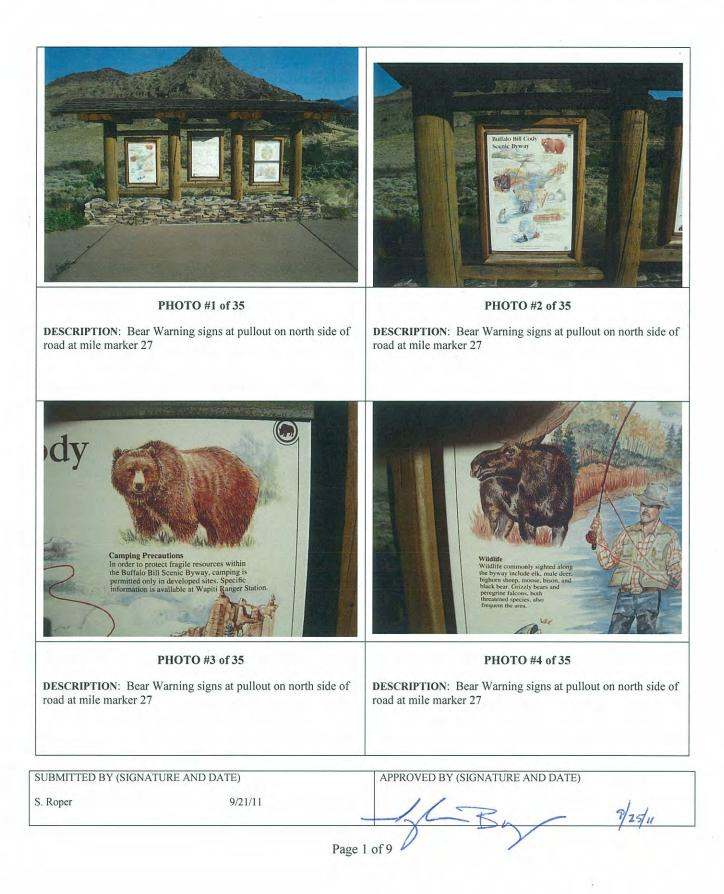
SUBMITTED BY (SIGNA	ATURE AND DATE)	APPROVED BY (SIGNATURE AND DATE)
S. Roper	9/21/11	663 - 9h5/1
		Page 4 of 4



PHOTOS TAKEN BY: Eric Kelsey

Forest Service Signage from road (Rt 20/16/14/North Fork Hwy) leading into Yellowstone National Park from Cody,

CASE NUMBER: 11-4555



PHOTOS TAKEN BY: Eric Kelsey

Forest Service Signage from road (Rt 20/16/14/North Fork Hwy) leading into Yellowstone National Park from Cody,

CASE NUMBER: 11-4555



PHOTOS TAKEN BY: Eric Kelsey

Forest Service Signage from road (Rt 20/16/14/North Fork Hwy) leading into Yellowstone National Park from Cody,

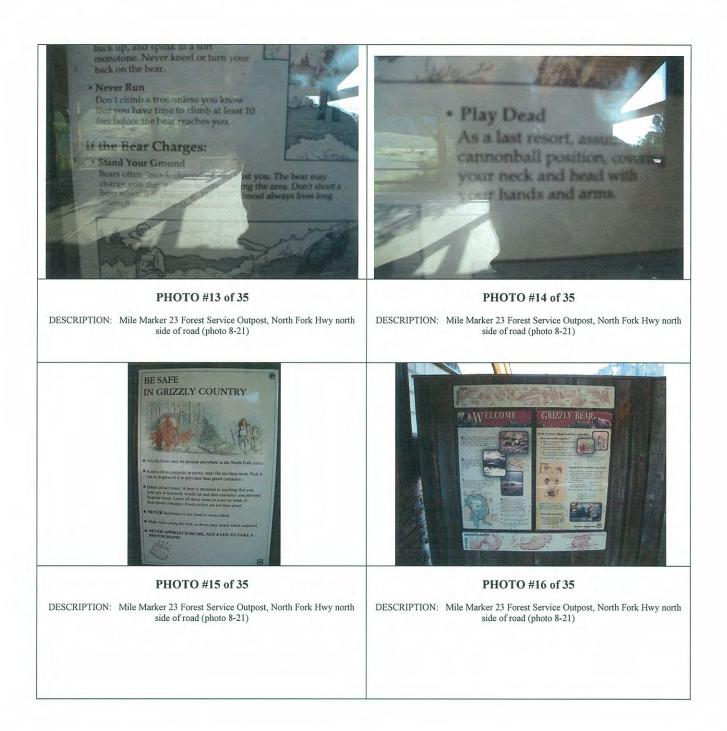
CASE NUMBER: 11-4555



PHOTOS TAKEN BY: Eric Kelsey

Forest Service Signage from road (Rt 20/16/14/North Fork Hwy) leading into Yellowstone National Park from Cody,

CASE NUMBER: 11-4555



SUBMITTED BY (SIGNA	ATURE AND DATE)	APPROVED BY (SIGNATURE AND DATE)
S. Roper	9/21/11	1 B 9/25/11
		Page 4 of 9

PHOTOS TAKEN BY: Eric Kelsey

Forest Service Signage from road (Rt 20/16/14/North Fork Hwy) leading into Yellowstone National Park from Cody,

CASE NUMBER: 11-4555

DATE OF PHOTO: 9/5/11



9/21/11

S. Roper

- 9/25/11

Page 5 of 9

SUBJECTS NAME:

Forest Service Signage from road (Rt 20/16/14/North Fork Hwy) leading into Yellowstone National Park from Cody,

CASE NUMBER: 11-4555

PHOTOS TAKEN BY: Eric Kelsey



SUBMITTED BY (SIGNA	TURE AND DATE)	APPROVED BY (SIGNATURE AND DATE)
S. Roper	9/21/11	16 B 9/25/11
		Page 6 of 0

Page 6 of 9

SUBJECTS NAME:

PHOTOS TAKEN BY: Eric Kelsey

Forest Service Signage from road (Rt 20/16/14/North Fork Hwy) leading into Yellowstone National Park from Cody,

CASE NUMBER: 11-4555





PHOTOS TAKEN BY: Eric Kelsey

Forest Service Signage from road (Rt 20/16/14/North Fork Hwy) leading into Yellowstone National Park from Cody,

CASE NUMBER: 11-4555



SUBJECTS NAME:

PHOTOS TAKEN BY: Eric Kelsey

Forest Service Signage from road (Rt 20/16/14/North Fork Hwy) leading into Yellowstone National Park from Cody,

CASE NUMBER: 11-4555



NOAA and WEATHER



Kelly Allen <Kelly.Allen@noaa.gov> 08/28/2011 12:33 PM To Steve_Roper@nps.gov cc

bcc

Subject Re: Pictures taken from Hayden Valley

Hi Steve,

We went back and took a look at a few things. Based on the info we have, it looks like the pictures may have been taken on the 25th in the afternoon. Another possibility would be between 6 and 7am on the morning of the 25th. Lately, thunderstorms have been carrying on all night and into the morning. I attached a pdf that may help. If you need more information, our Science and Operations officer can go through our files on Monday and grab some more specific information on the 24th. It's hard to rule the 24th out completely because I cannot access the radar data from that date. I do, however, have access to lightning data on the 24th and all of it occurred in Montana, well north of Hayden Valley.

I hope this helps. Again, if you need more help, Brett McDonald, our Science and Operations Officer may be of more assistance. He can be reached at brett.mcdonald@noaa.gov

~Kelly

```
On 8/28/2011 10:20 AM, Steve Roper@nps.gov wrote:
> Kelly,
>
> These pictures were taken from Hayden Valley inside Yellowstone National
> Park. Hayden Valley is near the middle of the Park, which is located in the
> northwest corner of Wyoming.
> We think they were taken on the afternoons of 8/24/11 or 8/25/11.
>
>
>
>
> (See attached file: P1010025.JPG) (See attached file: P1010026.JPG) (See
> attached file: P1010027.JPG)
>
> If you could determine a time or general time with a date, it would be very
> helpful.
>
>
> Thanks,
>
>
> Stephen Roper
> U.S. Park Ranger
> Grant Village Ranger Station
> Yellowstone WY 82190
> 307 344-2504
        Oka
```

Photo Analysis from NWS.pdf kelly_allen.vcf



				Firm Ward		-		24	194		1.1		Contract of the Contract of th
a day a series	a star margar the selfs	1 -		POST PAGE					2	-	*	E.	T Movement Walk
	RII)	an tu	etio	pa pand		Temp Minimum	a 1		Mia. Refative Humidity	Precipitation Duration	Predphilies Amount	Weth	Do not call in Calcular for these and?
the stion	ative lity (n Ca	Dire	spe	Max	Tem	Temp	ntdi	a. Ro	ratio	ech)	Fuel W	min terripe.
Observation Time State of the Weather	Dry Bulb ^a F Temperature % Relative Humidity (RHI)	Human Caused Risk-Present	Wind Direction	Wind Speed	Moisture	FC	F	Humidity		28			
	DE %H		0			6	50 9	in l	28	1,	90	Y	
13 6	58 83	4		0	M	6	369	8 (63		.50	7	
13 1			56	3	11	177	369	75	25	1	.02	IN	
13 1	73 25	-	SW	1	9	78	35	91	14	0	0	N	
13 2	70 29			4	9	79	45 8	85	19	0	0	N	
13 2	68 34	3	SW		9	12		93	28	r	T	N	
13 1	70 29	4	SW S	5	8	15	36	90	20	0	0	N	
13 2	73 28	9		3	13	15	34	95	25	1	.02	N	
13 1	71 26		SW SW	2	10	114	41	93	18	1	.01	N	
13 2	67 33		56	4	10	13	34	90	31	0	0	N	
) 13 2	67 3			1	12	12	34	88	22	0	0	N	
131	6921	6	Su		11	08	32	88	22	0	0	N	
2 12 0	6924		5	1	11	00	32	88	15	0	0	N	
3 13 1	.74 22	- 4	5	2	10	10	317	81	270	0	O	N	
4 13 0	13 20	9		4	0	80	40		270	1	.03	V.	
5 13 5	67 49	14	Sin	4	12	68	2	90	8 15	.0	0	N	
6 13 1		74	2	4	10	73	32	89	17	0	0	N	
7 13 0	72 1	7 4	SW	4	8	173	30	30	16	0	0	N	
8 13 1	1	9 6	5W	-	1	15	30	82	17	0	0	N	
19 13 C			SW	3	1	57	30	84	14	0	0	N	
20 /3 /	16 1		SW		6	82	37		15	C	0	N	
21 13 1	78 2		50		1	182	32	91	16	0	0	N)
22 13 1	79 17	1	SW		7	8L	34	78	15	0	0	N	
23 13 1	75 1		Stu	4	6	81-	33	RS	15	C	C	n	2
24 12 7	276/	9 4	Sw	2	13	101	13	8.2	10	1	12	- V	,
25 17 5	1045	6	5	h	1	Xa	30	94	10	1	A.	44	
26 13 2	10 5	1 3	0	BC	16	P	50	91	29	7	3 0	11/	
27 13 1	79 1	Z 4	54		16	681	100	84		1	FT		/
28 13	7 74	35 9	Su	~ 3	11	82	50	01	11				
29		4				1	-	-					
30													
31				ECORD M	A TAUTI A TA	IED FOR	PERMAN	ENT ARC	CHIVES A	T WEAT	HER STA	ATION	
51	the second se		THIS R	ECORD M	AINTAIN	ED LOU I	TATATATATATATA					1	

A State State State

These more hand the

1

A CLEANER AND A CLEANER AND

Segment for Integer Manual Sectors.

O \Fuels_Ecology\Fire_Effects_New\Ch05_Prepardness\Daily weather Book Diamon the

Appendix A

State of the Weather

Code

0

1

2

3

4

5

6

7

8

9

Clear (Less than 1/10th of sky covered with clouds)

Scattered (1/10th to 5/10^{ths} of sky covered with clouds)

Broken clouds $(6/10^{\text{ths}} \text{ to } 9/10^{\text{ths}} \text{ of sky covered with clouds})$

Overcast (More than 9/10^{ths} of sky covered with clouds)

Foggy

Drizzling/Misting (Precipitation of numerous fine droplets)

Raining (No lightning or thunder, and steady constant rain)

Snowing or Sleeting

Showering (Heavy rain, may be occurring in sheets and no lightning of thunder. Showers **in sight** or **occurring at station**)

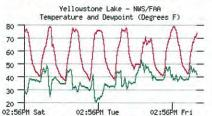
Thunderstorms in progress, **lightning seen or thunder heard** at station and others having unrestricted visibility only when in progress **not multiple than 30 miles away**.

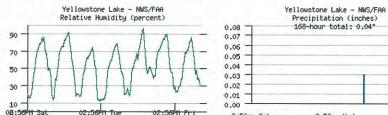
2:56pm Sat

2:56am Wed









Tra 02:56FM Fr 2:56pm Sat

Weather Conditions for: Yellowstone Lake, WY (KP60) Elev: 7835 ft; Latitude: 44.54444; Longitude: -110.42111

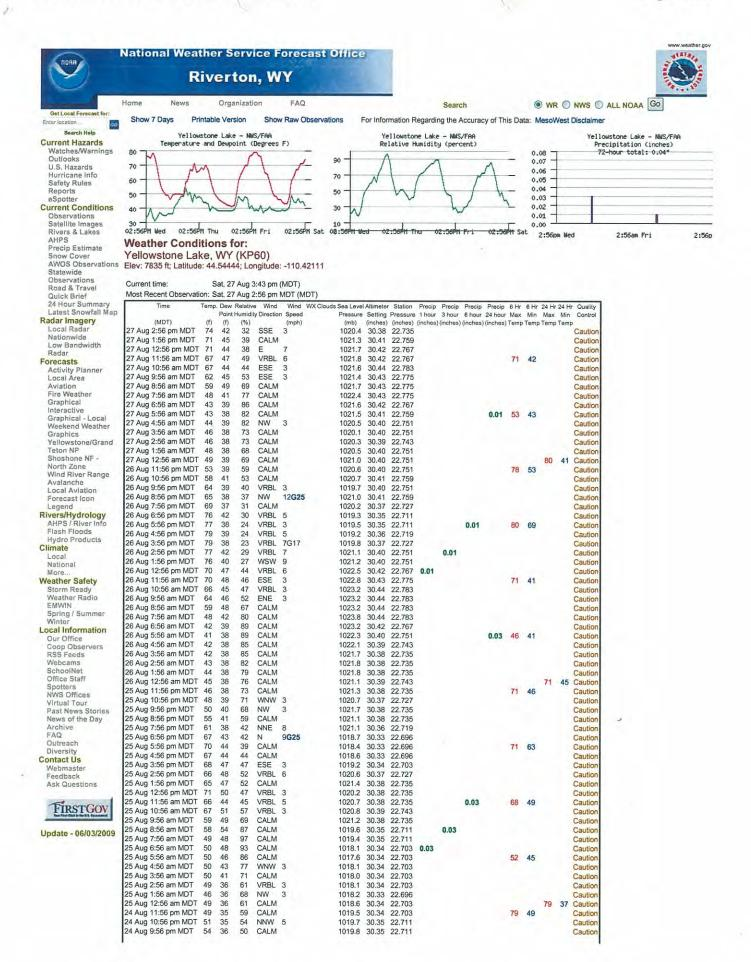
Sat, 27 Aug 3:49 pm (MDT) Current time: Most Recent Observation: Sat, 27 Aug 2:56 pm MDT (MDT)

Time	romb		Relative Humidity			WX Clouds Sea Level Pressure		Station Pressure	Precip 1 hour	Precip 3 hour	Precip 6 hour						
(MDT)	(f)	(f)	(%)		(mph)	(mb)	(inches)		(inches)								
27 Aug 2:56 pm MDT	74	42	32	SSE	3	1020.4	30.38	22.735									Cautio
27 Aug 1:56 pm MDT	71	45	39	CALM		1021.3	30.41	22.759									Cautio
27 Aug 12:56 pm MDT	71	44	38	E	7	1021.7	30.42	22.767									Cautio
27 Aug 11:56 am MDT	67	47	49	VRBL	6	1021.8	30.42	22.767					71	42			Cautio
27 Aug 10:56 am MDT	67	44	44	ESE	3	1021.6	30.44	22.783									Cautio
27 Aug 9:56 am MDT	62	45	53	ESE	3	1021.4	30.43	22.775									Cautio
27 Aug 8:56 am MDT	59	49	69	CALM		1021.7	30.43	22.775									Cautio
27 Aug 7:56 am MDT	48	41	77	CALM		1022.4	30.43	22.775									Cautio
27 Aug 6:56 am MDT	43	39	86	CALM		1021.6	30.42	22.767									Cautio
27 Aug 5:56 am MDT	43	38	82	CALM		1021.5	30.41	22.759				0.01	53	43			Cautio
27 Aug 4:56 am MDT	44	39	82	NW	3	1020.5	30.40	22.751									Cautio
27 Aug 3:56 am MDT	46	38	73	CALM		1020.1	30.40	22.751									Cautio
27 Aug 2:56 am MDT	46	38	73	CALM		1020.3	30.39	22.743									Cautio
27 Aug 1:56 am MDT	48	38	68	CALM		1020.5	30.40	22.751									Cautio
27 Aug 12:56 am MDT	49	39	69	CALM		1021.0	30.40	22.751							80	41	Cautio
26 Aug 11:56 pm MDT	53	39	59	CALM		1020.6	30.40	22.751					78	53			Cautio
26 Aug 10:56 pm MDT	58	41	53	CALM		1020.7	30.41	22.759									Cautio
26 Aug 9:56 pm MDT	64	39	40	VRBL	3	1019.7	30.40	22.751									Cautio
26 Aug 8:56 pm MDT	65	38	37	NW	12G25	1021.0	30.41	22.759									Cautio
26 Aug 7:56 pm MDT	69	37	31	CALM		1020.2	30.37	22.727									Cautio
26 Aug 6:56 pm MDT	76	42	30	VRBL	5	1019.3	30.35	22.711									Cautio
26 Aug 5:56 pm MDT	77	38	24	VRBL	3	1019.5	30.35	22.711			0.01		80	69			Cautio
26 Aug 4:56 pm MDT	79	39	24	VRBL	5	1019.2	30.36	22.719									Cautio
26 Aug 3:56 pm MDT	79	38	23	VRBL	7G17	1019.8	30.37	22.727									Cautio
26 Aug 2:56 pm MDT	77	42	29	VRBL	7	1021.1	30.40	22.751		0.01							Cautio
26 Aug 1:56 pm MDT	76	40	27	WSW	9	1021.2	30.40	22.751									Cautio
26 Aug 12:56 pm MDT	70	47	44	VRBL	6	1022.5	30.42	22.767	0.01								Cautio
26 Aug 11:56 am MDT	70	48	46	ESE	3	1022.8	30.43	22.775					71	41			Cautio
26 Aug 10:56 am MDT	66	45	47	VRBL	3	1023.2	30.44	22.783									Cautio
26 Aug 9:56 am MDT	64	46	52	ENE	3	1023.2	30.44	22.783									Cautio
26 Aug 8:56 am MDT	59	48	67	CALM		1023.2	30.44	22.783									Cautio
26 Aug 7:56 am MDT	48	42	80	CALM		1023.8	30.44	22.783									Cautio
26 Aug 6:56 am MDT	42	39	89	CALM		1023.2	30.42	22.767									Cautio
26 Aug 5:56 am MDT	41	38		CALM		1022.3	30.40	22.751				0.03	46	41			Cautio
26 Aug 4:56 am MDT	42	38		CALM		1022.1	30.39	22.743				0.00		-			Cautio
26 Aug 3:56 am MDT	42	38		CALM		1021.7	30.38	22.735									Cautio
26 Aug 2:56 am MDT	43	38		CALM		1021.8	30.38	22.735									Cautio
26 Aug 1:56 am MDT	44	38		CALM		1021.8	30.38	22.735									Cautio
26 Aug 12:56 am MDT		38		CALM		1021.1	30.39	22.743							71	45	Cautio
25 Aug 11:56 pm MDT	46	38	50	CALM		1021.3	30.38	22.735					71	46	11	40	Cautio
25 Aug 10:56 pm MDT	48	39		WNW	3	1020.7	30.37	22.727						40			Cautio
25 Aug 9:56 pm MDT	50	40		NW	3	1021.7	30.38	22.735									Cautio
25 Aug 8:56 pm MDT	55	41		CALM	0	1021.1	30.38	22.735									Cautio
25 Aug 7:56 pm MDT	61	38		NNE	8	1021.1	30.36	22.719									Cautio
25 Aug 6:56 pm MDT	67	43		N	9 G25	1018.7	30.33	22.696									Cautio
25 Aug 5:56 pm MDT	70	44		CALM	0010	1018.4	30.33	22.696					71	63			Cautio
25 Aug 4:56 pm MDT	67	44		CALM		1018.6	30.33	22.696						05			Cautio
25 Aug 3:56 pm MDT	68	47		ESE	3	1010.0	30.34	22.703									Cautio
25 Aug 2:56 pm MDT	66	48		VRBL	6	1019.2	30.34	22.703									
	65	47			0												Cautio
25 Aug 1:56 pm MDT 25 Aug 12:56 pm MDT	71	50		VRBL	3	1021.4 1020.2	30.38 30.38	22.735 22.735									Cautio
25 Aug 11:56 am MDT	66	44		VRBL	5						0.02		00	40			Cautio
		51				1020.7	30.38	22.735			0.03		68	49			Cautio
25 Aug 10:56 am MDT	67			VRBL	3	1020.8	30.39	22.743									Cautio
25 Aug 9:56 am MDT	59	49		CALM		1021.2	30.38	22.735		0.00							Cautio
25 Aug 8:56 am MDT	58 49	54 48		CALM		1019.6	30.35	22.711		0.03							Cautio
25 Aug 7:56 am MDT				CALM		1019.4	30.35	22.711	0.00								Cautio
25 Aug 6:56 am MDT	50	48		CALM		1018.1	30.34	22.703	0.03								Cautio
25 Aug 5:56 am MDT	50	46		CALM		1017.6	30.34	22.703					52	45			Cautio
25 Aug 4:56 am MDT	50	43		WNW	3	1018.1	30.34	22.703									Cautio
25 Aug 3:56 am MDT	50	41		CALM		1018.0	30.34	22.703									Cautio
25 Aug 2:56 am MDT	49	36		VRBL	3	1018.1	30.34	22.703									Cautio
25 Aug 1:56 am MDT	46	36		NW	3	1018.2	30.33	22.696							-		Cautio
25 Aug 12:56 am MDT	49	36		CALM		1018.6	30.34	22.703							79	37	Cautio
24 Aug 11:56 pm MDT	49	35		CALM		1019.5	30.34	22.703					79	49			Cautio
24 Aug 10:56 pm MDT	51	35	54	NNW	5	1019.7	30.35	22.711									Cautio

http://www.wrh.noaa.gov/mesowest/getobext.php?wfo=riw&sid=KP60&num=168&raw=... 8/27/2011

24 Aug 9:56 pm MDT 24 Aug 8:56 pm MDT	54 59	36 37	50 44	CALM CALM		1019.8 1019.8	30.35 30.34	22.711 22.703					Cautio
24 Aug 7:56 pm MDT	68	33	27	CALM		1019.5	30.33	22.696					Cautio
24 Aug 6:56 pm MDT	76	31	19	VRBL	5	1019.2	30.33	22.696					Cautio
24 Aug 5:56 pm MDT	78	34	20	w	12 G20	1018.8	30.33	22.696	78	65			Cautio
24 Aug 4:56 pm MDT	75	40	28	VRBL	3	1019.6	30.34	22.703					Cautio
24 Aug 3:56 pm MDT	76	35	23	VRBL	6	1020.2	30.37	22.727					Cautio
24 Aug 2:56 pm MDT	76	33	21	VRBL	5	1021.1	30.39	22.743					Cautio
24 Aug 1:56 pm MDT 24 Aug 12:56 pm MDT	77 72	33 45	20 38	VRBL	5	1020.5 1021.2	30.39 30.40	22.743 22.751					Cautio
24 Aug 11:56 am MDT	66	44	45	VRBL	3	1021.2	30.43	22.775	66	37			Cautio
24 Aug 10:56 am MDT	65	43	45	ESE	3	1023.0	30.44	22.783	00	0.			Cautio
24 Aug 9:56 am MDT	62	44	52	CALM		1023.0	30.43	22.775					Cautio
24 Aug 8:56 am MDT	55	44	66	CALM		1023.3	30.43	22.775					Cautio
24 Aug 7:56 am MDT	45	35	68	CALM		1023.1	30.43	22.775					Cautio
24 Aug 6:56 am MDT	38	32	79	CALM		1023.0	30.43	22.775					Cautio
24 Aug 5:56 am MDT	39	33	79	CALM		1022.5	30.42	22.767	47	38			Cautio
24 Aug 4:56 am MDT	40	33	76	CALM		1022.0	30.41	22.759					Cautio
24 Aug 3:56 am MDT	41	33	73	NW	3	1021.4	30.40	22.751					Cautio
24 Aug 2:56 am MDT	42	33	70	NW	3 .	1021.2	30.40	22.751					Cautio
24 Aug 1:56 am MDT	44 46	32 33	62 60	NW	3 3	1021.0	30.40	22.751			77	27	Cautio
24 Aug 12:56 am MDT 23 Aug 11:56 pm MDT	40	33	58	NW	3	1021.1 1020.8	30.40 30.40	22.751 22.751	76	47	77	31	Cautio
23 Aug 10:56 pm MDT	50	34	54	CALM	5	1020.7	30.40	22.751	10	47			Cautio
23 Aug 9:56 pm MDT	52	34	50	CALM		1020.7	30.39	22.743					Cautio
23 Aug 8:56 pm MDT	57	35	44	CALM		1021.1	30.38	22.735					Cautio
23 Aug 7:56 pm MDT	68	30	24	VRBL	3	1020.5	30.36	22.719					Cautio
23 Aug 6:56 pm MDT	73	26	17	VRBL	7	1020.2	30.34	22.703					Cautio
23 Aug 5:56 pm MDT	75	25	15	VRBL	5	1019.3	30.33	22.696	77	72			Cautio
23 Aug 4:56 pm MDT	76	25	15	SW	8G16	1018.8	30.32	22.688	10	10			Cautio
23 Aug 3:56 pm MDT	76	23	14	VRBL	7	1018.5	30.32	22.688					Cautio
23 Aug 2:56 pm MDT	76	24	14	VRBL	7	1018.4	30.33	22.696					Cautio
23 Aug 1:56 pm MDT	76	22	13	VRBL	7	1018.3	30.32	22.688					Cautio
23 Aug 12:56 pm MDT	74	21	14	W	9 G21	1018.7	30.33	22.696					Cautio
23 Aug 11:56 am MDT	74	22	14	W	12 G20	1018.6	30.34	22.703	74	37			Cautio
23 Aug 10:56 am MDT	72	26	18	W	9G17	1018.4	30.34	22.703					Cautio
23 Aug 9:56 am MDT	61	42	50	CALM		1019.4	30.34	22.703					Cautio
23 Aug 8:56 am MDT	57	39	51	CALM		1019.6	30.34	22.703					Cautio
23 Aug 7:56 am MDT	44	32	62	CALM		1019.8	30.34	22.703					Cautio
23 Aug 6:56 am MDT 23 Aug 5:56 am MDT	37 38	30 30	75 73	CALM		1019.6	30.33	22.696	40	20			Cautio
23 Aug 4:56 am MDT	40	31	70	CALM		1018.8 1017.8	30.31 30.30	22.680 22.672	48	38			Cautio
23 Aug 3:56 am MDT	42	32	67	CALM		1017.2	30.29	22.664					Cautio
23 Aug 2:56 am MDT	43	32	65	CALM		1016.7	30.28	22.656					Cautio
23 Aug 1:56 am MDT	44	32	62	CALM		1016.3	30.27	22.648					Cautio
23 Aug 12:56 am MDT	45	33	63	CALM		1017.0	30.28	22.656			79	37	Cautio
22 Aug 11:56 pm MDT	48	33	56	CALM		1017.8	30.29	22.664	77	48			Cautio
22 Aug 10:56 pm MDT	51	33	50	CALM		1018.3	30.29	22.664					Cautio
22 Aug 9:56 pm MDT	55	34	45	CALM		1018.5	30.30	22.672					Cautio
22 Aug 8:56 pm MDT	59	36	42	CALM		1017.9	30.28	22.656					Cautio
22 Aug 7:56 pm MDT	70	32	24	CALM		1017.2	30.27	22.648					Cautio
22 Aug 6:56 pm MDT	74	29	19	VRBL	5	1017.5	30.27	22.648	70				Cautio
22 Aug 5:56 pm MDT	76	29	18	VRBL	5	1017.4	30.27	22.648	79	65			Cautio
22 Aug 4:56 pm MDT 22 Aug 3:56 pm MDT	77 75	33 32	20 21	VRBL	5G18 7G18	1017.2 1017.5	30.28 30.29	22.656 22.664					Cautio
22 Aug 2:56 pm MDT	76	32	20	W	8G18	1017.8	30.29	22.664					Cautio
22 Aug 1:56 pm MDT	78	31	18	VRBL	6	1017.3	30.29	22.664					Cautio
	72	45	38	VRBL	5	1018.3	30.31	22.680					Cautio
22 Aug 11:56 am MDT	65	46	50	VRBL	3	1020.3	30.34	22.703	65	37			Cautio
22 Aug 10:56 am MDT	61	45	56	E	5	1021.2	30.36	22.719		2.01			Cautio
22 Aug 9:56 am MDT	56	44	64	ESE	3	1021.5	30.36	22.719					Cautio
22 Aug 8:56 am MDT	53	45	74	CALM		1021.1	30.36	22.719					Cautio
22 Aug 7:56 am MDT	44	39	82	CALM		1021.7	30.36	22.719					Cautio
22 Aug 6:56 am MDT	37	35	92	CALM		1021.7	30.35	22.711	100	-			Cautio
22 Aug 5:56 am MDT	38	35	89	CALM		1021.5	30.34	22.703	45	38			Cauti
22 Aug 4:56 am MDT	39	35	86	NW	3	1019.3	30.34	22.703					Cauti
22 Aug 3:56 am MDT	40	35	83	CALM		1019.0	30.34	22.703					Cauti
22 Aug 2:56 am MDT	40 42	35 35	83 76	CALM		1019.4	30.35	22.711					Cauti
22 Aug 1:56 am MDT	43		76	CALM		1019.9	30.35	22.711			70	40	Cauti
22 Aug 12:56 am MDT 21 Aug 11:56 pm MDT	45	36 37	76	CALM		1020.7 1020.6	30.36 30.35	22.719 22.711	66	45	79	40	Cautio
21 Aug 10:56 pm MDT	45	38	71	CALM		1020.8	30.35	22.711	00	40			Cautio
21 Aug 9:56 pm MDT	50	39	66	CALM		1020.0	30.36	22.719					Cautio
21 Aug 8:56 pm MDT	56	40	55	CALM		1020.7	30.36	22.719					Cautio
21 Aug 7:56 pm MDT	61	39	44	VRBL	6	1021.1	30.37	22.727					Cautio
21 Aug 6:56 pm MDT	65	38	37	ENE	8	1021.7	30.36	22.719					Cauti
21 Aug 5:56 pm MDT	64	38	38	NNW	10G29	1020.7	30.34	22.703	79	64			Cautio
21 Aug 4:56 pm MDT	78	31	18	w	9	1017.1	30.29	22.664		1			Cautio
21 Aug 3:56 pm MDT	79	25	14	VRBL	7	1016.9	30.29	22.664					Cautio
21 Aug 2:56 pm MDT	78	35	21	VRBL	7	1017.1	30.30	22.672					Cautio
21 Aug 1:56 pm MDT	73	46	38	CALM		1018.2	30.31	22.680					Cauti
21 Aug 12:56 pm MDT	68	49	50	VRBL	3	1019.7	30.35	22.711					Cauti
21 Aug 11:56 am MDT	64	45	50	E	6	1020.7	30.36	22.719	65	40			Cauti
21 Aug 10:56 am MDT	63	43	48	VRBL	3	1021.0	30.38	22.735					Cauti
	58	47	67	CALM		1021.4	30.39	22.743					Cauti
21 Aug 9:56 am MDT	56	45	67	CALM		1020.6	30.38	22.735					Cautio
21 Aug 8:56 am MDT	50					1019.9	30.37	22.727					Cautio
21 Aug 8:56 am MDT 21 Aug 7:56 am MDT	50	42	74	CALM									
21 Aug 8:56 am MDT	50 41 41	42 37 36	86 82	CALM		1019.7	30.35 30.33	22.711 22.696	48	40			Cautio

21 Aug 3:56 am MDT	43	37	79	CALM		1018.4	30.33	22.696				Caution
21 Aug 2:56 am MDT	44	38	79	CALM		1018.7	30.33	22.696				Caution
21 Aug 1:56 am MDT	44	37	76	CALM		1018.1	30.32	22.688				Caution
21 Aug 12:56 am MDT	47	38	71	NW	3	1018.7	30.32	22.688			79	33 Caution
20 Aug 11:56 pm MDT	48	38	68	CALM		1019.1	30.31	22.680	76	48		Caution
20 Aug 10:56 pm MDT	51	38	61	CALM		1019.1	30.31	22.680				Caution
20 Aug 9:56 pm MDT	55	38	52	CALM		1019.4	30.31	22.680				Caution
20 Aug 8:56 pm MDT	62	39	43	CALM		1017.8	30.28	22.656				Caution
20 Aug 7:56 pm MDT	69	37	31	CALM		1017.9	30.27	22.648				Caution
20 Aug 6:56 pm MDT	74	33	22	VRBL.	3	1017.6	30.26	22.640				Caution
20 Aug 5:56 pm MDT	75	28	18	VRBL	6	1017.2	30.25	22.632	79	63		Caution
20 Aug 4:56 pm MDT	77	27	16	VRBL	7	1016.9	30.25	22.632				Caution
20 Aug 3:56 pm MDT	76	28	17	VRBL	7	1017.1	30.26	22.640				Caution



http://www.wrh.noaa.gov/mesowest/getobext.php?wfo=riw&sid=KP60&num=72

24 Aug 3:56 pm MDT	76	35	23	VRBL	6	1020.2	30.37	22.727			Caution
24 Aug 4:56 pm MDT				VRBL		1019.6	30.34	22.703			Caution
24 Aug 5:56 pm MDT	78	34	20	W	12G20	1018.8	30.33	22.696	78	65	Caution
24 Aug 6:56 pm MDT					5	1019.2	30.33	22.696			Caution
24 Aug 7:56 pm MDT						1019.5	30.33	22.696			Caution
24 Aug 8:56 pm MDT						1019.8	30.34	22.703			Caution

Webmaster US Dept of Commerce National Oceanic and Atmospheric Administration National Weather Service Disclaimer Information Quality Credits Glossary

C

Privacy Policy Freedom of Information Act About Us Career Opportunities Show Web Links



United States Department of the Interior National Park Service Investigative Services Branch

Investigative Activity Report

Case Title: John L. Wallace—Fatality Investigation	The second second second a second sec	er: ISB-IM-11-0319 ber: YELL-11-4555	
Location: Mary Mountain Trail;	Case Status:	Report Date: 09/19/2011	Report Number:
Yellowstone National Park, WY	Closed		Photo Log

Report Subject:

Case Photograph Inventory: Photographs of Scene, 08/27/2011

Camera	a:	Nikon D 50 #3353216; AF-S Nikon 55-200 Lens					
DATE	of Photos:	08/27/2011					
ГІМЕ (of Photos:	1400					
LOCA	FION of Photos:	Mary Mountain Trail					
#	Image # or ID:	Description of Photo Subject:					
1.	DSC_0001	Overview of area north to south-scene is located in depression. Trail is visible.					
2.	DSC_0002	Fatality Scene overview					
3.	DSC 0003	Fatality Scene overview. Arrow shows location of victim on 8/26/2011.					
4.	DSC 0004	Fatality Scene overview. Arrow shows location of victim on 8/26/2011.					
5.	DSC 0005	Fatality Scene overview. Arrow shows location of victim on 8/26/2011.					
6.	DSC 0006	Fatality Scene overview					
7.	DSC 0007	Fatality Scene overview. Arrow shows location of victim on 8/26/2011.					
8.	DSC_0008	Location of recent bison carcass remains					
9.	DSC_0009	View from above bison carcass looking north west towards scene. Researches visible. Flight ground crew visible in distance.					
10.	DSC_0010	Overview of area south to north—scene is located in depression. Trail is visible. Flight ground crew visible.					
11.	DSC_0011	Overview of area south to north—scene is located in depression. Trail is visible. Flight ground crew visible.					
12.	DSC_0012	Overview of area south to north—scene is located in depression. Trail is visible. Flight ground crew visible.					
13.	DSC_0013	Fatality Scene overview—view is south to north. Arrow shows location of victim on 8/26/2011.					
14.	DSC_0014	Fatality Scene overview—view is south to north. Arrow shows location of victim on 8/26/2011.					
15.	DSC_0015	Fatality Scene overview—view is south to north. Arrow shows location of victim on 8/26/2011.					
16.	DSC 0016	Fatality Scene overview-Reference Number-1 is the location the Victim; Reference					

Reporting Official/Title	Signature	Date / /
SA Justin Ivary	and	09/20/2011
Approving Official/Title ASAC Les Seago	Signature / c	Date 9/20/11
Distribution: Original - Case File	Other: Other:	

This report is the property of the National Park Service and is loaned to your agency. It and its contents may not be reproduced without written permission. This report is FOR OFFICIAL USE ONLY. Public availability is to be determined under Title 5, USC section 552.



		Park Case Number: YEL-11-4555
		Number-2 is location of the hat/handkerchief; Reference Number-3 is the location of the whistle; Reference Number-4 is the location of the cloth and blood stain. View is south to north.
17.	DSC_0017	Fatality Scene overview—Reference Number-2 is location of the hat/handkerchief; Reference Number-3 is the location of the whistle; Reference Number-4 is the location of the cloth and blood stain. View is south to north.
18.	DSC_0018	Fatality Scene overview—Reference Number-2 is location of the hat/handkerchief; Reference Number-3 is the location of the whistle; Reference Number-4 is the location of the cloth and blood stain. View is south to north.
19,	DSC_0019	Fatality Scene overview—Reference Number-1 is the location the Victim; Reference Number-2 is location of the hat/handkerchief; Reference Number-3 is the location of the whistle; Reference Number-4 is the location of the cloth and blood stain. View is west to east.
20,	DSC_0020	Fatality Scene overview—Reference Number-1 is the location the Victim; Reference Number-2 is location of the hat/handkerchief; Reference Number-3 is the location of the whistle; Reference Number-4 is the location of the cloth and blood stain. View is east to west.
21.	DSC_0021	Fatality Scene overview—View is north to south. Trail and Reference Number-1 visible.
22.	DSC_0022	Fatality Scene overview—View is north to south. Trail and Reference Number-1 visible. Arrow shows location of victim on 8/26/2011.
23.	DSC 0023	Fatality Scene overview—View is north to south.
24.	DSC_0024	Reference Number-3 is the location of the whistle; Reference Number-4 is the location of the cloth and blood stain.
25.	DSC_0025	Fatality Scene overview—Reference Number-2 is location of the hat/handkerchief; Reference Number-3 is the location of the whistle; Reference Number-4 is the location of the cloth and blood stain. Reference Number-5 is location where victim was dragged. View is west to east.
26.	DSC 0026	Reference Number-5 is location where victim was dragged. View is west to east.
27.	DSC_0027	Close up view. Reference Number-5 is location where victim was dragged. View is west to east. Possible bear print on log. Broken pieces of branch ends visible.
28.	DSC_0028	Close up view. Reference Number-5 is location where victim was dragged. View is west to east. Possible bear print on log. Broken pieces of branch ends visible.
29.	DSC_0029	Close up view. Reference Number-5 is location where victim was dragged. View is west to east. Possible bear print on log. Broken pieces of branch ends visible.
30.	DSC_0030	Possible day bed used by a bear. Reference Number-6. N44 37.433 W110 35.295
31.	16	Possible day bed used by a bear. Reference Number-6. N44 37.433 W110 35.295
32.		Probable day bed used by a bear. Bear tracks located in bed. Reference Number-7. N44 37.438 W110 35.373
33.	DSC_0033	Probable day bed used by a bear. Bear tracks located in bed. Reference Number-7. N44 37.438 W110 35.373

ATTACHMENT(s): 1. Photo Log displaying photos listed above.

END.


FOR OFFICIAL USE ONLY

Reporting Agent

2 of 2

SUBJECTS NAME:	John I. Wallans Fatality	CASE NUMBER: ISB-IM-11-0319
Wallace, John L. PHOTOS TAKEN BY: S/A J. Ivary	John L. Wallace Fatality Fatality Scene Photographs 08/27/2011	DATE OF PHOTO: 08/27/2011
PHOTO #1		PHOTO #2
РНОТО #3		РНОТО #4

APPROVED BY (SIGNATURE AND DATE) ASAC Les Seago	



APPROVED BY (SIGNATURE AND DATE)	
ASAC Les Seago	
	APPROVED BY (SIGNATURE AND DATE) ASAC Les Seago

SUBJECTS NAME: Wallace, John L.	John L. Wallace Fatality	CASE NUMBER: ISB-IM-11-0319
PHOTOS TAKEN BY: S/A J. lvary	Fatality Scene Photographs 08/27/2011	DATE OF PHOTO: 08/27/2011
РНОТО #9		РНОТО #10
PHOTO #11		<image/>

 SUBMITTED BY (SIGNATURE AND DATE)
 APPROVED BY (SIGNATURE AND DATE)

 S/A Justin Ivary
 ASAC Les Seago

SUBJECTS NAME: Wallace, John L.	John L. Wallace Fatality	CASE NUMBER: ISB-IM-11-0319
PHOTOS TAKEN BY: S/A J. Ivary	Fatality Scene Photographs 08/27/2011	DATE OF PHOTO: 08/27/2011
	VVPI	
РНОТО #13		РНОТО #14
PHOTO #13		moro #14
A BEAM		D.Lan
		The real sur
РНОТО #15		РНОТО #16


 SUBMITTED BY (SIGNATURE AND DATE)
 APPROVED BY (SIGNATURE AND DATE)

 S/A Justin Ivary
 ASAC Les Seago

SUBJECTS NAME: Wallace, John L.	John L. Wallace Fatality	CASE NUMBER: ISB-IM-11-0319
PHOTOS TAKEN BY: S/A J. Ivary	Fatality Scene Photographs 08/27/2011	DATE OF PHOTO: 08/27/2011
	COPY	
1433		

РНОТО #17 РНОТО #18 Собитияние и полновии и полно Полновии и по


SUBMITTED BY (SIGNATURE AND DATE)	APPROVED BY (SIGNATURE AND DATE) ASAC Les Seago	



C Les Seago

JBJECTS NAME:	John L. Wallace Fatality	CASE NUMBER: ISB-IM-11-0319
allace, John L. HOTOS TAKEN BY: S/A J. Ivary	Fatality Scene Photographs 08/27/2011	DATE OF PHOTO: 08/27/2011
	COPY	
алана и страна и стра РНОТО #25		<u>рното #26</u>
5		5
РНОТО #27		РНОТО #28

SUBMITTED BY (SIGNATURE AND DATE) S/A Justin Ivary APPROVED BY (SIGNATURE AND DATE) ASAC Les Seago



SUBMITTED BY (SIGNATURE AND DATE)	APPROVED BY (SIGNATURE AND DATE) ASAC Les Seago

SUBJECTS NAME: Wallace, John L.	John L. Wallace Fatality	CASE NUMBER: ISB-IM-11-0319	
PHOTOS TAKEN BY: S/A J. Ivary	Fatality Scene Photographs 08/27/2011	DATE OF PHOTO: 08/27/2011	
	COPY		
	N	O PHOTOGRAPH	
РНОТО #33	РНОТО #34		
NO PHOTOGRAF	PH N	NO PHOTOGRAPH	
РНОТО #35		РНОТО #36	

SUBMITTED BY (SIGNATURE AND DATE) S/A Justin Ivary	APPROVED BY (SIGNATURE AND DATE) ASAC Les Seago	
- Jun J		



United States Department of the Interior National Park Service Investigative Services Branch

Investigative Activity Report

Case Title: John L. Wallace—FatalityISB Case Number: ISB-IM-11-0319InvestigationPark Case Number: YELL-11-4555			
Location: Mary Mountain Trail, Yellowstone National Park, WY	Case Status: Closed	Report Date: 09/19/2011	Report Number: GPS Log
Report Subject: GPS locations at Wallace Fatality Scene			

1 SUMMARY

On August 26, 2011, hikers reported to US Park Rangers that they located a human body on the Mary Mountain
 Trail in Yellowstone National Park.

On August 26, 2011, from approximately 1803 to 1917 hours, US Park Ranger Dave Page and SA Justin Ivary
conducted an investigation at the scene of the fatality. The victim, later identified as John L. Wallace, was
found deceased. Bear activity was observed at the scene of the fatality. On August 27, 2011, US Park Ranger
Dave Page and SA Justin Ivary continued the investigation at the scene of the fatality. The following report

9 details the GPS way points recorded by SA Justin Ivary on August 26 and August 27, 2011.

0 1

2 **DETAILS**

- 3 Make: GARMIN
- 4 Model: Oregon 450t
- 5 Serial Number: unit ID 3802875489
- 6 Format: NAD27 CONUS
- 7 User: S/A Justin Ivary
- 8

0

9 GPS way point plotted August 26, 2011; approximately 1803 to 1917 hours:

U					
1	015	N44 37.420 W110 35.357	8027 ft	(*)	On Scene GPS waypoint
2	016	N44 37.435 W110 35.345	8040 ft		Victim location
3	017	N44 37.434 W110 35.349	7929 ft		Hat/ Handkerchief; Evidence #5
4	018	N44 37.434 W110 35.348	7997 ft		Scat—near hat; Evidence #1
5	019	N44 37.434 W110 35.350	7956 ft		Scat—near hat; Evidence #2
6	020	N44 37.433 W110 35.347	8107 ft		Scat-near trail; Evidence #3
7	021	N44 37.436 W110 35.346	7949 ft		Scat-below trail: Evidence #4
8	022	N44 37.433 W110 35.354	7993 ft		Cloth; Evidence #6

Reporting Official/Title SA Justin Ivary	Signature	Date 09/20/2011
Approving Official/Title ASAC Les Seago	Signature	Date 9/20/11
Distribution: Original - Case File	Other: Other:	

This report is the property of the National Park Service and is loaned to your agency. It and its contents may not be reproduced without written permission. This report is FOR OFFICIAL USE ONLY. Public availability is to be determined under Title 5, USC section 552.

ISB Case Number: ISB-Iw-11-0319 Park Case Number: YELL-11-4555



ft
ft
oproxi

Whistle; Evidence #7 Bear track—Photo Log #6 Boot track—Photo Log #7 Scat; Evidence #8 Presumed RP foot track nearest victim Apex of trail/drag above victim

imately 1400 hours:

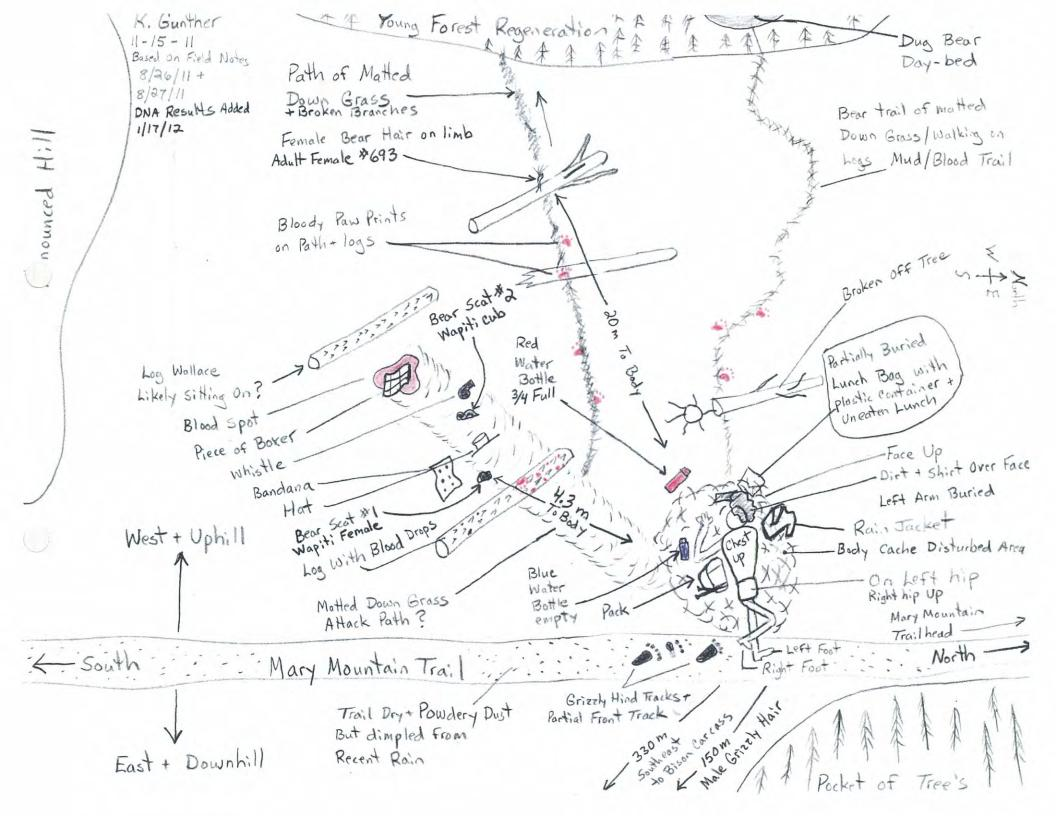
9				
0	029	N44 37.433 W110 35.295	7920 ft	
1	030	N44 37.433 W110 35.337	8147 ft	
2	031	N44 37.438 W110 35.373	8141 ft	

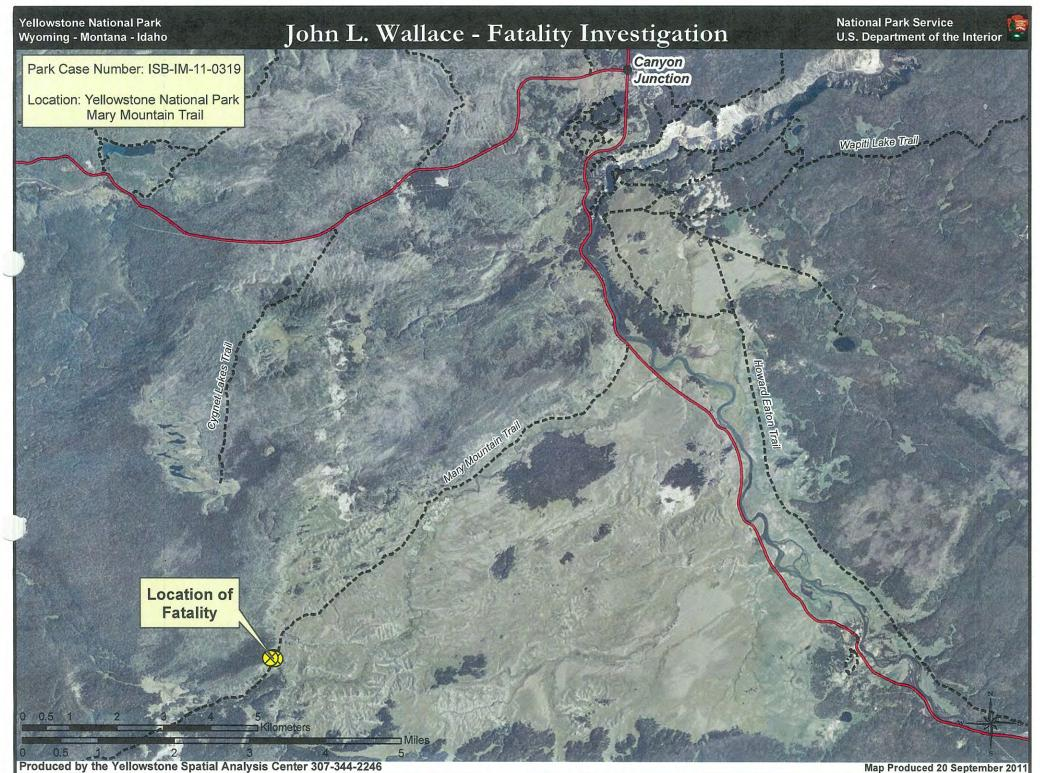
Presumed bear day bed Hair evidence collected by Ranger/RM Presumed bear day bed

3 END. 4

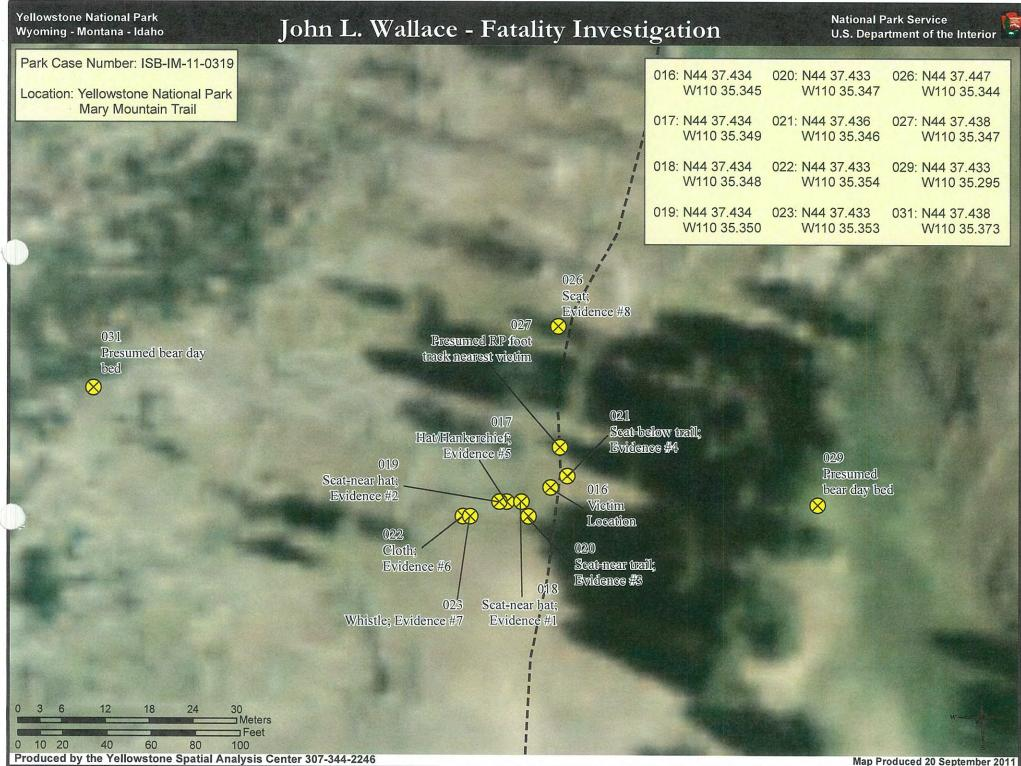
FOR OFFICIAL USE ONLY

Reporting Agent




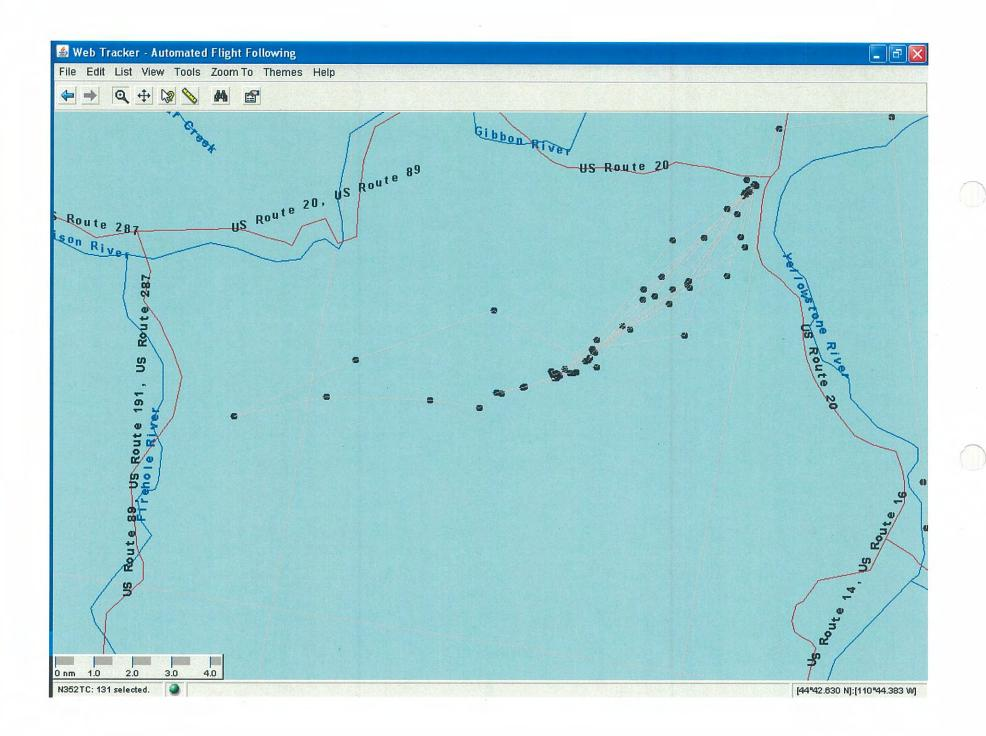


FILE: S:\SAC\Court_Cases\2011_09_Wallace\ArcGIS_Projects\Wallace_Fatality_Investigation_Overview.mxd



FILE: S:\SAC\Court_Cases\2011_09 Wallace\ArcGIS Projects\Wallace Fatality Investigation Zoom.mxd





STATEMENTS



National Park Service U.S. Department of the Interior

Yellowstone National Park PO Box 168 Yellowstone National Park, WY 82190


Statement Form:

In your own words describe the WHO, WHAT, WHEN, WHERE, & HOW,
+ I () arrived at the trait head about 7:30 AM
Hugust 26, 2011. We walked the trail & took pictures along
the way. After the trail the the meadowaren it become
less easy to follow so we made a few false hike, once
back on the trail it the way was every to follow. We had
first got into trees, Ang was ahead & came runn
Just got ento trees, Ang was ahead + came running back. I assumed she had seen a been she said, no. I think
they be body. We then both approached to 10-15 gds. The love
legs/hoots were inside. The randoming list of the body was
covered with dirt. Anorange "day" pack was visible and
a container of the redich liquid was sitting above the bade
A container & the redich liquid was sitting above the body
we rapidly departed w/o thinking to take a preture & made
fast progress getting out of the area. We arrived back
to the can about 1:15 and immediately reported to the range
stition,
(Use Reverse Side if Needed)

(Use Reverse Side if Needed)

I have read this statement and have been given the opportunity to make correction thereon. I attest that this statement is true and correct, to the best of my knowledge, and that I gave this statement freely and voluntarily, without coercion or reward.

Signed:		Date:	8/26/20	1_Time: 2,10 pm
	E COMPLETED BY OFFICER		<i>,</i> ,	<i>.</i>
N		Remanent Add	TASS	
Date of Birth	Age			
SSN		Number of Pag	es Page	of Pages
Local address		if esidence in p	oark, employer:	
-Statement giv - APP 24	n to (Ranger): こ	e/Time / & & / Fin	/91-6 /	A HANDER





National Park Service U.S. Department of the Interior

Yellowstone National Park PO Box 168 Yellowstone National Park, WY 82190

Statement Form:

In your own words describe the WHO, WHAT, WHEN, WHERE, & HOW. andmy Mary Moustain ather on the anvon sida pproximate Δ :30 am og Ardour, TODE to continue Some. and <u>untos</u> enal and M $M \log n$ ¥٢, a mu dad 100tΩ Those aind. DERE Pl MILC tha 0C1 ን ስ ያ പന്തള 101 <u>a</u> <u>SD</u> and Thruch 0 ለ 1210 50 PNOT 110 LOGS 10 bodu told 74 anon øд ഷാത D SOFT around 5 and 770 might CO4M and drale ٩0 NNO ٩) 0 trailhead arrive 0 :<u>20</u> a D (Use Reverse Side if Needed) QOY D Car $\cap n$ 0 two molo 6

I have read this statement and have been given the opportunity to make correction thereon. I attest that this statement is true and correct, to the best of my knowledge, and that I gave this statement freely and voluntarily, without coercion or reward.

Signed: Date: Time: SHADED AREA TO Name OUN NUMBER/State Dal SSN Number of Pages Page Pages Local address: If residence in park, employer: Statement given to (Ranger):44 Date/Time

Statement Form:

 $\mathbf{j}_{\mathbf{r}}$


	imed them of i			-				2	5
								·	
		<u></u>			<u> </u>				
			<u> </u>	-					
	·								<u> </u>
	· · · · · · · · · · · · · · · · · · ·	· · · · ·			·				
	·			·					
					.*		•		
							-		
	-								
				•					
						•			•
	· · · · · · · · · · · · · · · · · · ·								· · · · · · · · · · · · · · · · · · ·
	· · · · · · · · ·							·	
					· · · · · · · · · · · · · · · · · · ·			r	
		<u></u>	·					<u> </u>	<u>.</u>
						· · · · · · · · · · · · · · · · · · ·			<u> </u>
	· · · · · · · · · · · · · · · · · · ·								
			·		· · · ·		<u>.</u>	·	
									·
	<u> </u>								_
						•			
j			·				,		•
	· · · · · · · · · · · · · · · · · · ·								


~~ .

I have read this statement and have been given the opportunity to make correction thereon. I attest that this statement is true and correct, to the best of my knowledge, and that I gave this statement freely and voluntarily, without coercion or reward.

Signed:_____

· .







*



National Park Service U.S. Department of the Interior

Yellowstone National Park PO Box 168 Yellowstone National Park, WY 82190

Statement Form:

In your own words describe the WHO, WHAT, WHEN, WHERE, & HOW. O 00 0 11 Donch 0 a 0 00 an 0 11 ma was aus Man (Use Reverse Side if Needed)

I have read this statement and have been given the opportunity to make correction thereon. I attest that this statement is true and that I gave this statement freely and voluntarily, without coercion or reward(

Signed	Date: <u>8-31-1</u>	Time: <u>1441</u>
SHADED AREA TO BE COMPLETED BY OFFIC	ICER	
	Number of Pages Page	of Pages -
	tresidence in park; employer :	
Stalement vern of (Ranger)	Date/Time	Case Number

Win





Yellowstone National Park PO Box 168 Yellowstone National Park, WY 82190

Statement Form:

In your own words describe the WHO, WHAT, WHEN, WHERE, & HOW.
aug 26-2011
Vehicle Dechas ITAn Inthite 2003
Ford Call Doug 1970 VERVE 2000
staying @ Peble Cike site #12 Sat, Sun @P.Cik
cell phone
buffelo careass just past mary mt trail head
in Hayden Valley - arrived 6:30 Am approx
1:40 pog lifted watched nearly black large gringly
on carcase for about ten min. anyly left careas
yent up ridge, came back to carcan for approx
ten min - ran up over low ridge then
appeared above many mit trail went up into trees watched carcon rest of key didn't appear
ley 5:21
(Use Reverse Side if Needed)

I have read this statement and have been given the opportunity to make correction thereon. I attest that this statement is true and correct, to the best of my knowledge, and that I gave this statement freely and voluntarily, without coercion or reward.

Signed:	Date: <u>8-26-3</u>	<u>0//</u> Time: <u>2/</u> _////
SHADED AREA TO BE COMPLETED BY OFFICER		
	Permanent Address:	
Date of Birth (Ace:	OLN Number/State	
SSN	Number of Pages Page	ofPages
	If residence in park, employer:	
Statement given to (Ranger):	Date/Time:	Case Number:
Brian Speec 255	-8/26/2011 1800	11-4555

Brian



Yellowstone National Park PO Box 168 Yellowstone National Park, WY 82190

Statement Form:

In your own words describe the WHO, WHAT, WHEN, WHERE, & HOW.

Vinho Hop Mary Mountay n ß 301 100 Ό 7. 61 へひ 000 (Use Reverse Side if Needed)

I have read this statement and have been given the opportunity to make correction thereon. I attest that this statement is true and correct to the best of my knowledge, and that I have this statement freely and voluntarily, without coercion or reward.

reward. _Time:_____75 Date: 27.08.11 Signed: SHADED AREA TO B Date of Birth / Age OLN:Number/State Number of Pages It residence in park, employer: ٤. Statement given to (Ranger) Date/Time Case Number UPDATED 08/15/04 CANYO 5=890

Statement Form:

direction Q30 olde - ak Af an α Man ana 9110 Č 220 - 🖓 ЬŐ 450 $\overline{\mathbf{Y}}$ <u>e</u>1 10 0 \mathcal{O} α 1 al tre ∞ 01 3 17 A 30 ന M 14 Her

I have read this statement and have been given the opportunity to make correction thereon. I attest that this statement is true and correct, to the best of my knowledge, and that I gave this statement freely and voluntarily, without coercion or reward.

Signed:

Date: 27.8.11 Time:







ŗ

National Park Service U.S. Department of the Interior

Yellowstone National Park PO Box 168 Yellowstone National Park, WY 82190

Statement Form:

In your own words describe the WHO, WHAT, WHEN, WHERE, & HOW.

	··			
· · ·				
			/	•
-				- <u></u> .
· · · ·	<u>_</u>			
		Χ		
	/			
		· · · · · · · · · · · · · · · · · · ·		
	(Use	Reverse Side if Needed)		
I have read this statemer	it and have been given the c	pportunity to make correction th		
true and correct, to the be	est of my knowledge, and that	at I gave this statement freely an	d voluntarily, without coercid	mentis on or
Signee		Date: 27.08.	11	C
SHADED AREA TO BE COMPLETED BY OFFICE			<u> </u>	-
Name		Permanent Address:		
Date		OEN Number/State		
SN SN		Number of Pages	大学 医生物 医生物 化合金 医白色的 医子宫 医白色 医白色 医白色的 医白色的 医白色的 医白色的 医白色的 医白色的 医	
		Number of Pages Page	of Pages	
ocal address /		I li residence în park, employer.		
Lement given to (Banger) -		Date/Time		



Yellowstone National Park PO Box 168 Yellowstone National Park, WY 82190

Statement Form:

in your own words describe the WHO, WHAT, WHEN, WHERE, & HOW. . (Use Reverse Side if Needed) I have read this statement and have been given the opportunity to make correction thereon. I attest that this statement is

true and correct, to the best of my knowledge, and that I gave this statement freely and voluntarily, without coercion or reward.

Date: 27.08. Time: 15:00 Signed: SHADED AREA TO BE COMPLETED BY OFFICER Pormanont Address Number of Lages Page of age rage Local address: It residence in park, employer to (Ranger)



Yellowstone National Park PO Box 168 Yellowstone National Park, WY 82190

Statement Form:

In your own words describe the WHO, WHAT, WHEN, WHERE, & HOW.

. ١, . . • (Use Reverse Side if Needed)

I have read this statement and have been given the opportunity to make correction thereon. I attest that this statement is true and correct, to the best of my knowledge, and that I gave this statement freely and voluntarily, without coercion or reward.

Signed:

SHADED AREA TO BE COMPLETED	BY OFFICER			
Date				
558N		Number o	n Pages Page	Pages #2
Local address in the in			ce in park, employer	
Statement given to (Rang				
MALE AND		Tate Time		-4555



Starting Pront village toright

Yellowstone National Park PO Box 168 Yellowstone National Park, WY 82190

Statement Form:

In your own words describe the WHO, WHAT, WHEN, WHERE, & HOW. rde. Mant Mora re ho ala 081 0580 0830 hes kre here 10 a No Sw mile ide ha P 10 thep mare n æ, Lesso ino 0 elv the 80 4 G ho Sm hik a van lon her 0 a nle 00 a ende breeze hor G lun be ue Le 7 6 the Sp 9 CG. (Use Reverse Side if Needed)

I have read this statement and have been given the opportunity to make correction thereon. I attest that this statement is true and correct. to the best of my knowledge, and that L nave this statement freely and voluntarily, without coercion or reward.

Signed:

Time: 1600 h Date:

	Permanent Address	
Date of Birth / Age		
SSN	Number of Pages	of Pages
Local address:	If residence in park, employer:	

Statement Form:

flip a black hiles bear to L son a num Luco di ine acress weadow a t. Spare a 0. he ac nor 0 a C in 40 5 G us to ie n 11 SC 6 d th , lee aabe dee De 1000 +C unaven ourvey 5 uese Incic t ho uild libe ollo 00 1530hs aba L 0 The hee £l. up SFa mele 02 d 0

I have read this statement and have been given the opportunity to make correction thereon. I attest that this statement is true and correct, to the best of my knowledge, and that I gave this statement freely and voluntarily, without coercion or reward.

Signed:

16 14 Date: 8

Time: 6 10 Revised 08/12/04 CANY

longhair

C Canon 483600767:



National Park Service U.S. Department of the Interior Ary in Conyon I UG Jonight

Yellowstone National Park PO Box 168 Yellowstone National Park, WY 82190

Statement Form:

in your own words de	<u>scribe the WHO, WHAT, WHEN, WHERE, & HOW.</u>
We went For hiking at	chect 12:30. Met a couple of persons
(Man and Woman) at the	entrance, and somewhat half a mile later
another group of four	people going back. We With hiked For
about three miles,	crossed some bisons and went back.
When going back we	saw that the path was closed, which
wash't we have	when we had arrived.
	with the that all the one
	(Use Reverse Side if Needed)
I have read this statement and have to a statement	
true and correct, to the best of my knowledge,	en the opportunity to make correction thereon. I attest that this statement is , and that I gave this statement freely and voluntarily, without coercion or
reward. Signed:	Date:Date:
SHADED AREA TO BE COMPLETED BY OFFICER	
Nane	
SSN	Number of Pages
Local address:	Page Of Pages
Statemant given to (Banger). The achieves Drive to Chart Hac	Date/Time Date/Time

.



Yellowstone National Park PO Box 168 Yellowstone National Park, WY 82190

1

Ć

Statement Form:

In vour own words describe the WHO, WHAT, WHEN, WHERE, & HOW. We weak for hiking at about 2:30. Mot a couple of people (man and woman) at the ortronce r and somewhy half a mile lova another group of four people going bark. We hiked for about three miles, crossed some bischs and went bark. When going bark, we saw that the path was closed, which wasn't when wo had arrived.
(man and woman) at the ortrance , and Somewhat half a mile laven another group of Four people going back. We hiked for about three miles, crossed some bisons and went back. When going back, we saw that the path was closed, which
another group of four people going back. We hiked for about three miles, crossed some bisons and went back. When going back, we saw that the path was closed, which
about three miles, crossed some bisons and went back. When going back, we saw that the path was closed, which
When going back, we saw that the path was closed, which
and the date the part was closed, which
Washiv when we had arrived -
(Use Reverse Side if Needed)
have read this statement and have been given the opportunity to make correction thereon. I attest that this statement is
rue and correct, to the best of my knowledge, and that I gave this statement freely and voluntarily, without coercion or
reward. Signed: Dete: $26/\delta^3$ /(Time:

eigneu		Date:700/	1 ime:
SHADED AREA TO BE COMPLETED BY OFFICE	R	1	
		n ya manana da da da manana ya manana ya kuta mata na manana kuta mata na kuta na kuta kuta kuta kuta kuta kuta	
Date of Birth (Age		CUN Number/State	
SSN States of the state of the		Number of Pages	of A Pages A
Local address		If residence in park, employer	
Statemant awan to (Planger) Marca and a wan to (Planger)	Date/T	ne 1671 - 616 (1944)	Case Number
n an	anan ka mananiny yanyi sayan kasya tang mananining mananing kasa saya saya ka saya ka		UPDATED 08/15/04 CANYOI





۶ ا

> National Park Service U.S. Department of the Interior

Yellowstone National Park PO Box 168 Yellowstone National Park, WY 82190

Statement Form:

<u>Please state the facts of what happened in your own words (describe the who, what, when, where, & how).</u>

and I On Saturday, August 20, 2011 my sister wite the Mary l'lourtain Trail west to east - startin @ the Nez Perce (Ľ danhiked Inithe @ approx Brook and reaching Alum Trilhe the - was partly surry mil weather agerox. vario breez. throws 90T to Mkry lake_ frequent Dear appeared to Duriae OUL mornia ascent These tracks were of the trail ort Variousivera See છચ the 5(20) Mid an aplence ٢ð tres 000 large OA Indicated ÷ multiple bea Ċ, the Abr Nez trai a <u>lecessarih</u> ot Sam time closer to and tresh d tha Jen Smaller tracks appeared older ٤ Smew ascent travelin No tresh agence alleared east Dear Scort At the we saw S-6 men @ the Patrol har One travel <u>off</u> trai اتحع Jake appearing to 4 da Neadin hiters we QA contered (Use Reverse Side if Needed)

I have read this statement and have been given the opportunity to make corrections thereon. I attest that this statement is true and correct, to the best of my knowledge, and that I gave this statement freely and voluntarily, without coercion or reward.

Signed:		Date: <u>8/30//(</u>	Time:
		Date of Birth / Ace:	
Permanent Address:		Level of didage	
Driver's License Number / State		If residence in park, list employer National Park Se	ruice - OF Maintenance
		Number of Pages Page	of 3 Pages
Investigating Ranger:	Date/T	îme:	Case Number:

Statement Form:

section of the hike we saw no been tracks or the sector Approximately 5-6 (?) miles for the Alum CE. trailhead @ about 1400hs. we saw 3 hikers 1/2 nile to the east of US looking at something below the trail. We were an a kind and we watched through binoculars as the Zwen and I woman welted 10-15 yds, below the trail and examined Something on the ground, We couldn't tell @ that distance what they were bent over and examining. After Sweed minutes, they stowly returned to the trail and began walking east. After a few minutes they passed from sight and we continued walking east. As we approached the site thoughand been examining we saw an old bisch carea where they had been standing - head horne, hide to bones were clearly identifiable. No ment was visible. I scenned the area including the vidge above and sow nothing unused. We did not lave the trail to examine the bison corcass more closely, About 1/4 to 1/2 mile E. we stopped on enother rise above Violet (k. Wi saw the 3 easthound likes most with 2 westband hiters and stop and talk for 4-5 minutes - pointing west up the trail. The groups separated and continued hiting. We did not see the 3 again. The two likes passed by us as we snecked while sitting on the rise / ridge and asked us if we had Seen "the bear" We said "No" but we explained to than about the carcass They indicated they were hoping to see "the bear" After 10 minutes, we began descending to Violet Ct. + Halfway down the slope a mid-sized grizzy (200-250/65) come running out of the deft of Violet CE. to our west and ran up the fan slope angling away from us at a mital distance of 120-140 yds. Helstis running hand with his mosth open and torgoe visible and kept looking back down the slope the way it had come. Its runp was very wet as if it had been lying in the creek. as it crested didn't acknowledge our presence and only slowed been again on at septhe

I have read this statement and have been given the opportunity to make correction thereon. I attest that this statement is true and correct, to the best of my knowledge, and that I gave this statement freely and voluntarily, without coercion or reward.

Statement Form con wed-

.

• *

We speculated as to whether the running bear had been spoked by the two hikers, or if something else - perhaps another bear had been the cause of its flight and obvious agotation.

page 3

We articued hiking leisonely east ward on the trail working the large boson hands and glassing the slopes for other activity we could see the other 2 hills of following us much of the way by about 1/2 knile. At approx. 1730 we reached the Alum CE trailhead. As we prepared to depart, the previously mentioned 2 hikens (a man and a woman) reached the trailhead. They have a sked if they had seen the bean, they responded by Saying they had seen "the cub" but not "the sow." In response to their guery, we said we had seen a lone grizzly which definitely was not acub." They human on to their rehade. At the trailhead we noted a "Bear Frequenting Area - 8/18/2011" sign posted @ the trailhead sign.

.

Shurt hair







S-tay m Canyon I 169-Jonight

Yellowstone National Park PO Box 168 Yellowstone National Park, WY 82190

Statement Form:

In your own words describe the WHO, WHAT, WHEN, WHERE, & HOW.
We head in at 12:30 AM Just when we enforced we came
actors 2 peoples one man grey hair, beand one moman long hair.
Then on the trail (Tselt we came across 4 peoples the latter being
like 100 yords behind the three others. There were in the three one
two men one young black curly hairs, one older grey short hair quite
full I don't remember the womany. The last guy was a young one
I don't really remember how he looks of like we met them tike
one mile after the trail heads Thay were heading out
So wel walked for two or three miles, just encountering bisons
and nothing also special
(Hen Downson Side if Mended)

(Use Reverse Side if Needed)

I have read this statement and have been given the opportunity to make correction thereon. I attest that this statement is true and correct, to the best of my knowledge, and that I gave this statement freely and voluntarily, without coercion or reward.

Signed:	Date:5	3/28/11Time:
SHADED AREA TO BE COM	APLETED BY OFFICER	
Name		
	OLN Number/State	
		Page Although Compages and the
Cocal addres	i i issoence in park e	mployer
Shanenawania	(Facuer)	
-	x/76/11 9:2	2 AIM UPDATED 08/15/04 CANYO



1 1 21

National Park Service U.S. Department of the Interior

Yellowstone National Park PO Box 168 Yellowstone National Park, WY 82190

-

 $\left(\right)$

1

Statement Form:

In your own words describ	e the WHO, WHAT, WHEN, WHERE, & HOW.
We head in at 12:30, J	ast when we entered we going
across 2 peoples one man	arey hering board and unoman long hairs
	e some organs 4 peoples, the lattor
	ind the three others. There ware in the
there ones two men pone young	black curly hair one older gray chart
hair quite tallo I don lit rem	ember the woman. The last guy use
- young spatono. I don't 1	ceally remember how he boked likes
We not them like one mile	ofter the trail head. They were
heading out.	
So use walked for two or t	hope miles, just encountering bisson;
and nothing else special	
(U	se Reverse Side if Needed)
I have read this statement and have been given the true and correct, to the best of my knowledge, and t	opportunity to make correction thereon. I attest that this statement is that I gave this statement freely and voluntarily, without coercion or
reward.	
Signed:	Date: 08/26/17Time:
Name	
Date of Birth // Ac	OLN Number/State
SSN: 114, No. 114	Number of Pages
Local address:	Page of Pages a
Statement given to (Banger)	Date/Time

8/26/11 M27 MM

Ranger Thomas Mazzarisi Report

U.S. DEPARTMENT OF THE INTERIOR

SUPPLEMENTARY CASE/INCIDENT RECORD

ORGANIZATION (PARK) NAME	CASE/INCIDENT NU	MBER
Yellowstone National Park	11-4555	
LOCATION OF INCIDENT	DATE OF INCIDENT	
Mary Mountain Trail	8/26/2011	
NATURE OF INCIDENT		
Unattended Death		
COMPLAINANTS NAME	COMPLAINANTS ADDRESS	

RESULTS OF INVESTIGA				
Vehicle Inventory of V	Vallace'	s J	een	(MI

The inventory of the vehicle took place at the Canyon ambulance bay. Pictures of the vehicle's condition and contents attached to report.

APPROVED BY (SIGNATURE AND DATE

11

Glove Box:

- 1) Brown leather wallet containing items 2-8
- 2) Wallace's Michigan DL
- 3) Emergency contact numbers
- 4) Chase Visa, Shopko Card, Amazon Visa
- 5) VFW card
- 6) Aetna card
- \$13.00 cash
- 8) Yellowstone entrance ticket (collected as evidence)
- 9) Brown leather Case containing items 10-17
- 10) Gas receipts (collected as evidence)
- 11) \$212.00 cash (52 in \$1, 40 in \$5, 80 in \$10, and 40 in \$20)
- 12) Note pad with gas mileage records
- 13) Small memo pad
- 14) Vehicle registration and insurance
- 15) Tobacco pipe
- 16) Small black pocket knife
- 17) Other Misc items

Items 1-7, 9, and 11 were turned over to the coroner, Colette Daigle Berg

Front Passenger Side Floorboard

- 18) 2011 Yellowstone newspaper (collected as evidence)
- 19) Reading glasses and case
- 20) 2 bottles of sunscreen
- 21) Small bottle of germex
- 22) Mini tripod
- 23) National Park Guide Book
- 24) White Pill box with unknown pills and capsules
- 25) Note pad with a hiking checklist
- 26) Red Swiss Army knife
- 27) Small pocket book Krishnamurti
- 28) Custer State Park guide
- 29) Cell Phone manual

Items 24 and 25 turned over to the Coroner, Colette Daigle-Berg)

Center Console

30) Cell Phone and black case turned over to Coroner

- 31) 3 film canisters; one with pennies, one with nickels, and one with dimes
- 32) 7 CD's classical music
- Silver metal thermos
- 34) Red Bandana
- 35) Chapstick

SUBMITTED BY (SIGNATURE AND DATE

Thomas J. Mazzarisi 8/27/2011

U.S. DEPARTMENT OF THE INTERIOR

SUPPLEMENTARY CASE/INCIDENT RECORD

ORGANIZATION (PARK) NAME		CASE/INCIDENT NUMBER
Yellowstone National Park		11-4555
LOCATION OF INCIDENT		DATE OF INCIDENT
Mary Mountain Trail		8/26/2011
NATURE OF INCIDENT		0,20,2011
Unattended Death		
COMPLAINANTS NAME	COMPLAINANTS ADDRESS	
RESULTS OF INVESTIGATION		
Rear Passenger Compartment		
36) Hiking Guide to Yellowstone (collected as evidence)		
37) Book – "Man Swarm"		
38) 9.5 Patagonia trail shoe		
39) 9.5 Patagonia slip on shoes		
40) Large mag-lite flashlight		
41) 3 tarps (2 orange and 1 brown)		
42) Mexican style blanket		
43) Road atlas		
44) Canyon Village Campground Map (collected as evidence)		
45) Campground reservation itinerary (collected as evidence)		
46) 1 large green backpack		
47) 9.5 camo slip on boots		
48) Bushnell binoculars and case		
49) Orange sleeping pad in green stuff sac		
50) 2 brown hiking style hats		
51) Light black sleeping bag and stuff sac		
52) Green Cabelas bivy sac		
53) Natural air purifier		
54) Canvas Bag - "Yellowstone 2007" containing a bag of quarters,	camo flip flops, misc shower items	`
55) Canvas sack with clothes (laundry bag?)		
56) Peanut Butter jar ½ filled with quarters		
57) Canvas sack containing jumper cables		
58) Canvas sack containing flat tire tools		
59) Canvas sack with cleaning supplies	·	
60) Green "wilderness" pack with ropes and tent stakes		
Rear Compartment		
61) Blue 5 gallon water jug		
62) Plastic garbage bag		
63) Empty electrolyte drink container		•
64) Cooler containing bananas, bread, cheese, sausage, peanut butter	r, and a cup	
65) Green sleeping bag in red stuff sack	.,	
66) Blue "Outdoor" bag with clothing		
67) Green Rubbermaid containing the following: Items 68-91		
68) Phone charger		
69) Manila envelope containing various Yellowstone literature inclu	ding: items 70-74 collected as eviden	ce
70) Yellowstone park map with 2009 Yellowstone entry pass		
71) Yellowstone Backcountry Planner newspaper		
72) 2008 Yellowstone Day Trip Planner		
73) 2009 Yellowstone backcountry reservation confirmation late	r	
74) 2009 Yellowstone newspaper		
75) Empty black notebook		
76) Mosquito Netting		
77) Spare batteries		
SUBMITTED BY (SIGNATURE AND DATE)	APPROVED BY (SIGNATURE AND DAT	= ,
Thomas J. Mazzarisi 8/27/2011		; /u
THOMAS V. WALLANSE VIZITZUTT		<u></u>

•

U.S. DEPARTMENT OF THE INTERIOR NATIONAL PARK SERVICE

.

SUPPLEMENTARY CASE/INCIDENT RECORD

ORGA	NIZATION (PARK) NAME	SE/INCIDENT RECO	JRD	CASE/INCI	DENT NUMBER	
Yellowstone National Park			11-4555			
				DATE OF INCIDENT		
Mary Mountain Trail				8/26/2012		
NATU	RE OF INCIDENT			0/20/201	I <u></u>	
Unatt	ended Death					
	LAINANTS NAME	COMPLAINANTS	ADDRESS			
RESULT	S OF INVESTIGATION					
	tzel headlamp					
79) Bo	•					
	e starter kit					
	n glasses					
	ife sharpener vay handheld radio					
84) Ra						
	ad phones			`		
	iletries and first aid kit					
87) Ga	rmin GPS and GPS instruction manual					
	ie mesh bag					
	nisperlite stove instruction manual	1				
	ater purification tablets					
91) Oti	her misc camping gear					
92) Rh	ue Rubbermaid containing; Items 93-102					
	fold up knife					
	oking utensils					
	tting board					
	ilet paper					
	aterproof matches					
	mal mirror					
	ffee mug-silver					
100) 101)	Canteen Towels					
101)	Tupperware					
102)	ruppermute					
103)	Yellow crate containing; items 104-111					
104)	Green stuff sac					
105)	Ball cap					
106)	Rain gear in red stuff sack					
107)	MSR water filter bag					
108) 109)	Insect repellent 2.5 gallon gas jug – empty					
110)	3 red camp fuel bottles					
111)	Green rope					
	1					
1:12)	Second green Rubbermaid containing; items 113-120					
113)	2 boxes of cliff bars					
114)	3 boxes of Zone bars					
115)	1 bag trail mix					
116) 117)	1 bag mints Camping cookware					
118)	Various dehydrated backpacker meals					
119)	Camp stove – whisperlite					
- /						
120)	Second blue Rubbermaid containing various dried food iten	ns				

SUBMITTED BY (SIGNATURE AND DATE)	APPROVED BY (SIGNATURE) AND DATE
Thomas J. Mazzarisi 8/27/2011	6 2 2/6/11

FORM NO. 10-344	C		1
		NT OF THE INTERIOR	.,
		ASE/INCIDENT RECORD	
ORGANIZATION (PARK) NAME			CASE/INCIDENT NUMBER
Yellowstone National Park			11-4555
LOCATION OF INCIDENT			DATE OF INCIDENT
Mary Mountain Trail			8/26/2011
NATURE OF INCIDENT			
Unattended Death COMPLAINANTS NAME		COMPLAINANTS ADDRE	222
COMPERINANTS NAME			
RESULTS OF INVESTIGATION	1000 mmm		
Vehicle Inventory of Wallace's	Jeep (MI		
The inventory of the vehicle took	c place at the Canyon ambulance b	ay. Pictures of the vehicle	's condition and contents attached to report.
Glove Box:	ning items 2-8 COB Eleb >	8/31/4	
 Brown leather wallet contain Wallace's Michigan DL 4 			
 Emergency contact numbers 	; CPB 8/26	1-7 -2	
4) Chase Visa. Shopko Card, A	mazon Visa cog/ \$126		Ed-Er on 8/31/11 h. con
5) VFW card - COB			The DX of DIDINI BY US
6) Aetna card -COB	/	y Also	included wedding Pins.
 \$13.00 cash - CDB Yellowstone entrance ticket 	et (collected as evidence)	in	Fed-Ex on S/31/11 by CBB included wedding Ring Brown leather case
	ing items 10-17 CDB 8/26 *		the second se
10) Gas receipts (collected as e		1 9-	17 ->
	n \$5, 80 in \$10, and 40 in \$20) cr	DB 8/26	Fed-Ex on 8/31/4 1
 Note pad with gas mileage r Small memo pad CPB 		/	200
14) Vehicle registration and insu		/	CPD
15) Tobacco pipe	nance in periore	/	
16) Small black pocket knife		/	
17) Other Misc items			
	ed over to the coroner, Colette D	aigle Berg	
Front Passenger Side Floorboa	ard	1	
18) 2011 Yellowstone newspar			
19) Reading glasses and case	per (concercu as concerce)		19, 24, 25, 26, 27
20) 2 bottles of sunscreen			
21) Small bottle of germex			~
22) Mini tripod			Fed Ex on 8/31/11
23) National Park Guide Book		/	by CPB
	wn pills and capsules CDB 8/2	260 /	by CPD
25) Note pad with a hiking che	ecklist COB 8/26		
26) Red Swiss Army knife		/	
27) Small pocket book - Krishn	amurti	/	
28) Custer State Park guide			
29) Cell Phone manual			
Items 24 and 25 turned over to	o the Coroner, Colette Daigle-Ber	rg)	
Center Console:		. 1 77	
	turned over to Coroner CDB		9
	ennies, one with nickels, and one v	with dimes	Fed Ex on 8/31/11 by CP
32) 7 CD's – classical music			0
33) Silver metal thermos			
34) Red Bandana			
35) Chapstick			
ce) competition			
SUBMITTED BY (SIGNATURE AN	D DATE)	APPROVED BY (SIGNA)	TURE AND DATE

U.S. DEPARTMENT OF THE INTERIOR NATIONAL PARK SERVICE

SUPPLEMENTARY CASE/INCIDENT RECORD

	CASE/INCIDENT NUMBER
	11-4555
	DATE OF INCIDENT
	8/26/2011
COMPLAINANTS ADDRES	SS
	COMPLAINANTS ADDRES

- 36) Hiking Guide to Yellowstone (collected as evidence)
- 37) Book "Man Swarm"
- 38) 9.5 Patagonia trail shoe
- 39) 9.5 Patagonia slip on shoes
- 40) Large mag-lite flashlight
- 41) 3 tarps (2 orange and 1 brown)
- 42) Mexican style blanket
- 43) Road atlas
- 44) Canyon Village Campground Map (collected as evidence)
- 45) Campground reservation itinerary (collected as evidence)
- 46) 1 large green backpack
- 47) 9.5 camo slip on boots
- 48) Bushnell binoculars and case
- 49) Orange sleeping pad in green stuff sac
- 50) 2 brown hiking style hats
- 51) Light black sleeping bag and stuff sac
- 52) Green Cabelas bivy sac
- 53) Natural air purifier
- 54) Canvas Bag "Yellowstone 2007" containing a bag of quarters, camo flip flops, misc shower items
- 55) Canvas sack with clothes (laundry bag?)
- 56) Peanut Butter jar 1/2 filled with quarters
- 57) Canvas sack containing jumper cables
- 58) Canvas sack containing flat tire tools
- 59) Canvas sack with cleaning supplies
- 60) Green "wilderness" pack with ropes and tent stakes

Rear Compartment:

- 61) Blue 5 gallon water jug
- 62) Plastic garbage bag
- 63) Empty electrolyte drink container
- 64) Cooler containing bananas, bread, cheese, sausage, peanut butter, and a cup
- 65) Green sleeping bag in red stuff sack
- 66) Blue "Outdoor" bag with clothing
- 67) Green Rubbermaid containing the following: Items 68-91

(68) Phone charger

69) Manila envelope containing various Yellowstone literature including: items 70-74 collected as evidence

APPROVED BY (SIGNATURE AND DATE

9.17.11

- 70) Yellowstone park map with 2009 Yellowstone entry pass
- 71) Yellowstone Backcountry Planner newspaper
- 72) 2008 Yellowstone Day Trip Planner
- 73) 2009 Yellowstone backcountry reservation confirmation later
- 74) 2009 Yellowstone newspaper
- 75) Empty black notebook
- 76) Mosquito Netting
- 77) Spare batteries

SUBMITTED BY (SIGNATURE AND DATE)

Thomas J. Mazzarisi 8/27/2011

# 48	2,68	
->		-
4	on 8/31/1	1 CDB

2/4

74

U.S. DEPARTMENT OF THE INTERIOR NATIONAL PARK SERVICE

_		LEMENTARY C	ASE/INCIDENT F	RECORD	
ORGAN	IZATION (PARK) NAME				CASE/INCIDENT NUMBER
	stone National Park				11-4555
LOCATI	ON OF INCIDENT				DATE OF INCIDENT
Mary M	Mountain Trail				8/26/2011
NATUR	E OF INCIDENT				
Unatte	ended Death				
COMPL	AINANTS NAME		COMPLAINAN	NTS ADDRESS	
	S OF INVESTIGATION		-		
	zel headlamp				
79) Boo					
	starter kit				
	glasses			FedE	×
	fe sharpener	# 93	27 105	5	on 8/31/4
	ay handheld radio	** 0), C	51,000		DIE OF DIE DI
84) Rad				-> Fred - E by COB	
	id phones letries and first aid kit			0	
	min GPS and GPS instruction manual				
	e mesh bag				
	isperlite stove instruction manual				
	ter purification tablets				
	er misc camping gear				
	in the second				
92) Blu	e Rubbermaid containing; Items 93-102				
93) 5" f	old up knife				
	oking utensils				
	ting board				
	let paper				
	terproof matches				
	nal mirror				
	fee mug-silver				
100) 101)	Canteen Towels				
101)					
102)	Tupperware				
103)	Yellow crate containing; items 104-111				
104)	Green stuff sac				
105)	Ball cap				
106)	Rain gear in red stuff sack				
107)	MSR water filter bag				
108)	Insect repellent				
109)	2.5 gallon gas jug - empty				
110)	3 red camp fuel bottles				
111)	Green rope				
		-			
112)	Second green Rubbermaid containing; item	ns 113-120			
113)	2 boxes of cliff bars				
114)	3 boxes of Zone bars				
115)	1 bag trail mix				
116) 117)	1 bag mints Camping cookware				
118)	Various dehydrated backpacker meals				
119)	Camp stove – whisperlite				
120)	Second blue Rubbermaid containing variou	is dried food it	ems		
	TTED BY (SIGNATURE AND DATE)		APPROVED	BY (SIGNATURE AND I	
These	as J. Mazzarisi 8/27/2011		4	5.11_	9.17.11

PROVED BY (SI	GNATURE AND DA
~	1
anti- 1	/
ann 1	

414

Log Of Items Removed from campsite D82 and placed into victims vehicle at Canyon Maintenance. Items collected 08/27/2011 between 1130-1215 by Mark Plona.

- 01 orange seat cushion
- 02 white, striped chair
- 03 five clothes pins
- 04 45' clothes line
- 06 white rope hammock
- 07 pillow/flowered pillow case
- 08 eddie bauer sleeping bag
- 09 checkered ground bag
- 10 black coleman flashlight
- 11 canvas ground pad
- 12 plastic ground cover

ante. A 9.17.11

National Park Service U.S. Department of the Interior		Yellowstone National Park PO Box 168 Yellowstone National Park, WY 82190
Vehicle Inventory Form:		11-4555
	11398	
Date: 08 / 24 / 2011	Time: A	0:37 hrs
Situation J Abandoned J Stolen J ACHIMANN VEHICLE IDENTIFICATION Color Green Make Jeep License No. VIN DRIVER IDENTIFICATION Name John Lawrence Wallace	Condition Image: Drivable Image: Not Drivable Image: Wrecked Image: Wrecked Image: Stripped Year Yea	Fog lights Y N Bumper (front) OY N Bumper (rear) OY N
Address City <u>Chassell</u> , MI	State MI Z	Engine O N Battery Spare tire N
REGISTERED OWNER Name SAME AS DRIJER Address City LEGAL OWNER	Phone	Condition LF Tire good RF Tire good LR Tire good RR Tire good Spare Tire good
Name Same as Driver	Phone	Wheels / Atte Rust good
Address	State Z	Fenders Good
City Location of Impoundment: Caryon		Hard Grad
VEHICLE RELEASED TO: Name	Date	Upholstery good
Signature		Trunk good
VEHICLE RELEASED BY: Name Signature		Odometer // Reading: sion #
Ranger Executing Form:	Date/Time:	Case Number
Tom Mazzarisi 771	2200 8/2	16/2011 11-4555

.

.

SS-604 5M-2010	VDec	PO Box 11 Gardiner, MT		Hans 9170	
-	MELLOWSTONE PARK SERVICE STATIONS INC.	406-848-7333 www.ypss.co	opt	raung Automotive Service Facil in Yellowstone National Park	ities
Please Print CUSTOMER	· ····································	MART 1	L WEFE	STATION	shi
NAME STREET		ADE A	E 7555	NUMBER	5/
ADDRESS			FINIL #	WRITTEN	
CITY		STATE		CODE WRITTEN BY	
YEAR MAKE	(MODEL)	COLOR L	CENSE, NUMBER/STATE	MILEAGE DATE	2/11
inspection, or delivery at my risk	ONS: I hereby authorize the below An express mechanics lien is ack hage to vehicles or articles left in ve	nowledged on the above vehicle	to secure the amount due for repairs	employees may operate the described vehicle for or services thereto. It is also agreed and understoo	purposes of testing, od that you will not be
AUTHORIZED BY:		shoes in case of me, mer of any			
TOWING - RECOVERY	- EMERGENCY ROAD	SERVICE		LABOR	
Operator	1	INITIAL	DE	SCRIPTION	AMOUNT
Unit #	571		Alt Gun	400 (0) 7:0	21
Dispatch #			hor dell	Player Dulla	3//
Time Out	19:301	am / pm	lett Sind	(N20-00-	
Time In	20.45	am / pm	Alterred 6	Canyon Mainte	uncents
Location of Service	MADY MTN	That / couve	m unlos	adel man	105
Towed To	Caryon Mar	Jan	hest -	Kene w 20.3	2
DESCRIP		MOUNT	MADIRED I	3646 0 00 . 9	5
Towing Hours		.25			
Rate		5.00			
Subtotal Towing		3.2			
Support Vehicle Ho	urs	/		TOTAL LABOR	
Rate				PARTS	
Subtotal Support		PART #	QTY DES	CRIPTION	AMOUNT
Total of Towing& St	upport 12	13.9	GIT DE		AMOONT
5% Dispatch Fee (2		719			
Grand Total of Town	ing/Support	50.99			
ERS/Recovery Hou	rs			γ λ	
Rate			Andrea 1	Istuct	
Subtotal ERS/Red	covery		har for a	1000	
Recovery Equipmer	nt Charge	PY	CFH &	1555	
5% dispatch Fee (2	4/7)	A	SEAF		
ERS/Recovery Tot	al				
Tire Information	-Torqueo	to Specs			
LF Circle where tire was	Tire Size:			TOTAL PARTS	
LR removed from. RR	And an and a second		CASH CREDIT C	HARGE	
	Description:		CASH CARD AC	COUNT LABOR	
QTY./	Description:	AMOUNT			
QTY./ GALLONS	NON-TAXABLE ITEMS	AMOUNT	CREDIT CARD AUTHORIZ	ATION # PARTS	
QTY./ GALLONS STORAGE/	NON-TAXABLE ITEMS	AMOUNT	CREDIT CARD AUTHORIZ	ATION # O PARTS SUBTOTAL	
QTY./ GALLONS STORAGE/ USED TIRE	NON-TAXABLE ITEMS MISC. IS (SOLD AS ISI)	AMOUNT	CREDIT CARD AUTHORIZ	ATION # O PARTS T SUBTOTAL NT A SALES TAX	Acres H
QTY./ GALLONS STORAGE/ USED TIRE FUEL: TYP	NON-TAXABLE ITEMS MISC. S (SOLD AS IS!) E	AMOUNT	CREDIT CARD AUTHORIZ	ATION # O PARTS SUBTOTAL NT A SALES TAX TURE L TOWING/SUPPORT	7.00.M
QTY./ GALLONS STORAGE/ USED TIRE FUEL: TYP SUBLET CH	NON-TAXABLE ITEMS MISC. (SOLD AS ISI) E HARGES W.O. #	AMOUNT	CREDIT CARD AUTHORIZ	ATION # O PARTS SUBTOTAL NT A SALES TAX TURE L TOWING/SUPPORT NON-TAXABLE ITEMS	\$_50,4
QTY./ GALLONS STORAGE/ USED TIRE FUEL: TYP SUBLET CH FREIGHT/T	NON-TAXABLE ITEMS MISC. (SOLD AS ISI) E HARGES W.O. # ELEPHONE CHARGES	AMOUNT	CREDIT CARD AUTHORIZ	ATION # O PARTS SUBTOTAL NT A SALES TAX TURE L TOWING/SUPPORT NON-TAXABLE ITEMS	7 <u>50,4</u>
QTY./ GALLONS STORAGE/ USED TIRE FUEL: TYP SUBLET CH FREIGHT/T	NON-TAXABLE ITEMS MISC. (SOLD AS ISI) E HARGES W.O. #		CREDIT CARD AUTHORIZ	ATION # O PARTS SUBTOTAL NT A SALES TAX TURE L TOWING/SUPPORT NON-TAXABLE ITEMS TOTAL	7.00.4 Juli

Ranger Jenny Blake Report

T

UNITED STATES DEPARTMENT OF THE INTERIOR NATIONAL PARK SERVICE SUPPLEMENTAL CASE/INCIDENT RECORD

ORGANIZATIONAL (PARK) NAME	CASE INCIDENT NUMBER		
Yellowstone National Park	11-4555		
LOCATION OF INCIDENT	DATE OF INCIDENT		
Mary Mountain Trail	8/26/11		
NATURE OF INCIDENT			
Fatality Investigation			
COMPLAINANT'S NAME	COMPLAINANT'S ADDRESS		
Summary: On August 26, 2011, I was stationed at the Old Faithful side of the Mary Mountain trailhead to interview hikers as they returned to the trailhead. I interviewed two individuals and cleared the trailhead at approximately 2030 hours. Additionally, I took photos of the trailhead information board, and then collected the "You are Entering Bear Country" sign as evidence. Narrative: At approximately 1545 hours, Old Faithful District Ranger Colleen Rawlings informed me that a fatality had occurred on the Canyon district side of the Mary Mountain trail. She instructed me to station at the trailhead and interview hikers at they returned. I was further informed that there were two vehicles currently at the trailhead. One vehicle was reported to be a gray Subaru Forester with a station of the trailhead at the trailhead parking lot. Upon my arrival I observed that the gray Subaru had left. At approximately 1715 hours, I observed one middle aged man and woman with fly rods waking towards the trailhead. I contacted stated that they had started their hike at approximately 1200 hours. He informed me that their itinerary included a half day of fishing along Nez Perce Creek. He further informed me that they did			

itinerary included a half day of fishing along Nez Perce Creek. He further informed me that they did not exceed 2 miles in distance from the trailhead. **Security** also informed me that they left the main trail at first sight of the creek and continued their walk along the shoreline for the duration of their hike in.

The stated that they observed a two week old bison carcass along the shoreline. They further stated that the carcass was scattered and did not have an odor. They reported the location to be directly west of the bridge. They added that they did not see any recent bear activity around the carcass or along the trail on their way back.

further informed me that they had been hiking in Yellowstone National Park for approximately 14 years and were familiar with recognizing bear scat, tree markings made by claws, and tracks. He lastly informed me that they did not observe any ravens or vultures in the area.

· · · · · · · · · · · · · · · · · · ·		
SUBMITTED BY (SIGNATURE AND DATE)	APPROVED BY (SIGNATURE AND DATE)	
J. Blake #2929, 8/2	/26/11 Tim Townsend #2303 8/30/11	
All		
into	Tim Toursel	

ORGANIZATIONAL (PARK) NAME	CASE INCIDENT NUMBER
Yellowstone National Park	11-4555
LOCATION OF INCIDENT	DATE OF INCIDENT
Mary Mountain Trail	8/26/11
NATURE OF INCIDENT	•
Fatality Investigation	
COMPLAINANT'S NAME COMPLAINANT'S ADDRESS	

informed me that upon their arrival to the trailhead they observed a white SUV that belonged to a man and woman in their 60's. They also observed a silver station wagon that belonged to a man and woman of an unknown age. She described the later couple as having been dressed for hiking including hiking poles. **Second** also informed me that she observed a middle aged man on the trail dressed in a Bermuda shirt and white shorts.

Contact Information:

SUBMITTED BY (SIGNATURE AND DATE) 8/26/11 J. Blake #2929

APPROVED BY (SIGNATURE AND DATE) Tim Townsend #2303 8/30/11

Ranger Mark Plona Report

Date/Time: August 26, 2011 1340 hours
Location: Canyon District Backcountry Office
Person Interviewed:
D.O.B.:
Address:
Telephone:
Present For Interview: Mark Plona

On August 26, 2011 at 1340 hours I Interviewed at the Canyon Backcountry Office regarding the discovery of a deceased individual she had observed while hiking on the Mary Mountain trail. Completed a Statement Form before the interview. She voluntarily agreed to participate in the interview.

arrived at Yellowstone with her father on Sunday August 20 and reserved a campsite at Canyon campground site L255, leaving on August 27. **Sector** spent the time in the park hiking many trials including Lamar Valley, Mary Mountain, cache creek, Pelican Valley. She hiked Mary Mountain trail on Sunday with the goal of reaching Mary Mountain Lake. Due to a late start she only hiked in 4-5 miles before returning to the Canyon trailhead.

On August 26 and her father arrived at the Mary Mountain Trailhead about 0730 hours. The goal was to hike to the Mary Mountain Lake. She could not recall of any vehicles parked at the trailhead but stated several vehicles were parked watching nearby bison.

stated they had hiked about 6-7 miles on the trail and about 1030 she was a short distance in front of her father. She saw some birds circling in the air and then some pink liquid and a backpack. As she walked closer to the objects she observed what she believed was a deceased individual. She saw both legs below the knees, boots, and a portion of one arm. The rest of the body was covered with dirt. She believed, from the size of the boots, the individual was a male.

as they believed a bear was in the area.

hiked back towards the trailhead. About 10 minutes from the trailhead she met two males individuals who she described as French, mid 20's in age. The two were advised a body was far down the trail. The two males stated they were only hiking a short distance and continued west on the trail.

arrived at the trailhead and observed three vehicles. They were described as a rental camper, a small red car, and a green SUV.

was fairly certain she had observed a deceased body on the trail. She wondered if perhaps it was a hoax. She has not previously seen a deceased body before other than at funerals.

After arriving at the trailhead and her father drove to the Canyon backcountry Office and reported the incident.

had taken about 31 pictures along the trail, although none of the deceased individual. Copies of photographs were placed in the case folder.

nor Plan 8/20/11

Mark Plona

Date/Time:	August 26, 2011 1410 hou	irs
Location:	Canyon District Backcount	ry Office
Person Interv	viewed:	
D.O.B.		
Address		
Telephone:		
Present For I	nterview: M	ark Plona

On August 26, 2011 at 1410 hours I interviewed and the canyon Backcountry Office regarding the discovery of a deceased individual he had observed while hiking on the Mary Mountain trail. Completed a Statement Form before the interview. He voluntarily agreed to participate in the interview.

is a retired Fisheries professor from **Example**. He is a lifelong hunter with trips to Alaska, Wyoming, Montana, including a successful bear hunt.

arrived at Yellowstone with his daughter on Sunday August 20 and reserved a campsite at Canyon Campground site L255, leaving on August 27.

On August 26 and his daughter planned to hike from Mary Mountain Trailhead to Mary Mountain Lake. They arrived at the trailhead at about 0730 hours.

At about 1030, six or seven miles into the hike, **and a** was following behind his daughter **and a** came running back to **and a** and said she found a body. They both approached the body. **Construct** observed two legs below the knees and boots. The rest of the body was covered with dirt/debris. **Construct** observed an orange daypack and container with reddish fluid near the body. **Construct** observed the body.

He believed, from his past hunting experience, a bear was feeding on the body and had covered the remains with dirt. He feared for his safety and immediately left the area.

While hiking back to the trailhead, about 3-4 miles from the trailhead, **see and see and 1** female individual. He observed the individuals from several hundred yards with binoculars. The individuals were naked and "having a good time". **See and time** did not make contact with the group.

About 10 minutes from the trailhead contacted two French males. He advised the two they had found a body far down the trail. The two males said they were only hiking a short distance and continued west on the trail.

stated when they arrived at the trailhead they were three other vehicles. They were described as a rental RV, white sedan, and green jeep.

and his daughter drove to canyon District backcountry office to report the incident.

mal Plon 8/27/11

Mark Plona

Ranger Dennis Lojko Report

U.S. DEPARTMENT OF THE INTERIOR (

ORGANIZATION (PARK) NAME	CASE/INCIDENT NUMBER
Yellowstone National Park	11-4555
LOCATION OF INCIDENT	DATE OF INCIDENT
Mary Mountain Trail- Hayden Valley- Canyon	08/26/2011
NATURE OF INCIDENT	
Bear Incident- Human Death	
COMPLAINANTS NAME	COMPLAINANTS ADDRESS
Wallace, John	
RESULTS OF INVESTIGATION	

MEMORADUM OF INTERVEIW

The following individuals were interviewed pertaining to John WALLACE at Canyon Campground.



On August 29, I interviewed Canyon Campground Host and Canyon Campground. He was the camp host working D-loop the evening of August 24th. The remembers a green Jeep at campsite D-82 on the night of August 24th. He remembered the campsite was clean and organized. He was the camp host did not have any contact with WALLACE that night.

On August 31, 2011 at approximately 1430 hours I interviewed at the Canyon Campground manager's office. Was working at the campground front desk checking campers in on August 24, 2011. I showed a driver's license picture. She recognized the person as John Wallace and she stated that she had checked him into the campground on the morning of August 24. She told me that when she started to read the list of food storage regulations, WALLACE told her he was "a grizzly bear expert". She said "fine then you can critique my bear speech". She continued and finished the list. WALLACE took the campground map and food storage regulation information and left the front desk.

Attached is written statement.

End of Report

SUBMITTED BY (SIGNATURE AND DATE) J. Dennis Lojko #142 09/04/2011

GNATURE AND DATE

Ranger Jon Murray Report

FORM 10-344

UNITED STATES DEPARTMENT OF THE INTERIOR NATIONAL PARK SERVICE SUPPLEMENTAL CASE/INCIDENT RECORD

ORGANIZATIONAL (PARK) NAME	CASE INCIDENT NUMBER
Yellowstone National Park	11-4555
LOCATION OF INCIDENT	DATE OF INCIDENT
Mary Mountain Trailhead	08/26/2011
NATURE OF INCIDENT Hiker fatality	
COMPLAINANT'S NAME	COMPLAINANT'S ADDRESS

On Friday, August 26, 2011, at about 2:30pm, I was requested to head to Canyon with Ranger Caitlyn Schauer to assist with a search/recovery of a reported body on the Mary Mountain Trail. I met with Ranger Mark Plona at the Canyon Backcountry Office. Our first task was to check campsites E95 and D82. No one was at either site. We acquired camper information from the campground registration office and returned to the Canyon Ranger Station where command had been set up.

My next task was to head to the Canyon side of the Mary Mountain Trail to relieve Ranger Nick Derene and to interview anyone coming in from the trail. (Estimated time of arrival: 4:00-5:00pm) Upon arrival, Ranger Derene had witness statements from nearly all the people at the trailhead (the final one was just finishing their statement). I assisted with the property receipts for collected cameras and memory cards and sent Ranger Derene back to command with the property and statements.

I had Ranger Brian Speeg head south to the next pullout to insure that no one was entering or exiting the trail. I also had Ranger Speeg confirm that all vehicles in the next two pullouts had all their occupants accounted for. All vehicles and occupants were accounted for except for the green Jeep Cherokee parked at the trailhead parking pullout.

Rangers Kevin Dillon and Mitch Renteria arrived to assist with traffic and to post closure signs at these pullouts and the trailhead.

Rangers Katie Trewick and Tom Mazzarizi arrived to gain entry to the green Jeep Cherokee and stayed with the vehicle until the wrecker arrived. At this point, they then followed the vehicle north with the wrecker.

Special Agent Dan Kirshner arrived and stayed briefly about this same time.

I cleared the trailhead pullout at about 9:00pm. At no time during my time there did I observe any individuals entering or exiting the Mary Mountain Trail area.

SUBMITTEE	D BY (SIGNATURE AND DATE)
J. Murray	#2665

APPROVED BY (SIGNATURE AND DATE) 9/24/11

ISB REPORT



United States Department of the Interior National Park Service Investigative Services Branch



Investigative Activity Report

Case Title: John L. Wallace—Fatality Investigation		er: ISB-IM-11-0319 ber: YELL-11-4555	
Location: Mary Mountain Trail;	Case Status:	Report Date: 09/19/2011	Report Number:
Yellowstone National Park, WY	Closed		Photo Log

Report Subject:

Case Photograph Inventory: Photographs of Scene of Bear Attack and Fatality, 08/26/2011

Camera	a:	Nikon D 50 #3353216; AF-S Nikon 55-200 Lens	
DATE	of Photos:	08/26/2011	
TIME	of Photos:	1803-1917	
LOCA'	TION of Photos:	Mary Mountain Trail	
#	Image # or ID:	Description of Photo Subject:	
1.	DSC 0001	Victim—overview south to north (N44 37.435 W110 35.345)	
2.	DSC 0002	Victim –overview east to west	
. 3.	DSC 0003	Victim—overview north to south	
4.	DSC 0004	Victim -overview west to east	
5.	DSC_0005	Victim—Reference Number-1	
6.	DSC_0006	Hat and Handkerchief; Reference Number-2; Evidence Item#5 (N44 37.434 W110 35.349)	
7.	DSC 0007	Scat; Reference Number-3; Evidence Item #1 (N44 37.434 W110 35.348)	
8.	DSC 0008	Scat; Reference Number-4; Evidence Item#2 (N44 37.434 W110 35.350)	
9.	DSC 0009	Scat; Reference Number-5; Evidence Item#3 (N44 37.433 W110 35.347)	
10.	DSC 0010	Bear track on trail; Reference Number-6 (N44 37.433 W110 35.347)	
11.	DSC 0011	Boot track on trail; Reference Number-7 (N44 37.428 W110 35.347)	
12.	DSC_0012	Scat; Reference Number-8; Evidence Item#4 (N44 37.436 W110 35.346)	
13.	DSC_0013	Victim's Boot tread pattern; Reference Number-9	
14.	DSC_0014	Cloth and presumed blood marking on ground; Reference Number-10; Evidence Item#6 (N44 37.433 W110 35.354)	
15.	DSC 0015	Whistle, Reference Number-11 (N44 37.433 W110 35.353)	
16.	DSC 0016	Apex of vegetation damage-trail or drag (N44 37.433 W110 35.358)	
17.	DSC 0017	Apex of vegetation damage-trail or drag (N44 37.433 W110 35.358)	
18.	DSC_0018	Print closest to Victim; Presumed RP foot print; Reference Number-12 (N44 37.438 W110 35.347)	
19.	DSC 0019	Scat; Reference Number-13; Evidence Item #8 (N44 37.447 W110 35.344)	
20.	DSC 0020	Victim-head to abdomen; view is south to north	

Reporting Official/Title SA Justin Ivary	Signature	Date 09/20/2011
Approving Official/Title	Signature	Date 9/20/11
ASAC Les Seago	Other: Other:	1/20/1/

This report is the property of the National Park Service and is loaned to your agency. It and its contents may not be reproduced without written permission. This report is FOR OFFICIAL USE ONLY. Public availability is to be determined under Title 5, USC section 552.



ISB Case Number: ISB-IM-11-0319 Park Case Number: YEL-11-4555


		Park Case Number: YEL-11-4555
21.	DSC_0021	Victim—abdomen; view is south to north
22.	DSC_0022	Victim—abdomen to feet; view is south to north
23.	DSC 0023	Victim—head to chest area; view is north to south
24.	DSC_0024	Victim—head to abdomen; view is north to south
25.	DSC_0025	Victim—abdomen to feet; view is north to south
26.	DSC_0026	Victim—head to feet; view is west to east
27.	DSC_0027	Victim—feet to head; view is east to west
28.	DSC_0028	Backpack
29.	DSC_0029	Jacket
30.	DSC_0030	Victim's face
31.	DSC_0031	Victim's face
32.	DSC_0032	Plastic bag containing food items
33.	DSC_0033	Victim's shirt
34.	DSC_0034	Key; Evidence Item#9
35.	DSC_0035	Camera; Evidence Item#10
36.	DSC_0036	Victim's right arm
37.	DSC_0037	Victim's right leg
38.	DSC_0038	Energy bar and packaging wrapper
39.	DSC_0039	Victim—head to toe; view is north to south
40.	DSC_0040	Victim—back; view is south to north

ATTACHMENT(s): 1. Photo Log displaying photos listed above


END.

FOR OFFICIAL USE ONLY


Reporting Agent -/-



SUBMITTED BY (SIGNATURE AND DATE)	APPROVED BY (SIGNATURE AND DATE)
S/A Justin Ivary	ASAC Les Seago



SUBMITTED BY (SIGNATURE AND DATE)	APPROVED BY (SIGNATURE AND DATE) ASAC Les Seago	
- And	i i i i i i i i i i i i i i i i i i i	



SUBMITTED BY (SIGNATURE AND DATE) S/A Justin Ivary	APPROVED BY (SIGNATURE AND DATE) ASAC Les Scago	
700		

SUBJECTS NAME: Wallace, John L.	John L. Wallace Fatality	CASE NUMBER: ISB-IM-11-0319
PHOTOS TAKEN BY: S/A J. Ivary	Fatality Scene Photographs 08/26/2011	DATE OF PHOTO: 08/26/2011
	COPY	
	9	
РНОТО #13		РНОТО #14
11		

SUBMITTED BY (SIGNATURE AND DATE) S/A Justin Ivary	APPROVED BY (SIGNATURE AND DATE) ASAC Les Scago	
Sand		

John L. Wallace Fatality	CASE NUMBER: ISB-IM-11-031
Fatality Scene Photographs 08/26/20	11 DATE OF PHOTO: 08/26/2011
COPY	
	РНОТО #18
	РНОТО #20


SUBMITTED BY (SIGNATURE AND DATE) S/A Justin Ivary	APPROVED BY (SIGNATURE AND DATE) ASAC Les Seago	

UBJECTS NAME: Vallace, John L.	John L. Wallace Fatality	CASE NUMBER:	ISB-IM-11-0319
PHOTOS TAKEN BY: S/A J. Ivary	Fatality Scene Photographs 08/26/2011	DATE OF PHOTO:	08/26/2011
РНОТО #21		PHOTO #22	
РНОТО #23		РНОТО #24	

SUBMITTED BY (SIGNATURE AND DATE)	APPROVED BY (SIGNATURE AND DATE)
S/A Justin Ivary	ASAC Les Seago

UBJECTS NAME: Vallace, John L.	John L. Wallace Fatality	CASE NUMBER: ISB-IM-11-0319
HOTOS TAKEN BY: S/A J. Ivary	Fatality Scene Photographs 08/26/2011	DATE OF PHOTO: 08/26/2011
РНОТО #25		РНОТО #26
РНОТО #27		РНОТО #28


SUBMITTED BY (SIGNATURE AND DATE)	APPROVED BY (SIGNATURE AND DATE)
S/A Justin Ivary	ASAC Les Seago



SUBMITTED BY (SIGNATURE AND DATE)	APPROVED BY (SIGNATURE AND DATE)
S/A Justin Ivary	ASAC Les Seago

SUBJECTS NAME: Wallace, John L.	John L. Wallace Fatality	CASE NUMBER: ISB-IM-11-03
PHOTOS TAKEN BY: S/A J. Ivary	Fatality Scene Photographs 08/26/2011	DATE OF PHOTO: 08/26/2011
РНОТО #33		РНОТО #34
<image/> <image/>		РНОТО #36

SUBMITTED BY (SIGNATURE AND DATE)	APPROVED BY (SIGNATURE AND DATE)
S/A Justin Ivary	ASAC Les Seago



SUBMITTED BY (SIGNATURE AND DATE)	APPROVED BY (SIGNATURE AND DATE)
S/A Justin Ivary	ASAC Les Seago

SUBJECTS NAME: John L. Wallace			CASE NUMBER:	11-4555
PHOTOS TAKEN BY: C. Daig	le-Berg	Wallace Photos—Canyon Amb. Bay	DATE OF PHOTO:	8/26/2011

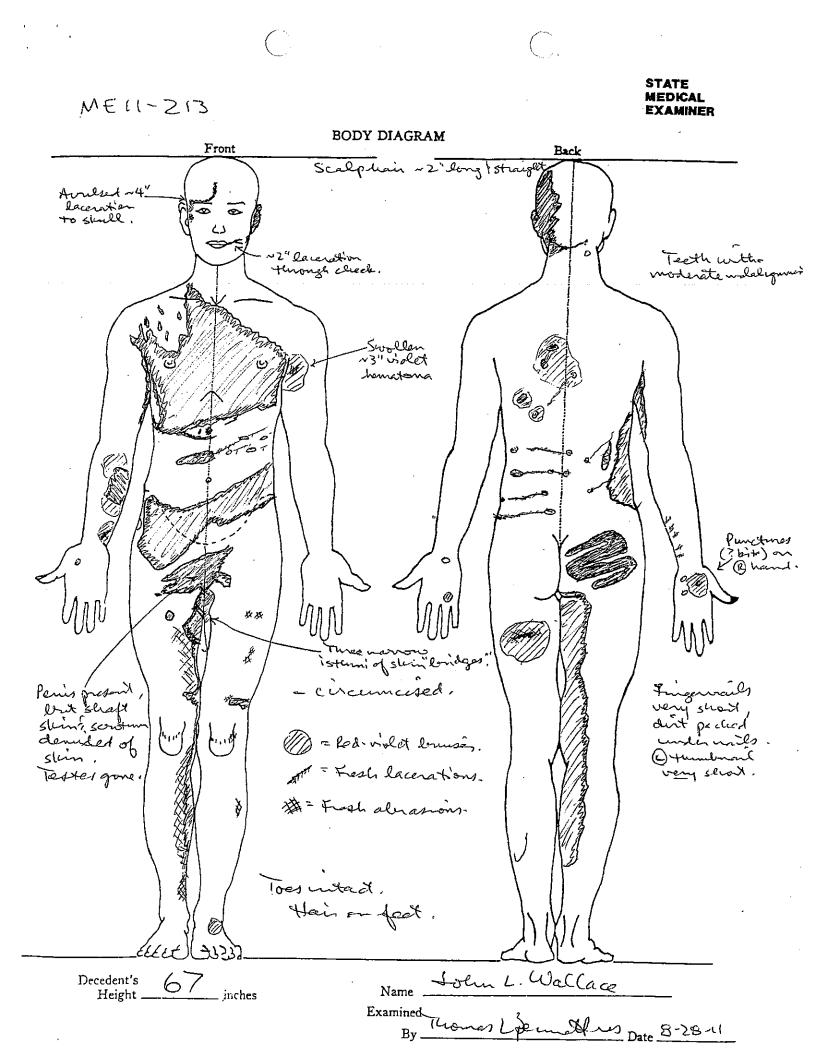
C

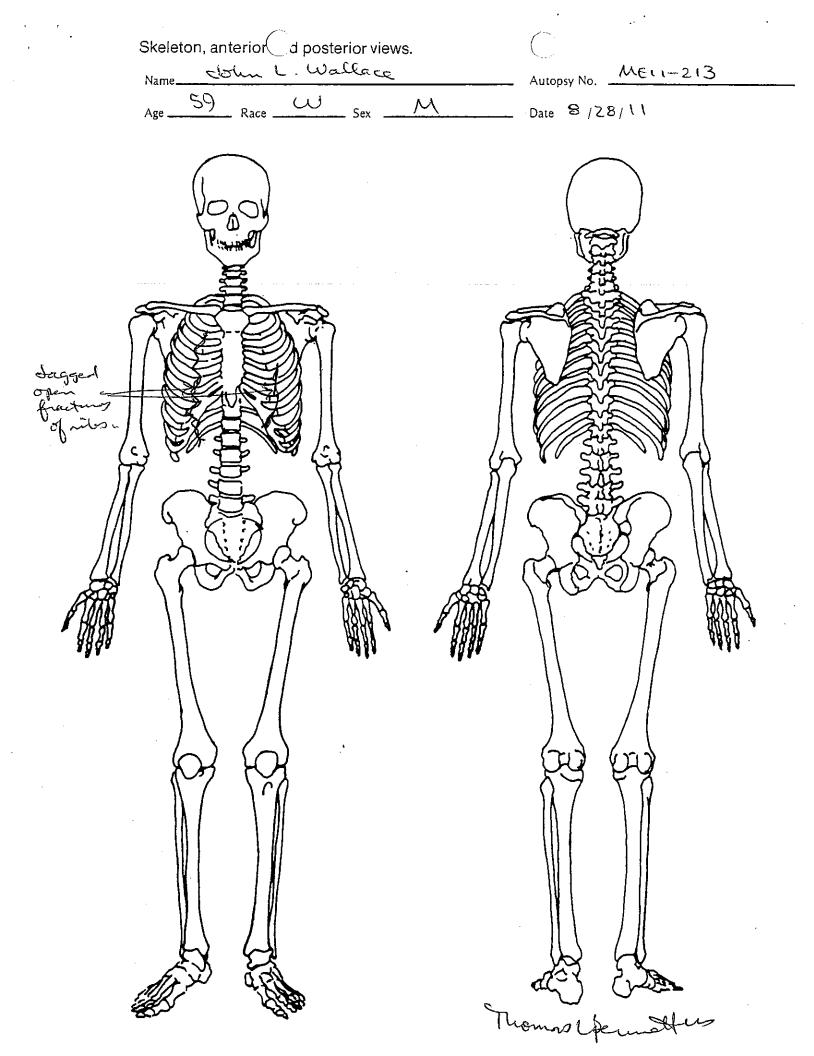


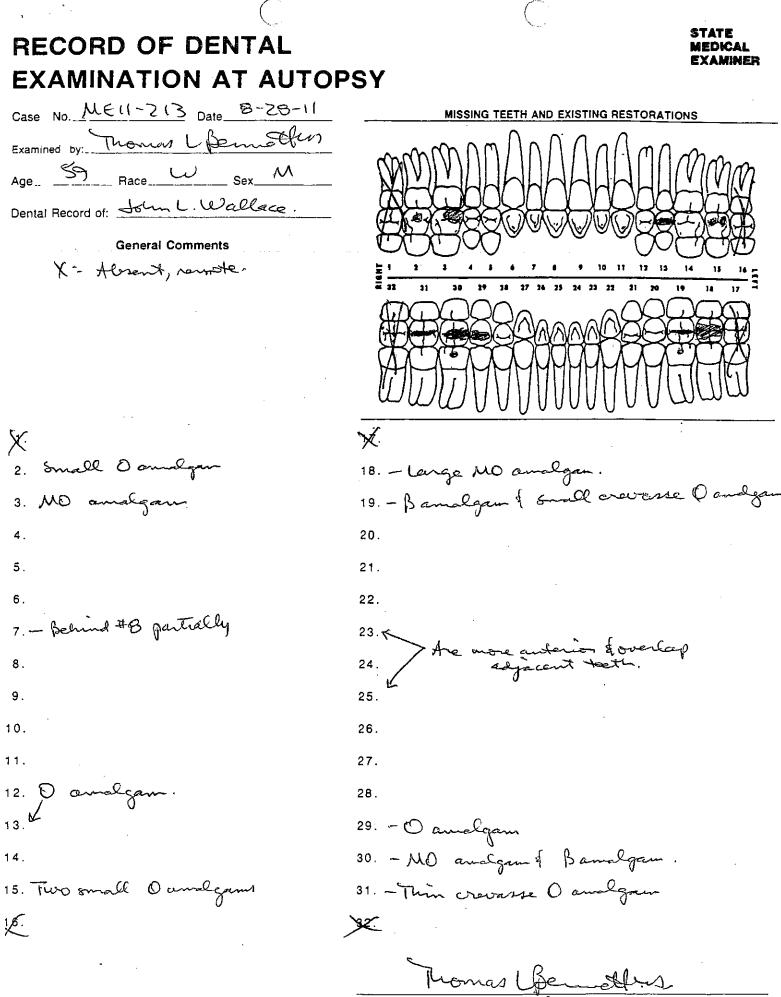
SUBMITTED BY (SIGNATURE AND DATE) Colette Daigle-Berg #1259 10/16/2011	APPROVED BY (SIGNA	TURE AND DATE)	10/17/11
	Page 1 of 2		8//

SUBJECTS NAME: John L. Wallace		CASE NUMBER:	11-4555
PHOTOS TAKEN BY: C. Daigle-Ber	Wallace Photos-Canyon Amb. Bay	DATE OF PHOTO:	8/26/2011









RECEIPT FOR PROPECTY, PERSONAL EFFECTS, CONTROL OR MONEY FOUND WITH OR UPON THE DECEDENT	State Medical Examiner's Office
Name of individual: John L. Wallace Age/	Sex: <u>59 w</u> B7
Address: <u>Vallow stone</u> Park. Da	te: 8-28-1(
List of person's CLOTHING: () Clothed () Unclothed () brown T-Sturt-("Feduce Your."), -Tom, u 2) Light brown cango - Style long pants -"Ca 3) Dark leather bect. (3) Dark leather bect. (4) Write E blue fred pland bopen shalts - Stafford (5) Dark sochs. (6) Anble - high Deather Daced Liking boots (Vasquey) (1) (1) MONEY: (List the number of each denomination) \$ 50 Y \$ 5 Y Coins: \$1.00 - 50	34.
\$ 20 \$ 1 25	.01
TOTAL AMOUNT \$	None
JEWELRY: (Item, color, brand (if possible), etc.) (1) Timer Canval-band and	ing were any Quint
· · · · · · · · · · · · · · · · · · ·	<u> </u>
OTHER: (1) Orange back pack (open) (2) from denin long-slaced shirt (3) Grean rain-style jacket (4) Clean Nalgane hottle ~2/3 fiel of clean rad few (5) "Earl of Sandwich - 100% whole whent" beg one a small "T	under and " Contrine with
Recipient: Capacity or Relationship	·
Release of personal effects authorized by: Thomas L Bernother	
Witnessed: Date: Date:	.8 -11

.

SUBJECTS NAME: John L. Wallace	Supplemental Case Incident Record—Photo Log	CASE NUMBER:	11-4555
PHOTOS TAKEN	Wallace Autopsy Photos	DATE OF	8/28/2011
BY:C. Daigle-Berg	Mary Mountain Bear Fatality	PHOTO:	



SUBMITTED BY (SIGNATURE AND DATE) Colette Daigle-Berg #1259 10/16/2011	APPROVED BY (SIGNATURE AND DATE)
Couto Daveto Ber	Nich Jerrin (0/17/11
0 0	Y Y Y

SUBJECTS NAME: John L. Wallace	Supplemental Case Incident Record—Photo Log	CASE NUMBER: 11-4555
PHOTOS TAKEN BY:C. Daigle-Berg	Wallace Autopsy Photos Mary Mountain Bear Fatality	DATE OF PHOTO: 8/28/2011
<image/> <section-header></section-header>	PH	OTO #6 of 28
DESCRIPTION: Canine teeth punctures in	shirt DESCRIPTION: Canine tee	th punctures in abdominal skin
PHOTO #7 of 28	PH	OTO #8 of 28

SUBMITTED BY (SIGNATURE AND DATE) Colette Daigle-Berg #1259 10/16/2011 Collete Daigle-Berg #1259 10/16/2011 Collete Daigle-Berg #1259 10/16/2011 Nick Heersing 10/17/11

SUBJECTS NAME: John L. Wallace	Supplemental Case Incident Record—Photo Log	CASE NUMBER:	11-4555
PHOTOS TAKEN BY:C. Daigle-Berg	Wallace Autopsy Photos Mary Mountain Bear Fatality	DATE OF PHOTO:	8/28/2011
Y:C. Daigie-Berg	Mary Mountain Bear Fatality	РНОТО:	0/20/2023

 PHOTO #9 of 28
 PHOTO #10 of 28

DESCRIPTION: Vasque hiking boots

DESCRIPTION: Plaid boxer shorts



PHOTO #11 of 28

DESCRIPTION: Partially eaten Zone bar



PHOTO #12 of 28


DESCRIPTION: Orange Kelty daypack and contents

SUBMITTED BY (SIGNATURE AND DATE) Colette Daigle-Berg #1259 10/16/2011 Colette Daugte Ber

APPROVED BY (SIGNATURE/AND DATE)

1

SUBJECTS NAME: John L. Wallace	Supplemental Case Incident Record—Photo Log	CASE NUMBER:	11-4555
PHOTOS TAKEN	Wallace Autopsy Photos	DATE OF	8/28/2011
BY:C. Daigle-Berg	Mary Mountain Bear Fatality	PHOTO:	




SUBMITTED BY (SIGNATURE AND DATE) Colette Daigle-Berg #1259 10/16/2011	APPROVED BY (SIGNATURE AND DATE)
Colutte Darote Bea	Nich terring 10/17/11
8 8	V YII

SUBJECTS NAME:	John L. Wallace	Supplemental Case Incident Record—Photo Log	CASE NUMBER:	11-4555
PHOTOS TAKEN BY:C. Daigle-Berg		Wallace Autopsy Photos Mary Mountain Bear Fatality	DATE OF PHOTO:	8/28/2011



SUBMITTED BY (SIGNATURE AND DATE) Colette Daigle-Berg #1259 10/16/2011 COULLE Daugut Ber	APPROVED BY (SIGNATURE AND DATE) Nich Herring 10/17/11
0 8	f f f

SUBJECTS NAME: John L. Wallace	Supplemental Case Incident Record—Photo Log	CASE NUMBER:	11-4555
PHOTOS TAKEN	Wallace Autopsy Photos	DATE OF	8/28/2011
BY:C. Daigle-Berg	Mary Mountain Bear Fatality	PHOTO:	



SUBMITTED BY (SIGNATURE AND DATE) Colette Daigle-Berg #1259 10/16/2011 Collette Daugle Bg APPROVED BY (SIGNATURE AND DATE) Nich Hemim 10/17/11

UBJECTS NAME: John L. Wallace	Supplemental Case Incident Record—Photo Log Wallace Autopsy Photos Mary Mountain Bear Fatality		CASE NUMBER: 1	1-4555
HOTOS TAKEN Y:C. Daigle-Berg			DATE OF PHOTO:	8/28/2011
PHOTO #25 of 28 DESCRIPTION: ~6cm upper canine teeth pun	acture wound	PHC DESCRIPTION: ~6 cm canit	OTO #26 of 28 ne teeth puncture wound	
PHOTO #27 of 28 DESCRIPTION: Dissected heart showing min in coronary artery	imal plaque build-up	PHC DESCRIPTION: Distinctive malocclusion	TO #28 of 28 row of bottom teeth show	ving

SUBMITTED BY (SIGNATURE AND DATE) Colette Daigle-Berg #1259 10/16/2011 Colette Daigle Beg Nick Henry 10/17/11

Ranger Colette Daigle-Berg Report

ORGANIZATIONAL (PARK) NAME		CASE INCIDENT NUMBER
Yellowstone National Park		11-4555
LOCATION OF INCIDENT		DATE OF INCIDENT
Mary Mountain TrailYellowstone National Park		08/26/2011
NATURE OF INCIDENT		
Coroner's Report—Bear-Related Fata	lity	
COMPLAINANT'S NAME	COMPLAINA	NT'S ADDRESS
Wallace, John Lawrence		
DOB: 05/24/1952	Chassell, M	Michigan

Summary of Incident:

At approximately 1330 hours on August 26, 2011, park visitors advised Canyon Rangers that they had discovered the remains of a human body while hiking on the Mary Mountain Trail in Yellowstone National Park. Park rangers were helicoptered to the scene and located the body of John Lawrence Wallace at approximately 1805 hours. Wallace had been partially consumed by a bear or bears. A forensic autopsy revealed that Wallace had died as a result of a bear attack. Cause of death was recorded as exsanguination, due to multi-system trauma, as a result of an attack by a bear. The manner of death was recorded as "accidental". A death certificate for John Lawrence Wallace, DOB 5/24/1952, was issued by the State of Wyoming.

Scene Investigation: (Reference Case Incident by Ranger Dave Page)

Park Rangers Dave Page, Kyle McDowell and Matt Vandzura, Special Agent Justin Ivary and Yellowstone Bear Biologist Kerry Gunther investigated the scene of the fatality on 08/26/2011. Location of the fatality was reported to be along the Mary Mountain Trail in the backcountry of Yellowstone National Park, southwest of Canyon Junction at map coordinates N 44'37.43, W 110'35.30. (Map datum: NAD 83)

The investigation team assessed and photographed the immediate scene, collected personal effects and clothing of the victim scattered at the scene and packaged the remains in a body bag. Members also collected a soil sample from under the body. The team reported finding the body partially consumed and partially covered with soil as if cached by a bear. Personal effects at the scene made it appear as if the victim been had stopped for a food and water break when the attack occurred. Some of the personal effects collected at the scene by the investigation team, including the victim's camera and a lanyard-less whistle, were retained as evidence. The body and remaining effects were flown to the Canyon ranger horse corral helispot. I met the ship at the helispot and transported the body to the Canyon emergency services building.

Identification of Body:

An orange Kelty daypack containing several personal items was found at the scene in proximity to the body. The daypack contained an ignition/door key found to fit an unattended dark green Jeep Cherokee found at the Mary Mountain Trailhead on the Canvon to Fishing Bridge Road. This vehicle, Michigan and the Was registered to John Lawrence Wallace of the test of test of

1/9

SUBMITTED BY (SIGNATURE AND DATE)	APPROVED BY (SIGNATURE AND DATE)
YNP Deputy CoronerColette Daigle-Berg 10/16/2011	at the later
Atto Micho Deur	11 11 TLODAN 10/17/11
Cant winge prof	1 1 March 1 March 1 March 1
0 0	8 / /

CASE INCIDENT NUMBER	
11-4555	
DATE OF INCIDENT	
08/26/2011	
у	
COMPLAINANT'S ADDRESS	
Chassell, Michigan	
	11-4555 DATE OF INCIDENT 08/26/2011

Identification of Body continued:

A wallet containing a Michigan driver's license issued to John Lawrence Wallace of Chassell Michigan was found in the vehicle. The driver's license listed Wallace's height as 5'9", weight as 150#, and eye color as brown. These descriptors matched those characteristics of the victim. Several other pieces of identification issued to John Wallace, including credit cards, were found in the wallet.

The victim was a white male, brown eyes, graying hair, approximately 5'8" to 5'10 tall. The victim appeared to be between 55 and 65 years of age. A large driver's license photograph of John Wallace was obtained from Michigan State authorities. The photo of John Wallace was compared with the victim. The victim had a distinctive appearing nose and hairline that matched the photo of Wallace.

The bottom row, front teeth of the victim were also distinctive in that they were uneven, overlapped and recessed. A simple gold wedding ring was on his left ring finger. The victim's left thumb nail showed signs of having been chewed down by the victim. The victim was wearing a distinctive Timex analog wrist watch on a cloth band on his left wrist. No identification was found on the body. I removed the wedding band and wrist watch for inventory and return to the victim's family.

A second vehicle key was found in the pocket of the victim's brown LL Bean shirt collected at the scene and included in the body bag. This key was also found to work the ignition and doors of the Jeep Cherokee registered to John Wallace. Additional investigation revealed that John Wallace had a registered campsite, D82, at the Canyon Campground. Rangers found an unoccupied tent and other personal items at the campsite the night of 08/26/2011.

Additionally a Tupperware container containing bread and cheese was collected with the other effects of the victim at the fatality scene. There was a notebook found in Wallace's vehicle with a checklist that listed, among other things, "Tupperware--bread and cheese."

wife of victim John Wallace, later confirmed that her husband was in the Yellowstone area; had uneven teeth on the bottom row; owned a green Jeep Cherokee; owned an orange day pack; wore a simple gold wedding band on his left ring finger; wore an analog wrist watch with a cloth band and that he chewed his thumb and fingernails.

SUBMITTED BY (SIGNATURE AND DATE)	APPROVED BY (SIGNATURE AND DATE)
YNP Deputy CoronerColette Daigle-Berg 10/16/2011	Midthennin, 10/17/11
Cutor on Star S	Statter Still

2/9

ORGANIZATIONAL (PARK) NAME		CASE INCIDENT NUMBER
Yellowstone National Park		11-4555
LOCATION OF INCIDENT		DATE OF INCIDENT
Mary Mountain TrailYellowstone National Park		08/26/2011
NATURE OF INCIDENT		
Coroner's Report-Bear-Related Fata	ality	
COMPLAINANT'S NAME	COMPLA	NANT'S ADDRESS
Wallace, John Lawrence		
DOB: 05/24/1952	Chassel	I, Michigan

Family Notification:

I made contact with Michigan State Police Dispatch at 2305 hours on 08/26/2011 to request assistance with notification of the victim's wife, which is a morning. At 0509 hours on 08/27/2011 Michigan State Trooper would arrange to notify the following morning. At 0509 hours on 08/27/2011 Michigan State Trooper phoned to advise me that he would contact the personally at 0600 hours to advise her of the death of her husband. I requested that have been been by phone following his notification.

At approximately 0600 hours and and I spoke by phone. Also involved in the phone conversation was sister-in-law of the victim, John Wallace. I advised Mrs. Wallace and that John Wallace had been found dead on the Mary Mountain trail on 08/26/2011, that the cause of his death was unknown at present and that a bear (or bears) was known to have been involved. I advised that his vehicle had been observed unattended at the trailhead on 08/25/2011 and that a key to his vehicle had been found in his pocket and a second key to his vehicle was found in his daypack. Mrs. Wallace advised that she had last talked to her husband by phone on the evening of 08/24/2011. She confirmed that he had uneven teeth on the bottom row; that he owned a green Jeep Cherokee; that he owned an orange day pack; that he wore a simple gold wedding band on his left ring finger; and that he did chew his thumb and fingernails. She advised that he would never hike without his identification on him. She also advised that he was healthy and had no known medical conditions.

I advised Mrs. Wallace and that a forensic autopsy would be performed in Bozeman, Montana on Sunday 08/28/2011 at 1400 hours. The result of the autopsy would help determine whether her husband had died of natural causes and then been fed on by bears or whether he had died as the result of injuries caused by a bear attack.

I advised Mrs. Wallace and that Valley Mortuary of Jackson Wyoming, would be transporting Wallace's remains to Jackson on Monday0 8/29/2011 for interim disposition pending the family's request. I forwarded contact information for Valley Mortuary to Mrs. Wallace.

SUBMITTED BY (SIGNATURE AND DATE) YNP Deputy Coroner--Colette Daigle-Berg 10/16/2011

Edette Daste Beg

3/9

APPROVED BY (SIGNATURE AND DATE)

ORGANIZATIONAL (PARK) NAME	CASE INCIDENT NUMBER
Yellowstone National Park	11-4555
LOCATION OF INCIDENT	DATE OF INCIDENT
Mary Mountain TrailYellowstone National Park	08/26/2011
NATURE OF INCIDENT	
Coroner's Report-Bear-Related Fatality	0
COMPLAINANT'S NAME	COMPLAINANT'S ADDRESS
Wallace, John Lawrence DOB: 05/24/1952	Chassell, Michigan

Disposition of Body:

Following identification of the remains and preliminary photos on 08/26/2011 (C. Daigle-Berg photo log—Canyon Ambulance Bay photos attached,) I marked Wallace's remains with identifying information and transported them to Gardiner Montana. I transferred his remains to Mammoth Ranger Daniel Haydon for delivery to the Gallatin County Morgue at the Gallatin County Justice Center in Bozeman Montana. Gallatin County Deputy Coroner Christine Larson had agreed to accept Wallace's remains at the Gallatin County Morgue while the remains awaited autopsy on 08/28/11. Ranger Haydon transferred Wallace's remains to the on-duty Gallatin County Deputy, for storage in the morgue on 08/27/11 at approximately 0330 hours.

nephew of the deceased, John Wallace, was in contact with a second of Valley Mortuary. gave permission for Dahl's Funeral Home in Bozeman Montana to take possession of Wallace's remains following the autopsy. Dahl's subsequently cremated the remains at the family's request and shipped his ashes to family.

Cause and Manner of Death:

Toxicology: Reference AIT Laboratory Case #1724839- Attached

Deputy Coroner Dennis Lojko and I collected vitreous samples from the victim's body at approximately 2200 hours on 08/26/2011. Additional vitreous fluid, blood (heart) and liver samples were collected by Dr. Thomas Bennett during the forensic autopsy on 08/28/2011. I mailed the samples to AIT Laboratories in Indianapolis Indiana on 08/29/2011. Tests requested included a Comprehensive Drug Panel and a Vitreous Electrolyte Panel. Results of the Comprehensive Drug Panel completed on 09/14/2011 showed a positive result for caffeine. All other analytes were negative. The Vitreous Electrolyte Panel showed the following results:

Sodium 144 MMOL/L Potassium: 13.0 MMOL/L Chloride: 124 MMOL/L Glucose: 2 mg/dl Urea Nitrogen: 18 mg/dl Creatinine: 0.2 mg/dl

SUBMITTED BY (SIGNATURE AND DATE) YNP Deputy CoronerColette Daigle-Berg 10/16/2011	APPROVED BY (SIGNATURE AND DATE)
Cottite Davote Ben	Mid Hening 10/17/11
0 8	Y II

4/9

ORGANIZATIONAL (PARK) NAME Yellowstone National Park		CASE INCIDENT NUMBER 11-4555
LOCATION OF INCIDENT		DATE OF INCIDENT
Mary Mountain TrailYellowstone National Park		08/26/2011
NATURE OF INCIDENT		
Coroner's Report-Bear-Related Fata	ality	
COMPLAINANT'S NAME Wallace, John Lawrence	COMPL	AINANT'S ADDRESS
DOB: 05/24/1952	Chase	ell, Michigan

Autopsy: Reference Report of Postmortem Examination Case # ME11-213 by Thomas L. Bennett, MD-Attached

A forensic autopsy of Wallace's remains was performed by Dr. Thomas Bennett on 08/28/2011 at the Gallatin County morgue. Those assisting with the autopsy included: Forensic Pathologist Dr. Thomas Bennett, State of Montana Park County Coroner Al Jenkins, Yellowstone Park Bear Management Specialist Kerry Gunther, Yellowstone Park Deputy Coroner Bonnie Whitman, and myself--Yellowstone Park Deputy Coroner Colette Daigle-Berg.

Status of body: Wallace's body was enclosed inside a green vinyl body bag and was covered in dirt. The body was clothed in:

- torn, camouflage, short-sleeved T-shirt, Logo: "Reduce Your Paw Print—Planet Dog"
- torn, tan cargo trousers, Cabella's brand, size 34 reg (single button on pockets)
- leather belt
- white/red/blue plaid boxer style shorts, Stafford brand, size 34
- black socks, calf/knee length
- brown, leather hiking boots, Vasque brand, men's size 10, N7958T on tongue of boot

Found with the body at the scene and included in the body bag were the following items:

- brown, long-sleeved, button-style, "chamois" shirt, LL Bean brand, size men's large, reg (vehicle key found in right pocket)
- green, hooded rain shell, Marmot brand .
- orange day pack and contents, Kelty brand, buckles and zippers intact, not broken; (zipper to main compartment was reportedly found open on scene when the body was discovered) (See inventory for contents of day pack)
- blue, wide-mouth water bottle with logo "PIRAGIS Northwood Company" Piragis.com 800-223-6565, almost . empty of red fluid
- clear,narrow-mouth Nalgene water bottle, 3/4 full with red fluid which looked like Gatorade .
- clear plastic, rectangular Tupperware container, containing slices of Artesian style bread and slices of yellow cheese
- partially eaten "Zone" protein bar

the second se	5/9
SUBMITTED BY (SIGNATURE AND DATE)	APPROVED BY (SIGNATURE AND DATE)
YNP Deputy Coroner-Colette Daigle-Berg 10/16/2011	Nich Ferring 10/17/11

CASE INCIDENT NUMBER
11-4555
DATE OF INCIDENT
08/26/2011
COMPLAINANT'S ADDRESS
Chassell, Michigan

Cause and Manner of Death/Autopsy (cont.)

Examination of the body revealed the following injuries:

- left facial and scalp lacerations, right eyebrow laceration
- puncture wounds and lacerations of the right hand and forearm—consistent with defensive type wounds
- extensive anterior torso lacerations, breast plate and rib cartilages fractured with resultant opening of the chest and abdominal walls
- several large puncture wounds across the posterior torso measuring approximately 6 cm on top, 5 cm on bottom. (Per Bear Management Specialist Kerry Gunther these puncture wounds are consistent with the size and shape of a mid-sized bear's canine teeth and inconsistent with the characteristics of the canine teeth of mountain lions and wolves.)
- large and small intestine mostly absent
- kidney and adrenals absent
- extensive musculocutaneous injuries to buttocks and lower extremities
- obvious bruising surrounded the lacerations and puncture wounds—consistent with injuries occurring prior to death

Examination of Wallace's neck organs, heart, lungs, liver, pancreas and spleen revealed no evidence of disease.

Dr. Bennett performed a dental examination and found several amalgam restorations plus remotely-absent wisdom teeth. In addition he noted malocclusion of both upper and lower teeth.

Samples Collected:

Numerous hair samples were collected from the body and clothing by Gunther and Whitman. Cutouts of clothing surrounding the canine teeth puncture holes were collected for possible saliva for DNA analysis. In addition several bite marks were swabbed for possible saliva for DNA analysis. Gunther took possession of these samples and initiated their transport to the Wyoming Game and Fish, Department of Wildlife Forensics Laboratory in Laramie, Wyoming for analysis. On 09/02/2011 Gunther also took possession of the soil sample collected at the scene by the initial investigation team.

Vitreous fluid, aortic blood and sections of liver were collected during the autopsy. I sent them to the AIT Laboratory for analysis. (See results in Toxicology section.)

Maggots and fly egg samples were collected to be forwarded by Dr. Bennett for entomological analysis if needed.

Photographs were taken by both Dr. Bennett and myself and are included with this report. (Dr. Bennett photo disk and C. Daigle-Berg photo log attached. Additional autopsy photos digitally filed.)

6	5/9
SUBMITTED BY (SIGNATURE AND DATE) YNP Deputy CoronerColette Daigle-Berg 10/16/2011	APPROVED BY (SIGNATURE AND DATE) Nichtering 10/17/11
0 0	

UNITED & ATES DEPARTMENT OF THE INT .IOR NATIONAL PARK SERVICE SUPPLEMENTAL CASE/INCIDENT RECORD

ORGANIZATIONAL (PARK) NAME	CASE INCIDENT NUMBER
Yellowstone National Park	11-4555
LOCATION OF INCIDENT	DATE OF INCIDENT
Mary Mountain TrailYellowstone National Pa	ark 08/26/2011
NATURE OF INCIDENT	
Coroner's Report-Bear-Related Fata	ality
COMPLAINANT'S NAME	COMPLAINANT'S ADDRESS
Wallace, John Lawrence DOB: 05/24/1952	Chassell, Michigan

Conclusion:

Dr. Bennett listed probable cause of death as: exsanguination to grizzly bear attack. He listed other significant conditions as: postmortem anthropophagia. Bruising surrounding some of Wallace's injuries indicated they occurred prior to his death while blood was still circulating. Wounds to his neck and back suggest that the bear came from behind. Defensive wounds on his arms and hands and compacted dirt under his fingernails indicate that he likely attempted to fight the bear's attack. Canine teeth puncture wounds on his back were measured at approximately 6 cm top canine and 5 cm bottom canine—typical size of sub-adult male grizzly bears or adult female grizzly bears (per Bear Management Specialist Kerry Gunther.) Dr. Bennett recorded that the majority of Wallace's wounds appear to have been postmortem. This observation and the fact that Wallace's body was covered with dirt when found suggest that he was killed by a bear, partially consumed and then cached. Scat, bear tracks and hair collected at the scene and from the body were inspected by bear management specialists and found to be consistent with those of grizzly rather than black bears.

Disposition of Property:

Wallace's 2000 Jeep Cherokee, Michigan was inventoried by Rangers Tom Mazzarisi and Katie Trewick following its impoundment to the Canyon maintenance yard. Additionally Ranger Mark Plona collected and inventoried the items from Wallace's registered campsite, D82, at Canyon Campground. These items were placed in Wallace's vehicle. (Inventory form attached.)

Some of the more personal items from his vehicle as well as some of his personal effects collected on scene and during the autopsy were returned either to the scene and during (Wallace's nephew) personally or shipped directly to Worn clothing items, his orange day pack and other items not suitable for return to the family, were left in the body bag for cremation with Wallace's remains.

The investigation team had collected Wallace's camera, a blue cloth hat, red kerchief, black lanyard-less whistle and a vehicle key at the scene. The camera was retained and the photos downloaded. It was eventually returned when the vehicle was released to family on 09/16/2011. This key was also returned to family at this time.

7/9

On 08/28/2011, following the autopsy of Wallace's remains, I personally released the following items to nephew of John Wallace, at the request of Mrs. Wallace:

- Vasque hiking boots
- Timex watch
- Suunto compass w/case
- Ray Ban sunglasses w/case
- Matches w/case
- Flexon eyeglass case (empty)
- Vehicle key matching Wallace's Jeep (Property receipt attached.)

SUBMITTED BY (SIGNATURE AND DATE) YNP Deputy Coroner-Colette Daigle-Berg 10/16/2011

APPROVED BY (SIGNATURE AND DATE)

UNITED STATES DEPARTMENT OF THE INTERIOR NATIONAL PARK SERVICE SUPPLEMENTAL CASE/INCIDENT RECORD

	CASE INCIDENT NUMBER 11-4555	
OCATION OF INCIDENT		
Mary Mountain TrailYellowstone National Park		
ality		
COMPLAI	NANT'S ADDRESS	
MPLAINANT'S NAME COMPLA		
	ality	

Disposition of Property (cont.)

On 08/31/2011, I shipped, via Federal Express, numerous personal effects belonging to John Wallace to Mrs. Wallace. These items included:

- Wallet containing his driver's license, credit cards, \$13.00 in cash, etc.
- Leather case containing \$212.00 cash and his wedding ring, etc.
- Tobacco pipe
- Reading glasses
- Swiss Army knife
- Book
- Binoculars
- Cell phone, charger and case
- Handheld radio and case
- GPS
- Ball cap
- Two memo books
- Vitamins in container

(See enclosed packing list inventory.)

On 09/16/2011 Deputy Coroner Dennis Loiko released Wallace's Jeep Cherokee and remaining contents to Wallace family members, and the Canyon maintenance yard.

Death Certificate-Copy Attached


Yellowstone National Park Deputy Coroner Colette Daigle-Berg electronically recorded John Lawrence Wallace's death certificate with the State of Wyoming Department of Health. Date/Time pronounced dead was listed as August 26, 2011 at 1805 hours. Date and time of injury which led to death was listed as August 25th at Approximately 1500 hours +/- 12 hours. Cause of death was listed as: Exsanguination due to multi-system trauma due to an attack by a bear. Manner of death was recorded as Accidental.

٤	8/9
SUBMITTED BY (SIGNATURE AND DATE) YNP Deputy CoronerColette Daigle-Berg - 40/16/2011	APPROVED BY (SIGNATURE AND DATE)
Counter 8 0	

UNITED STATES DEPARTMENT OF THE INTERIOR NATIONAL PARK SERVICE SUPPLEMENTAL CASE/INCIDENT RECORD

ORGANIZATIONAL (PARK) NAME Yellowstone National Park	CASE INCIDENT NUMBER 11-4555	1
LOCATION OF INCIDENT	DATE OF INCIDENT	
Mary Mountain TrailYellowstone National Park	08/26/2011	
NATURE OF INCIDENT	1	
Coroner's Report-Bear-Related Fatalit	ty	
COMPLAINANT'S NAME Wallace, John Lawrence	COMPLAINANT'S ADDRESS	
DOB: 05/24/1952	Chassell, Michigan	

List of Family Contacts:



SUBMITTED BY (SIGNATURE AND DATE) YNP Deputy CoronerColette Daigle-Berg 10/16/2011	APPROVED BY (SIGNATURE AND DATE)
0 0	NA VII


9/9

						ICATE O	HEALTH F DEAT			STATE FILE NUMBER
	LOCAL FILE NUMBER	de AKA's Bany) (Fret,	Middle, Last	-				SEX		MatDayY() (Spel Month)
	John Lawrence Walla						м	ale		2011 (Found)
	4. SOCIAL SECURITY NUMBER		Sa. AGE (Your	Less Birthday 59	Idonths	Days	So. UNDER 1 Hours	NERES	6. DATE OF BIRTH # May 24, 19	
Ē						E OF DEATH (ON				Yellowstone National Park
Ĕ	IF DEATH OCCURRED IN A HOSPI	ΩL: πI □ DOA	IF DEATH	a Facility	NewHERE OF NewHere Of	RHER THAN A HO	re Faciliy		s Horne 🕅 Ostwar	(Specify)
- E E	TO, FACILITY NAME (If not instruction	, give street and number	pr)				one Natio	TICN OF DEATH		74. COUNTY OF DEATH Park
NER Su	Mary Mountain Trail 6		- 1	MARITAL STATUS						wife, give name prior to first manifege)
y: FU g as	 BIRTHPLACE (City and sale of its Saginaw, Michigan 	angu consul)		Married	C Married	but apparaled		(A. 1	2	
ctin of		121. RESIDENCE -		Divorged	12b. COL				CITY, TOWN OF LOCAT	
N A	11. EVER IN U.S. ARMED FORCES? Yes	Michigan			Houg	hton		C	hassell	6-14
apleters/vertifiera dy: FUNERAL I (or Person Acting as Such)	124 STREET AND N. MIRER				<u> </u>			12e.	ZIP CODE	12. NSIDE CITY LIMITST
4 G 4 G									WARRIAGE (First, Middle	-1005 <u>0.0040</u>
To Be Completer/Junition dy: FUNERAL DIRECTOR (or Person Acting as Such)	13. FATHER'S NAME (First, Mode, John D Wallace	LesQ								5-1-2-
10 8	E		160. GEL Wile	ATIONSHIP TO D	ECEDENT	460 MAR	WI ADADEDS	Street and Marr	by, Ciry State, Zin Cod	ю
		<u>n 1997</u> - 194	1		17	PLACE OF DISF	OSITION		175 LOCATION - 0	CITY OF TOWN AND STATE
	18. WETHOD OF DISPOSITION	14. ¹⁷ 1	4.4			ahl Funeral			Bozeman, M	
	Cremation 184, SIGNATURE OF FUNERAL SI		-	196. LICENSE		NAME OF FACI		_		Exclury 50 Alpine Ln, Jackson,
	(or person action an arch)	· · · ·	· 3	554	. va	alley Mortua	sry		Wyoming	•
	20 ACTUAL OR PRESUMED TIME	OF DEATH		E PRONOUNCED	DEAD (Mo/De	w/Yr)	1	RONOUNCED D	EAD	23. WAS CORONER CONTACTED?
	Unknown				•					
	24. PART L Enter the chain of e arrest, respiratory anest, or i it nocessary. IMMEDUITE CAUSE (Free) condition resulting in darbh		CAL les or compt hout showing csanguin	nation	ATH rectly caused to NOT ASSREN		18:05	al pyer/& auch a Line. Add addiis	s candiaŭ mal linas	Approximate trianst: Operational trianst: Operational
		ispanse or <u>a. Ex</u> I any, I bree a. <u>Mi</u> Mate b. <u>Mi</u> Katha IST.	CAL les or compli- nout strowing csanguin out to to ulti-syst out to to out to to	USE OF DE Itelation = that d itelations nation r as a consequent tem trauma r as a consequent by a bear	ATH rectly caused t NOT ABBREV De ct):			al gyardh auch ar	s condito nal lines	Azertadimete irrianal:
	IMMEDIATE CADSE (Final 4 condition resulting in death) Sequentially ist conditions, leading to the cause sized of Enter the UNDERLYING CA (deates of num) the initial	ispanse or <u>a. Ex</u> I any, I bree a. <u>Mi</u> Mate b. <u>Mi</u> Katha IST.	CAL les or compli- nout strowing csanguin out to to ulti-syst out to to out to to	USE OF DE Iteliane - Shat d Iteliane - Shat d Iteliane account of nation r as a consequent r as a consequent r as a consequent	ATH rectly caused t NOT ABBREV De ct):			al sourch such a	s condac malificas	Azertadimete irrianal:
	IMMEDUNTA' CAUSE (Pinu) condition resulting in samb Sequential is for on lices instantial to a cause start of memory of the same start of demans or input that inditia events resulting in dentity U	Xpones or a EX Anny, Alters b Mi Viston IST. c An c —	CAL Ins or complete sources and the complete out to the complete o	JSE OF DE traitors - that d pre-account to nation r as a consequent term trauma r as a consequent by a bear r as a consequent	ATH reatly caused to NOT ASSREV pe of): cs of): cs of):	De destit. DO NO INTE: Enter only		sel system much at		Are to death One-I to death
d By:	IMMEDIATE CADSE (Final 4 condition resulting in death) Sequentially ist conditions, leading to the cause sized of Enter the UNDERLYING CA (deates of num) the initial	Xpones or a EX Anny, Alters b Mi Viston IST. c An c —	CAL Ins or complete sources and the complete out to the complete o	JSE OF DE traitors - that d pre-account to nation r as a consequent term trauma r as a consequent by a bear r as a consequent	ATH reatly caused to NOT ASSREV pe of): cs of): cs of):	De destit. DO NO INTE: Enter only		al ayeris such as		Approximate trianal: Operational to deal
eted By: IER	MMEDUNE CALOR (Final condition were littly in face?) Sequentially for conditions heading to the cause stark of Base in the WASHARYMON CA distance or injury that indite events resulting in dentity U	Краже от <u><u><u></u></u>, <u><u></u></u>, <u></u>, <u></u>, <u></u>, <u></u>, <u></u>, <u></u>, <u></u></u>	CAL les or compl not showing sanguin pue to to ulti-syst oue to to n allack pue to to	JSE OF DE Itakina - Jike di gitte science, Do nation in a science de em trauma in a science de tra science de transformation in a science de transformation	ATH reatly caused to NOT ABBAEN to of): cs of): cs of):	ne deam. DO NO IATE. Enter only a grada in Part L		al ayeris such as the Add adds		Approximate Historia: One+10 death 1 25. WAR AMAUTOPSY PERFORMED 2 US C D NO
mpleted By: Trifien	MMEDUNE CALOR (Final condition were littly in face?) Sequentially for conditions heading to the cause stark of Base in the WASHARYMON CA distance or injury that indite events resulting in dentity U	Краже от <u><u><u></u></u>, <u><u></u></u>, <u></u>, <u></u>, <u></u>, <u></u>, <u></u>, <u></u>, <u></u></u>	CAL les or compl not showing sanguin pue to to ulti-syst oue to to n allack pue to to	JSE OF DE Itakina - Jike di gitte science, Do nation in a science de em trauma in a science de tra science de transformation in a science de transformation	ATH reatly caused to NOT ABBAEN to of): co of): co of):	ne deam. DO NO IATE. Enter only a grada in Part L	To view termine consecutive Crit	E CONTRIBUTO		Approximate Historia One-10 deal
Be Completed By: CERTIFIER	IMMEDUTE CAUSE (Final condition werking in Samt) Sequencity (strong) (source) Bearting to the cause taxto (denses or) juny toul initial events resulting in cently U PART II, Enlar other algorithms for 28, WERE ALTOPSY FINDINGS/ 28, WERE ALTOPSY FINDINGS/ 29, IF FEMALE AGED 13-54 [] Programmed 45:1 is page to (Programmed 45:1 is page to (Programmed 45:1 is page to (Programmed 45:1 is page to (Programmed 45:1 is page to	A Constant of A	CAL Les or complete sanguin auero (complete auero (complete) auero (comp	JSE OF DE Toakna - Shat d Toakna - Shat d Ination read conversion read convers	ATH reactly caused to NOT ASSREV to of): co of): co of): ndertying cours 1 egnan 43 days	De deem. DO NO IATE. Enter only o ghasa in Part L 27. OD 1 V	Tomacco USE	E CONTRIBUTO	TO CEATR	Approximate Historia QneH to death ConeH to
To Be Completed By: CERTIFIER	MMEDUTE CALLE (Final condition were litry in data?) Sequentially for conditions having to the cause task of Base in the Wester Kimo Co- (decrease of Injury You India events resulting in Centry O PART 8, Enter Offer algorithms for decrease of Injury You India events resulting in Centry O PART 8, Enter Offer algorithms for decrease of Injury You India events resulting in Centry O PART 8, Enter Offer algorithms for decrease of Injury You India events resulting in Centry 20, WERE ALTOPSY FINDINGS / 20, WERE ALTOPSY FINDINGSY / 20, WERE ALTOPSY FINDINGS / 20, W	fanys fanys i brea i brea i brea di dia di di dia di dia di dia di dia di dia di dia di di di dia di di di di dia di di d	CAL les or compl hout straining csanguin bué tro lo ulti-syst oué tro lo n attack pué tro lo attack pué tro lo ette thé C	JSE OF DE Training - She di training - She di construction r as a consequent r as a consequent by a bear r as a consequent r as a consequent r as a consequent by a bear r	ATH reactly caused to NOT ASSREN to of): co of): co of): co of): reactlying course reactlying course	e death. DO NO IATE. Enter only o gheat in Part L 27.001 27.001 28.101 year before dyser	Tor for territri one cause on a construction of the construction o	E CONTRIBUTE 23 NO 29 CONTRIBUTE CAN DO 29	TO DEATHY MANNER OF DEATH Manner OF DEATH Bacidon	Arphainste Hianste One-I to deati 25. WAS ANAUTOPSY PERFORMEDI 25. WAS ANAUTOPSY PERFORMEDI 25. WAS ANAUTOPSY PERFORMEDI 25. WAS ANAUTOPSY PERFORMEDI 20. WAS ANAUTOPSY 20. WAS ANAUTO
To Be Completed By: CERTIFIER	MMEDUTE CAUSE Crisis Condition were ling in sam? Sequentially set conditions Sequencing in sam? Sequencing is conditioned and the same started Sec. In Subsective to conditioned and the same started PART II. Enter other algoritizant occ Sec. In Subsective to conditioned and the same started and the sam	Arrow Expense or Expen	CALL the or complexite server the or complexite complexite and the or complexite out to out the out to out out to out the out to out the out to out the out	JSE OF DE Training - That di training - That di mation res a consequence by a bear res a consequence travelocity of the res a consequence traveloci	ATH reactly Excessed 1 NOT ASSAEN De 070: Ce	e great in Part L	Ton for ter terning one cause on a constant of the constant of	E CONTRIBUTE 21 NO 23 NO 29 NO 29 NO 20 NO 20 20 NO 20	TO GEATHY PAGBARY PAGBARY MANNER OF DEXTH Decasion Calcidon	Approximate Hranost One+to death Cone+to death 25. WAS ANAUTOPSY PERFORMED? 25. WAS ANAUTOPSY PERFORMED? 25. WAS ANAUTOPSY PERFORMED? 25. WAS ANAUTOPSY PERFORMED? 25. WAS ANAUTOPSY PERFORMED? 25. WAS ANAUTOPSY PERFORMED? 26. WAS ANAUTOPSY 27. BANK 27. BAN
To Be Completed By: CERTIFIER	IMMEDUTE CAUSE (Final condition were ling in same) Sequentially set conditions: Impacting to the cause large of Serve in a UNERATIVE of CAUSE Serve in a UNERATIVE of CAUSE Serve in a UNERATIVE of CAUSE IMMEDITIES (INCOMENTIAL OF CAUSE INCOMENTIAL OF CAUSE) IMMEDITIES (INCOMENTIAL OF CAUSE INCOMENTIAL OF CAUSE INCOMENT	Is posses or <u>E. E.</u> Is posses or <u>E. E.</u> Is more <u>E. M.</u> A deal and the second se	CALL the or complexite sets or complexite DUE TO (or A attack DUE TO (or A attack A a	JSE OF DE Training - That di training - That di nation rate a consequent by a bear rate a consequent by a consequent by a bear rate a consequent by a bear rate a consequent by a bear rate a consequent by a consequent by a bear rate a consequent by a	ATH reactly Excessed 1 NOT ASSAEN De 070: Ce	e great in Part L	Ton for ter terning one cause on a constant of the constant of	E CONTRIBUTE 21 NO 23 NO 29 NO 29 NO 20 NO 20 20 NO 20	TO GEATHY PAGBARY PAGBARY MANNER OF DEXTH Decasion Calcidon	Approximate Hranost One+to death Cone+to death 25. WAS ANAUTOPSY PERFORMED? 25. WAS ANAUTOPSY PERFORMED? 25. WAS ANAUTOPSY PERFORMED? 25. WAS ANAUTOPSY PERFORMED? 25. WAS ANAUTOPSY PERFORMED? 25. WAS ANAUTOPSY PERFORMED? 26. WAS ANAUTOPSY 27. BANK 27. BAN
To Be Completed By: CERTIFIER	HMEDUTE CALES (Final Action of the large fragment of the part of the second of the se	Is posses or <u>E</u> Is posses o	CALL the or complexite set or complexite DUE TO (or A attack DUE TO (or A attack A	JSE OF DE Training - That di training - That di training - That di training - That a consequence to a sconsequence by a bear training - That a consequence training - That a consequence t	ATH reactly Excessed 1 NOT ASSAEN CP OT: CP OT: C	e great in Put t e great in Put t 27.000 i vento LEOF INJURY (MCE OF	Towards in the second of a sec	E CONTRIBUTE E CONTRIBUTE CAN BO CONSTONE N ION ACCIDENT, IN CONSTONE N ION ACCIDENT, IN CONSTONE N ION ACCIDENT, IN CONSTONE N ION ACCIDENT, IN ION ACCIDENT, IN	TO CEATHY PAGBABLY MANNER OF DEATH Hearst Manner Of DEATH Hearst Manner Of Death Manner Of Death Man	Approximate Hranost One+to death Cone+to death 25. WAS ANAUTOPSY PERFORMED? 25. WAS ANAUTOPSY PERFORMED? 25. WAS ANAUTOPSY PERFORMED? 25. WAS ANAUTOPSY PERFORMED? 25. WAS ANAUTOPSY PERFORMED? 25. WAS ANAUTOPSY PERFORMED? 26. WAS ANAUTOPSY 27. BANK 27. BAN
To Be Completed By: CERTIFIER	MMEDUTE CADAGE (Final condition weaking in such Sequentity (strong) (sec) Base the UNDERCHING CADA Base the UNDERCHING CADA Base the UNDERCHING CADA Base the UNDERCHING CADA Base to UNDERCHING CADA Base to UNDERCHING CADA Base to UNDERCHING CADA BART B. Enter Other algonization cad CADA BASE CADA BART B. Enter Other algonization cad CADA BASE CADA BART B. Enter Other algonization cad Base to Catcher algonization cad Main Section Cada Base to Catcher Main Mount Cada Base to Catcher Describer HOW INUMY CA Multi-system trauma to Dra CORF FIDER (Check only cad Base to Catcher Check only cad Base to Catcher Catcher Base to Catcher Catcher Base to Catcher Catcher Signature of Catther Co	Alternational and a second a	CAL the or couple and the or the term of the or couple and the or the order of the order the	JSE OF DE Tracking - that di tracking - that di tra	ATH nearby Excessed 1 NOT ASSREN to of): co of): co of): nderhying cause 1 nderhying cause 1 nde	e deeth. DO NO (NTE: Ener only (NTE: Ener only e great in Past L 27, 00 1 24, 00 1 2	To star terminis one cause of a construction of the construction o	E CONTRIBUTE E CONTRIBUTE SIL NO SIL	NO CEATHY PROBABLY MANNER OF DEATH Desards Manuel of Decation Decator Manuel of Decator Manuel of Dec	Argevalmate Historiat One-I to death Cone-I to death C
To Be Completed By: CERTIFIER	HMEDUTE CALES (Final Action of the large fragment of the part of the second of the se	Is poses or <u>E</u> Is my Is my Is main is main	CAL the or couple and the or the term of the or couple and the or the order of the order the	JSE OF DE Tracking - that di tracking - that di tra	ATH nearby Excessed 1 NOT ASSREN to of): co of): co of): nderhying cause 1 nderhying cause 1 nde	e deeth. DO NO (NTE: Ener only (NTE: Ener only e great in Past L 27, 00 1 24, 00 1 2	To star terminis one cause of a construction of the construction o	E CONTRIBUTE E CONTRIBUTE SIL NO SIL	TO CEATHY PAGEABLY TO CEATHY PAGEABLY NAMER OF DEATH Pageably Name of the second Pageably Name of the second Pageably	Approximate Hranost One+to death Cone+to death 25. WAS ANAUTOPSY PERFORMED? 25. WAS ANAUTOPSY PERFORMED? 25. WAS ANAUTOPSY PERFORMED? 25. WAS ANAUTOPSY PERFORMED? 25. WAS ANAUTOPSY PERFORMED? 25. WAS ANAUTOPSY PERFORMED? 26. WAS ANAUTOPSY 27. BANK 27. BAN

STATISTICAL INFORMATION

.

Completed/Verified By: FUNERAL DIRECTOR (or Person Acting as Such)	 36. DECEDENT'S EDUCATION (Check the botth heat develops freinghaz degree or Nevel of exchange at the time of detah.) 37. Strington, String, String,	40. DECEMBERT OF HISPANIC ORIGINY (Chaos the box has beel describer with obstant the Source/Holeschild be TWO*Too: 6 decedant is not Feensent/Hspanio(Leino) 10. No, not Spanishhitsperio(Leino 10. No, not Spanishhitsperio(Leino 10. Note Ream 10. Yee, Note Ream 10. Yee, Coben 10. Yee, Coben	
jamoj	421. DECEDENT'S USUAL OCCUPATION (Indicate type of work done Clerical	Vetry Hardsen Geemanian or Chemomo Samoan	
a a	425. KIND OF BUSINESS / INDUSTRY		Other Padrie Mascer (Specify) Other Specify)
ň	Library		=




Drivers Litense photo: John Lawrence Wallace



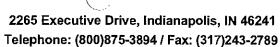
Keep Your Receipt	CASH \$25.00	\$25-Pass \$25.00	7:45AM Aug 24/11 01-0004 001 LYNNP #56051	Yellowstone & Grand Teton National Parks NON-TRANSFER#BLE	MATTONAL SEPARATE	





PERSONAL IDENTIFICATION: NAME T. I. WAUACE ADDRESS CITY SOCIAL SECURITY # BLOOD TYPEALLERGYNDN = IN CASE OF EMERGENCY CONTACT:
ADDRESS CITY SOCIAL SECURITY # BLOOD TYPE 〇 ALLERGY <u>入みみ ※</u>
CITYSTATE 21P SOCIAL SECURITY # BLOOD TYPE 〇 ALLERGY <u>入つん ※</u>
SOCIAL SECURITY # BLOOD TYPE C ALLERGY 心アル 法
SOCIAL SECURITY # BLOOD TYPE ALLERGY <u>ふみん いた</u>
BLOOD TYPE C ALLERGY NON
IN CASE OF EMERGENCY CONTACT:
NAME
CITY - PHONE
DOCTOR
TID-CR3





_aboratory Case Number:	1724839	Subject's Na	ame: WALLACE, JOHN		
Client Account: 12111 / YSNP01	I	Agency Cas	e #: NPS YELL 11-4555		
Physician:		Date of Dea	ath: 08/25/2011		
Report To: Colette Daigle-B	Berg	Test Reason: Other Investigator:			
Tower Ranger S		Date Receiv	red: 08/31/2011		
Yellowstone Par.	k, WY 82190	Date Reported: 09/14/2011			
Laboratory Specimen No:	40242005	Date Collected:	08/28/2011		
Container(s): 01:RTT Blood,I	HEART	Test(s): 70510	Comprehensive Drug Panel		
Analyte Name	Result	Concentration Un	its Therapeutic Range L		
AMPHETAMINES	Negative	Concentration Un	its Therapeutic Range L		
AMPHETAMINES BARBITURATES	Negative Negative	<u>Concentration Un</u>	its <u>Therapeutic Range</u> L		
AMPHETAMINES BARBITURATES BENZODIAZEPINES	Negative Negative Negative	<u>Concentration Un</u>	its Therapeutic Range L		
AMPHETAMINES BARBITURATES BENZODIAZEPINES CANNABINOIDS	Negative Negative Negative Negative	Concentration Un	its Therapeutic Range L		
AMPHETAMINES BARBITURATES BENZODIAZEPINES CANNABINOIDS COCAINE/METABOLITES	Negative Negative Negative Negative Negative	<u>Concentration Un</u>	its Therapeutic Range L		
AMPHETAMINES BARBITURATES BENZODIAZEPINES CANNABINOIDS COCAINE/METABOLITES FENTANYL	Negative Negative Negative Negative Negative Negative	<u>Concentration Un</u>	its <u>Therapeutic Range L</u>		
AMPHETAMINES BARBITURATES BENZODIAZEPINES CANNABINOIDS COCAINE/METABOLITES FENTANYL METHADONE/METABOLITE	Negative Negative Negative Negative Negative Negative Negative	<u>Concentration Un</u>	its Therapeutic Range L		
AMPHETAMINES BARBITURATES BENZODIAZEPINES CANNABINOIDS COCAINE/METABOLITES FENTANYL METHADONE/METABOLITE OPIATES	Negative Negative Negative Negative Negative Negative Negative	<u>Concentration Un</u>	its <u>Therapeutic Range L</u>		
AMPHETAMINES BARBITURATES BENZODIAZEPINES CANNABINOIDS COCAINE/METABOLITES FENTANYL METHADONE/METABOLITE OPIATES OXYCODONE/METABOLITE	Negative Negative Negative Negative Negative Negative Negative Negative Negative	<u>Concentration Un</u>	its Therapeutic Range L		
AMPHETAMINES BARBITURATES BENZODIAZEPINES CANNABINOIDS COCAINE/METABOLITES FENTANYL METHADONE/METABOLITE OPIATES	Negative Negative Negative Negative Negative Negative Negative Negative Negative	<u>Concentration Un</u>	its Therapeutic Range L		
AMPHETAMINES BARBITURATES BENZODIAZEPINES CANNABINOIDS COCAINE/METABOLITES FENTANYL METHADONE/METABOLITE OPIATES OXYCODONE/METABOLITE PHENCYCLIDINE	Negative Negative Negative Negative Negative Negative Negative Negative Negative Negative	<u>Concentration Un</u>	its Therapeutic Range L		
AMPHETAMINES BARBITURATES BENZODIAZEPINES CANNABINOIDS COCAINE/METABOLITES FENTANYL METHADONE/METABOLITE OPIATES OXYCODONE/METABOLITE PHENCYCLIDINE PROPOXYPHENE/METABOLITE	Negative Negative Negative Negative Negative Negative Negative Negative Negative	<u>Concentration Un</u>	its Therapeutic Range L		
AMPHETAMINES BARBITURATES BENZODIAZEPINES CANNABINOIDS COCAINE/METABOLITES FENTANYL METHADONE/METABOLITE OPIATES OXYCODONE/METABOLITE PHENCYCLIDINE PROPOXYPHENE/METABOLITE ALCOHOLS	Negative Negative Negative Negative Negative Negative Negative Negative Negative Negative Negative	<u>Concentration Un</u>	its Therapeutic Range L		

Negative

Negative

Negative

Negative

Negative

Negative

Negative

Negative

Isopropanol

ANALGESICS

ANESTHETICS

ANTICONVULSANTS

ANTIDEPRESSANTS

ANTIHISTAMINES

ANTIPSYCHOTICS

ANTIBIOTICS



2265 Executive Drive, Indianapolis, IN 46241 Telephone: (800)875-3894 / Fax: (317)243-2789

Laboratory Specimen No:

40242005

Continued..

Analyte Name	Result	Concentration	Units	Therapeutic Range	Loc
CARDIOVASCULAR AGENTS	Negative			· · ·	
ENDOCRINE AGENTS	Ne gative				
GASTROENTEROLOGY AGENT	S Negative				
NARCOTICS	Negative				
NEUROLOGY AGENTS	Negative				
SEDATIVES/HYPNOTICS	Negative				
STIMULANTS	POSITIVE				
Caffeine I	POSITIVE				
UROLOGY AGENTS	Negative				

Specimens will be kept for one year from the date received.





Laboratory Sp	ecimen	No:	40242006
Container(s):	01:VIT	CON	/itreous,EYE

Date Collected:08/28/2011Test(s):32400Electrolytes Panel

Analyte Name	Result	Concentration	Units	Therapeutic Range	Loc
Sodium		144	MMOL/L		(1)
Potassium		13.0	MMOL/L		(1)
Chloride		124	MMOL/L		(1)
Glucose		2	mg/dL		(1)
Urea Nitrogen		18	mg/dL		(1)
Creatinine		0.2	mg/dL		(1)

Performing Location(s):

(1) LabCorp Dublin

6370 Wilcox Road , Dublin, OH 43016-1296 Medical Director: Patricia Canfield , MD, License #: 36D0327333





2265 Executive Drive, Indianapolis, IN 46241 Telephone: (800)875-3894 / Fax: (317)243-2789

Laboratory Specimen No: 40242007		Date Collected: 08/28/2011			
Container(s): 01:RTT	itreous,EYE	Test(s): 49900		Not Tested	
Analyte Name	Result	Concentratio	on Units	Therapeutic Range	Loc
< No Testing Performed	>			_	





2265 Executive Drive, Indianapolis, IN 46241 Telephone: (800)875-3894 / Fax: (317)243-2789

Laboratory Specimen No:	40242008	Date Collected: 08/28/2011			
Container(s): 01:RTT	Blood,HEART	Test(s): 49900) N	Not Tested	
	<u> </u>				
Analyte Name	Result	Concentration	Units	Therapeutic Range	Loc
< No Testing Performed	>				

The Specimen identified by the Laboratory Specimen Number has been handled and analyzed in accordance with all applicable requirements.

REPORT OF POSTMORTEM EXAMINATION

Case Number: ME11-213

Name of Decedent: Wallace, John L.

Date/Time of Death: 8-25-11 (Thursday) / unknown. **Requested by**: Colette Daigle-Berg, Deputy Coroner. **Date/Time of Autopsy:** 8-28-11 / 1400. **Agency:** Yellowstone National Park.

Place of Death:along trail in NW Yellowstone National Park.Where performed:Gallatin County morgue, Bozeman, MT.Limits of Exam: None.Others present at Autopsy:Al Jenkins, Bonnie Whitman, Kerry Gunther and Colette Daigle-Berg, plus
Bozeman PD and Gallatin SO officers.

Body identified by:Accompanying papers and physical characteristics.Age:59 yearsDate of Birth:Race: White.Sex: Male

Length:67 inchesWeight:150 pounds (est).Eye color:brown.Pupils:5 / 5 mmHair color:Dark gray.Beard:Stubble.Moustache:Stubble.Decomposition:Early.Rigor mortis:None, throughout, late.Livor mortis:Reddish-violet, anterior, fixed.

Pathologic Diagnoses

Anthropophagia, large animal (grizzly bear):

Left facial and scalp lacerations, plus right eyebrow laceration.

Extensive anterior torso lacerations, opening his chest and abdominal walls:

Large and small intestine essentially absent.

Kidneys and adrenals absent.

Exsanguination.

Puncture wounds and lacerations of right hand and forearm, consistent with defense-type wounds:

Abundant dirt found ground into hands and under fingernails.

Extensive musculocutaneous injuries to buttocks and lower extremities.

Postmortem toxicology results per AIT Laboratory reports.

Probable Cause of Death: Exsanguination, secondary to grizzly bear attack.

Other Significant Conditions: Postmortem anthropophagia.

Aus

Date signed: 9-1-11. Copy of report to Coroner, 9-1-11.

ME11-213 John L. Wallace

Gross Description

External Description: His body is received inside a closed green vinyl body bag. He is a small-statured man with significant external injuries consistent with anthropophagia by a large animal. There is early decomposition, with moist green discoloration of his right upper extremity, moderate drying artifact elsewhere. Abundant dirt is present over his body. He is clothed in the torn remnants of a brown T-shirt, light brown cargo-style long pants with leather belt over white with blue and red plaid design boxer shorts, plus black socks and ankle-high brown leather hiking boots, all as listed on the accompanying receipt. His hands and feet are inside individual brown paper bags, each gathered and taped about paper at the wrists/ankles. There are significant injuries to the left side of his head, with a "de-gloving" avulsed laceration removing his left ear and pulling the adjacent tissues away from the skull, an additional laceration seen at the left corner of his mouth. Significant denudation of the skin and soft tissues of the anterior chest and abdominal walls is present, his breast plate and adjacent calcified rib cartilages fractured and peeled upwards from their lower edge to expose the chest and abdominal contents. His liver has shifted considerably to the right, with lacerations of the diaphragm noted. The large and small intestines are essentially absent, with only an approximately 1 foot segment of small intestine found separately. Almost no liquid blood remains within the great vessels, and his organs are rather pale and soft.

There are multiple puncture marks over his right upper extremity, including what appear to be bite marks across his right hand dorsal and palmar surfaces, plus scratches, superficial lacerations and punctures of his right forearm, all of which appear consistent with defense-type wounds, mild reddish-violet bruising seen in the surrounding soft tissues. Superficial scratches of his left upper extremity are also noted. Both hands have very short nails, but abundant brown dry dirt is packed over his hands and embedded under his short fingernails. His lower extremities are also significantly injured, with much of the medial side of his right thigh and calf missing, down to the bone. His feet and ankles are intact inside the boots.

Over his back and anterior torso are several pairs of what appear to be opposing pairs of canines, with the punctures, considering the elastic nature of skin, appearing to be from 2 to 2½ inches apart for the upper and lower jaws, and spanning several inches if the jaws were opened. There are scratches with focal reddish-brown bruises alongside these puncture wounds, again bruising seen in the underlying soft tissues.

Prior to the autopsy, we spent considerable time examining his clothing items for any hairs to help in identification of the correct animal, plus we also swabbed several of what appeared to bite marks in hopes of gaining some saliva for DNA studies. We also used a black light with orange and yellow eyeglasses to look for any saliva, there appearing to be some diffuse pale yellow light reaction over his back, but no clear and distinct areas of saliva noted. The other items of clothing with him plus his orange backpack were also examined carefully for evidence of animal hairs, etc. There were two Nalgene bottles with him, a clear one 2/3rds full of a fruity-smelling clear orange drink, the other blue one empty. There was an opened Zone chocolate and peanut butter nutrition bar found beneath him in the bag, appearing to be partly absent over the open end but no distinct teeth marks seen to suggest human or animal biting on it (It is of note that heavy rains occurred over the time he was apparently exposed in this area, and the exposed end of the bar, where parts were missing, may have washed away in the rain). Many of the puncture wounds and lacerated skin and skeletal muscle edges were relatively bloodless at the time of the autopsy, only showing evidence of artifactual drying.

Serosal Cavities: Chest and abdominal contents are exposed. The anterior chest wall is ripped open, with fractures through the calcified rib cartilages and anterior ribs, dirt covering the ends of the bones. The lungs and heart are present and are collapsed, with glistening pale surfaces. Essentially no liquid blood remains within his vascular spaces.

Heart: 370 grams. Coronary arteries have usual distribution with only up to 20% atheromatous streak narrowings. The epicardium is thin and glistening. The myocardium is brown, soft and rubbery, a surface small one inch long scratch noted on the anterior right ventricular free wall, no other lesions found, and with no scars, fresh infarcts or asymmetry noted. The valves and aorta are intact, with normal configuration.

Forensic Medicine and Pathology, PLLC

4549 Palisades Park Drive, Billings, MT 59106 Office and cell phone: 406-855-5447 or 406-670-8099 Fax: 406-655-2376 or 406-237-8024 Email: <u>doctor4n6@msn.com</u> & <u>doctor4n6@aol.com</u>

ME11-213 John L. Wallace

Neck Organs: Hyoid intact. Larynx is intact and non-obstructed. Thyroid gland has normal size and consistency on external and cut surfaces. Fibromuscular tissues of the neck are intact with normal configuration, no hemorrhage or increased laxity found.

Lungs: Normal size and shape, although both are moderately collapsed. The pleural surfaces are thin and glistening with only slight anthracosis. The parenchyma is light red, soft and spongy, with no aspiration, consolidation or significant emphysematous changes. The airways and blood vessels are intact and patent.

Gastrointestinal System: Lips are focally lacerated. His teeth are in good repair, a dental autopsy performed finding several amalgam restorations plus remotely-absent wisdom teeth. There are multiple moderately-large maggots present in the mouth, which are sampled in formalin and fresh to forward for entomology studies. Multiple small maggots are also found over his anterior upper back, these also sampled as above, plus fly eggs are also sampled from his clothing and body surfaces. Esophagus is intact. The stomach is intact, containing only about 5 cc of cloudy brown watery fluid with no solid foodstuffs or pill fragments noted. Small intestines, appendix and colon are essentially absent, the few torn remnants otherwise unremarkable.

Liver: Normal size and shape. The capsule is intact and glistening with sharp free edge. The parenchyma is brown, soft and rubbery, with no increased fibrosis, bile stasis or obvious fatty change. Gallbladder contains 15 cc greenish-brown watery bile with no stones. Extrahepatic biliary system is intact and patent.

Pancreas: Normal size and shape but diffusely softened with mild surface saponification.

Spleen: Normal size and shape, the capsule intact. The parenchyma is reddish-violet and spongy. No lymphadenopathy is found.

Adrenals: Absent, secondary to anthropophagia.

Kidneys: Absent, due to anthropophagia.

Urinary Bladder: Wall is collapsed, the dome lacerateded.

Internal Genitalia: Prostate and seminal vesicles appear to have normal size and shape to palpation.

External Genitalia: Scrotum and testicles are lacerated and mostly absent. The penile shaft is present with circumcised tip.

Skeletal System: The only apparent fractures found are those to the anterolateral ribs, as noted above. No old fractures are found.

Scalp: Much of the scalp appears to have been de-nuded in avulsed lacerations.

Central Nervous System: Examination deferred.

ME11-213 John L. Wallace



Summary and Comment

This man reportedly, for several years, had traveled from his upper peninsula of Michigan home to Yellowstone National Park to hike. He last checked in with his wife on Wednesday evening, 8-24-11. His vehicle was found parked, apparently since Thursday morning, at a trailhead in northwest Yellowstone Park. Two other hikers traveling along the trail came across his feet exposed alongside the trail plus other articles including a red bandana scattered on the ground, his body cached face down in dirt alongside the trail, where he was pronounced dead. The Yellowstone Park Rangers responded to the scene and gathered the multiple articles that were sent for autopsy, and autopsy was authorized. In the orange backpack found lying loosely by him, was found a key that matched the vehicle parked at the trailhead, plus the wallet and other possessions of the decedent were found inside the vehicle. He was wearing a plain metal band on his left ring finger plus a wrist watch, both of which reportedly belonged to this man. There were facial injuries noted, but these did not preclude visual identification, with comparisons to his Michigan Driver's License photo.

At the postmortem examination, multiple blunt traumatic injuries were identified, wounds which were consistent with him being attacked by a large animal. The multiple patterns of bite marks and scratches and lacerations across his torso and even right hand and forearm are consistent with having been inflicted by a large animal with prominent canines. There were areas of significant bruising noted, such as on the upper anterior left arm, and over his right hand and forearm, the latter associated with increased decomposition relative to the rest of his body, as can accompany traumatized and bruised tissues. The majority of his wounds appear to have been postmortem, however. In my opinion, this man died as a result of the severe injuries received in the attack by a large animal, most probably a grizzly bear, with death a result of blood loss. Toxicology studies are pending at the time of this report.

Disposition of Evidence

Hairs from clothing (divided into those with roots and those without), swabs for possible saliva, clothing samples from apparent bite wounds, remnants of clothing and possessions all released to Yellowstone National Park Rangers following autopsy.

Vitreous samples had been obtained prior to autopsy, but vitreous still remained so additional samples were obtained, plus blood pulled from the aorta and sections of liver are sent to AIT toxicology laboratories. Maggots and fly egg samples were procured to be forwarded for entymological studies.

Photographs taken by TLB and Colette Daigle-Berg.

Body released for funeral home to prepare and send back to family.

Thomas L

Thomas L. Bennett, M.D.