


GIACOMINI PROPERTY TO BE CONSIDERED FOR EXCHANGE (0.31 ACRES +/-) PORTION OF APN 119-240-65




NPS PROPERTY TO BE CONSIDERED FOR EXCHANGE (4.30 ACRES +/-) PORTIONS OF APN'S 119-040-26 119-240-66 119-240-75

LEGEND



GIACOMINI PROPERTY



NPS PROPERTY TO BE CONSIDERED FOR EXCHANGE




GIACOMINI PROPERTY TO BE CONSIDERED FOR EXCHANGE

GENERAL NOTES:

1. Property ownership data compiled from deeds, plats, surveys, and other source data are

shown on this base. This is not an engineering quality drawing and should be used for general scaling purposes only. Acreages have been derived from deeds, surveys, and office

ESTABLISHED: OCTOBER 27, 1972 MOUNT DIABLO MERIDIAN DATE DRAWN: AUGUST 7, 2003 DATE REVISED: 100 FEET = 34.80 METERSPACIFIC LAND RESOURCES PROGRAM CENTER PACIFIC WEST REGION



UNITED STATES DEPARTMENT OF THE INTERIOR

NATIONAL PARK SERVICE LAND RESOURCES PROGRAM CENTER TITLE:

GOLDEN GATE NATIONAL RECREATION AREA

MARIN COUNTY CALIFORNIA

NPS AND GIACOMINI EXCHANGE