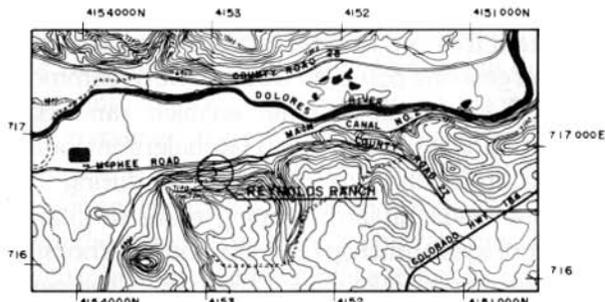


# THE REYNOLDS RANCH

THIS PROJECT WAS UNDERTAKEN BY THE HISTORIC AMERICAN BUILDINGS SURVEY (H.A.B.S.) OF THE NATIONAL PARK SERVICE'S NATIONAL ARCHITECTURAL ENGINEERING RECORD, ROCKY MOUNTAIN REGIONAL OFFICE, IN COOPERATION WITH THE SALT LAKE CITY REGION, BUREAU OF RECLAMATION. UNDER THE DIRECTION OF KATHERINE COLE, CHIEF, DIVISION OF CULTURAL RESOURCES, THIS PROJECT WAS COMPLETED DURING THE SUMMER OF 1981 AT THE HISTORIC AMERICAN BUILDINGS SURVEY FIELD OFFICE, CORTEZ, COLORADO, BY JOHN P. WHITE, PROJECT SUPERVISOR (ASSOCIATE PROFESSOR OF ARCHITECTURE, TEXAS TECH UNIVERSITY); STEVEN M. WIESENTHAL, PROJECT FOREMAN (UNIVERSITY OF MARYLAND); PROJECT HISTORIANS, LINDA DISHMAN (UNIVERSITY OF CALIFORNIA, DAVIS), MAUREN L. GERHOLD (PENNSYLVANIA STATE UNIVERSITY) AND LISA B. MAUSOLF (WELLESLEY COLLEGE); ARCHITECTS DEBRA J. BROWN (VIRGINIA POLYTECHNIC INSTITUTE AND STATE UNIVERSITY), DAVID J. INSINGA (VIRGINIA POLYTECHNIC INSTITUTE AND STATE UNIVERSITY); AND STUDENT ARCHITECT DEBORAH REHN HURST (WASHINGTON UNIVERSITY, ST. LOUIS).

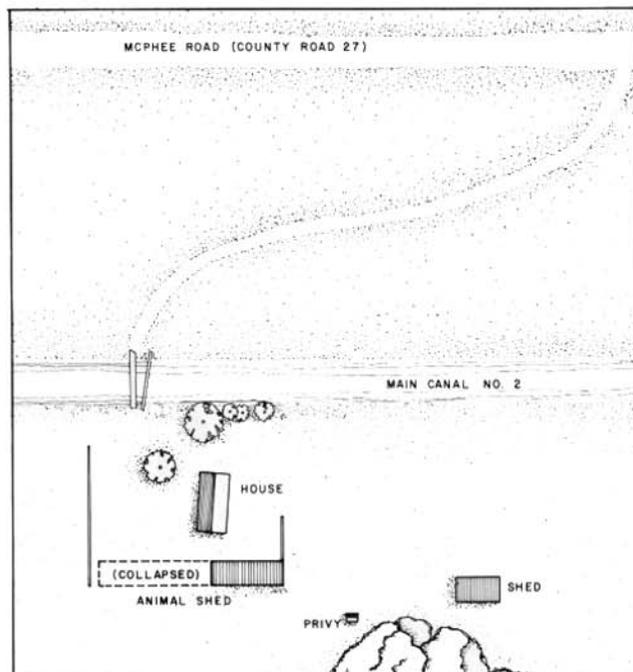
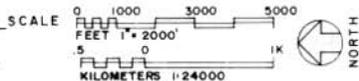
THE REYNOLDS RANCH REFLECTS THE DIVERSITY OF HOMESTEADS WITHIN THE MCPHEE RESERVOIR AREA OF THE DOLORES VALLEY AND IS TYPICAL OF MANY SUBSISTENCE LEVEL RANCHES ESTABLISHED DURING THE 1930'S. SIMPLE IN DESIGN, THE HOUSE WAS CONSTRUCTED IN 1934 BY LESLIE REYNOLDS WITH LUMBER FROM THE NEARBY MCPHEE LUMBER MILL.

UTM REFERENCE 12/716790/4152860

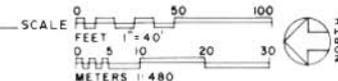


## LOCATION MAP

ADAPTED FROM USGS MAPS DOLORES WEST, COLORADO, 1965 AND TRIMBLE POINT, COLORADO, 1965 QUADRANGLES



## SITE PLAN



DRAWN BY JOHN P. WHITE, DEBORAH REHN HURST AND STEVEN M. WIESENTHAL

NAME AND LOCATION OF STRUCTURE

## REYNOLDS RANCH

DOLORES VICINITY

MONTEZUMA COUNTY

COLORADO

SURVEY NO.  
HABS  
CO-37

HISTORIC AMERICAN  
BUILDINGS SURVEY  
SHEET 1 OF 4 SHEETS

SCALE OF COORDINATE  
SHEET NUMBER

DOLORES VALLEY PROJECT 1981  
NATIONAL ARCHITECTURAL AND ENGINEERING RECORD  
ROCKY MOUNTAIN REGIONAL OFFICE, NATIONAL PARK SERVICE  
UNITED STATES DEPARTMENT OF THE INTERIOR

MCPHEE ROAD (COUNTY ROAD 27)