





CULTURAL LANDSCAPE REPORT FOR THE FEDERAL LEFT FLANK AND FISH HOOK SIEGEWORKS PETERSBURG NATIONAL BATTLEFIELD

SITE HISTORY, EXISTING CONDITIONS, ANALYSIS AND TREATMENT

CULTURAL LANDSCAPE REPORT FOR THE

FEDERAL LEFT FLANK AND FISH HOOK SIEGEWORKS

Petersburg National Battlefield

Site History, Existing Conditions, Analysis and Treatment

Prepared by:

Roger Charles Sherry, Cultural Landscape Architect University of Virginia School of Architecture Charlottesville, Virginia

Project Manager:

Eliot Foulds, Historical Landscape Architect National Park Service Olmsted Center for Landscape Preservation Brookline, Massachusetts

October 2004

anning	sted Center for Landscape Preservation promotes the preservation of significant landscapes through resonant stewardship, and education. The Center accomplishes its mission in collaboration with a network of pagnational parks, universities, government agencies and private nonprofit organizations.	earch, rtners
9 Warre rooklin 27.566.10	Center for Landscape Preservation on Street e, Massachusetts 02445 689 rww.nps.gov/frla/oclp.htm>	
uthors a ot be m	on Credits: Information in this report may be copied and used with the condition that credit is given to tend the Olmsted Center for Landscape Preservation. This report has been prepared for in-house use, and ade available for sale. Photographs and graphics may not be reproduced for re-use without the permissions or repositories noted in the captions.	l will

CONTENTS

LIST OF FIGURES	v
PREFACE	xi
INTRODUCTION	I
Purpose of this Report	I
Study Area	I
SCOPE OF WORK AND METHODOLOGY	I
HISTORICAL OVERVIEW	3
FINDINGS	4
Figures - Introduction	7
SITE HISTORY	II
Pre-History to the Civil War	II
CIVIL WAR PERIOD	13
Post Civl War Period	46
Preservation Period	51
Figures - Site History	63
EXISTING CONDITIONS	99
FORT WHEATON	100
FORT URMSTON	101
FORT CONAHEY	102
FORT FISHER	103
BATTERY 27	105
FORT WELCH	106
FORT GREGG	107
Figures - Existing Conditions	109
SIGNIFICANCE AND INTEGRITY	129
CURRENT NATIONAL REGISTER STATUS	129
EVALUATING THE MILITARY SIGNIFICANCE OF THE FEDERAL LEFT FLANK AND FISH HOOK SIEGEWORKS	130
FIGURES - SIGNIFICANCE AND INTEGRITY	133
LANDSCAPE TREATMENT	137
Threats to Earthworks Preservation	137
REACHING CONSENSUS ON VEGETATION MANAGEMENT	141
SUMMARY OF CBA ALTERNATIVES	144
SCHEMATIC DESIGNS FOR THE FEDERAL LEFT FLANK AND FISH HOOK SIEGEWORKS	162
FIGURES - LANDSCAPE TREATMENT	181
SOURCES	195
APPENDICES	199
NOTES	241

CULTURAL LANDSCAPE REPORT FOR FEDERAL LEFT FLANK AND FISH HOOK SIEGEWORKS - PETERSBURG NATIONAL BATTLEFIELD		

LIST OF FIGURES

- **Figure 1.1:** Study area for Federal Left Flank and Fish Hook Siegeworks. The study area of this report was once intended as part of a National Park Service tour road system organized to feature both Union and Confederate fortification surrounding the city of Petersburg, Virginia. Graphic adapted from Petersburg National Battlefield's 1941 Master Plan.
- Figure 2.1: Detail from a map of the vicinity of Petersburg Virginia. John Wood, c. 1829. This map depicts most of Dinwiddie County's streams. A scarcity of roads is also evident. The place-name 'Indian Town Creek' is derived from a Native-American village, once located just upstream from Petersburg on the Appomattox River. The study area, occupying an area between two watersheds, is read as high ground. Confederate forces recognized the strategic value of this area when constructing fortifications early in the course of the Civil War. Courtesy Virginia State Library.
- **Figure 2.2:** Detail from 1827 map of Petersburg, emphasizing regional hydrology and Petersburg's relationship with its waterfront. Isham Hargraves, Dinwiddie Co. Surveyor. Courtesy Dinwiddie County Court House. Photo by Roger C. Sherry.
- Figure 2.3: Keiley Map. This map of 1854 clearly indicates the Boydton Plank Road, its toll gate and mile markers, measuring distances from Petersburg shown in the upper right. As crude as it may be, such a map would have been of service to Frederick Law Olmsted on his horseback ride south of Petersburg in 1853, a trip during which he became lost amongst the old fields and Loblolly Pines. Boydton Plank Road would eventually become a segment of modern day U.S. I. Courtesy Virginia State Library.
- **Figure 2.4:** Five railroads emanated from Petersburg in 1864, forming a nexus of commerce and transportation. Graphic by Roger C. Sherry.
- Figure 2.5: The earthen defenses of the Dimmock Line, built in part with slave labor, encircled Petersburg for over ten miles and included fifty-five artillery batteries. Graphic by Roger C. Sherry.
- **Figure 2.6:** Rows of sharpened stakes placed out in front of fortification were used to help repel an attacking force. Library of Congress.
- Figure 2.7: As artillery barrages reduced its masonry surfaces to rubble, Fort Sumter was revetted with gabions filled with cotton and sand effectively making it into an earthen fortification and more resistant to attack. Library of Congress
- Figure 2.8: A typical Signal Corps lookout perched atop a pine tree commands a view of the surrounding terrain. Harper's Weekly 5 November 1864.
- **Figure 2.9:** Print of Union troops arriving by train at the front 'before Petersburg.' The railroad quickly became a vital component of General Grant's siege on Petersburg, rushing men and material to the front lines. Frank Leslie's Illustrated Newspaper. 22 October 1864.
- **Figure 2.10:** Federal troops heated captured southern rails over fires fueled by cross-ties, then bent them into forms popularly known as 'Grant's hairpins.' Harper's Weekly 31 December 1864.
- Figure 2.II: Print of U.S. Military Railroad on trestle. While the railroad responded to demands of the camps and adapted to their position, it simultaneously conformed to the topography of the landscape. Harper's Weekly, 5 November 1864.
- Figure 2.12: Federal troops cutting a railroad through dense forests south of Petersburg. Frank Leslie's Illustrated Newspaper. 1 October 1864.
- **Figure 2.13:** This pontoon bridge carried the Army of the Potomac towards Petersburg in June of 1864. Patriot Publishing Company.
- **Figure 2.14:** The landscape surounding Petersburg was devastated by the armies to create fields of fire and to provide materials for construction. Library of Congress.
- **Figure 2.15:** Sap rollers provided cover from sharpshooter's bullets as soldiers dug new trenches and traverses into fields of fire. This work was often accomplished at night. Alfred R. Waud, July 1864.
- **Figure 2.16:** Clumps of trees stood as remnants of the previous forest amidst a changing landscape of militarized terrrain around Petersburg. Harper's Weekly 5 November 1864.
- **Figure 2.17:** Bombproofs built of logs and soil protected soldiers from artillery blasts, flying shrapnel, exploding shells and inclement weather. Library of Congress.
- Figure 2.18: Sharpshooters and pickets hunkered down in makeshift rifle pits dug in advance of the fortified lines. Harper's Weekly, 5 November 1864.

- Figure 2.19: Soldiers in the trenches were acutely aware of incoming sniper fire which was deadly accurate. Notice soldier pointing to the hole in his hat. Harper's Weekly 24 September 1864.
- Figure 2.20: New agents from northern papers hawked headlines along rail sidings and behind the camps. Library of Congress.
- Figure 2.21: Advertisements featuring prosthetics appeared regularly in newspapers and weeklies. This ad appealed directly to Civil War veterans. Frank Leslie's Illustrated Newspaper, 22 February 1865.
- **Figure 2.22:** This photo taken by Alexander Gardner shows an officer's tent adorned with pine boughs and foliage from the surrounding forest to create shade and 'individualize' the accommodations. Dover Press.
- Figure 2.23: Camp amusements took many forms; here a popular game of ten pins was improvised from a log frame that was sometimes used as a gallows to execute deserters. Frank Leslie's Illustrated Newspaper, 3 Deccember 1864.
- Figure 2.24: Cockfighting was not generally sanctioned on Union lines. Alexander Gardner captured this rare scene on the Petersburg front. August 1864. Dover Press.
- Figure 2.25: The Union 9th Corps passes the small Meeting House at Poplar Spring en route to Peebles farm. Frank Leslie's Illustrated Newspaper, 22 October 1864.
- Figure 2.26: Colonel Norval Welch mounts the parapet while leading the 5th Corps charge on Fort Archer. He is fatally shot a moment later. Harper's Weekly, 22 October 1864.
- Figure 2.27: Federal troops arrive at Warren Station to fight at Peebles farm 30 September 1864. Harper's Weekly, 22 October 1864.
- Figure 2.28: Following the Battle of Peebles Farm, Union Engineers directed construction of Fort Welch. The ruins of the Peagram house are situated just beyond the construction. Harper's Weekly, 5 November 1864.
- Figure 2.29: This front page engraving and its acompanying story, appeared thee weeks after the Battle of Peeble's Farm. It depicts both the approach of the 9th Corps as they passed the meeting house and the charge on Confederate Fort Archer. The battle also referred to as the "Battle of Poplar Spring Church." Frank Leslie's Illustrated Newspaper. 22 October 1864.
- **Figure 2.30:** Harper's Weekly named the 5th Corps assault on Confederate positions at Peeble's farm the "Battle of Peebles Farm." The story and engravings appeared in the October 22 issue the same day as Harper's rival, Frank Leslie's Illustrated Newspaper. Harper's Weekly 22 October 1864.
- **Figure 2.31:** Union engineers created this map of existing fortifications early during the winter of 1864-1865. The map shows the original square footprint of Fort Fisher prior to its expansion. The map does not show the signal tower on Peebles farm which was not yet completed. Graphic shows Fort(s) Urmston, Conahey, Battery 27, Welch, and Gregg, the focus of this report, as part of a larger system of Union fortification penetrating into Confederate territory. National Archives.
- Figure 2.32: This group of Federal engineers posed for the camera in front of their tent at Petersburg, 1864. Library of Congress.
- **Figure 2.33:** This tracing of the original design for Fort Fisher shows its original four-sided configuration prior to expansion. Petersburg NB park archives.
- Figure 2.34: The dentate western face of Fort Gregg, shown in this measured 1864 tracing, covered over a 200 degrees battlefield terrain. Courtesy Petersburg NB archives.
- Figure 2.35: This map drawn under the direction of Colonel Michler following the end of the war in 1865, depicts with precise detail the existing terrain and final development of the Federal Left Flank and Fish Hook Siegeworks. Petersburg NB archives.
- **Figure 2.36:** This engraving, probably made from a photograph taken in early 1865 from the nearby signal tower on Peeble's farm, shows work underway on Fort Fisher's expansion into a four-bastioned fort the largest dug on the Union siegelines surrounding Petersburg. The Confederate camps, the Southside Railroad and Petersburg's steeples are visible in the distance. Library of Congress.
- **Figure 2.37:** This photograph taken from the Union Signal Corps' tower at Peebles' farm, clearly documents the heavily slashed woodland north of the Federal Left Flank. Notice the casemate openings for artillery built into the fort, which was unusual for an earthern fort. Also evident is the log palisade which served as a traverse dividing the fort. The construction activity south of the fort is also interesting. Library of Congress.
- **Figure 2.38:** This photograph shows the picturesque cabin of Colonel Michler, Commanding 50th N.Y. Engineers at Petersburg. Patriot Publishing.

- **Figure 2.39:** This axonometric sketch of the 50th N.Y. Engineer's camp at Petersburg depicts the structures, organization, facilities and landscape of the site that eventually became the Poplar Grove Cemetery. Virginia Historical Society.
- **Figure 2.40:** The headquarters tent of the 50th N.Y. Engineers is shown here covered in laurel. It resembled a topiary complete with Gothic arches and official insignia. Library of Congress.
- **Figure 2.41:** This chapel, considered the centerpiece of the Engineers' camp, functioned as both a religious and seccular venue. Dover Press.
- **Figure 2.42:** This view taken, in the aftermath of war, typifies the scene found at Petersburg in the late spring of 1865. Library of Congress.
- **Figure 2.43:** This brochure was privately printed as Petersburg's first battlefield tour guide. It included train timetables, advertising, and a site map by Major Michler of the U.S. Army Engineers. Library of Congress.
- Figure 2.44: This photo of the Union signal tower, also documents the devastated conditions of the Peebles farm following the end of the war. Note the razed buildings and standing chimneys and hewn timbers. Library of Congress.
- **Figure 2.45:** This dwelling, named 'Fort Fisher Farm' was built from timbers salvaged from the Federal signal tower by William Lemuel Peebles. The scale of the square porch supports is similar to the dimensions of the timbers used on the tower. Note the billygoat on the front walk. University of Virginia Special Collections.
- **Figure 2.46:** This genre scene from the 20 July 1867 edition of Harper's Weekly depicts the common practice of reusing battlefield landscapes for agriculture. Art such as this, which in this case was accompanied by poetry, promoted sectional healing after the war. Harper's Weekly.
- **Figure 2.47:** This Quartermaster Corps site plan shows land identified for aquisition in the area of Fort Urmston. Petersburg NB archives.
- **Figure 2.48:** This map from 1931 shows proposed park taking lines and the southern parapets of Fort Urmston eclipsed by a fence and a schoolhouse. Pencil lines tentatively deliniate an intended course for the NPS Flank Road that would not be completed until 1963. Petersburg NB archives.
- **Figure 2.49:** This working plan for the 'Fort Urmston Area' of the fledgling Petersburg National Military Park shows the limited extent of the real estate holdings planned for this outlying area. Being within a stable rural area, only the fortifications themselves were identified for aquistion, leaving little buffer against future development. Petersburg NB archives.
- **Figure 2.50:** This photograph show CCC crew members removing dead limbs at Fort Fisher. Petersburg's CCC camp was comprised of World War I veterans. Petersburg NB archives.
- **Figure 2.51:** This photograph taken during April of 1934 shows CCC members 'plugging' Bermudagrass into the parapets of Fort Welch. In addition to the Bermudagrass, it appears that small shrubs have been planted on the berm. Note the mid-succession pines in the background. Petersburg NB archives.
- Figure 2.52: This image taken on 19 April 1934, shows Flowering Dogwood (Cornus florida), in bloom within the understory vegetatation on Fort Fisher's peneplane. Petersburg NB archives.
- **Figure 2.53:** This view of Fort Welch's eastern parapet clearly shows the fish Hook access road to the right, mid-succession pines and hardwoods with a cleared understory immediately surrounding the historic fortifications. The back of the original photo is given the caption, 'clearing complete.' Petersburg NB archives.
- Figure 2.54: This aerial photograph, taken on 28 March 1937, documents the character of the landscape surrounding the Federal Left Flank and Fish Hook Siegeworks shortly after the NPS began its stewardship of the property. Patterns of tilled fields, pasture, young forest and woodland are apparent. The path from Fort Fisher west to Fort Welch is especially clear. This photo was taken prior to the construction of the final segment of Flank Road in this area. National Archives. FG6-64.
- **Figure 3.1:** Detail of USGS Quadrangle map for Petersburg, Virginia. This map helps to establish the landscape context for the existing conditions of the historic Federal Left Flank and Fish Hook Siegeworks. United States Geological Survey.
- **Figure 3.2:** Diagram documenting land-use patterns at the Federal Left Flank and Fish Hook Siegeworks, 1998. Roger Sherry.
- **Figure 3.3:** This aerial photograph taken from 3000 feet shows the arc which gives the Fish Hook area of the park its popular name. This illustration shows how something as abstract as a property line will result in a tangible pattern on the landscape. Photo by author.

- **Figure 3.4:** Storm induced blow-down of large caliper trees such as this on the parapets of Fort Fisher create a potentially dangerous condition for visitors and work to destroy the physical integrity of the historic earthworks. Photo by author.
- Figure 3.5: Chart excerpted from 'Assessment of the Principal Earthworks Federal Fish Hook Line, Petersburg, Virginia.' Prepared June 1998 by NPS Cultural Resources GIS, Washington, D.C.
- **Figure 3.6:** This aerial view looks north toward the newly constructed steel recycling plant, now pressing close to the boundary of the Federal Left Flank. Note the arc of the Fish Hook area to the left and foreground. A light dashed line is added to this figure to aid visibility. Photo by the author.
- **Figure 3.7:** This aerial view of Fort Conahey shows its proximity and scale compared to the oversized earthen berm installed by the steel recycling plant. The berm was intended to block the steel plant from view. Fort Conahey and the berm have been outlined with a light grey line for visibility. Photo by the author.
- **Figure 3.8:** Map of existing conditions at Fort Wheaton. Survey and assessment accomplished by NPS Cultural Resources GIS, Washington, D.C.
- Figure 3.9: View of recent residential development situated between Fort Fisher and Fort Wheaton. Additional development such as this can reasonably be anticipated in the future. Photo by the author.
- Figure 3.10: U.S. Army Engineers drawing of Fort Urmston, 1865. Petersburg NB archives.
- Figure 3.11: During the early 1930's, the southern parapet of Fort Urmston was leveled to provide a level setting for a school house associated with the St. John's Catholic Church. Petersburg NB archives.
- Figure 3.12: U.S. Army Engineers plan of Fort Conahey, 1865. Petersburg NB archives.
- **Figure 3.13:** This drawing by Alfred Waud, made in 1864, shows Fort Conahey's casemated design, upper level and interior traverse, all constructed of heavy timber. Taking notice of the great quantity of timber used in the construction of this fort, it is easy to see how valuable these materials would have been to local residents during the austere years following the war. The salvage of these timbers, of course, led to the fort's deterioration. Library of Congress.
- **Figure 3.14:** This photograph shows the upper section of the Chaparral Steel Recycling Plant, from a vantage point within the interior of Fort Conahey. As is apparent in this view, the facility looms high above the new earthen berm intended to screen the view. Photo by the author.
- Figure 3.15: Oblique aerial photograph of Fort Fisher from the north, looking south. This view establishes a context for Fort Fisher's current setting, amidst blocks of woodland, bordered by Flank Road to the south and Church Road to the west. The cleared land of the steel recycling plant is seen in the foreground to the left. A light grey line has been added to this graphic to aid in visibility of the fort. Photo by the author.
- **Figure 3.16:** Map of existing conditions at Fort Fisher. Survey and assessment accomplished by NPS Cultural Resources GIS, Washington, D.C.
- **Figure 3.17:** The interpretive wayside at Fort Fisher welcomes visitors arriving from Flank Road. Recently, tall pines have blown down onto parapets and across ditches. Photo by the author.
- **Figure 3.18:** This view of Fort Fisher's southwest bastion shows the original ditch filled with soil to create a ramp for park maintenace vehicles. Photo by the author.
- **Figure 3.19:** This view looks east into the standing water of Fort Fisher's southern ditch where a pine tree has recently been up rooted by strong winds. Flank Road is seen to the right. Photo by the author.
- **Figure 3.20:** This sign is located at the western terminus of Flank Road at its intersection with Church Road. The sign is a bit misleading in that it disregards the NPS land holdings comprising, Battery #27, Fort Welch, Fort Gregg (US) and Fort Wheaton further to the west. These westernmost sites must be visited on foot. Photo by the author.
- **Figure 3.2I:** This aerial view of the Fish Hook access trail shows the thin strip of trees between cultivated and fallow farm fields, which form an arched void above the trail. Photo by the author.
- Figure 3.22: This photograph shows the open fields north of the rifle pits parallel to the Fish Hook trail. These remote earthworks offer a more secluded and contemplative experience than the earthworks along Flank Road. Photo by the author.
- Figure 3.23: Map of existing conditions at Battery #27. Survey and assessment accomplished by NPS Cultural Resources GIS, Washington, D.C.
- **Figure 3.24:** Map of existing conditions at Fort Welch. Survey and assessment accomplished by NPS Cultural Resources GIS, Washington, D.C.
- **Figure 3.24:** Map of existing conditions at Fort Gregg. Survey and assessment accomplished by NPS Cultural Resources GIS, Washington, D.C.

Figure 4.1: Union wagon train entering Petersburg 2 April 1865. Edwin J. Meeker. For its role in the Union 'Breakthough' on April 2nd, the Federal Left Flank and Fish Hook Siegeworks are closely associated with what the Civil War Sites Advisory Commission considers a 'Class A' Civil War battle, owing to the decisive influence on both the Appomattox Campaign, and to the course of the war.

- Table 5.1 CBA Vegetative Treatment Alternatives.
- Table 5.2 CBA Factors and Ranges.
- Table 5.3 CBA Site Specific Evaluation of Alternatives at Petersburg's Federal Left Flank and Fish Hook Siegeworks.
- Table. 5.4 CBA Preferred Alternatives
- Table 5.5 Practicable Taxonomy of Plant Species for Federal Left Flank and Fish Hook Siegeworks.
- **Table 5.6** Conceptual Landscape Treatment Drawings. All drawings by the author.

- Figure 5.1: Proposed Site Plan of Fort Urmston and Fort Conahey.
- Figure 5.2: Proposed Site Plan of Fort Fisher.
- Figure 5.3: Proposed Site Plan of Fort Welch and Fort Gregg.
- Figure 5.4: Proposed Site Plan of Battery 27 and Fort Wheaton.
- Figure 5.5: Elevation of Parapet Overlook.
- Figure 5.6: Section of Parapet Overlook.
- Figure 5.7: Section-Elevation of Sally Port Bridge and Access Ramp.
- Figure 5.8: Section-Elevation of Sally Port Bridge Typical.
- Figure 5.9: Section through Grove Typical.
- Figure 5.10: Sections and Details: Raised Wooden Walkway, and Above Grade Stone Dust Trail.
- Figure 5.11: Section and Details: Wooden Gun Platform with Ramp to Stone Dust Trail, Minimum Ground Disturbance Planting Detail, Resident Tree Log Bench, Rustic Interpretive Signage, Rustic Fencing.
- Figure 5.12: Construction and Joinery Detail.
- Figure 5.13: Extant Tree Schedule.
- Figure 5.14: Tree Recycling Schedule.

CULTURAL LANDSCAPE REPORT FOR FEDERAL LEFT FLANK AND FISH HOOK SIEGEWORKS - PETERSBURG NATIONAL BATTLEFIELD		

PREFACE

This cultural landscape report (CLR) was initiated during 1998, intending to provide resource managers at Petersburg National Battlefield with guidance and support in their effort to preserve the astounding collection of Civil War earthen fortifications that are a part of the park's Western Front Battlefield. The Olmsted Center for Landscape Preservation was tasked with the CLR project, entering into a cooperative agreement with the University of Virginia (U.Va.) to move the work forward. Roger C. Sherry, Cultural Landscape Research and Design Fellow, U.Va., began work during June 1998. In March 2000, Mr. Sherry's research and writing was complete, his work was later edited, and a final draft of the report was distributed to the park during June 2000.

Finalizing the CLR in 2000 appeared premature as staff from the park and the National Park Service Northeast Region labored over an Environmental Assessment (EA) outlining the various vegetation management alternatives and their relative impacts on earthworks throughout the park. Based on the research completed in preparation of the CLR, the Olmsted Center was invited to participate in the development of the EA for public review and comment. The EA process was concluded on 13 June 2002 with the publication of a Finding of No Significant Impact (FONSI) for the park's preferred alternative (see Appendix E).

The landscape treatment recommendations found in the CLR are not reiterated in the park's preferred alternative published in the EA, the park choosing to make its own choices based on a more intimate understanding of the property and its visitors. Nevertheless, both the EA preferred alternative and the CLR recomendations share a general approach toward the management of vegetation on earthworks that is philosophically compatible.

Earthworks management guidance published during the past twenty years has generally favored leaving forested earthworks alone, using the overhead canopy of leaves, layer of forest litter, and network of subsurface roots to protect steep earthen embankments from erosion. Yet, as trees age and grow larger, they become less stable. At Petersburg National Battlefield, large canopy deciduous trees have become much like sails in high winds, pushing against tall tree trunks to lever out massive rootballs, displacing several cubic yards of soil and stone, causing significant damage to the historic earthworks. It was understood that it was the park's preference to remove the threatening trees and woody vegetation and to plant fast germinating and reliable non-native vegetative cover on the earthworks at the start of the CLR project. It was also understood that agency guidelines exist indicating that native plants should be considered for projects such as this. With this in mind, the Olmsted Center was asked to review current practices and evaluate management alternatives with the objective of outlining a site-specific preservation treatment strategy effectively balancing natural and cultural values.

The most contentious issue addressed in the course of this project was the park's proposed use of non-native turfgrasses to revegetate the earthworks following the removal of woody plants. The park had used this approach at its Battery V and Fort Wadsworth areas during the mid-1990s and by 1999, due to increased mowing height and decreased mowing frequency, had seen the successful colonization of a variety of native grasses, native broadleaved plants, as well as of non-native species. In contrast, nearby Fort Harrison, belonging to the Richmond National Battlefield Park, had been more rigorously managed to encourage native plants during the same time period. These measures have included the use of controlled burns, and other labor intensive methods. On our examination and evaluation of the two park areas, we discovered similar outcomes, including thriving mixes of both native and non-native species. Due to the lengthy establishment periods documented for native grasses and forbs, and the availability of nearby examples where two divergent approaches had yielded similar results, we found that staff at Petersburg National Battlefield had made reasonable choices in protecting the historic earthworks from erosion.

Without periodic over-seeding and continual maintenance to ensure the dominance of turf cultivars, Petersburg National Battlefield's experience has demonstrated that populations of native grasses and broadleaved plants growing on earthworks increase proportionally over time. Conversely, plantings of strictly native plants inside the earthworks parcels are subjected to inexorable pressure from the surrounding humanized landscape, resulting in the same mixed ends, though by different means.

In retrospect, the vegetation management recommendations provided in the CLR have been greatly influenced by the park staff's success in effectively managing these fragile resources. The resource managers at Petersburg National Battlefield have placed their highest priority on the preservation of these earthen landforms, which are the parks most significant resources, their preservation serving as the reason that the park was established in 1926. A secondary priority has been to make these earthworks accessible to the public, so that something may be learned by visiting. Thus, the EA preferred alternative calls for earthworks with high interpretive potential, generally those resources adjacent to a public roadway, to be cleared of woody vegetation and revegetated with grass cover. Where earthworks are further from a public road, or otherwise promising less of educational value, forest cover will be retained, removing only those trees that because of their size or health, pose an immediate threat to the earthworks.

If there is a lesson to be learned from this project, it would be to emphasize the critical need for site specific-landscape preservation solutions that protect resources, that are practical in application, and operationally sustainable. Finalizing this report helps to document a case study where experienced park mangers, confident in their ability, and sure in their intentions, have successfully integrated theory with practice to preserve cultural resources for future generations.

ACKNOWLEDGEMENTS

This report would not have been possible without the combined support and assistance of the National Park Service and the University of Virginia. Within these two organizations are many individuals who contributed to this effort.

This project owes special recognition to Superintendent Mike Hill and his staff at Petersburg National Battlefield for assistance and cooperation during many site visits to the earthworks. In particular, Resources Manager Dave Shockley, GIS Specialist Richard Easterbrook and Park Historian Chris Calkins, who reviewed early drafts and offered important contributions to the war-time narrative. Maintenance Chief Ed Baron, Lucia Camper, Leroy Bobbit and Richard Underwood, offered their assistance, expertise and friendly encouragement. Superintendent Myra Harrison and her administrative staff at Fairsted, the Frederick Law Olmsted National Historic Site, have provided the essential support to the Olmsted Center for Landscape Preservation which has made this collaborative effort successful. Charles Pepper, Acting Director of the Olmsted Center during the term of this project, was an active member of the project team, providing critical review and direction to many of its recommendations. His support, personal interest and patience cannot be overstated. This support is also shared by Robert Page, the Olmsted Center's new Director, who took a part in early meetings involving this project in his former capacity as the Program Manager of the NPS Park Cultural Landscape Program in Washington, D.C. And special thanks to the congenial staff of the Olmsted Center in Boston and at Fairsted, especially horticulturist Barbara Keene for her valued advice and assistance.

Other individuals within the National Park Service have also invested considerable time in this project. We would like to recognize Betty Janes, Patrick MacDonald and Steve Whissen of the DSC, and Dave Reynolds, and Shaun Eyring at the Philadelphia Support Office, who all reviewed and offered valuable suggestions for this report. A special salute is due David Lowe and his team at Cultural Resources GIS-WASO, for a thorough survey and assessment of the earthworks, and his insightful critique of early drafts of this document

To colleagues on faculty and staff at the University of Virginia School of Architecture, I wish to express my sincere appreciation. Professor Daniel Bluestone, who served as the university's principal investigator for the UVa./NPS cooperative agreement during 1998-99, Elizabeth Fortune, Associate Dean of Finance and Administration who skillfully managed all budgetary matters, and to Jake Thaxton, John Vigour, Mare Hunter, Sandy Reese, Craig Crockett Davis, Jayne Riew, Rodrigo Abelia, and James Lamey- who all generously gave their time and technical support. Within the Department of Landscape Architecture I was fortunate to exchange information through countless conversations with distinguished faculty, especially Professor Elizabeth K. Meyer, current principal investigator for the cooperative agreement, whose door was always open for advice, guidance and careful insight. Special thanks to Professors, Elissa Rosenberg, Nancy Takahashi, Mary Hughes, Julie Bargman, Warren T. Byrd Jr., Reuben Rainey, and Will Rieley, who provided a valuable source of expertise.

Many others at the University of Virginia contributed to this effort. In particular, Bill Bergen, Assistant Dean of Administrative Services at the School of Law, who shared with me his extensive personal library as well as his vast knowledge and enthusiasm for Civil War history. For his sharp-shooter observations and additions to the historical narrative I am indebted. I also wish to express my appreciation to Professor Ed Ayers of the History Department for his critical reading of the site history and generous contribution of time, encouragement and support of the project.

Throughout the term of this project I was ably assisted by archivists and librarians. I thank all who aided my search at Virginia State Library, the National Archives and Records Administration, and the Library of Congress. Fortunately, Jack Robertson and the professional staff of Fisk Kimball Fine Arts Library at the School of Architecture was always close by with suggestions and assistance, as was Walter Newsome, David

Kazen and Pauline Page of the University of Virginia's Alderman Library. Heather Moore and Felicia Johnson offered immense help while plumbing the depths of Alderman's Special Collections. I am also appreciative of Judy Thomas, Assistant Director of the Robertson Media Center at Clemmons Library; and her competent staff- especially Technical Director, Michael L. Tuite Jr., who skillfully helped catalogue a trove of graphic images. A successful foray through centuries of deeds and documents at Dinwiddie County Courthouse was possible only with careful direction from Deputy Clerk, Sylvia Cravath. Rosy Rash, Curator of Collections at Petersburg Museums and Thomas Chance, classics scholar at University of California at Davis, provided me with access to obscure yet vital information. A very special thank you is reserved for Katherine Towson, landscape architect of Cambridge Massachusetts. who enhanced this work with invaluable design critique and an unerring attention to editorial detail.

For technical advice in developing treatment recommendations I must thank several knowledgeable specialists from various disciplines who shared their time in consultation. Particularly, Kevin Heffernan, Stewardship Biologist with the Virginia Department of Conservation and Recreation, Professors, Lloyd Hipkins, Carole Cramer and Houston Couch of the Department of Plant Pathology at Virginia Polytechnic Institute, Dr. Chris Peterson at University of Georgia, Virginia Department of Transportation Engineers, Bill Mills, Amelia Tucker and Bill Watson, and Mark Fieley, Horticulturist and native grass specialist with Ernst Seeds, Meadville, Pennsylvania. And finally, a tip of the wings to Carmine Giardina, daring bush pilot of Central Virginia Aviation, who, defying gravity and FAA regulations, brought me in close-hauled toward the earthworks for sharper aerial photographs.

INTRODUCTION

THE PURPOSE OF THIS REPORT

The need for the following cultural landscape report (CLR) was anticipated by the National Park Service's Petersburg National Battlefield, Denver Service Center (DSC) and Philadelphia Support Office (PSO) to serve as the basis for the preplanning effort directed at the anticipated line-item construction project "Preserve Earthen Forts," (PETE 163-06). In 1998, the park had successfully competed for line-item funding for earthworks preservation based on the incidence of rapidly deteriorating Civil War era earthen fortifications within its boundaries. Agency approval of the earthwork preservation project was based on the park's experience with localized weather events causing many of the mature trees rooted in earthen parapets to topple in the wind, in the process disturbing tons of soil comprising the cultural resource.

Yet the intent of the preservation project to remove most of the mature forest trees, ran counter to advice that earthworks are generally most stable under a forest canopy. Further, the local park's preference to revegetate the cleared earthworks with common turfgrasses contradicted a movement within the agency towards an expanded use of native plants. The following report was thus conceived amidst such intra-agency debate, out of the hope that additional study might help resolve some of the heretofore intractable issues surrounding the management of these unique and valuable resources.

STUDY AREA

The focus of this report are seven earthen fortifications and their connecting trenches and breastworks, situated southwest of Petersburg in Dinwiddie County, Virginia. These fortifications, in aggregate, comprise approximately ten acres, consisting of the lands in this area that the NPS has managed to acquire and retain under its stewardship. These outlying fortification are only a small portion of the once vast system of Union fortifications ringing the small city in early April of 1865. These earthen structures are, moving across the study area from east to west; Fort Urmston, Fort Conahey, Fort Wheaton, Fort Fisher, Battery 27, Fort Welch and Fort Gregg(U.S.). Though not an historical name, park maintenance crews have given this area its nickname "The Fishhook," which has persisted. The success of this placename is owed to the shape that these parcels present in plant view (Figure 1.1). Hereafter, this report will refer to this area and its resources as the 'Federal Left Flank and Fish Hook Siegeworks.' The 'Left Flank' sub-set of the study area comprised of Fort(s) Urmston, Conahey, Wheaton and Fisher. The 'Fish Hook' portion comprised of Battery 27, Fort Welch and Gregg. This report concludes with recommendations that are intended to be site-specific to this particular place, its physical and administrative circumstances, and should not be made to serve elsewhere.

SCOPE OF WORK AND METHODOLOGY

The original project agreement for this cultural landscape report states the following with regard to scope:

"...protect and preserve selected Civil War earthen forts and breastworks related to the Siege of Petersburg. This will be accomplished by completing a thorough survey of the project earthworks, identifying the major threats to the resource, developing a preferred alternative for a long-term management of the earthworks system, developing a treatment plan that outlines an approach to vegetation management and visitor access and implementing the treatment plan to ensure long-term resource preservation."

National Park Service policies regard the cultural landscape report (CLR) as the primary guide to the treatment and use of a cultural landscape. Based on the historic contexts provided through other historic

I

studies, the CLR normally documents and evaluates the character-defining features, materials, and qualities that make a landscape eligible for the National Register of Historic Places. It analyzes the landscape's development and evolution, modifications, materials, construction techniques, geographical context, and use in all periods, including those deemed insignificant. Typically interdisciplinary in character, it includes documentation, analysis, and evaluation of the historical, architectural, archeological, ethnographic, horticultural, landscape architectural, engineering and ecological data as appropriate. It makes recommendations for treatment consistent with the landscape's significance, condition, and planned use.

In June 1998, The Olmsted Center for Landscape Preservation entered into a cooperative agreement with the University of Virginia - Department of Landscape Architecture, to conduct the research and writing of the CLR for this admittedly obscure landscape. This collaboration has produced a report that includes; an expanded historical narrative, a survey of existing conditions, assessment of surviving details and character-defining features, a review and evaluation of historical significance, landscape treatment recommendations, and schematic designs for visitor circulation and site amenities intended to enhance visitation and historical interpretation.

The historical narrative reaches beyond the immediate and fragmentary study area, encompassing the greater cultural landscape of Petersburg. This narrative overview presents the regional geography and physical development of the area dating from pre-history through Civil War-era military occupations, to the area's political and physical reconstruction. The post-war discussion takes in the resurgence of agriculture and commerce, Czechoslovakian immigration and settlement, and finally, the politics of national park establishment and development.

This report's inventory of existing conditions makes significant use of the work accomplished by the NPS Cultural Resources - Geographic Information Systems program operated out of Washington, D.C. Like the following CLR, the work of the CR-GIS project team was funded as a pre-planning effort serving the anticipated earthwork preservation project at Petersburg. Entitled, *Assessment of the Principal Earthworks*, *Federal Fish Hook Line*, *Petersburg*, *Virginia* (Lowe, et al.), this report provided a survey and assessment of existing conditions, including knowledgeable and valuable technical observations of surviving earthwork details which have been incorporated in this CLR and supplemented with additional narrative and observations.

In assessing the historical significance of the surviving Federal Left Flank and Fish Hook Siegeworks, the following report reviews the subject resources with respect to their capacity to meet the criteria of the National Register of Historic Places program. The project clearly states the intrinsic value of this site, reflecting its strong association with significant military actions, events and individuals, and its ability to yield information relevant to the history of the American Civil War. In addition, the report also makes available to the reader the findings of the Civil War Advisory Commission's Report entitled, *Report on the Nation's Civil War Battlefields* (1993), restating the case that the study area of this report overlaps with two significant battlefields, owing to the decisive events that took place on this site influencing the outcome of the Appomattox Campaign and the greater war.

In developing treatment recommendations, team members were careful to address the concerns of park management as well as agency policy, ultimately attempting to satisfy site-specific needs as well as to conform to a broad national vision regarding the stewardship of cultural landscapes. In this, the CLR project team was assisted by early participation in a planning effort making use of the *Choosing by Advantages* process employed by the agency for important decisions. This exercise, conducted on 11 June 1998 in the Philadelphia Support Office, included park and regional resource management and interpretive staff members. The product of this meeting was an evaluative matrix of various treatments for the seven major earthworks of this study. The matrix considered four alternatives: no action, removal of trees > 12" dbh, removal of all trees and revegetate with tall grass, and finally, management of individual hazardous trees. The relative value of these four

alternatives were rated at each earthwork site for their utility in: preservation, interpretive value, visitor safety, access, sustainability, and effect on other resources. The results found that for the largest and most accessible sites, Fort(s) Urmston, Conahey and Fisher, removal of all trees and revegetation with tall grasses offered the agency the greatest advantages. The exercise also found greater value in managing individual hazardous trees at the remaining four remote sites; Fort(s) Wheaton, Welch, Gregg and Battery 27. These findings were subsequently presented to the Director's Advisory Board (DAB) at its 2 December 1998 meeting in Alexandria, Virginia. The DAB approved the clearing of three earthen forts and the hazard tree management of the remaining four, subject to review of the proposed seed mix specifications developed during the CLR process.

Thus, with direction toward the open vs. forested condition of the earthwork sites decided at a high level within the agency, this aspect of landscape treatment was not revisited within the preparation of the CLR landscape treatments. Rather, the treatment recommendations of this report focus on the selection of appropriate seed mixes for stabilizing earthwork soils, procedures for revegetation and hazard-tree management and finally the development of appropriate and sensitive visitor circulation patterns for all seven of the subject fortifications.

HISTORICAL OVERVIEW

Originally intended to serve only as temporary defenses in 1864, the earthwork fortifications surrounding Petersburg have endured for over one-hundred and thirty-six years. Following the war, the works were abandoned and woodland succession took place. Currently, these surviving forts and breastworks are hidden under mature forest cover. They remain the primary cultural resource in the western range of Petersburg National Battlefield and are the focus of the park's resource management and interpretive programs.

Preservation of the surviving Civil War earthen fortifications of 1864-1865 was established as a primary objective of Petersburg National Military Park with the passage of its enabling legislation:

"Be it enacted by the Senate and House of Representatives of the United States of America in Congress assembled, That in order to commemorate the campaign and siege and defense of Petersburg, Virginia, in 1864 and 1865 and to preserve for historical purposes the breastworks, earthworks, walls and other defenses or shelters used by the armies therein the battle fields at Petersburg, in the State of Virginia, are hereby declared a national military park..."²

Petersburg National Military Park was established in 1926 following decades of unsuccessful local initiatives to create a battlefield park. Between 1929 and 1931, private lands containing earthworks southwest of Petersburg were conveyed to the fledgling park administered by the War Department. In 1933, management and administration of the park was transferred to the National Park Service. From that point until the United States' entry into WWII, the Civilian Conservation Corps engaged in maintenance and conservation efforts at the park which included the clearing of brush from the earthworks for greater visibility, and in planting vegetation to prevent soil erosion. At Petersburg and at other military parks and cemeteries within the park system, non-native species were employed as an exception to the agencies default preference for native plants. Little else was planned or undertaken in the way of memorialization, monumentation or other visitor facilities for the out-of-the-way Left Flank and Fish Hook sites.

During this time, an auto driving tour was designed to lead park visitors out of the main park unit, along the interconnected line of fortifications to interpret the breadth of the struggle that took place here. This tour was made possible by the National Park Service's sponsorship of 'Flank Road' behind the Union lines, and 'Defense Road' behind the Confederate lines. Construction of this road system began during the 1930's, continued sporadically through WWII, and was completed in 1963 with the construction of the Flank Road segment immediately to the south of Fort(s) Urmston, Conahey and Fisher. The completion of this road system, serving as the culmination of a thirty-year planning effort, was overlooked as park management began exploring a

means to divest itself of these outlying properties the following year. In spite of the park's 1926 legislation and valid internal agency arguments against the divestiture, the National Park Service had lost confidence in its ability to manage these isolated parcels, and became concerned that the park's scarce financial resources were better directed to properties with higher visitor counts.

By 1973, most of the earthwork sites outside of the main park unit were transferred to the City of Petersburg. Earthworks situated within the boundaries of neighboring Dinwiddie County were retained by the National Park Service, largely due to that municipalities' unwillingness to commit to their preservation. These earthworks are the subject matter of this report.

The following year, Petersburg National Battlefield hosted a National Earthworks Preservation Conference. The consensus of this 1974 conference was that grass, generically, was the vegetation best suited to stabilizing the earthworks and preventing soil erosion. Yet it was a consensus without consequence, as the park's Dinwiddie County sites remained in deteriorating condition, and were generally forgotten within a second-growth woodland. In the random areas where trees were purposely removed from the earthworks, no substitute vegetation, grass or otherwise, was installed. The historic landforms were exposed to the forces of erosion without the mitigating effects of a plant cover of any sort.

Following the renewed ecological sensitivity of the 1970's, a consultant's report entitled "Vegetative Threats to Historic Sites and Structures," was prepared in 1983 and submitted to the NPS, National Capital Region. This document, directed at the Union earthen forts surrounding Washington, D.C., was the first to promote the use of native grasses for vegetating Civil War earthworks. Six years later, another outside consultant, Andropogon Associates, would argue both in favor of tall native grasses and native herbaceous vegetation, as well as leaving earthworks protected in a forested condition. The resource management staff at Petersburg National Battlefield responded to the Andropogon Associates report by conducting various field trials of its recommendations. Recognizing that these early trials were generally qualitative, the trials were made in goodfaith by the park in the hope that they would offer a practical tool for protecting these threatened resources. Unfortunately, field experience with implementing the recommendations for native grasses at Petersburg National Battlefield was discouraging. The field trials yielded inconsistent results and incurred costs far exceeding that of more conventional and reliable treatments.

Drawing upon their proven track record in preserving the earthworks within the main park unit, the park management and staff at the Petersburg National Battlefield have not supported the recommendations of the Andropogon report for two basic reasons. First, related to the efficacy of tree cover in earthwork preservation, the consultant's recommendation were to leave forested earthworks - forested, making general claims that forest cover offers superior protection for the historic landforms. Yet these recommendations could not be reconciled with Petersburg NB's years of field experience, nor with its interpretive objectives. The second factor leading to the park's rejection of the consultant's recommendations was centered on the claim that the establishment of native grasses and forbs leads to a low-cost and sustainable stewardship of the landforms. The results of park field trials employing native-plants also ran contrary to that assertion, leading park resource managers to discontinue further experimentation with the park's fragile cultural resources.

FINDINGS

The management of the properties which are the focus of this report have long been challenging to the agency. These parcels are a fragment of a larger battlefield, as well as of a larger system of earthworks employed by General Grant to besiege and subdue Confederate forces in this area. The story of these fortifications and the surrounding battles is fundamental to an understanding of the historical events that transpired in 1864-1865, yet using these isolated NPS-owned tracts to convey that understanding remains difficult. This report was

initiated and makes its final conclusions with confidence in the knowledge and skills of the staff at Petersburg National Battlefield. The findings of this report support the park's increased efforts directed at these long-neglected and undervalued resources.

Understandable in part due to the depth of feeling that is tied to the subject matter of the natural environment as well as the material legacy of the Civil War, this project has itself been besieged by intramural controversy. Two fundamental issues frame the debate. The first weighs the relative merits of forest cover versus its risks to the earthworks. The second involves the prescription of replacement vegetation in the event that forest cover is to be removed.

Regarding the primary issue, this report's review of existing research finds forest cover, or alternately a mixture of grasses and herbaceous plants, may both present valid options to resource managers. Given a thriving forest stand, compared to a thriving growth of grasses and forbs, both scenarios offer a practical equivalence in protecting against soil erosion. With reference to its study area, the following report draws the conclusion that the choice between tree cover, or grass cover, should not be made generally, and is a choice more appropriately considered against other management objectives. The forest covering the Federal Left Flank and Fish Hook Siegeworks consists of a second growth woodland characterized by a predominance of mature species greater than twelve inches dbh (12" diameter at breast height- an accepted threshold of risk for trees growing on historic landforms), a significant number of dead and unhealthy "hazard trees," and a sparse understory, including a shrub layer consisting of invasive and nuisance species. This being true on the specific parcels under study, the existing woodland vegetation provides decidedly inadequate erosion protection, affords cover to illegal relic hunters, inhibits circulation, encourages visitors to walk on the historic landforms, and subjects the historic resource to the devastating effects of tree windthrow. Added to these resource management concerns, the existing woodland obscures the visibility of the landforms, inhibiting attempts to actively interpret these important cultural resources. For these reasons, this report supports the management decision, concurred with by the NPS Director's Advisory Board, to remove forest cover from three of the seven fortifications within its study area.

The second contested issue involves the specification of replacement vegetation following removal of forest cover. This amounts to a choice between native and non-native plants, a recurring and unresolved discussion topic within the agency. Recent presidential directives have reissued perennial advice against introducing invasive and exotic species into the environment. Yet a universal prohibition of non-native plants from all federally owned property does not appear to be the intent. Such a prohibition would have implications for the ground of the White House itself (a NPS managed property), including the removal of expansive areas of European and hybrid lawn grasses as well as removal of the famed Rose Garden.

The ten acres comprising NPS holdings of the 'Federal Left Flank and Fish Hook Siegeworks' are surrounded by suburban homes, a church, two cemeteries, and a large steel recycling plant. It is anticipated that any remaining undeveloped property surrounding the earthwork sites will be developed within the next twenty years. The proposal to use native plants on these earthwork sites has not been made employing the argument that in doing so the agency would foster and maintain an island of purely native plants within a background of suburban development. Nor has a justification been made that the creation of such a land-locked preserve at this particular place is a worthy and responsible use of the agency's scarce resources. Rather, what has been argued is that earthworks vegetated exclusively with native species are more environmentally sustainable, effecting superior earthwork preservation as a by-product.

The findings of this report do not support generalizations as to the superior functional utility of plants based on native status. Rather, given the parameters of the proposed preservation project, this report holds the objective of earthwork preservation as primary, considering a plant's characteristics, requirements and ability to revet steep slopes superior to consideration of nativity. As a result of careful and thoughtful assessment, the

findings of this report support the use of <u>both</u> native and non-native plants towards effective and sustainable earthwork preservation. Only aggressive invasive plants should be excluded from the legitimate options available to a resource manager. These aggressive plants comprise a mere three to five percent of all non-native species present in the United States.

Findings also suggest that a convergence of outcomes will occur if the two extremes of the native vs. non-native issue are allowed to play themselves out at Petersburg. Here, as elsewhere in the highly-settled east, the co-incidence of native and non-native species is the norm. Given the place and circumstances, prescribing either a native plant restoration or a non-native monoculture, will procure the same mixed results unless high levels of specialized maintenance is directed at its prevention. This phenomenon has been observed by the managers of Petersburg National Battlefield, where earthworks initially seeded with commercially available turfgrass, have been colonized by a variety of native plants. Without periodic over-seeding and continual maintenance to ensure the success of turf cultivars, the park's experience has shown that populations of native grasses increase proportionally over time. Conversely, attempts to establish a reserve of native plants inside the earthworks parcels would be under constant pressure from the humanized landscape pressing in on all sides, resulting in the same mixed ends, though by different means.

Recognizing this inevitability, early drafts of this report specified a mix of native and non-native plants for revegetating earthworks. In response to comments on early submittals, this final document has been revised to include five seed mix alternatives, ranging from a purely native mix, to three combinations of natives and non-natives, and finally to a mix of commercially available turfgrasses. These five alternatives, developed in consultation with horticulturists, plant pathologists, native plant specialists, stewardship biologists and park resource managers, are currently in the early stages of a field trial at Petersburg NB. The results of theses trial will inform the seed specification for the earthwork preservation project.

This report also developed conceptual design treatments respecting the historical significance and unique characteristics of each of seven fortifications, their inter-connecting breastworks, access routes and adjacent terrain comprising the Federal Left Flank and Fish Hook Siegeworks. Scaled plan drawings depict proposed trails, boardwalks and bridges for visitor access and circulation; as well as proposed plantings, designed to enhance interpretation and views, emphasize and protect significant features and provide shade and a sense of scale. Placement of site amenities such as view platforms, benches, stile crossings, interpretive waysides and perimeter fencing is also shown in plan drawings.

Sections, elevations and detail drawings show conceptual site constructions, planting techniques, and describe proposed fabrication and joinery details. Consideration of significant archaeological resources is reflected in these designs which rely upon 'minimum intervention' methods. To protect historic fabric, trails are built above grade; boardwalks, bridges and observation structures are set on skids and pillow blocks; and proposed tree and shrub planting beds are framed within log crib walls.

Design proposals also consider the value of natural resources on these sites, where several large caliper trees survive as products of a landscape wrought by-war. This consideration identifies several mature, risk-prone trees reserved from earthwork clearing operations, to be utilized in the construction of site amenities. Alternately, in certain areas healthy trees which do not threaten earthworks are proposed to remain, serving to reference significant features and to provide a necessary rest area within a shaded, commemorative grove.

FIGURES - INTRODUCTION

CULTURAL LANDSCAPE REPORT FOR FEDERAL LEFT FLANK AND FISH HOOK SIEGEWORKS - PETERSBURG NATIONAL BATTLEFIELD		

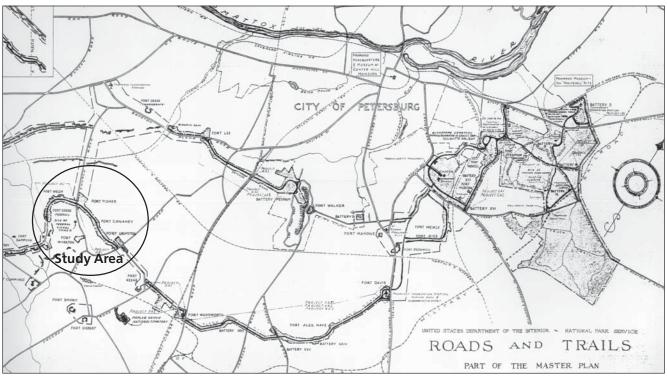


Figure 1.1: Study area for Federal Left Flank and Fish Hook Siegeworks. The study area of this report was once intended as part of a National Park Service tour road system organized to feature both Union and Confederate fortification surrounding the city of Petersburg, Virginia. Graphic adapted from Petersburg National Battlefield's 1941 Master Plan.

Cultural Landscape Report for the Federal Left Flank and Fish Hook Siegeworks - Pet	ersburg National Battlefield

SITE HISTORY

PRE-HISTORY TO THE CIVIL WAR

In 1948, on a farmstead five miles east of Dinwiddie Courthouse, Virginia, archaeologists uncovered a cache of fluted points and snub-nosed scrapers fashioned from variegated chert- the handiwork of Clovis Indians who lived there 10,000 years ago. Upon further investigation, this site revealed a pre-historic tool works- the first ever found east of the Appalachian Mountains- where the 'flaking' of multi-colored stone produced implements essential to survival of the species.³ One hundred centuries passed before the first settlers arrived in the area from England. In 1607, while exploring inland waterways, Captain Christopher Newport encountered a thriving civilization along the margins of the Appomattox River. Navigation was halted by waterfalls near what is present day Petersburg, ten miles northeast of the Clovis workshop. The indigenous culture was observed replete with an advanced agriculture and trade, religion and government, ruled by a queen described as a, "lustie, manly woman. She had much copper about her neck; a crown of copper upon her head." Settlement patterns and architecture were equally refined. Adjacent to fields profuse with maize, melons, tobacco, vegetables and legumes were tribal huts, covered arbors and long houses enclosed by log stockades delineated the villages of the 'Apamattica.' The new arrivals opted to establish their settlement eastward, at Jamestown.

Beginning in 1620, 'planters' who survived the journey from England were awarded fifty acres of the new world and equivalent grant was doled out to 'adventurers' who paid for passage of their indentured servants. These land grants, known as 'headrights' or 'patents,' were bestowed upon subjects of the English crown without regard for aboriginal tenure. Consequently, the ensuing decades were marked by a clash of cultures contesting land rights. Intruders and residents launched murderous raids on each other. An Indian massacre in 1622 nearly devastated the nascent Virginia colony, forcing Englishmen to establish forts at the fall line of the James, Pamunky, Chicahominy and Appomattox Rivers. That year, the warring factions established a geographical demarcation treaty; Indians were granted all territory west of the falls, settlers controlled the land to the east.

In 1646, Fort Henry was situated on the Appomattox River to protect that segment of frontier from Indian attack. A garrison of forty-five soldiers drawn from surrounding 'shires' was commanded by Abraham Wood, a former indentured servant, who had amassed patents worth over 1,900 acres. Wood administered the outpost and boundary until 1680, allocating passes to European pioneers and striped badges to Indians for designated entry and egress into either region. At the time both were considered subjects of the English Crown. Peter Jones, Wood's son-in-law, received command of the fort in 1671 and opened a trading station nearby at Peter's Point. His dual enterprise burgeoned as a center of fur trade, a threshold to western explorations in search of gold, and a route to the Southern Seas. Indians established a village just west of the fort. Indian Town Creek, named after the settlement, was also called Old Town Creek and later, Rohoic Creek marking the western boundary of Petersburg today (Figure 2.1). By 1680 Wood had sponsored several expeditions west, reaching the Ohio River and claiming for England the Northwest Territory. His holdings increased to nearly 4,500 acres, in a disregard for the previous demarcation line between native and European land holdings. Acts of the Virginia Assembly further diminished Indian rights deeming them slaves.

The advent of the 18th century ended the pioneer era of Tidewater, Virginia. Aware that economic vitality may not be realized by the pursuit of gold or a route to the South Sea, planters transformed the landscape, cultivating crops, notably an aboriginal botanical: *Nicotiana rustica* or tobacco. With early Tidewater farmsteads nearly exhausted from tobacco production, prospects of infinite virgin soil in the western frontier presented great opportunity. As indentured servants and African slaves leveled fields from woodlands,

cultivating the 'golden weed,' a profitable trade with England developed to meet the demand of European markets. Warehousing fees, taxes, import duties and inflated prices provided fortunes for kings, magistrates, merchants, ship captains, and planters. Brokers and inspectors profiteered. Shipping receipts substituted for currency. Wages and debts were paid in weight and in hogsheads. As the tobacco plant impoverished the soil, it enriched the economy of the dominion. Before the outbreak of Revolutionary War, wheat was added to shipping manifests. Warehouses stuffed with valuable leaf and grains were sited at convenient locations along the riverfront, their wharves bustled with teamsters, stevedores (one who is employed in the loading or unloading of ships), sailors, and slaves. While commerce flourished, brick mansions rose amidst older woodframed cottages along the James and Appomattox Rivers. The Plantation evolved, imposing a new order of economics, trade and social hierarchy on the emerging culture of colonial Virginia. A new class emerged from forests of the new world with a taste for the culture and aesthetics of the old. They imported European tutors and expensive commodities. They bred fine horses, held lavish hospitalities and indulged in opulent furnishings and attire.

The city of Petersburg and Dinwiddie County trace their origins through annals of trade and exploration. In 1732, Peter Jones III, Abraham Wood II and William Byrd II established a market place for tobacco export on the site of Jones' original trading station, and by 1748 petitioned for a town charter. Peter's Point was thereafter referred to as Petersburg and incorporated as a township in 1752. The Crown appointed Robert Dinwiddie as Lieutenant Governor of Virginia on July 4, 1751. A year later Dinwiddie County was created from Charles City County.

During the mid-century economic boom a schism developed between the established, self-reliant landed-class of the county and profit-driven entrepreneurs of the city. Agrarian cycles and market-dependency forced planters to rely on creditors and brokerages in town for economic stability. This bred tension, mistrust and hostility. Yet as city and town residents retained distinct attitudes and lifestyles, the essential marketplace at the river's edge amalgamated their disparate interests, remaining key to an equation of prosperity.

Following the Revolutionary War, Virginia was granted statehood in 1788. Dinwiddie County was then comprised of farmsteads and hedgerows, forests, marshes and pine barrens; laced together by a network of rivers, streams and occasional roads. By 1825, Petersburg had captured the regional cotton market and began to manufacture cloth. Due to advances in farm machinery and the invention of steam engines and locomotives, Petersburg began developing an industrial sector. Foundries produced iron by 1840 and soon afterward, leadworks were established (Figure 2.2). Contrasting an expanding grid perched on the riverbank, the rural character of landscape surrounding Petersburg was noted by Fredrick Law Olmsted as he passed through on horseback in 1853, while a correspondent for the New York Daily Times. In describing the countryside he wrote:

For hours and hours one has to ride through the unlimited, continual, all-shadowing, all-embracing Forest, following roads of which no more labor has been given than was necessary to remove the timber which would obstruct the passage of wagons. For days one may travel and never see two dwellings of mankind within sight of each other⁹

Traveling further, Olmsted, the gentleman farmer from Staten Island, reflected on the detrimental effects of tobacco cultivation:

Old fields... of a coarse and yellow sandy soil bearing scarce anything but pine trees and broom sedge. In some places, for acres the pines would not be above five feet high- that was land that had been in cultivation, used up and 'turned out' not more than six or eight years before. Then there were patches of every age, sometimes the trees were a hundred feet high. At long intervals, there were fields with pines just beginning to spring in beautiful green plumes from the ground, hardly noticeable from the dead brown grass and sassafras bushes and blackberry-vines, which nature sends to hide the nakedness of the impoverished earth. ¹⁰

The U. S. Census documents a prosperous decade in Virginia between 1850 and 1860, due in part to the efforts of native sons, Cyrus McCormick and Edmund Ruffin. McCormick's inventions enhanced farm

machinery and Ruffin's innovative doctrine prescribed in his *Farmer's Register* gained steady popularity for improving the productivity of acidic soils. By 1860, Virginia's agricultural practice had advanced so significantly that production and property values exceeded all previous levels." Agricultural societies and Farmers unions educated growers on crop rotation and encouraged model farms and agricultural schools. Exhibits at state and county fairs featured trophy produce and livestock. Boasting a regional agrarian prominence, the Petersburg Fair of 1856 promoted an agricultural showcase and presented various social attractions, including, "a race track for the display of horses and mules, and the ladies were urged to ply their needles, dive into experimental pound cake, cheeses, and plum pudding."

A constant stream of commodities floated down the Appomattox River and on to the Chesapeake Bay, bound for Europe. River transport was efficient yet shipping goods overland remained difficult. Heavy rains wreaked havoc on narrow dirt wagon roads coursing through Virginia's rolling topography, creating quagmires during wet seasons. An observer wrote, "... there was a steady and drenching rain the whole livelong day, which reduced these clayey roads to a pudding or porridge." Plank, or corduroy roads, designed to eliminate rutting, were built using split logs laid across the route, assuring continuous traction for wagon wheels. These turnpikes were maintained by an overseer and punctuated with toll gates (Figure 2.3).

When Petersburg incorporated as a city in 1850, the *Boydton and Petersburg Plankroad Company* was chartered. The following year construction on the Boydton Plank Road was underway. The primary route southwestward to Dinwiddie Court House and Mecklenburg County, its trace is today a segment of U.S. Route 1 and Route 58. Dr. James Boisseau, a prominent Dinwiddie resident, wrote to his son studying law at the University of Virginia:

The survey for the Plank Road has been completed through the county. The Court House Road from Birrches Bridge (over Burgess' Run) to Petersburg has been condemned for that purpose...The road will be perfectly straight...Mr. Pratt of New York has contracted for the whole Road at \$1,900.00 per mile...he has brought on steam saw mills... He has commenced cutting timber... and will commence sawing soon. The Road is expected to be finished in 18 months¹⁴

Two years later, Jerusalem Plank Road was also completed, heading in a southeasterly direction. Corduroy roads required constant maintenance and were inherently short-lived, increasing necessity for durable and passable routes. This demand was satisfied by railroads, which were direct, impervious to the effects of weather, and capable of carrying large payloads. The railroad came to Petersburg in 1833 with the construction of the Petersburg and Weldon Railroad. The line transported southern produce from markets in Weldon, North Carolina. Five years later, the Richmond and Petersburg Railroad linked Richmond to Petersburg, followed by the Petersburg and Norfolk line, bound east for the deep water harbor on Virginia's coast. The South Side Railroad, running west from town, featured the highest railroad trestle in the world near Farmville, Virginia, crossing 128 feet above the Appomattox River en route to Lynchburg. By 1858, that line absorbed what had earlier been the City Point Railroad, resulting in a total of five railroads and six major roads converging on Petersburg from all directions (Figure 2.4). The city sat poised on the Appomattox River, strung amidst a web of transportation and trade connecting it with the surrounding territory.

CIVIL WAR PERIOD

In the mid 19th century, one hundred and ten miles of bucolic landscape lay between Washington, D.C. and Richmond, Virginia; not a great distance when compared to the chasm of ideologies separating the two capital cities. In October of 1859, John Brown and a small band of abolitionists commandeered a Federal arsenal at Harper's Ferry, Virginia. The following morning Lt. Colonel Robert E. Lee, commanding a company of U.S. Marines, attacked the raiders and captured Brown, killing ten of his men. Convicted of treason, John Brown was hanged in Charles Town on December 2, 1859, instantly achieving martyr status and providing a cause-celebre for abolitionists. Brown's raid ignited the bitter dispute between socioeconomic adversaries of the

north and south, whose aftermath fanned the flames into a raging firestorm, which ultimately resulted in civil war. Principal Civil War battles involved twenty-six states, mostly in the south, with a few notable exceptions in the north and western territories. Of the 384 principal battles of the war, 123 were fought in Virginia; more than triple that of Tennessee which, as host to thirty-eight battles, ranks second. Some 10,500 armed conflicts occurred during the Civil War, ranging from battles to minor skirmishes...clashing convictions and the determination to defend them cost the nation 620,000 lives.

By June of 1864 the conflict had raged inconclusively for over three years, racking up a high death toll. Utilizing his vast military experience, General Robert E. Lee defended his Confederate capitol with an army grossly outnumbered by Union forces. While a succession of northern generals played their hand at capture and destruction of the Confederate army and Richmond, none was successful in routing the defenders from their positions. The few Confederate offensives on northern terrain were thwarted during gruesome battles at Antietam in September 1862 and Gettysburg in July 1863.

Due in part to the business of journalism and the advent of photography, atrocities of war were presented graphically to the public. Battles popularized in the press featured vivid sketches, engravings and candid front line accounts. The Civil War was the first conflict on American soil delivered in detail to the doorstep of a concerned and well informed populace. The great expense of war, combined with a mounting toll of casualties strained the governments of both factions. Within northern statehouses as well as Washington D.C., the war became a dire political concern. President Lincoln new in 1864 that his popularity and political future hinged upon delivering an end to the protracted struggle. During that election year, the annual "State of the Nation" address that year took on a macabre tone:

The election has exhibited another fact not less valuable to be known- the fact that we do not approach exhaustion in the most important branch of national resources- that of living men. While it is melancholy to reflect that the war has filled so many graves, and carried mourning to so many hearts, it is some relief to know that, compared with the surviving, the fallen have been so few.¹⁷

By July 1863, Union victories in Vicksburg, Mississippi and Port Hudson, Louisiana had secured control of the Mississippi River. Later that year, in defeating the southern army at Chattanooga Tennessee, the Federals won an entrance into Georgia and South Carolina, intending to divide the Confederacy in half. Momentum of Federal campaigns was increasing, although costly. Congress passed a bill on February 29, 1864 re-establishing the grade of Lieutenant-General within the U.S. Army. This rank, held briefly by George Washington, was recreated for forty-one year old Ulysses S. Grant who recently demonstrated his ability at Vicksburg and Chattanooga. President Lincoln signed the bill on March 1st and on March 9th presented to Grant his commission as commander of all Union armies. Capitalizing on recent success, Grant devised a solution to force an end to the war. The Union army would pull the lynchpin of the Confederacy by launching a major offensive targeting Richmond and Lee's Army of Northern Virginia. If this was successful, remnants of the Confederacy would disintegrate. Both the chief executive and legislature, expecting a swift closure to the war empowered their new military leader with command of twenty-one Army Corps and eighteen military departments comprised of over half a million personnel. Grant later recalled:

In my first interview with Mr. Lincoln alone he stated to me that he had never professed to be a military man or know how campaigns should be conducted, and never wanted to interfere in them...all he wanted or had ever wanted was some one who would take the responsibility and act, and call on him for all the assistance needed.¹⁸

Grant was anxious to meet his challenge. Aware of his enemy's strengths as well as his own army's weaknesses, he recognized the clumsiness of a decentralized command. This contributed to a fundamental flaw in the Union effort, where an echelon of egocentric generals waged disparate campaigns with their semi-autonomous armies. In his memoirs, Grant wrote, "The Union armies were now divided into nineteen departments...there were thus seventeen distinct commanders ...(who) acted separately and independently of

each other ...I determined to stop this" [sic]. In centralizing his organization, Grant took careful assessment of his foe, regarding him with respect. Describing the charge assigned to his new rank he wrote:

The Army of Northern Virginia ...was strongly entrenched and commanded by the acknowledged ablest General in the Confederate Army ... Such an enemy was not, of course, unprepared with adequate fortifications at convenient intervals all the way back to Richmond, so that when driven from one fortified position they would always have another farther to the rear to fall back into.²⁰

Grant understood that mastering complications presented by terrain and the logistics of supply were the key to his eventual success in this final campaign against Robert E. Lee. He based his strategy on a two-pronged attack. General Sherman, fighting in the south, was to capture Atlanta then turn north to rejoin the Army of the Potomac and General Butler's Army of the James, who would be engaged in wresting control of Richmond from Lee's forces. Heralding the advance of the offensive on May 4th 1864, Butler's 40,000 troops captured City Point, the tip of a peninsula at the confluence of the James and Appomattox Rivers. Later that spring City Point was transformed into a Union supply hub, servicing Grant's armies for the duration of the campaign.

Events did not proceed as planned. The outnumbered Confederates neutralized Butler's Army of the James by containing it behind a narrow line of federal earthworks at fishing village, Bermuda Hundred, Virginia. Further north, a series of fierce battles occurred between Lee's army and the Army of the Potomac commanded by General Meade. Union troops 118,000 strong, engaged a Confederate force of 62,000 during the Battle of the Wilderness on May 5th through 7th and again in the region of Spotsylvania Court House from May 8th until the 19th. The fighting inflicted heavy casualties to both sides, including the deaths of Union Generals' Wadsworth, Hayes, Sedgewick and Stevenson, later to become namesakes of forts along the Petersburg siege lines. The southern defenders were not displaced. On June 3rd 1864, Grant's next offensive lurched within eight miles of Richmond. At Cold Harbor, he ordered his troops to launch a frontal attack. The Confederate brigades fought hard and held fast, inflicting overwhelming Union casualties of 13,500. Although Grant made several attempts to arrange a truce with Lee to collect the dead and wounded, he was criticized in the northern press for squandering his troops and referred to as a butcher of men. The wounded were left for forty-eight hours to die in the fields between opposing fire. A closing passage in a letter written June 7, 1864 expressed his concerns to General R.E. Lee. "Regretting that all my efforts for alleviating the sufferings of wounded men left upon the battle-field have been rendered nugatory, I remain &c U.S. Grant, Lieutenant-General." ²² The incidents of Cold Harbor altered Grant's status of hero into the scapegoat for a failed effort. In retrospect he sorely remembered, "I have always regretted that the last assault at Cold Harbor was ever made ...no advantage whatever was gained to compensate for the heavy losses we sustained." ²³

Concluding four weeks of bloody yet indecisive conflict, Union losses double that of the Confederacy. Grant's plan had been thwarted. The direct capture of Richmond was no longer considered viable and his outnumbered foe was unfaltering. Yet Grant had indeed significantly weakened Lee's army, crimping his ability to muster major offensive actions. For the duration of the war, excepting a few instances, the Army of Northern Virginia fought from a defensive stance. The northern commander knew he must amend his plan. It became clear that to advance on Richmond and prevail against Lee's army, he must not attack directly, but force surrender by cutting supply. To isolate the Confederate capitol, Grant had to seize its railroads. To do this, Grant first had to cross the James and capture Petersburg, a city of 18,000 situated on the southern bank of the Appomattox River, twenty-three miles south of Richmond.

A CITY ENVELOPED BY WAR

As a waystation for goods bound for Richmond, Petersburg operated as a satellite of the larger city. In 1863, as the Federal effort applied pressure on the Confederate capital, threatening its lifelines, increasing its dependence on Petersburg. With the exception of the Richmond and Danville Railroad, all other southerly

supply lines into Richmond flowed through Petersburg, rendering the smaller city crucial to the survival of the Confederacy.

Aware of this early in the war, Confederate President Jefferson Davis requested Captain Charles Dimmock CSA, to design a shield for the town in the spring of 1862. Utilizing a work force of slaves, he began constructing a series of berms as fortification. Originating on the northeast banks of the Appomattox River, an irregular line of piled earth continued in a semi-circle, encompassing the city, until it reached the northwest banks (Figure 2.5). After a year of digging, Petersburg stood protected with its back to the river, holed up behind the Dimmock Line, a ten mile rambling system of earthworks armed with fifty-five artillery batteries. Trained as an engineer, Dimmock appropriated all favorable topography, resulting in several formidable sections, yet leaving others inherently more vulnerable. The scale of Dimmock's works became its ultimate undoing. Their geographical expanse compromised the limited capacities of the southern army. Manning the works became increasingly problematic throughout the term of the siege. As these original Confederate fortifications expanded to over thirty-five miles by late autumn in 1864, Generals Lee and Beauregard, would shuffle their troops to needy sections anticipating or responding to the Union army's movement. In a dispatch to Richmond, Robert E. Lee wrote:

The enemy's position enables him to move his troops to the right or left without our knowledge, until he has reached the point at which he aims, and we are then compelled to hurry our men to meet him, incurring the risk of being too late to check his progress and the additional risk of the advantage he may derive from their absence.²⁴

On June 9th of 1864, Dimmock's excavations faced their first trial when Union armies descended on Petersburg. A force of 3,000 infantry and 1,500 cavalry from General Butler's Army of the James, threatened the city's defenses from the east and south. The sparsely populated Confederate works were reinforced when a panicked call went out to the town's militia. Old men, young boys, and invalids ineligible for conscription, turned out to defend their city behind southern-facing escarpments.²⁵ The Federal infantry flirted with Confederate skirmishers and pickets in the northeast, but on encountering the imposing scale of Dimmock's work, assumed they were well defended and reconsidered a frontal attack. From a Union foot soldier's view, a half mile of exposed plain lay before rising mounds of engineered earth. Cannon mounted on redans were aimed to sweep the field of charging infantry. Sharpshooters perched atop parapets thirteen feet high, towered over a ditch carved six to eight feet deep and fifteen feet wide. Several yards in front of this ditch and berm, entanglements of abatis (felled trees with often sharpened branches), fraise (pointed inclined stakes) and chevaux-de-frise (a projecting line of pointed spikes) were placed to impede an attacker's progress, allowing defenders more time to reload, aim and fire (Figure 2.6). While the Union infantry considered the attack, a small force of mounted troopers turned south and stormed the Confederate works at Jerusalem Plank Road, then, headed toward town. Major Fletcher Archer CSA, commanded an emergency defense comprised of an artillery battery limbered from the northern edge of the city, and a scattered army and available townsfolk. A local Petersburg lawyer turned soldier, described his fellow defenders in this incident, "... pursuits were as diverse as their age ...manner of uniform and soldierly appearance we were (as) motley a crew." ²⁶ This collaboration repelled the raiders during a desperate stand at the city's reservoir. It cost the lives of fifteen defenders, eighteen were wounded and forty-five captured. Petersburg was threatened but remained intact, due to a last-ditch effort by citizens and an unlikely band of soldiers released from town hospitals and jails. General Butler was infuriated by the lost opportunity. At his camp he interviewed Anthony Keiley, a lawyer and recent prisoner of war. When a clerk asked his name and occupation, Keiley responded, "Mr. Blank and Lawyer." Butler slid forward in his chair, lit a cigar and asked, "Will you tell me how many soldiers were in Petersburg at the time of General Kautz's first appearance?" The attorney refused. "Oh you need not decline. I know there was not a soldier there." Then Keiley quipped, "Well sir, but I am curious to how you know that." Butler fired back, "By this infallible deduction; if there was a soldier in town, no lawyer would get in the

trenches!" ²⁷ General Butler, known for his quick temper would later call in Major General Gillmore who failed to take the hill, and strip him of his command.

The first clash at Petersburg's Reservoir Hill had set the stage for imminent battle. The Union army, continued to build a massive force. Confederate commander, General P.G.T. Beauregard, shifted all attention to Petersburg. Jockeying more troops from Richmond and Bermuda Hundred, he managed to accrue a meager force of approximately 4,000 behind his works. Realizing his vulnerability, he dispatched a warning to General Lee, "Prisoners report Grant on the field with his whole army." ²⁸ Shortly afterward, an unofficial sentiment from Beauregard found its way to Lee, "Unless reinforcements are sent before forty-eight hours, God Almighty alone can save Petersburg and Richmond." ²⁹

Before dawn on June 15, Union General William "Baldy" Smith began marching 18,000 troops of his 18th Corps across the Appomattox River on a pontoon bridge constructed by Federal engineers at Point of Rocks. Hay was spread over the decking to deaden the drumming of hoof and boot. The battle for Petersburg began by late afternoon, when the Federal soldiers attacked from the east at Battery 5 on the Dimmock Line. Within two hours of fighting, Brigadier General Hink's division of U.S. Colored Troops cut a swath through the Southerner's works and commandeered Battery 5. The Federal army now claimed roughly a mile of fortifications to the south. The Confederates retreated, regrouped and hastily dug a new defense. Yet another wave of Union solders, the 2nd Corps, led by General Winfield S. Hancock, arrived to reinforce Smith's advanced battle lines. Darkness fell. A dim moonrise filtered through the dusty aftermath of battle, casting a pall over the terrain. Exhausted Union officers and men, in position to capitalize on their gains, were bent on finishing their work and capturing Petersburg. Beauregard, in peril, later offered, "Petersburg at that hour was clearly at the mercy of the Federal commander, who had all but captured it, and only failed of final success because he could not realize the fact of the unparalleled disparity between the two contending forces." Union General Smith, aware of the possible advantage, wired a dispatch to his superior General Butler, "...unless I misapprehend the topography, I hold the key to Petersburg."³¹ Smith would later be wrongfully blamed for passing on a golden opportunity to take Petersburg. Meanwhile, Grant had received word that Beaureard ordered another division of 6,000 from Bermuda Hundred to join in the fight along the Dimmock line. The Federal command was reluctant to attack, fearing a larger rebel force at the rear. Exercising caution, perhaps with the memory of Cold Harbor looming, Grant forwarded a message to General Hancock, ordering him to bolster their defensive position and dig in for the night until additional forces arrived. Seasoned Union troops, aware of their hard fought advantage were incensed by this over-cautious measure. A soldier of the 2nd Corps later wrote, "...the rage of the enlisted men was devilish. The most bloodcurdling blasphemy I ever listened to I heard that night, uttered by men who knew they would be sacrificed by the morrow." 32

History would determine that a siege of Petersburg may have been averted had Generals Smith and Hancock pursued the Confederates on the first night of battle. The overwhelming odds were unknown to the Union command. Yet they held the military might to wage a deliberate siege, intent on eroding their opponent's strength through attrition and starvation. Grant aired this view when he wrote to his wife from City Point on the 15 of June 1864, "... I feel no doubt about holding the enemy in much greater alarm ... They are now on a strain that no people ever endured for any great length of time." ³³ As these early engagements unfolded on Petersburg's doorstep, Grant secretly marched the Army of the Potomac south towards Wilcox's Landing on the James. Union Major Ira Spaulding and his 450 members of the Corps of Engineers had laced a 2,100 foot pontoon bridge across to the base of Windmill Point, southeast of City Point. Unknown to Lee, starting at dawn on June 15, that bridge supported a marching payload thirty-five miles long, floating on tidal water eighty-four feet deep. By late evening of the next day, 100,000 men, 56,000 horses, 5,000 wagons and 2,800 head of cattle had crossed the James en route to Petersburg to join their comrades facing the enemy poised within the handiwork of Captain Dimmock's slaves and engineers. ³⁴ As the troops crossed the bridge, officers shouted,

"Close up and move smartly, men. We've gotten away from Bobby Lee, and he doesn't know it. Victory and peace are on the other side of this river."³⁵

Close to 130,000 Federal soldiers had assembled to the east of Petersburg. Military historians applaud Grant for his brilliance in orchestrating a maneuver of this magnitude. In a letter to his wife Julia he wrote, "Since Sunday we have been engaged in one of the most perilous movements ever executed by a large army, that of withdrawing from the front of an enemy and moving past his flank ... so far it has been eminently successful and I hope it will prove so to the end." ³⁶ For three days a battle raged on from dawn to dusk. Each day the Confederates called more troops from the Richmond guard until their defense numbered 14,000. At four in the morning on the 4th day, the Federals in full force rushed the Confederate lines only to tangle with antagonizing pickets. In a masterful stealth tactic, General Beauregard had ordered his troops to abandon several advanced works overnight and dig new strategic positions on a ridgeline further to their rear, barely two miles in front of Petersburg's streets. Soldier's accounts of the digging, with fork and spoon, bayonet, knives and tin cans, recall their fervor in establishing a new position under cover of darkness. This move confused the Federal attackers at dawn. Breaking ranks as they overran empty trenches and dispersing over the battlefield, they became the vulnerable targets of entrenched southern gunners. In an appearance that bolstered Confederate esprit de corps, General Lee arrived on the scene to personally direct the defense. The Union mustered another massive drive across the fields at 3 p.m. As successive infantry charges were repulsed by cannon and shot, bodies of dead and wounded littered the terrain. Pickled in a viscous crossfire, the Ist Maine Heavy Artillery regiment, suffered 632 casualties in twenty minutes, recorded as the most severe losses of any regiment in any battle of the war.³⁷ After four consecutive days of conflict the blue juggernaut failed to surmount Confederate escarpments. Ten thousand Union casualties lay tangled in the wake of battle, strewn like flotsam across a denuded landscape of war. Behind their protective works, the Confederate defenders suffered over 4,000 casualties. On the evening of June 18, General Meade admitted to Grant, "...Our losses particularly today, have been severe ... It is a source of great regret that I am not able to report more success." ³⁸ Grant replied, "I am perfectly satisfied that all has been done that could be done Now we will rest the men and use the spade for their protection until a new vein can be struck." ³⁹ That same evening Grant was heard by his aide-de-camp to say:

...the topography of the country about Petersburg has been taken advantage of by the enemy in the location of strong works. I will make no more assaults on that portion of the line, but will give the men a rest, and then look to extensions toward our left, with a view to destroying Lee's communications on the south and confining him to a close siege.⁴⁰

The savvy Confederate strategists and the obstinate earth of the Dimmock Line had effectively repulsed an attacking force of staggering dimensions. With neither side capable of besting the other, battle lines were drawn and the troops dug in deeper. Soldiers set their rifles aside to wield shovels. In lieu of filling cannon barrels with black powder, they passed the days digging saps and filling gabions with dirt. Sprouting from this compacted soil, a full scale siege was born that would endure for 292 days, until April 3rd 1865, when Grant and Lee would shake hands at Appomattox Court House. In understanding the extent of the siege beset on Petersburg, National Park Service historian Chris Calkins writes:

The siege... lasted almost a quarter of the Civil War, 9 ½ months... there would be 6 major Battles, 11 engagements, 50 skirmishes, 6 assaults and 4 expeditions... there are 109 fields of armed conflict comprising the Petersburg campaign. (it) would cover over 2,300 square miles in an area 70 miles by 30 miles!" ⁴¹

Militarizing Terrain: Creating a Landscape of War

Napoleon's mastery of military organization overwhelmed rival European armies of the early 19th century. Prior to the American Civil War, his successful structuring of maneuverable units ranging from small companies to large corps was considered a social obligatory by the United States Military Academy at West Point, who adopted French methods into the curriculum. A primary textbook at the Academy, *Treatise on the Science of War and Fortification* was written by Francois Gay de Vernon, a professor of fortification at Napoleon's *Ecole*

Polytechnique, the French Military equivalent of West Point. The text stressed the importance of field fortifications in both offensive and defensive positions. In his volume concerned with military theory, *The American Civil War and The Origins of Modern Warfare*, Edward Hagerman writes:

Gay de Vernon is significant for setting forth when and to what extent field fortifications should be used...when fighting from a tactical defense ... and pursuing the tactical offense. He further advocated the practice of the Roman armies in fortifying their camps. He believed that their 'habitual attitude' should at all times be defensive.⁴²

By 1836, Dennis Hart Mahan, who graduated first in his class at West Point in 1824, became a distinguished professor on the science of military engineering at the Academy. His amended version of de Vernon's treatise was adopted as for study and used well past his death in 1871. Mahan also organized the *Napoleon Club*, a popular forum where students and colleagues discussed strategy employed in Napoleonic campaigns. Other courses at West Point utilized textbooks authored by prominent French engineers and architects. A few were translated into English, yet the nuance of military language remained decidedly French. Terminology describing earthworks, weaponry, ammunition, maneuvers, strategy, and tactics were coined or evolved from French words, then pronounced in American vernacular. Cadets were required to study the language and obliged to communicate in the terms of their craft. While a cadet at West Point, Robert E. Lee excelled at French, consistently scoring high marks. In his third year, for a diversion, he indulged himself by reading a French edition of Rousseau's *Confessions*.⁴³

The introduction of new technologies affected the course of battlefield tactics. By mid 19th century, armament design had made several advances. Cartridge ammunition added reliability, rifled bores increased accuracy and range, and the breech loader enhanced fire power and convenience. These improvements, introduced during the Civil War, forced an amendment to the prevalent practice of open frontal assault. Entrenched positions were now occupied by both offensive and defensive forces on the battlefield. The rules had changed. Picks and shovels accompanied muskets into battle. Equipment designers experimented with hybrid accoutrements. A lightweight trenching bayonet was issued to infantry troops for digging an immediate defense. Soldiers marched, skirmished, formed battle lines, fired, then charged. If successful in routing the enemy from a position, they reversed the occupied works, redirecting the defensible edge. After a hard fight and new ground was won, troops bivouacked and began excavations, defending the advanced position, everconscious of imminent counterattacks. Given time, these works would be enhanced. These maneuvers signaled the advent of modern trench warfare, where manipulated terrain, essential to an army holding its ground, became a by-product of war. The landscape of the Petersburg siege bears that imprint today.

Mid-nineteenth century high-tech munitions were most effectively combated with the lowest common denominator ... soil. Throughout the Civil War, both were in plentiful supply. A precedent for earthwork fortification had been tested at the onset of the war. In April 1861, thirty-four hours of relentless shelling routed the Federal garrison at Fort Sumter, South Carolina. Union Major Robert Anderson surrendered the fort to Confederate Brigadier General P.G.T. Beauregard, his former artillery student at West Point. Two years later on August 17, 1863, while attempting to wrest control of Charleston's harbor, Federal guns bombarded the fort for seven straight days reducing its impregnable masonry walls to a pile of rubble. In an attempt to strengthen the battered fortress, Confederate Army Chief Engineer, John Johnson, directed the construction of revetments with over 400 troops and laborers. Paradoxically, as gabions fabricated of cotton bales and sand were piled high in an attempt to buttress the walls, Sumter became increasingly stronger. Huge, amorphous mounds of churned earth, stone and disintegrated brick combined with the gabions in absorbing the impact from exploded shells. Conversely, the formal, solid brick and mortar walls, brittle and inflexible upon impact, were eventually destroyed from continual blasts. Tested again in the summer of 1864, this island earthwork endured a continuous barrage from Federal artillery for two months, yet never succumbed. Charleston would eventually fall by winter of 1865. Throughout the war, Fort Sumter received seven million pounds of shell, becoming an icon of Southern resolve (Figure 2.7).

Technological advances added to the mix of variables impacting the siege. Railroads were established, transporting troops and supplies to and between the front lines. Observation balloons were sent aloft. Telegraph lines sent field communications and a semaphore language based on an encoded telegraphic alphabet was utilized by a new branch of the military, the U.S. Army Signal Corps. To more effectively monitor enemy movements, vantage points nesting in treetops and towers were strategically sited among the siege lines. Enhancing the eyes and ears of Union commanders, this Corps was essential for developing strategy and responding to enemy maneuvers. Typical communications from the Signal Corps Officer read as follows:

October 9, 1864 The enemy's line of breast-works... near J. Boisseau's house has been abandoned, men in it moving forward about 250 yards to a new line on the right.... moving abatis from old line to front of new one. Enemy's picket line near the Fisher house was relieved at 5:00 pm... each post has six men in it. The usual number of wagons and horsemen passing tollgate on the Boydton plank road.⁴⁴

November 4, 1864 The fort near the Boisseau property has nearly all leveled down and there is apparently a heavy breastwork thrown up a few yards in rear of the position it occupied. Several small squads of the enemy's infantry have been drilling without arms ⁴⁵

November 7, 1864 The fog has made it impossible to see the enemy's lines most of the day. 46

The officers, soldiers, and dispatchers of this new corps kept a running commentary pulsing through the telegraph lines. Important priority messages were sent encrypted to the various headquarters along the lines and back to Washington D.C. An elite group of operators were empowered to cipher the messages. According to the official report of Chief Signal Officer, Captain Charles L. Davis, the Signal Corps operated seven stations within the Petersburg siege lines. The first station was located at Walthall house, northeast of Petersburg. It commanded a view of the city and three of the enemy's signal stations on the left bank of the Appomattox River "...and all signals used on the enemy's stations were intercepted and interpreted." ⁴⁷ Station two was strung in a hickory tree on high ground at the Friend house (Figure 2.8). Station three was situated at the Avery House. It commanded views of the opposing lines and afforded a glimpse of Cox Road and Southside Railroad west of the city. The fourth station was "on a pine tree in Fort Davis" 48 It covered the terrain between Jerusalem Plank Road and Halifax Road. Another pine tree housed the fifth signal station "... near the picket line, half a mile north of Fort Howard." 49 This perch looked out on Confederate Fort New Orleans, Fort Lee, Boydton Plank Road, and Cox Road. A small tower near the Aiken House comprised the sixth station. It was primarily used as a relay "... communicating by signals with all the stations along our front." 50 The tallest and most elaborate was a 145 foot high tower, located at Peeble's farm, on the extreme left of the Union lines. "It commanded an extensive and clear view of the roads, camps and works of the enemy." ⁵¹ The site shared the headquarters of Major General Meade and the western terminus of the U.S. Military Railroad.

The country back to the James River is cut up with many streams generally narrow, deep and difficult to cross except where bridged. The region is heavily timbered, and the roads narrow and very bad after the least rain ... To provision an army ... through such a country, from wagons alone seemed almost impossible. 52

Lt. General Ulysses S. Grant

An indomitable challenge confronted General Grant in northern Virginia during the spring of 1864, namely implementing his plan to choke Petersburg and starve the Confederacy while supporting an army of 120,000. This demanded an efficient supply network. Grant subscribed to the Napoleonic maxim, 'an army marches on its stomach.' The general's decision to establish rail service to the Federal siege lines was key in his design to win the war. In June, he ordered Charles McAlpine, Chief Engineer U.S. Military Railroads, to re-establish service on a dilapidated *City Point and Petersburg Line*. By July 7th, seven miles of track had been retrofitted to meet a delivery of twenty-four locomotives and 275 cars at City Point. From that day on, the 2,000 engineers and Construction Corps of the Union army built, modified, and maintained a tidy railroad, servicing the Federal effort. Withstanding the brunt of criticism, jokes and Confederate fire, it handily supplied a thirty-five mile siege line with the necessities of war. So efficient was the service that newspapers from northern cities arrived daily and freshly baked bread from City Point was delivered warm to troops on the front. Union Private

Wilbur Fiske of the 5th Corps wrote in February 1865, "We rode up on the train from City Point ...Grant has a network of railroads, which connect with every corps, and almost every brigade. In a short time I expect they will issue rations to us on the picket line, from the cars. They run almost out there now." ⁵³

The rail lines originated at City Point, just eight miles east of Petersburg on the James River. As the supply hub of the siege effort, the hamlet quickly became a bustling seaport, offloading a plethora of cargo from industrialized northern cities. Within a short timetable of barely eleven months, the U.S. Military Railroad had covered the terrain with over twenty-seven miles of track, including four branches and spur lines. Boasting a total of over 785,981 passengers, it carried twice the ridership of the combined military railroads in Virginia.⁵⁴ The railroad quickly became a vital component of Grant's war on the Petersburg Confederacy, rushing men and materiel to the front lines. Soon after the digging and placement of chevaux-de-frise, a steam whistle's shrill was heard from the trenches; a harbinger of supplies and fresh recruits (Figure 2.9).

From August 18 - 21 fighting to the south of Petersburg at Globe Tavern resulted in Federal troops wresting control of the Weldon Railroad, three miles south of the city. Complying with Grant's plan to cut vital Confederate supply lines to Petersburg, troops and railroaders of the Union 5th Corps, tore up the track. Soldiers piled rails atop huge fires built of ties and heated them until cherry-red. To render them useless they were twisted around nearby trees and referred to as "Grant's hairpins," others were formed into a Maltese Cross, the emblem of the 5th Corps (Figure 2.10). Concluding four days of viscous fighting, the Union foothold at Globe Tavern on the Weldon Railroad was secure. Historian, Noah Trudeau frames the incident, "What had begun as a large-scale wrecking expedition now became a permanent extension of the Union lines." ⁵⁵

Union officers close to the fighting developed a strong dependence upon the rail link with City Point. On August 29, 1864 Major General George Meade, reiterating the importance of the railroad, expressed to Grant his concerns for, "... supplying of troops on the Weldon Railroad, and the advantage of greater facility in moving troops from left to right of our extended line." ⁵⁶ In keeping with his plan, Grant agreed with Meade and ordered his chief quartermaster to, "... extend the City Point Railroad with the least practical delay to the Weldon Railroad." ⁵⁷ On September 1st, the construction corps shifted into high gear. Working at a furious pace over the next ten days, they cut a swath through forest and fields adjacent to their battle lines and laid nine miles of track terminating at Warren Station, near Globe Tavern. The line had now ventured out fourteen and a half miles from City Point. The start of this section became known as "the path of danger", popularized in *Frank Leslie's Illustrated Newspaper* of New York in 1864. ⁵⁸ Confederate artillery crews within range, trained their guns at the billowing smoke of Federal locomotives. To create a margin of safety, reserves of the Union 2nd Corps worked alongside trackmen, digging the rail bed five feet below grade, then adding berms to protect the line and its passengers from the rain of Confederate grape-shot and canister.

Grant's plan to end the siege involved the capture and control of Boydton Plank Road and the South Side Railroad, the remaining arteries that supplied Lee's army of Northern Virginia. In mid September a western offensive was launched from entrenchments at the Weldon Railroad. Union troops hammered relentlessly on their outnumbered southern adversary. The Federals steadily gained ground, attributing their success in part, to service of the Military Railroad. By October 2nd, after the Battles of Poplar Springs Church and Peebles Farm, Union lines had extended over two miles west and were within range of threatening Boydton Plank Road. One month later in November 1864, a new section of track was completed. Just 1,000 yards due south of Fort Urmston, on the new Federal left, was Patrick Station situated on several hundred acres of farmland owned by William Peebles. The Patrick Branch ran west for 2¼ miles from the existing line at Warren Station to the camps of the Union 5th & 9th Corps on Peebles farm. This new railroad terminus within earshot of a picket's rifle report, insured the response time and delivery of soldiers, supplies, munitions, and communiqués to the Federal vanguard. Civil War historian Richard Sommers observed, "... for the first time in American military

history ... trains were employed to transfer troops laterally from one quiet sector of a battlefield to a railhead barely a mile from the firing line." ⁵⁹

Federal siege lines had spread from east to west forming a large arc of ravaged terrain encompassing Petersburg. The military railroad that made the extension of those lines possible mimicked the arcing form. While the railroad responded to demands of the camps and adapted to their position, it simultaneously conformed to the topography. The result was a railroad unlike most. General Horace Porter, of Grant's staff remarked that, "...its undulations were so marked that a train moving along it looked like a fly on a corrugated washboard." Due to the urgency of war, engineers hadn't the luxury of time to properly grade the trackbed. Constructed with a bare minimum of trestles and bridges to span ravines and level inclines, the tracks hugged the contours of Virginia's countryside (Figure 2.II). Chief Engineer, Moore admitted in his report that, "... the grading was not very heavy on account of our conforming to the surface of the ground." Critics of the line, mostly engineers and officers of the Union army, suggested that locomotives would be unable to pull cars laden with cargo and troops up the steep grades. The railroaders proved the pundits wrong, and as Chief Moore later reported:

It was discovered that engines hauled an average of fifteen loaded cars per train, and in many cases twenty-three loaded cars with one of our ordinary engines, thus demonstrating the practicability of supplying a large army over a temporary road constructed in this manner⁶²

In 1864, locomotive trains were a technological marvel, moving a great mass across the landscape at phenomenal speed. Many a soldier commented about his scary train ride to the front lines and some were in fact taken ill with motion sickness. A sure anecdote for pre-battle anxiety or boredom from siege warfare was the thrill of a ride on Grant's railroad. A Union Private recalled an excursion on the line in February 1865:

To ride over these roads on a long train, would be hardly pleasant for fastidious people, where the swells and depressions in the roads are continuous, and where the cars will settle together, and the next moment fetch you a jerk that will pretty nearly throw you out of your seat. But these railroads are not made for fine ladies or fine gentlemen in particular... The train jumps along over the rough road at an awful rate, and we wonder over how many rods of ground our remains would be strewn if we should happen to lose our hold. 63

The ever-increasing demand for supplying Grant's fifth offensive armies fueled the railroad's popularity, ultimately causing the addition of two more branches before the fighting ceased (Figure 2.12). In December of 1864, the Gregg Branch ran south for two and one-quarter miles from Hancock Station to Fort Blaisdell. In February 1865, the final leg of the line was completed, running from Warren Station south along the Weldon right-of-way for two miles, then west for three miles to Humphrey Station, situated 3,000 yards south of Fort Cummings. " ... an average of nine trains, exclusive of specials, were run each way daily, amply supplying the wants of the army ... Some days fifteen trains were run over the road each way . . . A number of hospital cars were fitted up for the purpose of moving the sick and wounded from the front and along the line to City Point. These were kept in constant use." ⁶⁴

Before the winter of 1864 completely set in, the Federal siege lines encircling Petersburg pointed a stout thumb westward, protecting its flank from north and south with a series of formidable earthworks. Safely concealed within the earthworks center, ran a vital component of the United States Army, General Grant's Railroad.

The Corps of Engineers, established in 1802, was assigned the task of designing constructing and repairing the civil and defensive works of the U.S. Government. The *Official Records* further states:

Its additional wartime duties, as prescribed by regulations applicable at the outbreak of Civil War, were to present plans for the attack and defense of military works, lay out and construct field defenses... to form part of the vanguard to remove obstructions, and in retreat, as part of the rearguard, to erect obstacles and destroy roads, bridges etc., in order to retard the enemy's pursuit.

The most promising students at the U.S. Military Academy were rewarded at graduation with a highly-prized commission in the Corps of Engineers. Robert E. Lee graduated second in his class in 1829. Ten years later at St. Louis, Lieutenant Lee supervised a company of Engineers attempting to alter the course of the Mississippi River. In 1841, he was dispatched to New York to retrofit several forts defenses protecting the harbor. He would later serve as superintendent of West Point from 1852 to 1855. This elite Corps, known to exemplify a mastery of military and civil engineering, situated itself within the vanguard of technology. The Corps exercised considerable control over the Academy and held great influence with the U.S. Army for most of the 19th century. For fifty years, from 1816 to 1866 the Inspector of the U.S. Military Academy was also Chief of the Corps. Academy superintendents were routinely selected from the Corps' ranks. In testimony to the effectiveness of the Corps during wartime, Colonel Theodore Lyman, General Meade's aide-de camp, wrote in praise of the Engineer's handiwork during a prelude to the siege of Petersburg in June of 1864:

A pontoon bridge, 2,000 feet long, was made in ten hours, and over this passed a train of wagons and artillery thirty-five miles long... all of which was chiefly accomplished within the space of 48 hours! In civil life...they would allow two or three months of plans and collecting of materials. Then not less than a year to build it.⁶⁶ (Figure 2.13)

An emerging cadre of officers would eventually fill the upper echelon of armies opposed at Petersburg, digging their respective siege lines while steeped in doctrine taught at West Point. Military theoretician Edward Hagerman wrote, "The Army of Northern Virginia and the Army of the Potomac ...gathered the highest proportion of West Pointers of any Civil War armies, forming a common culture down through divisional command." ⁶⁷

The effects of war on landscape have undergone various permutations through out history. The armies besieged about Petersburg were no exception, producing their own brand of site-specific interventions on the Virginia countryside. J.B. Jackson, the late cultural geographer, was assigned to a combat intelligence unit during World War II. He described a European landscape enduring U.S. Army field operations:

Armies do more than destroy, they create an order of their own...both sides imposed a military landscape on the landscape of devastation. The civilian population had almost entirely disappeared, but it had been replaced by another very different one: thousands of highly disciplined men, each of them doing what he was trained to do, going where he was told, eating what he was fed. 68

Jackson's assessment is timeless. Much of the same occurred eighty years earlier at Petersburg. A staggering number of fortified earthworks were created by both armies. Ultimately, soldiers working with shovel and axe would transform the landscape, constructing an environment to occupy for the term of the siege (Figure 2.14). Temporary positions won during a skirmish hastily became company entrenchments and would continually evolve until a regiment and finally an entire division occupied the full scale works. Digging *saps*, *pits* and *parallels* became the constant toil of infantry, supervised by officers and engineers. Often these trenches and holes were dug under enemy fire as troops struggled to fortify a hard-won position. *Sap rollers* were used to provide cover from sharpshooter's flying minie balls. Freshly excavated earth was reinforced by stacking soil-filled wicker gabions, or staking sawed-off logs and rough-hewn planks (Figure 2.15). The addition of these revetments fortified a network of earthworks, assuring their utility. Col. Lyman wryly observed the construction of new Federal entrenchments after the Battle of Peebles Farm on Oct. 1, 1864:

It is quite interesting... to see a redoubt going up. The men work after the manner of bees, each at the duty assigned. The mass throw up earth; the engineer soldiers do the "revetting"... the engineer sergeants run about with tapes and stakes, measuring busily; and the engineer officers look as wise as possible and superintend. 69

Upon arrival to the Petersburg lines a Pennsylvania chaplain described the character of the surrounding terrain, "the country seems all woods with a plantation about once in five miles. Five miles is quite neighborly." ⁷⁰ This was destined to change as companies of troops assigned names like "pioneers" or "axemen" demonstrated their particular talent. The epitome of bravery, pioneers strode in the vanguard, shouldering axes instead of rifles. Under heavy fire they led the charge, bashing and chopping through advanced enemy

entanglements of abatis and chevaux-de-frise. When clearing a forest, their slashing opened a firing range for artillery and sharpshooters, while felled trees provided construction timber and firewood for the camps. Union Drum Major, Richard Patton wrote home from the Petersburg front in December of 1864, "To mother, we received word today that we will go ...into winter quarters near this place ... but will have to move into the woods as wood is scarce here" ⁷¹ Pioneers were elements in a simple equation, while the woodlots of Virginia provided raw materials to the war machine, soldiers supplied energy to convert a bucolic and agrarian countryside into a denuded landscape. Generals coveted these squadrons of axe-wielding troops whose efforts were critical to waging war. In a postscript to a dispatch of orders, Major General Meade slipped a reminder to Major General Parke, "As soon as you can spare me some of my axes back I should like to have them." ⁷² To which Parke immediately responded, "I will return you your axes as soon as possible." ⁷³

The process of manipulating the land ranged from simple pits and excavations to engineered earthworks. A haphazard array of built forms integrated with land forms and structures such as entanglements, revetments, bombproofs, huts, towers, trestles, stockades, gallows, gun platforms and plank roads appeared. On March 9th, the Pennsylvania Chaplain reassessed the changes to the siege landscape, "all the wood for thousands of acres has been cut off for fuel...a few houses are occupied as officers quarters but almost all have been torn down for ...material... for huts. In short the whole region is a dessolation"[sic]. ⁷⁴ (Figure 2.16) As the war effort escalated, more forests were razed; farm fields were hacked and lay fallow. Clearing the land exposed the thin layer of top soils to erosion. With the rains, water flowed in torrents carving gullies into the compacted earth, basting the ground in a gelatinous muck. Hundreds of thousands of boots and hooves trampled the ground further compacting the soil, slogging through mud or kicking up blinding dust storms as the intense heat of summer parched the land. A chaplain from a Vermont regiment wrote:

We had now been in the vicinity of Petersburg 17 days moving from point to point, fighting throwing up entrenchments and marching as the emergency dictated-never idle. We had been on the turfless pine plain of this region, long enough. Water fit to drink could not be obtained the weather oppressively hot and dry the wind blew like a monsoon, drifting sand into our eyes, sifting it through our clothes and rubbing it into the pores of our skin.⁷⁵

This seemingly reckless imprint of armies followed a military logic of its own. A complex hierarchy of fieldworks evolved, directly related to position, bearing and rank. As prescribed by standard field engineering manuals, advanced rifle pits or *vedettes* were connected to the main line by a series of parallels. These trenches shielded troops from an enfilade of fire. Munitions, messages, supplies and reinforcements were transported through these corridors, posing a perilous journey back and forth, dodging blasts from shot and shell. *Breastworks* erected at intervals sat atop *redans* or *redoubts* which protected the *parallels* and *vedettes*. These usually included a *banquette* or firing step and an exposed artillery platform, *en-barbette*. Set further behind these front lines, knit into the topography were larger forts that held artillery batteries, perched atop a prospect, or laid claim to a military crest. *Bombproofs* were dug as caves covered with thick layers of reinforced soil; their compact entrances resembled mine shafts. Soldiers took cover there during mortar showers, protected from the flying shrapnel of exploding shells (Figure 2.17). Powder magazines were of similar design, but greatly enhanced. A magazine held the ballistic lifeblood of the fort; it was protected against all hazards. In completed fortifications a full compliment of *traverses* or covered ways connected the batteries to magazines and bombproofs and on to the trenches. What developed in relatively short order was a myriad of sophisticated earthworks, providing relatively safe movement for soldiers operating within an extremely hostile environment.

Aeschylus, writing in the 5th century B.C., aptly described the plight of a foot soldier. "... we entrenched below the Trojan walls, mud slopped up water, our clothes were rotting with the wet, lice scissored through our groins... protected men skewered us with their arrows.⁷⁶ Although well known for his tragedies, the poet and playwright preferred to be remembered for service in the army, where he fought and was wounded in battle against the Persians at Marathon. Two millenium later another tragedy of classic proportions was staged on the landscape surrounding Petersburg. The *Last Long Camp* of the Civil War endured the rigor of siege warfare.⁷⁷ It

was a war of numbers, a war of attrition and as in all wars, soldiers were expendable. At Petersburg they were caught in the ebb and flow of battle-tides, lapping upon the shores of a landscape they created from overturned ground. Generals would plot strategy, but ultimately the valor, determination and spirit of soldiers decided the battle. The majority of troops on both sides held an unwavering commitment to duty and honor, standing among their brethren, imperiled in the conflagration. They fought and died for their respective causes as comrades in arms. As one vast army divided into factions straddled over a marginal zone, they traded trenches and munitions for bodies and lives, realizing the futility of their commensurate effort. Midway through the siege, a Union private wrote from the trenches facing Petersburg, echoing a soldier's timeless lament, "We are finally back here on Gen. Grant's line fronting Petersburg...We had hoped to be sent somewhere else...this was the least desirable place to which they could have sent us...back into these dirty trenches again...it is regular cold blooded dueling ... I am getting tired of it after a while." 78

As soldiers acclimated to an environment of familiar earthen warrens, their position and duties were clearly defined. Pickets and sharpshooters detailed in advance, rifle pits were subjected to the abuse of standing for hours in mud or water, damp and freezing, or roasting in sweltering trenches. As sentries they were expected to keep a watchful eye across a vast chasm of neutral ground, snipe at the slightest movement and sound the alarm of an enemy advance (Figure 2.18). At times that distance was uncomfortably foreshortened. Under continuous scrutiny of enemy snipers, pickets were often unable to abandon their position or raise their head for fear of being shot. Waiting for darkness to offer respite and relieve their watch, they slipped away to the relative safety of rear lines. In October 1864, a young Union recruit enlisted less than two months wrote home from his entrenchments before Petersburg,

a Soldiers hymn for my mother on picket duty for 8 hours on the field of battle mother All the night alone I lay Angels watching over me Mother till the breaking of Day...I don't think much from home but Sundays I mean I must be at old butchers table to eat but that ain't so I eat at my own table on my belly. I wrote this letter on Sunday on my rucksack laying flat on my belly mother [sic]. ⁷⁹

Sharpshooters, holed up like moles in advanced rifle pits, were protected only by their entrenchments. Separated from their foe by a few hundred yards and within earshot, they frequently held conversations, sometimes taunting, sometimes friendly. A Union soldier wrote:

Banging away at the enemy served very well to keep our eyes open. All night long, not withstanding the constant firing, our men and the enemy were exchanging words. At daylight we had a short truce to relieve the pickets. There has been little firing today, both parties being disposed to keep up the truce.⁸⁰

Living in such proximity, troops became aware of ongoing activities across the field in rival terrain. On October 14, 1864, Drum Major Richard Patton wrote in his diary, "...we can distinctly hear the Rebel Bands playing opposite us." Vigilant in their surveillance, the Signal Corps reported in the closing of a dispatch to 5th Corps Headquarters on October 25, 1864, "... unusual cheering in the enemy's camps on the Duncan road near the R. Jones house." Sa

Soldiers at the front were captive participants in a gruesome theatre of warfare. Regardless of the color of their coats, they witnessed friends and comrades die mercilessly ahead and behind the battle lines, a reminder that in the next instant, or the next charge, death or misery could become their lot. Trench warfare demanded an acute awareness of enemy sharpshooters who posed a constant death threat. Minie balls whizzed overhead, followed by the crack from a muzzle report a great distance away. Many a soldier fell dead before the report of the gun was heard (Figure 2.19). Confederate snipers fired muzzle-loading Enfield rifles with English-made cartridges, accurate up to 800 yards. Union snipers wielded breech-loading Sharps rifles, capable of drawing a deadly bead on an unsuspecting soldier at 600 yards. Firing up to ten rounds per minute, Sharps were three times faster than standard muzzle-loading muskets carried by infantry troops. ⁸³ In 1861, U.S. Army Colonel, Hiram Berdan, proposed the idea of designating special Sharpshooter Regiments comprised of expert marksman selected from the ranks of the regular army. Competition among troops was keen and criteria were

stringent. The results culled supremely talented marksmen, who were formed into two regiments and issued Sharps rifles. Berdan's 1st and 2nd U.S. Sharpshooters became an elite group whose reputation preceded them into battle. Known to eliminate gunners of Confederate artillery batteries from across the field, their expertise were legendary and they hold the distinction of killing more men than any other regiment in the U.S. Army. 84

Although troops living in the trenches were ideologically opposed, they faced a common foe. Disease lurked in their overcrowded, unsanitary excavations. The dense Virginia clay offered little drainage and when frozen in winter was especially impermeable. Rainwater filled rifle pits and trenches devoid of sanitary facilities, transforming them into cesspools. Private Bernard of the Petersburg Rifles wrote this passage in his diary after the fighting at Peebles Farm, "Our regiment furnished the 100 men for picket last night. The rifle pits were ... filled with water ... the rain and the constant sharpshooting of the enemy made the tour of duty a most disagreeable one." * Intense summer heat and proximity to the creeks, bogs and swamps surrounding Petersburg, introduced the armies to swarms of flies and relentless mosquitoes, the vectors of disease. The troops in the vicinity of Peebles farm suffered from bouts of diarrhea, typhoid fever, and 'miasmas'. These diseases were certainly not the extent of loathsome threats exacerbating a soldier's existence during the siege. An itch from the tiniest of organisms could produce overwhelming discomfort. The great armies contended with lice, which infested underclothes without discrimination. A Maine artilleryman noted, "This little enemy was no respecter of persons; and having enlisted for the conflict, went into position in the pants seams of the highest officer as quickly as that of the lowest private."

Disillusioned by war, a Confederate soldier wrote of a universal experience, "A soldier is not his own man, he has given up all claim on himself. He has placed his life in the hands of his superiors, he is as a checker player uses his men, if they see a chance to swap one for two they do it." Federal prisoners outnumbered the dead and wounded in casualty lists. Deserters were included in those totals. When dealt a miserable hand, countless soldiers, both blue and gray, willingly surrendered in search of release from the bondage of war. Desertion was considered deleterious by the high commands and classified as a most serious offense. Deserters were hanged, or shot by their own officers when attempting to escape. On February 22, 1865, Robert E. Lee issued an edict to his army that anyone disobeying a command could be shot. To encourage defection of Southern troops into his lines, General Grant instituted a policy of offering deserters amnesty, subsistence and transportation to anywhere within the Federal domain. The message infiltrated Rebel picket lines every evening towards the end of the siege and Confederate troops risked emigrations to the Union lines, gambling against death for the hope of capture. A frustrated General Lee telegraphed a message, "Hundreds of men are deserting nightly, and I cannot keep the army together unless examples are made of such cases." Lee's soldiers arrived starving, tattered and terrified. Advanced Federal pickets routinely received these men, sending them on to the rear stockades. A chaplain among the Union lines wrote to his wife:

I am at the front but a few hundred yards from the Rebs.... as soon as it was fairly dark, the Rebs commenced firing minnie [sic] balls in our direction. During the night thousands of these missiles whizzed over our fort. The sound is most villainous, and it is apt to unstring the nerves of a greenhorn. The Rebs fire these balls to kill their own men, not ours. If they did not keep up a constant firing, half of their men would desert. As it is, many get within our lines every night. ⁹²

The siege of Petersburg weathered the final winter of the war, and by most accounts it was a brutal season for the common soldier. Relatively comfortable within their winter quarters, the upper echelon, although aware of these inhumane conditions, seemed to do little to effect an end to the misery. Brigadier General A.A. Humphreys, 2nd Corps commander, offered this glum picture of the situation in the trenches before him:

The winter of 1864-65 was one of unusual severity, making the picket duty in front of the intrenchments [sic] very severe. It was especially so to the Confederate troops with their threadbare, insufficient clothing and meager food, chiefly corn bread made of the coarsest meal. Meat they had little of, and their Subsistence Department was actually importing it from abroad. Of coffee, tea and sugar, they had none except in the hospitals... The condition of the deserters who constantly came into our lines during the winter appeared to prove that there was no exaggeration in this statement. 93

Troops in the trenches comprised a unique segment of nineteenth century information-craving culture. Like friends and family living comfortably back home, they also held an insatiable thirst for knowledge of the war surrounding them. A squadron of journalists, artists and photographers representing major newspapers responded to this demand. These media troops, stationed on assignment among the camps, mingled with soldiers and officers garnering information. On many occasions, daring correspondents slipped into the front lines to feel the pulse of war, composing a narrative of the experience for their readers. Photographers, Mathew Brady and Alexander Gardner and artists, Alfred Waud and Edwin Forbes, photographed and sketched scenes, depicting the war-scape with accuracy and detail. Rough sketches from the front lines were sometimes left incomplete, to be finished afterward in safer, more comfortable surroundings. Back in the studios of larger cities, another army, armed with pen and ink, produced intricate engravings of these photographic and freehand images which were then reproduced in newspapers and fine gallery prints. Published accounts in popular newspapers and journals such as The New York Herald, Harper's Weekly, Frank Leslie's Illustrated Magazine, and The Richmond Examiner found their way back into the trenches and passed among troops until tattered to pieces. Northern papers arriving daily at City Point were delivered to the front lines via the U.S. Army Military Railroad. Newsagents pitched camp tents and hawked the latest headlines along rail sidings and corduroy roads. Some papers sold for ten cents, a considerable price relative to the meager earnings of a soldier. Those who could read would recite for those who were willing to listen. On the front line, isolated and exhausted from exchanging insults and lead, rival soldiers swapped information. Reports on visiting generals or dignitaries, regimental hometowns and victory or defeat in fighting afar, were popular topics discussed across battle lines. From the Petersburg trenches on March 16, 1865, a Reverend wrote:

a Johnny raised a little white flag, and held up a paper. One of our boys started on the run, with a "Herald." They met in the middle at the Rebel abatis, shook hands, and exchanged papers, and both ran back. This was followed by at least a hundred of paper for paper, and coffee for tobacco. The boys were all on the parapet ...then the rebs called out, "Yanks, hunt your holes, we are ordered to fire." Down went all heads, and bang, bang, went the guns. 94

This sport of trading newspapers was certainly not condoned by officers of the high command. In fact, they feared that army strategy and secrecy was compromised by such liberal exchanges among the ranks (Figure 2.20). Lieutenant General Grant was gravely concerned and set out to prohibit this practice. On November II, 1864 he wrote to the Secretary of War:

All the Northern papers of the 10th, and especially the New York Times, contain the most contraband news I have seen published during the war. The Times lays out Sherman's programme [sic] exactly and gives his strength. It is impossible to keep these papers from reaching the enemy, and no doubt by tomorrow they will be making the best arrangements they can to meet this move. 95

Grant sent a second message to Major General Meade that day, requesting that he prevent, "to-day's papers getting into the hands of the enemy" ⁹⁶ The order was immediately handed down to Major General Parke commanding the 9th Corps, at Peebles farm, whose soldiers occupied the trenches there. He dutifully responded that he had, "siezed [*sic*] all papers of the news agent" but mentioned that other agents were selling papers "along the railroad from City Point to Warren Station" and that it seemed unfair to prohibit sales in his camp. ⁹⁷ In testimony to the power of the press and allure of the written word, Meade's assistant responded to Parke's rebuttal, "The newspapers have been allowed to come to the army from City Point, and General Meade says it is unnecessary to restrain your agents from disposing of them as usual. Care should be taken, however, to prevent them from reaching the enemy through the pickets." ⁹⁸

While soldiers held court in their trenches, trading was a popular occurrence and a picket's advanced post sometimes functioned as a commodity brokerage. Confederates rich in tobacco swapped for Union coffee and other goods in short supply. As pickets developed a mutual dependence upon the stores of their enemy, an economy of fair-trade developed which engendered communication among rivals. Soldier-bonding emerged naturally, creating a unique fraternity among antagonists. An environment of mutual trust evolved, creating a community of warfare, which spanned the ravaged field between opposing lines. Veteran soldiers disillusioned

with lethal rifle dueling and resentful of having surrendered their liberties to army life, made arrangements between themselves. Relying on a timeless code of honor, they practiced an unofficial social intercourse. Disregarding army policy, they established rest periods and ad hoc truces for trade, conversation, poker games and worship. Soldiers ceased firing to retrieve their dead. Union army Chaplain, Clay Trumbull describes a truce in his war memoirs:

...in some cases old acquaintances recognized each other, or relatives met face to face...before Petersburg, a father in the Maryland Union regiment met his son, a soldier in the Confederate regiment... they greeted each other affectionately, and talked together until the signal came...when they sprang apart, each to his own lines...against each other in deadly conflict. 99

As the siege wore on, Grant's strategy of debilitating Confederate supply lines brought many southern soldiers close to starvation. Soldiers of both armies developed a tolerance of hardship and intense suffering. The misery endured by the wounded compounded the horrors of war, compelling brave soldiers to plead for death to relieve their suffering. Union army Chaplain Armstrong's diary entry of March 24, 1865, "...The rebel loss was frightful. And how they were torn and mangled by shell and grape! The scenes I have witnessed and the sounds heard on the battlefield, and in the hospital, are not to be written or told." 100 The practice of field medicine was a horror during the Civil War. Modern armaments inflicted horrendous damage to the human body. Grapeshot and canister sprayed a field with shards of steel and lead projectiles, mowing down soldiers, tearing through uniforms and burrowing into flesh and bone. Exploding missiles dismembered and maimed (Figure 2.21). Dead, wounded and mangled bodies littered the battlefield, inaccessible to ambulance corpsmen under heavy fire. Many bled to death. A soldier wounded in battle was subject to a pernicious cycle of infection, gangrene and amputation. Without medical attention wounds turned septic, while treatments lacking antiseptic practices caused further complications. Maggots infested these patients, thriving on diseased tissue. In the crush of casualties following a battle, attending physicians were ill-equipped and understaffed. Medical procedures held inside makeshift hospital tents were a callous and medieval affair. Army surgeons smoked cigars and frequently operated holding a knife in their teeth, with both hands wielding blood-soaked instruments that passed infection from one victim to the next: A doctor wrote,

...the surgeon snatched his knife from between his teeth ...wiped it rapidly once or twice across his blood-stained apron, and the cutting began." ¹⁰¹ Another Union surgeon reported, "We operated in old blood-stained and pus-stained coats, the veterans of a hundred figh s...with undisinfected hands ...we used undisinfected instruments, ...and still worse used sponges which had been used in prior pus cases and had been only washed in tap water. ¹⁰²

An unfortunate patient had no recourse, as a limb was severed, then cauterized, sometimes without the benefit of anesthesia. Chaplain Armstrong attended to the wounded behind the lines at Petersburg. He recounted a grotesque scene in a letter to his wife, "yonder is a tent from which comes horrid shrieks and groans ...look in at the door and (you) will quickly hide your eyes and stop your ears ...As you pass from this tent ...There is a promiscuous heap of trunkless [sic] limbs. I cannot describe what I have witnessed. Nor would you want me to." 103

Behind the Union lines lay the vast infrastructure of the war effort. Reserve troops, Quartermaster Corps, Army Engineers, teamsters, laborers, horse-handlers, blacksmiths, surgeons, ambulance drivers and undertakers, dwelled in relative security, beyond range of enemy artillery and shot. Field hospitals, stockades for prisoners, corrals for horses and livestock, mess halls, kitchens, railroad stations, and gallows were assigned space. Tents and informal huts constructed of low log walls and pitched canvas roofs, dotted the landscape in ordered rows. In contrast to the primitive accommodation found at front line trenches, camps positioned safely behind the lines were further developed and infinitely more comfortable. After the frenzy of ordering camp subsided, engineers and troops with idle hours indulged in creatively applying final details to camp architecture and design (Figure 2.22). Photographer Alexander Gardner, known for his evocative photos of conditions throughout the conflict, offers this idyllic description of Federal camps he photographed before Petersburg:

"The ingenuity and taste of the American soldier is strikingly illustrated in the variety of architecture with which he adorns his summer quarters ... The forests are ransacked for the brightest foliage, branches of pine, cedar and holly are laboriously collected. Camps are surrounded with neat hedges, arches bearing the corps badge ... and the tents are sheltered from the sun by roofs of deftly woven twigs and leaves. Sometimes a framework is erected around a number of tents, upon which is fastened a thick covering of evergreens, completely hiding the interior, and forming a home delightfully cool, even in the hottest days."

Following his tour on the Petersburg front, a drum major from the 9th Corps wrote, "we moved and now have comfortable quarters ...a good log house with a board floor a door, washstand in front, frying pans cupboard, blacking brush, bottles tin cup benches [sic]." ¹⁰⁵ In at least one instance, the results imbued a sylvan atmosphere of the Picturesque, an unlikely setting for a war torn campsite. The 50th New York Engineers, stationed near new headquarters at Peebles Farm, built a winter camp replete with a rustic log church, cabins, and a 150 foot tall signal tower. The camp as an anomaly of war was quite the attraction, winning admiration and notoriety among soldiers, officers, war correspondents and civilian visitors.

When they weren't building their own, the Union army had a penchant for appropriating southern architecture. As thousands of armed troops marched through a region fighting and extending battle lines, local residents were forced to flee abandoning their homes. Some structures caught in the midst of a firefight were shot to splinters, compliments of invading or defending riflemen. Others were ransacked and burned by marauding cavalry, or looted by the swarm marching past. Union soldiers acquired a reputation as a plundering army, evident in a popular sobriquet used by southerners to describe the conflict, "the war of northern aggression." Public buildings, mansions and finer homes were commandeered by the upper echelon of the army and retrofitted into command posts or headquarters. The Globe Tavern on the Weldon Railroad was used as headquarters for General Warren's 5th Corps. Here the offensive to extend the Union lines toward the South Side Railroad was mobilized. Poplar Spring Meeting House on the Church Road saw duty as a field hospital used by both armies, and the Peebles house was transformed into Army of the Potomac headquarters by Major General Meade. Subordinate officers found their shelter in sheds, log and canvas tents or retrofitted outbuildings, commonly referred to as shebangs.

The tedium of camp life became apparent during the siege. War operations tempered in late fall of 1864 and as the threat of a long, cold winter approached, a routine established itself. Following a rotation on the front line, soldiers complained of boredom in camp. A New York soldier wrote, "dull, duller, dullest ...nothing can exceed the monotony of camp life." ¹⁰⁶ To combat boredom during hours not dedicated to military protocol, the ranks passed time enjoying a full compliment of amusements. A social order developed which included events such as greased pole climbing, greased pig chasing, foot and horse racing, baseball, cricket, and gymnastics. Card games and storytelling spontaneously erupted whenever a few troops found themselves in a circle. Gallows doubled as a frame in a popular game of tenpins (Figure 2.23). Country men played fiddles, flutes and banjos. Army bands serenaded officers outside headquarters. Cockfighting, popular among the Confederates was seldom permitted on the Union lines. Alexander Gardner recorded this rare scene of camp amusement in front of Petersburg August 1864 (Figure 2.24). Horse racing was especially popular. One course was held along a level section of the Halifax Road, near Fort Wadsworth at Globe Tavern. Another recorded race took place at Peebles farm on March 17, 1865:

the Irish Brigade of the II Corps, got up a grand race, with printed programme and every luxury...the course laid out ...in rear of what you remember as the noted Peeble house. There was a judge's stand flaunting with trefoil flags, and a band beside the same ...then a bugler blows at a great rate and the horses are brought to the line; the bugler blows at a great rate some more, and away they go. There were a good many different races...Everything was extremely quiet and orderly, and no tipsy people about. 107

In an attempt to promote esprit de corps, visits from dignitaries, luminaries and statesmen, were given high profile. These special guests of the army sauntered through the camps overseeing army operations, standing in review of dress parade and paid their respects to the fighting troops, dead and alive. Occasionally the tour

would include a glimpse of gritty, front line trenches, courtesy of the becalmed enemy guns that particular day. Major General Meade wrote to his wife of such an instance from his camp at Peebles farm on October 18, 1864:

Yesterday General Grant came up in the morning with the Secretary of War, Secretary of the Treasury, the Collector of New York, Mr. Hooper, member of Congress from Boston, together with several military dignitaries. They spent a short time at my headquarters from whence I took them to see a part of the lines, after which they returned to City Point, I accompanied them. At City Point I met Admiral Porter and Captain Frailey, each with his wife. As these ladies desired greatly to go to the front and see some rebels, I persuaded their husbands to return with me, and we stopped the cars near Hancock's headquarters, inspected our line and the rebel works, and then went to Hancock's who got us up a comfortable supper, and after dark shelled the enemy's lines. They seemed greatly delighted, and returned about 10 p.m. to City Point. ¹⁰⁸

Not all of the amusements at camp were light-hearted (Figure 37). The penalty for desertion became a macabre form of troop entertainment. When deserters were captured they would face a firing squad. As a prelude to the event the deserter was hauled through the camp, accompanied by a dirge, wearing a placard stating his offense. These somber public spectacles required mandatory attendance. A Colonel from the 2nd Rhode Island Volunteers, described such a scene in his diary entry of January 6, 1865:

Today I witnessed a sad sight- the execution of a soldier who deserted from a New Jersey Regiment. The condemned man first rode about the camps in an ambulance and seated upon his coffin...I had a look at him and made the remark that if they let him alone he would die from fright... our entire division paraded to witness the execution... the coffin was placed near the grave... the man was seated upon it with his eyes bandaged... as the reports from the muskets were heard the man fell back dead... the division was marched by... as each company approached the Captain gave the command "Eyes right", and each soldier was forced to look at the body. I was glad when it was over. ¹⁰⁹

Troops were aware of their position relative to military boundary. Headings on letters written home offer vague place names like "before Petersburg." Soldiers exacted their positions relative to architectural references, whether standing intact or in ruins. Names like: Six-mile house, Yellow Tavern, Burnt house, Miss Peagrams, Jones', Peebles, or Wyatts, assumed a provincial sense of location and direction. Place was also inferred by proximity to a nearby fort or headquarters. Simply stating "Fort Fisher," or naming a division or corps, like "Ist Division, 6th Corps," would suffice to identify a position. Likewise, as so often evident in the milieu of war, leaders offered troops a reason for their existence. Soldiers admired certain officers. In such instances they would sometimes identify their position not by geography, but by whom they proudly served. For example, Crawford's Division, Butler's Army, or Rhode's Regiment were legitimate terms for the justification of place.

Although the Federal army had the advantage of greater numbers and a more developed supply network, throughout the siege, Confederates waged war with unique advantages. Having pre-established defensive positions they were less subject to arduous marches. Many were local and intuitively understood the terrain, while the Union army relied upon scouts and maps based on unfamiliar landmarks, references and inaccurate distances. When a Federal column marched through a landscape few friends lay in its wake. Yankee officers and scouts could seldom trust the directions of local 'confidants'. Hailing from lower latitudes, southern troops had no need to acclimatize to the sweltering heat of summer. Foremost, Confederate soldiers were fighting on their own soil, protecting their families, farms, towns and way of life.

THE BATTLE OF PEEBLES FARM AND POPLAR SPRING CHURCH

Grant's offensive had pushed steadily southwest by late August and having gained control of the Weldon Railroad, concentrated at Fort Wadsworth near Globe Tavern. The U.S. Military Railroad followed this expansion, reaching the area by September 10th where Warren Station was built as the western terminus for troops and supplies from City Point. From this base, Union skirmishers and cavalry probed hostile country to the south and west, running daily forays to reconnoiter and raid. With the Weldon Railroad in hand, the Southside Railroad, Boydton Plank Road and Cox Road now lay before Grant's mounted vanguard. In the weeks preceding the battle at Peebles farm, Brigadier General Gregg, commanding the 2nd Cavalry Division,

had been assigned to push the envelope of the current Union frontier. He sized up the situation in a series of messages to General Meade's headquarters:

September 28 ...My advance at Armstrong's, near Hatcher's Run, destroyed the telegraph line from Petersburg to Stony Creek, chopping down the poles ...a strong effort is being made to reach the (Boydton Plank) road, but I do not think we will reach it, having tried as much as possible ...will withdraw to Wyatt's and try the enemy toward Poplar Spring MH.

September 29 ...My advance reached works near Miss Peagram's [sic]; there learned of a force of infantry half a mile beyond that, I presume at Peebles. The presence ...made it impracticable. The road leading from Wyatt's to Poplar Spring Church is heavily barricaded and picketed. I have withdrawn my force to ...Wyatt's and do not think any further results can be produced in this direction. ¹¹⁰

The message was clear that Grant's objectives would not be achieved by a half-hearted turnout. Although well advised, the caution recommended by Gregg was not heeded and on September 30, General Warren mobilized his 5th Corps and two divisions of the 9th Corps to push off from their stronghold at Fort Wadsworth. By 9:00 am, a long column of troops was marching fervently west along Poplar Spring Road, en route to Boydton Plank Road, with its sights set on Petersburg. The Confederates had dug a perpendicular line of defensive works along Squirrel Level Road, incorporating a half-finished redoubt named Fort Archer. It sat amidst a clearing on Peebles farm. The fortifications were defended by cavalry and horse artillery, the main body of Rebel infantry being held back to protect Petersburg. Filing out of the woods into a clearing past the small meeting house, Union soldiers had their first glimpse of the Confederate fort as its battery opened fire 600 yards away (Figure 2.25). The leading division immediately took cover in a ravine that ran parallel to Squirrel Level Road and waited to gather strength for an adequate attack force. Colonel Lyman described his approach with General Meade a few hours later:

Most of the road was through a pleasant wood, chiefly oak. Passing the "church" (a little, old, wooden building that might seat forty persons), we turned to the right and came out on a large, open farm. On a roll of land, just ahead, was the Peeble' house (pretty well riddled with bullets), and ...more open land ending in a fringe of wood. Perhaps 400 yards in front was the captured line and the redoubt. ¹¹¹

At 1:00 p.m. two brigades of General Griffin's Division, 5th Corps braved the open field teeming with Confederate bullets and shell. This column defied heavy fire and steadily advanced, leading the charge on Fort Archer. Storming the parapet, they captured a gun and over seventy troops. Colonel Norval Welch, commanding the 16th Michigan Volunteers, shouted, "a commission to the first man to mount the parapet of that redoubt." ¹¹² He arrived first, and while standing on top of the parapet waving his sword to encourage the assault, was shot twice through his head. A new Federal fort, further to the northwest, would soon be named in honor of his gallant act (Figure 2.26). The fearless attack was described to L.A. Henrick, the New York Herald correspondent, by a proud General Warren, "A more magnificent charge was never made by any troops in any war." ¹¹³ A fragmented force of Confederates fled Fort Archer and rallied at a lunette to the northeast, attempting to make a final stand. These outnumbered troops were ousted and scattered back to stronger works situated along the Boydton Plank Road. A soldier in the 5th Corps described the fight just beyond the Poplar Spring Meeting House on land owned by its pastor, Reverend Talmage:

The pastor of this church, also a farmer, was named Talmage, and lived in a house near where we encamped, and the house is now Headquarters for our Division (Gen. R.B. Ayers Commanding). Mr. Talmage and his family of several children and wife were in their home when the battle was raging all about them, and they fled to one of the out-houses where they had thrown up and embankment ...the house and out-buildings were riddled with shot and shell, from first one side and then the other. The family were in a pitiable condition, their goods scattered and wrecked. 114

Federal engineers immediately set to the task of fortifying their newly-won position. By 3:00 p.m., the fresh soil of a hastily dug Union picket line had been connected to the works at the Weldon Railroad, setting up a temporary front. The battle was not over. Confederates were massing a counterforce of veteran troops in strong works behind Boydton Plank Road. General Warren ordered an advance from Peebles farm in two directions in an attempt to push north toward Pegram's property and Boydton Plank Road. General Potter's 2^{nd} Division, 9^{th} Corps, approached from the left, but hampered by dense woods and swamp was unable to connect

with the other 5th Corps Divisions of Generals Ayers and Griffin. The outnumbered Rebels seized this opportunity at 4:30 p.m., when General Wade Hampton's cavalry drove a wedge through this gap in the advancing line of Union soldiers. Separated and disoriented, Union forces were routed by Hampton's horsemen and dealt a heavy blow- 1,496 prisoners were taken and 514 were killed and wounded. Intense fighting broke into the open of Pegram's farm and further north to the cornfields of R. Jones'es farm. At sundown, U.S. Colonel James Wheaton, commanding rst Michigan Volunteers, was killed north of the skirmish at Fort Archer, at the site where Fort Fisher would soon be built. As the conflict raged on, the Confederates lacked the numbers to overwhelm their enemy, and the Federals managed to rally artillery and regroup, strengthening their original line they turned more topsoil on Peebles property. This position would mark the northern extent of Union offense until the following spring. Colonel Lyman, accompanying General Meade, continued his commentary:

At 5:30 we were sitting in the Peeble house ...when we heard heavy musketry beyond the narrow belt of woods that separated us from the Pegram farm; there was cheering, too, and then more musketry...there came from the woods a considerable number of stragglers, making their way to the rear, then came a piece of a regiment, with its colors, and this halted inside the captured works. The musketry drew plainly nearer, and things began to look ticklish.¹¹⁵

The next day, October 1st, brought heavy rain and renewed fighting. A telegraph line had been strung to the Peebles house, now a field command post. Confederates attacked the Union right flank on Squirrel Level Road and fighting broke into the cleared ground surrounding Chappell's farm house. Lieutenant Thomas D. Urmston gave his life here, leading the 12th U.S. Infantry. Fort Urmston would soon be built on the Union line, guarding Squirrel Level Road. Federal commanders anticipated a difficult fight and ordered reinforcements (Figure 2.27). At 9:30 am, Major General Meade sent the following message east to General Hancock commanding the 2nd Corps:

The major-general commanding directs that Gen. Mott's division be sent to Gen. Parke at the Peebles house, near Poplar Spring Church...Trains of cars will take his troops to the Weldon railroad close to Warren's headquarters, where they will give him someone to show him the road to Peebles ...sixty cars will be ordered-all there are on the road. 116

Most of the day involved disputes at Union outposts extended beyond the foothold at Peebles farm. Confederate forces would not abide the loss of further ground. They stirred Federal intruders from their temporary claims, but failed to evict them from the sodden furrows of Peebles land. The rain continued. At 2:00 p.m., a dispatch from the Peebles house headquarters to Brigadier General Gregg stated, "Gen. Mott's leading brigade has just arrived here, and is moving out to Parke. The whole division will soon be here, and as soon as it reaches Parke dispositions will be made to attack the enemy near the Peebles house ...the attack will be made as soon as practicable." General Parke, working at the front, offered his assessment of the situation at hand. Closer to the fight and perhaps better informed than headquarters, he was making slightly different arrangements while awaiting the arrival of Mott's 2nd Corps. At 3:00 p.m., he sent correspondence to 9th Corps headquarters at Peebles stating, "Any advance that we may be able to make this evening may result in the taking of the Peagram [sic] house, but I think nothing further. The enemy have artillery at that point ...the ground is getting very soft. No change has been made in my lines."

A conservative approach based upon field conditions was favored and held a Union advance in abeyance until the following day. Meanwhile further south at the lower Vaughn Road, General Wade Hampton's cavalry staged a series of unsuccessful charges on the Union infantry, in a desperate attempt to dislodge them from positions guarding the Federal southern flank. At dawn on October 2nd, the third day of battle, General Mott's 3rd division teamed with the 5th and 9th Corps, determined to take Boydton Plank Road. By 7:30 am, General Parke reported that he and Mott were in position and would soon advance the entire line. Two hours later, Parke informed his commanders, "the Pegram house unoccupied." ¹¹⁹ The Confederates had returned to their fortified works on Boydton Plank Road overnight, leaving little resistance in the area except a few skirmishers at the Davis house to the northeast. By II:30 am, the word to headquarters went out from General Parke that he found little opposition and had ordered a skirmish line dug in front of the Pegram house (Figure 2.28). In a

timely letter to his wife, Colonel Lyman described the scene immediately following these events, "the whole line advanced, established a front at the Pegram house ...The engineers were trotting around briskly ordering a redoubt here and a battery there, all intent on fencing in our new property."¹²⁰

General Warren sent a dispatch to General Ayers at II:50 am, hoping to grab more land to the north. Urging him to attempt the capture and control of Fort Bratton at Davis' house, he advised, "Everything but cavalry, as far as we have found out, has left this neighborhood" In a rare instance, the Union advance gained new latitude with relative ease, extending their works compliments of a strategy implemented by the southern army. Having one foot entrenched, the Federal force confidently strode to within range of their destination, only to find it unobtainable. The correspondent for the New York Herald diplomatically recounted, "Near the Boydton road a very formidable line of works was found, behind which the rebels were posted in heavy force. It was not deemed advisable to attack, and our men fell back, and occupy a safe position."

Typical of siege operations thus far, in the aftermath of battle, new lines were drawn while each side made a careful assessment of the outcome. The Confederates, in considering their inferior numbers, were wary of overextending lines that may prove difficult to defend. They elected to regroup and strengthen existing fortified works set into supremely defensible positions. The Federals, smitten with their new real estate venture, were aware of an opportunity to develop a landscape of engineered siegeworks before Petersburg. In a favorable commentary on the results of Federal army maneuvers around Peebles farm, L.A. Hendrick of the New York Herald concluded, "Our line has been lengthened a mile and a half; we have driven the enemy from his strong works only recently put up ...we are nearer Petersburg, and now securely threatening the Southside Railroad." ²²³

Fighting at the Battle of Peebles Farm occurred from September 30 through October 2, 1864. The conflict ranged across the landscape of Wyatt's farm to Poplar Spring Meeting House, Chappell house and Squirrel Level Road, then on to Peebles, Pegrams and Jones' farms. Depending on the writer, the battle was given a different name. A few southern papers called it "Jones' Farm". The front page of *Frank Leslie's Illustrated Newspaper* named the conflict, "The Battle of Poplar Spring Church" and *Harper's Weekly* entitled the events, "The Battle of Peebles Farm" (Figures 2.29 and 2.30). This conflict, resulted from a decisive move by Grant's Army of the Potomac, led by Major General Meade, to break the four month siege of Petersburg and forge on to capture Richmond. Although well intentioned, the plan fell short of its goal and, consistent with previous campaigns, resulted in high casualties. The struggle at Peebles Farm did however; manage to secure another valuable tract to the Federal claim surrounding this pivotal southern city, while continuing to debilitate General Lee's Army of Northern Virginia. When the smoke had finally cleared, the casualties for the Union totaled 2,898, including 187 dead, 905 wounded, and 1806 missing. Confederate losses, by close estimation were tallied at 1,300.¹²⁴

EVOLUTION OF FEDERAL LEFT FLANK AND FISH HOOK SIEGEWORKS

The commanding general directs that you send in the names of any officers of your command who fell in the recent engagements at Peebles farm, with a view to the naming of the new redoubts. 125

Following the operations of early October on Peebles farm and surrounding locals, Union soldiers and engineers engaged in protecting their hard-won turf. Their interventions would evolve, unimpeded by major battles, through the fall and winter of 1864-65. The result would be nothing short of a showcase for military engineering prowess, borne of a style fashioned from the U.S. Military Academy at West Point. By this juncture in the siege, veteran soldiers and engineers knew their business. The landscape was replete with building materials available for harvest by an abundant labor force, capable with an axe and spade as well as a musket. Hosts of troops camped on the land while Grant's railroad delivered a constant stream of supplies and

replacements from the depot at City Point. The army was now capable of turning out sophisticated siegeworks designed to protect the western segment of Union lines. *Headquarters*

Major General George Meade, leading the Army of the Potomac, was pleased with his latest acquisition. Recognizing the importance of posting a command within earshot of the battle lines, he opted to relocate his headquarters to this frontier. On October 2nd, his aide-de-camp wrote, "Here Gen. Meade sent me to look for a new camp ...It was a tedious business getting a spot, for the whole country was either occupied, or very dirty from old camps." Meade had another motivation for the move. He was tiring of the long commute to and from the battle fields. Shortly after the conflict at Peebles he wrote to his wife, "I was afraid you would be uneasy at not hearing from me during our recent operations, but my headquarters were some five or six miles from the scene of action, and it was always at midnight when I got back, tired out with the day's work, and had to start early in the morning, so that I really did not have time to write."

Army of the Potomac headquarters was established at the Peebles house and remained there until the siege was broken the following spring. The Federal concentration had sprawled more than two miles west of Globe Tavern and the Weldon Railroad and the terrain was now seriously overcrowded. Union defenses extended to a point just beyond the area where Fort Fisher was being built. To sort out the confusion, the Federals undertook a great organizational effort. The *Signal Corps* busied itself establishing outposts. Sharpening their focus on the slightest enemy movement, they constantly informed superiors and designers of relevant news, which led to revisions in the construction and placement of fortifications. Chief Signal Officer, Major B.F. Fisher, tapped out a continuous flow of messages over the wire:

October 4: I have one station near the Peagram [sic] house overlooking the enemy's lines in the vicinity of the Boisseau property. This is in charge of the Ninth Corps officer; one is being put up along General Ayres' front. Have not yet located on the left and rear.¹²⁹

October 5: The station on the Ninth Corps front sees a portion of the Boydton plank road between Ritchie's and Robertson's and will be able to notice movements made upon it.¹³⁰

October 8: At 5:00 pm Captain Davis reports about 1,000 men, infantry, moving westward on the Boydton plank road. They were seen passing a point a quarter of a mile west of the toll gate. ¹³¹

For the three weeks following the Battle of Peebles Farm, soldiers and engineers of the north and south relentlessly constructed and modified their defenses. Chopping and digging, skirmishing and drilling was the order of the day. A virtual chess game ensued on a playing field of engineered war-scape. Each army jockeyed its players into and out of positions dictated by skirmish, strategy and maneuvers. Shovels increasingly replaced firearms as the fighting declined and earthworks loomed omnipresent. On October 3, orders from General Meade to the 9th Corps commander, General Parke, stressed the urgency to complete the new fortifications-conscious of a plan that would insure their protection:

The commanding general desires you to have the intrenchments [sic], slashing, &c., pushed forward as rapidly as possible, working all the men you can. The redoubt at Clement's house will be put up and one in the rear to close the position. Major Michler is instructed to employ all the engineer officers and troops upon the work.¹³²

An hour later, General Parke replied,

Received your dispatch of 8:00 p.m. I will have the work upon the intrenchments [sic] pushed as rapidly as possible ...I have just received a report from our scouts that they saw considerable commotion in the enemy's lines. I think all these reports go to show that the enemy is adjusting his force to meet the new condition of things.¹³

Just two days after battle action at Peebles Farm, production of new camps and defenses was running at breakneck speed with all components of the Union army harnessed toward militarizing terrain. Major General Parke sent this update to headquarters, "Picket-firing continuous at the north-west angle of our picket line. I

have details at work on the redoubts at Pegram's and Clement's house, and I have furnished Captain Harwood, U.S. Engineers, with details for work on the rear line." ¹³⁴ Major N. Michler, U. S. Army Engineer Corps, was responsible for the design-build of Federal earthworks. He filed his report on the position and progress of ongoing excavations:

October 2^{nd} , ...on the morning after repulse of the enemy in his final attack, it having been determined to hold on to this position, ...was ordered to select a new line to connect the advanced point near the Pegram house with Fort Wadsworth, and locate the necessary intermediate works. The tracing, profiling and construction of them was immediately commenced ...Before daylight on the morning of the 4^{th} , by direction of the commanding general, ...made a reconnaissance for the purpose of selecting a line to be refused from the left flank toward the rear, and to be connected with Fort Dushane. The sites of several new redoubts were established, the connecting lines traced, and with large details their construction immediately commenced. 135

The new Federal stronghold was now delineated on the landscape. Later that day, Colonel Lyman and General Meade rode the extent of the Federal estate. Surveying the progress Lyman noted:

October 4th ...Some of our earthworks were very workmanlike, handsomely sloped in front, and neatly built up with logs in the rear ...a handsome sight to get a view of half a mile of uniform parapet...and see the men's shelter tents neatly pitched in the pine woods just in the rear, while in front a broad stretch of timber has been slashed.¹³⁶

This advanced line of Union siegeworks was anchored by a circuit of redoubts named in honor of officers who made the supreme sacrifice during battle at Peebles farm. Responding to an order for a list of their names, Brigadier General Crawford, commanding the V Corps, wrote on October 13:

... I have the honor to report the names of officers who were killed in the late battle at Peebles farm: Col. Norval E. Welch, 16th Michigan Veteran Volunteers; Capt. J. H. Wheaton, 1st Michigan Volunteers; Capt. W.H. Keene, 20th Maine Volunteers; First Lieut. Thomas D. Urmston, 12th U.S. Infantry; Second Lieut. J. Conahey, 118th Pennsylvania Volunteers. 137

Acts of courage demonstrated by these men were memorialized in earthen monuments dug by fellow soldiers on land owned by Messrs. Peebles and Pegram. These fortifications of the Federal left were bounded on the east by a segment of the Weldon Railroad and Halifax Road, with Fort Wadsworth guarding the northern end and Fort Dushane protecting the south. The properties lying south included Clements' and Davis'. Bordering to the west, Parish and Smiths', and to the northwest and north were, Boisseaus', Jones', Boswells' and Chappells', respectively. To prevent a flanking attack from Lee's Army of Northern Virginia, U.S. Engineers staked out their lines to return back on themselves; the leading edge formed an oblong arc that nosed its way precariously into hostile territory (Figure 2.31). A Private in the 9th Corps succinctly described the arrangement, "...we are a about half a dozen miles from Petersburg, in a southwest direction ...between the Weldon and Southside Railroads. Off to our left the line bends around our rear so that the enemy are on three sides of us." ¹³⁸

The Left Flank and Fish Hook

The earthworks situated on the northern edge of this line are referred to as the Left Flank. It originated in the east at Fort Urmston, then headed west to Fort Conahey and on to Fort Fisher. The line continued west beginning a curve through Battery 27 and Fort Welch, and then returned south/southeast to Fort Gregg, forming a hook. ¹³⁹ Army Engineers were lauded for their diverse design applications that contributed in forming this lethal, impenetrable defense. Each fort had a distinctive footprint and organization that corresponded to its adjacencies. This formal earthen assemblage, although appearing haphazard in plan, self-consciously adapted to conditions of terrain and defensible positions relative to the Union line. A hallmark of its design provided a relatively small force the ability to efficiently defend the works and garrison the forts, freeing the balance of troops to wage offensive campaigns without fear of losing their positions.

With efficiency and timing of the essence, Major General Parke, leading the 9th Corps headquartered on Peebles farm, was justifiably proud of the results achieved by soldiers under his command. On October 13, he wired this update to his superiors, "I have the honor to report that nothing unusual has transpired along our lines in the past twenty-four hours. The redoubts are all completed except two-one in the edge of the timber on

the right of the Peagram [sic] house, and one directly west of Peebles house."¹⁴⁰ Parke is referring here to Fort Fisher and Fort Gregg. His message confirms the immediate and professional response by officers, engineers and enlisted men to the October 3rd request to "push forward as rapidly as possible." ¹⁴¹ Running for over seven miles, a total of eleven forts including several batteries were created and in various stages of completion within a short time (Figure 2.32). Major N. Michler, supervised the works, informing his superiors in his weekly report of October 22, that:

...the whole line occupied by the Army of the Potomac was entirely constructed and in defensible condition ...The incredibly short time in which those (earthworks) to the west ...were built surprised the officers of our own army ...The works were well constructed and finished, and the infantry parapets are as strong as they could be made to answer a useful purpose ...The officers of the Corps of Engineers ...and the men of their respective detachments, must be given the credit for the immense amount of work accomplished. ¹⁴²

Beginning at Fort Wadsworth on the Weldon Railroad, a line of trenches connected west to Fort Keene, which protected Vaughan Road. Then, another series of parallels and rifle pits zig-zagged west toward Squirrel Level Road. Here sat Fort Urmston, the easternmost on the Left Flank line. It was dug as a hexagonal redoubt, during the conflict at Chappell's farm, in early October 1864. Three of Urmston's shorter sides confronted enemy lines to the north, northeast and northwest. Situated at Squirrel Level Road, the fort held positions for six field guns placed *en barbette* (elevated guns to fire over the tops of a parapet)- protecting Union gains by blocking access along that road bed. On October 21, Lt. Van Rensselaer of the engineers examined the front lines for, "any weak places in the abatis ...at the fort on the Squirrel Level road ...and if so, to have it strengthened." ¹⁴³ Fort Urmston's original parapet of 551 feet enclosed an area of roughly ¾ acre. It was built by the 3rd Battery, Vermont Light Artillery from October 5-12, 1864 and was designed to hold a garrison of 200 troops. ¹⁴⁴

To the left of Fort Urmston, 800 yards in a northwesterly direction, sat Fort Conahey. Its footprint was dug in twenty days immediately following the actions at Peebles farm, then dedicated to Lieutenant J. Conahey 118th Pennsylvania Volunteers, who gave his life for the Union cause in that battle. The fort was unique for its artillery casemates (enclosed chambers protected from hostile fire below the level of the parapet). Embrasures, a small opening providing a window for canon-fire, protected artillery crews from shot and shell blasts. Fort Conahey had an ovoid footprint; its northern exposure is detailed with a dentate façade. It had the capacity to hold eleven field guns, seven on the upper parapet, four fired through embrasure and three fired en barbette. The remaining four guns were located below in the casemates. This earthen redoubt enclosed roughly half an acre of ground which was garrisoned by a force of seventy-five troops of the 2nd Division VI Corps. 45 By the first week in November, an engineer report stated that, "Lt. Howell has had charge of the construction of Fort Conahey. The parapet and stockade are finished and the interior works are being pushed rapidly forward." 146 One week later an update filed by Major Michler informed, "the construction of Fort Conahey has been advanced ...and is now very nearly completed, four feet of earth already covering the magazine." ¹⁴⁷ The articulated business edge of Fort Conahey was capable of directing enfiladed fire to the north. When coupled with its neighbor, Fort Fisher, 600 yards to the west, a lethal crossfire addressed the field fronting an irregular line of Confederate trenches sprawled before Petersburg.

Destined to become the largest of all the Union forts built during the Petersburg siege, Fort Fisher, sat farthest north along the lines. It was named for Lieutenant Otis Fisher, 8th U. S. Infantry, who was killed on September 30, nearby in an area that later became Fort Welch. Engineers broke ground for this fort during battle actions at Peebles Farm. Fort Fisher's original design by Lt. C.W. Howell, U.S. Army Engineers, was a four-sided, almost square redoubt, holding seven guns. Construction was completed by October 18, 1864 (Figure 2.33). Situated on a slight prospect, it was perched just east of Church Road. Posted at a strategic position within the line, exposed to the northwest and north, it held a formidable command of the terrain. As

per original drawings, the relief of the redoubt was twelve feet with a six foot ditch and a parapet roughly fourteen feet wide. 49 In a few months, Fort Fisher would be transformed into a more developed, bastioned fort.

Initiating the curve of an arc to the southwest, 550 yards across the field to Fort Fisher's left, sat a well defined fieldwork known simply as Federal Battery 27. It was intended to be named Battery Abbott, but the title had already been given to another Union fortification. On November 16th, a company of engineers set, "a wire entanglement in front of the works from Fort Fisher to Fort Welch, to take the place of slashings removed by the troops. This entanglement ...extended along the whole front, to a point about 200 yards to the left of Fort Welch, and was completed on the 17th instant." This measure was not deemed adequate and on December 22, a dispatch was sent to the 1st Brigade Commander, of the 1st Division, 2nd Corps:

Gen.: The ...division directs that a new curtain between Forts Fisher and Welch be constructed by the troops of your brigade upon the lines staked out yesterday. The ditch to be six feet deep and twelve feet wide, and the earth to be used in the breastworks, which will consist of a banquette, with a berm of sufficient length to prevent land-slides. The work will be commenced at once and completed as rapidly as possible. 152

This message had the tone of a routine military request, yet it reverberated with a timbre of urgency. Increased enemy movements in the field dictated that a vulnerable segment in the line needed to be fortified. This earthwork straddled an important position, and as a battery it was not enclosed and defensible only from a frontal attack- posing an inherent weakness to a defensive line. Yet Battery 27's, three-sided face dovetailed with protective angles of fire from Fort Fisher to its right and Fort Welch, barely 200 yards to the southwest, alleviating this potential flaw. Constructed from late January through February of 1865, Battery 27 added a threatening dividend of firepower to the Fish Hook Line. Along a parapet of 433 feet, platforms for eleven guns were erected. David Lowe of the National Park Service suggests that eight of these were large siege guns, protected behind embrasures, capable of launching twenty to thirty pound shells.¹⁵³

The redoubt named to honor Colonel Norval Welch, who died storming a Confederate salient on Peebles farm, protrudes at the westernmost tip of the Fish Hook. It was designed and built directly after that battle from October 3-10, 1864. Built in the shape of a pentagon, Fort Welch surrounded eight tenths of an acre; its working exposures faced prevailing enemy forces from the northwest, west and southwest. Welch's parapets rose more than eleven and a half feet above the ditch and held a maximum of nine guns that alternated positions from *embrasure* to *en barbette*. Officers and men of the 50th New York Engineers had charge of constructing the work, supervised by Lt. Colonel Spaulding who reported October 3rd:

I sent Captain Hine during the night (Sunday) with two companies to the Peagram [sic] house to build a pentagonal fort for nine guns, five en barbette and four in embrasure. He reported the work ready for the guns on Wednesday morning and they were placed in the battery. The entire work, except the magazine, was completed on Friday and surrounded by a double row of abatis.¹⁵⁴

A jagged line of rifle pits and trenches, 550 yards long, curved in an arc south to southeast, connecting Fort Welch to Fort Gregg. The coordinates of these advanced works protruding into hostile territory before Fort Gregg, register the terminus of the Fish Hook line. Set in an exposed, pivotal position guarding the flank, Gregg negotiated a range of almost 200 degrees of enemy terrain. The saw-toothed western façade of this unique, six-sided redoubt, speaks to its critical position on the line. Fort Gregg comprises only half an acre of ground, and rises almost 13 feet from the base of its ditch. Designed to defend its stance, Gregg had platforms for six field guns and a prescribed garrison of seventy-five troops. The redoubt was named for Lt. James Gregg, of the 45th Pennsylvania Infantry. It was dug by Union soldiers during October 3-27, in 1864. ¹⁵⁵ (Figure 2.34)

Situated east of Fort Gregg, tucked safely inside the Federal compound, rose the parapets of Fort Wheaton. Originally dug by Confederate troops and black slaves in August of 1864, this hexagonal redoubt named Fort Archer, sat perched on high ground at Peebles farm as part of the Confederate Squirrel Level Line. Early in the Battle of Peebles Farm, Archer fell to the charge led by Colonel Norval Welch of the Union 5th Corps. Once absorbed into U.S. Army territory, the Engineer Corps reversed the direction of its firing aspect and

commandeered the earthwork for service as a second line defense. Fort Wheaton enclosed almost an acre with positions for a six gun battery, known to deliver explosive ordnance to the enemy from its protected niche. Private Fiske wrote from the front in December 1864, "But a few rods from here the rebel camp can be seen in plain view. They are within good shelling distance of Fort Wheaton. Directly in front of us a wood intervenes and shuts them out from view" 156

Patrick Station: U.S. Military Railroad

The helm of the Federal left was now located on the high ground of Peebles farm. As Signal Corps stations and telegraph lines crisscrossed the landscape, the only link missing in the chain of Federal communication was the railroad. On October 31, four weeks shy of pulling up stakes at Meade's old camp, Brigadier General Rufus Ingalls, Grant's Chief Quartermaster, sent a dispatch from City Point to the new Army of the Potomac Headquarters on Peebles farm. "Does Gen. Meade wish the railroad extended toward the Southside road? If so, a force can be put to work on Wednesday, a. m." The expected reply came promptly: "Gen. Meade will be glad to have the railroad extended as far as Peebles farm, that being the left of our line." ¹⁵⁷ On November 2nd, work commenced on the Patrick Branch of the U.S. Military Railroad. The new line continued west from Warren Station at the Weldon Railroad, through an expanse of forest before it emerged into the cleared fields of Peebles farm. One week later, the two and a quarter mile spur was completed, terminating at Patrick Station, on the doorstep of Meade's command post. The train service brought men and supplies to the camps, forts and front lines of the Federal left and serviced several headquarters in that precinct. Chief Engineer of the Military Railroads of Virginia, J. J. Moore wrote in his report of operations:

The work on the extension ...now called the Patrick Branch ...did not commence until November 2 on account of an engagement that took place near where the proposed line was to run ...Eight hundred and fifty feet of trestle-work, averaging twenty feet in height, was built. During its construction the weather was very unfavorable, it raining nearly all the time, making it almost impossible to do work on track. 158

Despite difficulties encountered during construction, this segment was completed in short order. The new rail line further enhanced the efficiency of the Federal war effort. By early December, operations that included a ride on General Grant's railroad were commonplace, as troops, officers and visitors commuted to destinations along all points of the Federal front. This dispatch from headquarters reveals the precise timetable associated with the service:

Dec. 9, 12:20 p.m. The commanding general directs that you send Capt. Soper's unassigned company New York Volunteers to Patrick's Station as soon as practicable by railroad. The company should, if possible, come up by the 3 p.m. train to-day. Capt. Soper on arriving at Patrick Station will report to Gen. Humphreys at the Peebles house. 159

Most soldiers rode the train under orders, shuttled to a new location. A few had the thrill of a ride for sheer recreation. In a letter entitled, "A Trip to the Front," a Union Private of the 5th Corps, tells of such a passage in February of 1865:

We climb to the top of a loaded train and are soon whirling through the bright morning air... we can see the rebel works, and ours too, from the top of the train as it moves along...call your attention to the city of Petersburg itself...the tall spires are plain to be seen, and occasionally you get a glimpse of the buildings. They don't look to be more than a mile and a half from the railroad...How pretty it looks in the warm sunlight this morning. Everything is so quiet and still that you hardly believe that between you and that city, there are two hostile armies, who have been seeking to destroy each other all they can for almost eight months...But we must hasten on. We shall find now a city of camps all along the way till we get to Patrick Station, which is at the extreme end of the line, and about fourteen miles from here. 160

Strengthening Siege Lines

Major-General Parke, commanding Ninth Corps:

The major-general commanding considers that the arrangements to guard against surprise are not sufficient to secure your command against it...additional precautions should be taken by having under arms...some part of your force. 161

Major-General and Chief of Staff A. A. Humphreys, November 18, 1864

From late November through December 1864, the Confederates were active digging more works in their sectors opposite the Fish Hook Line. Construed as a move to threaten their lines, the Federals responded in kind by strengthening the tip of their exposed left flank (Figure 2.35). Orders were issued November 30, 1864, to "prescribe garrisons" for Forts Fisher, Welch and Gregg. Each fort was to be assured a force of 150, 175 and 75 soldiers, respectively. On December 1, a report from the 9th Corps stated that a total of eight artillery batteries and forty guns were transferred "pursuant to instructions" to the Peebles house. The order directed "The artillery disposed as follows: Fort Fisher, C and I, 5th U.S. Artillery, 4guns; Fort Welch, 10th Massachusetts Battery, 6 guns; Fort Gregg, 1st New Hampshire Battery, 4 guns." In addition to strengthening the garrisons, an order by telegraph on December 7 from General Meade apportioned the number of troops to stand picket duty in the trenches for the upcoming winter.

Maj.-Gen. Gibbon's division, from left of Wheaton to right of Fort Fisher, 900 men; Maj.-Gen. Miles' division from Fort Fisher to Fort Cummings, both inclusive, 1,550 men...Second Army Corps, will assign 250 enlisted men to garrison Fort Urmston, 75 enlisted men for Fort Conahey, 300 enlisted men for picket...300 enlisted men for picket relief, with a proper compliment of officers ... The artillery... will have 150 rounds of ammunition per gun...The infantry will have 200 rounds of ammunition...six days' ration of bread, sugar, and coffee, four days' slat meat, two days' beef on hoof, and two days salt. 164

Evidently, the Federal commanders anticipated a storm of Confederates from the northwest sometime in late winter or early spring of 1865. Early in February, General A. A. Humphreys, ordered more men into the frozen trenches, "The number of men required to relieve the picket line between Fort Fisher and Fort Gregg is 500." ¹⁶⁵ Plans for a major expansion of Fort Fisher, and the construction of Battery 27 intended to bridge a gap in the lines between them. The Union army continued this buildup in response to the gaggle of Signal Corps telegraph reports citing increased enemy concentration downrange from the escarpments of Fisher and Welch:

Nov. 22, 1864 - 5:00pm, Church Road Station reports: ... strengthening the enemy's works to our right of Boisseau's property. They are also constructing winter quarters at several points on this front. 166

Dec. 3, 1864 A working party of 250 to 300 men building works northwest by north from Fort Welch....line about 300 yds. They are engaged in carrying dirt upon stretchers and pounding it down upon the works. In some places the logs of which the works are constructed can be distinctly seen, having not yet been covered...Due west of Fort Welch and left of Boisseau's property, enemy have erected a fort... enemy picket line is much stronger today... some of the men have not been relieved since yesterday.¹⁶⁷

December 16, 1864 - 8.45 p.m., The enemy have been strengthening their lines to-day. To our left of Fort Fisher the picket-posts have been connected, making a continuous breast-works. They have also been at work on what seems to be a fort on Boisseau's property. 168

Work on Fort Fisher and adjacent Battery 27 ensued through miserable winter conditions. Colonel Spaulding, commanding the 50th New York Volunteer Engineers reported on January 30, that "the severity of the weather during the past week, and the depth to which the ground is frozen, has prevented any considerable progress being made." ¹⁶⁹ The engineers intended the revised design of Fort Fisher and new excavations at Battery 27 to meet the challenge of a more adequate defense. This translated into taller parapets, more guns, powder magazines, and bombproofs, all tucked behind a fence of nasty entanglements. Troops kept busy and warm in work details, cutting trees and fabricating defenses.

For the past two days Capt. Dexter has been engaged with his company in hewing and preparing gun platforms for Fort Fisher. These platforms are fourteen by eighteen feet...materials for seven platforms have been delivered. Eight sections of chevaux—de-frise have been made during the week. ¹⁷⁰

Construction continued from January to mid-March 1865. By mid February the work was progressing well despite the uncooperative weather. A strong row of abatis with two lines of interlaced wire had been strung completely around the fort. In one week, 496 gabions were made and installed at Fisher, Battery 27, and portions of the 9th Corps advance line.⁷¹ Small companies of engineers organized troops from the 2nd, 5th and 6th Corps into details. A colonel from Rhode Island wrote:

Friday Feby 17/65- Today I have been at work in charge of a detail of six hundred men at work on a fort called Fort Fisher which is built across the Weldon Rail Road. It rained all day, and we worked in the mud and water. This fort will be a strong one, and as it is in sight of the Rebels we shall have music before it is finished.¹⁷²

The arduous process continued. Within the next week, 639 gabions, 204 fascines were made in camp and 3,523 feet of timber was hewn, delivered and issued for use at Fisher and nearby Battery 27. The Chief Engineer stated, "the work upon Fort Fisher has progressed as rapidly as the state of the weather would permit" 173 By February 20th, seven gun platforms and two powder magazines were added to Battery 27. Spaulding indicated, "The battery on the left of Fort Fisher ...parapets and traverses finished, and the work is now complete, mounting eleven guns." 174 His report continued, advising that eight gun platforms were installed and threefourths of the parapets were completed at Fort Fisher, with engineer officers promising to complete the work in five days. A week later, on February 27, Colonel Spaulding sent an update, "...parapets of Fort Fisher nearly finished. The work is ready for 15 guns and is enclosed with abatis. The whole fort will probably be completed to-morrow, except for the interior works, and these have not yet been commenced." 75 Final enhancements progressed slowly, but deliberately. Considering its design and size, and the adverse weather conditions, engineers and troops succeeded in a remarkable task. The result of their efforts produced the largest Federal fortification of the Petersburg siege. When combined with its flanking earthworks, the arrangement posed a daunting threat to the Confederates. Fort Fisher now featured four corner-bastions protruding well beyond the original perimeter, enhancing its ability to serve a menacing barrage of fire in an unlimited direction (Figure 2.36).

The new outline of Fisher was so large, that during construction, officers stationed in the original fort complained that fire and sight lines were eclipsed by the new work. This led to a heated exchange between the construction engineers and General A.A. Humphreys, the II Corps commander, who wrote on February 1st, "The new Fort Fisher completely obstructs the fire of old Fort Fisher despite my caution to conduct the work so that it will not be an obstruction at that point. I beg that you will have more constant supervision and direction of the work by some officer of engineers."¹⁷⁶ A brisk reply came from Chief Engineer, Major J.C. Duane, "An officer of engineers visits the works on new Fort Fisher every day. The masking of the guns at old Fort Fisher is unavoidable." ¹⁷⁷ Humphreys immediately shot back, "I must differ with you. The length of time the new work has obstructed and probably will obstruct the fire of the old might, I believe, have been, and may be, much shortened."⁷⁸ The issue was put to rest four hours later when Humphreys wired another message to Duane, informing him that four guns would be delivered to the new fort that evening.⁷⁹ The redesigned fort held emplacements for nineteen field guns, fifteen firing through embrasures, four firing en barbette. Traced to a significantly larger footprint, it now encompassed an area of almost 4 ½ acres. This included three traverses one over 177 feet long, three magazines and an interior stormwater drainage system, which was completed by March 20, 1865. That day, a report of Capt. Van Rensselaer, in charge of Fort Fisher read, "The entire parapet has been redressed, on account of the damage caused by the heavy rains." Fisher's parapets stretched 1/3 mile, commanding expansive views of the terrain. The average relief of this earthwork was over fourteen and one-half feet. David Lowe, estimates that 10,973 cubic meters of dirt was excavated, demanding a total of 2,058 labor days, to complete the earthwork.181

Before the opening rounds of fighting ensued in 1865, Confederate trenches extended for 35 miles around Petersburg, supported by a force of 60,000. The strength of the Union Army opposing them was estimated at 110,364. The Federal left flank now rippled with sinew as all fortifications along the lines were developed,

enhanced and strengthened. This strategy to garrison the forts with a small, but efficient number of troops capable of holding the line enabled commanders to free a greater force eligible for the upcoming spring offensive. Top ranking Union strategists kept a constant eye toward the South Side Railroad, Boydton Plank Road, Petersburg and Richmond. Soon winter would break, and fighting would commence.

Signal Tower

While Battery 27 was dug and revetted and Fort Fisher given its garrison, another interesting feature was rising on the landscape owned by the Peebles family. Since the value of Signal Corp's intelligence reports had become indispensable to army operations, plans for a new observation tower on the left flank were in the works as early as November 29. Official correspondence buzzed with expectant talk. U.S. Grant's Chief Signal Officer sent this memo to General Meade's camp, "The general commanding wishes to know what progress you made, if any, in the erection of the tower referred by him." The reply came back, "the tower referred to was not built, as it was deemed best to wait awhile before taking action upon it." ¹⁸³ The time was right in early winter of 1865 and the U.S. Army engineers, never idle, set about to raising a timber pylon. To magnify the Federal viewshed, this structure would be sited behind Fort Fisher on the high ground of Peebles farm, in the front yard of General Meade's headquarters. The engineers' progress on the tower was delayed by inclement weather. On January 23, Col. Spaulding's engineering report read, "The cold weather has caused the work on the signal tower to progress slowly, it being very difficulty and hazardous for men to work at such an elevation, upon insecure footing when the weather is cold and stormy. Major Hine reports all the material on the ground, 130 feet framed, sixty-eight feet raised, and sixty-four feet completed." ¹⁸⁴

On February 8, a Union soldier visiting the 6th Corps observed:

On a plat of ground between the 6th Corps and the 2nd, they were building a high "lookout," which has already reached an altitude of 140 feet. How much higher it is going isn't known, but already an observer on top can overlook a large tract of the enemy's country. The rebels had honored it by sending one shot plunging over into our camp, but that elicited no reply and did no damage. ¹⁸⁵

Colonel Spaulding reported February 13, that although twenty-six additional feet had been added, cold and windy weather postponed further work on the tower. Major Hine promised that "three of four days of mild weather will enable him to complete the work." ¹⁸⁶ The long-awaited news came in an official message to army headquarters from Spaulding, dated February 20, 1865. "The signal tower is so nearly completed that it will be probably finished to-morrow ...drawings of the tower will be furnished, with a detailed description of the work." ¹⁸⁷ With the tallest tower of the Union army completed to 145 feet, the Signal Corps handily monitored all Confederate movement and dispatched the information to a central command (Figure 2.37). Captain Davis wrote, " ...the stations were all in successful operation on the morning of the 29 ultimo, and all connected by signals with a station at the deserted house, (Pegram's) ...from our right to the vicinity of the tower on Peebles farm, and a telegraph line had been run to this tower, thus connecting all with these headquarters in the field."

50th N.Y. Engineers Camp

As fighting calmed to a level of obligatory exchanges, and defensive lines swelled with excessive layers of protection, troops settled in for a long winter. Behind the front lines, a segment of the army had already been attending to the duties of better housekeeping. "We have been busy all day improving our camp and my headquarters. We have built a fence in rear of the line of tents and put white sand in all of the streets. This gives a very clean appearance to our camp which we think is one of the best in the Army." 189

The 50th New York Engineers camp became a wartime attraction. It was situated east of Peebles farm on the site which is now Poplar Grove Cemetery. The camp was laid out by surveyor's transit in formal military order,

yet tidy log cottages lined along narrow streets, offset by a canopy of existing conifer and hardwood trees resembled the sylvan atmosphere of a rustic alpine village (Figure 2.38). A variety of army services were quartered in this camp. The Surgeon's office, hospital and ambulance corps occupied a quadrant, as well as officer's quarters, drummer's quarters, Sutler's store and pontoon works. Wooden walkways, raised above grade connected the dwellings and helped to control the infiltration of mud into shebangs and other dwellings (Figure 2.39). The Headquarters tent resembled topiary, with a twin gothic-arched façade and a large insignia of the Engineer Corps covered in laurel (Figure 2.40). The camp's centerpiece and drawing card, a rustic log chapel, built by engineers under Captain McGrath was crafted in the popular Picturesque style. Featuring gothic details, it including a tall, central spire fabricated of hewn logs taken from the surrounding area (Figure 2.41). This house of worship, named *Poplar Grove Church*, was completed in late February 1865, and intended to replace *Poplar Springs Meeting House*, which was used as a field hospital by both armies before and after the Battle of Peebles farm. First services were held by Reverend Duryea of New York, on Sunday, March 5th. The church had secular uses as well, providing a venue for social events enjoyed by clergy, officers, soldiers and camp visitors.

An officer described a fete held on March 10, 1865:

Yesterday ...we had a "Matinee Musicale" at the Chapel of the 50th New York Engineers. Nothing but high-toned amusements ...the band was the noted one of the New Jersey brigade, and consisted of over thirty pieces ...We had a batch of ladies, who by the way, seem suddenly to have gone mad on visiting this army. No petticoat is allowed to stay within our lines, but they run up from City Point and return in the afternoon. ¹⁹⁰

THE ASSAULT OF MARCH 25, 1865

Operations resumed on this day in the region before Fort Fisher and Welch on the Federal left flank. Three divisions of the 6th Corps, lashed out through a break in the abatis, left of Fort Fisher. The 102nd Pennsylvania Volunteers charged Confederate rifle pits and advanced works, connecting with the 1st Maine Volunteers opposite Fort Fisher. A furious exchange of artillery filled the air, bursting shot and shrapnel overhead and exploding craters into the ground. Cannons thundered from the parapets of Forts Fisher, Welch and Battery 27, intent on softening Confederate positions. The 2nd Vermont Regiment drove the Rebels back to their main works from entrenchments along Church Road at the Jones house. In the captured trenches they were joined by the 3rd Vermont Battery, who bombarded the Confederate rear line from this advanced position. This engagement extended the field and created breathing room from the encroaching Confederate army. The revised Federal edge of this zone of contention came to within 2,500 feet of trenches occupied by Confederate defenders. These actions would soon prove invaluable to an upcoming Union advance, but the cost was dear. The 6th Corps' casualties were tallied at 47 killed, 402 wounded and 30 missing, while 469 southern prisoners were taken. On March 28, Lt. Colonel Tracy, 2nd Vermont Volunteers, submitted his version of the event:

they charged in and captured the enemy's line in front of the Jones' house...I ordered the Second Vermont Reg't. To charge and take the Jones house, which was gallantly done! Finding that my regiment were the only troops advanced beyond the works and that we could do no good by remaining at the house, I ordered my regiment back to the earth-works we had captured, keeping skirmishers out near the house. Afterward, finding enemy sharpshooters using the house for a protection, I sent men out with orders to burn it, which was immediately done. 192

From this advanced position, Federal officers began to scrutinize the formidable Confederate defenses. In search of a vulnerable segment to direct an attack, they discovered a ravine beyond their forward ditches which ran uphill through a break in the line of earthworks. This cleft in the land was adjacent to Arthur's swamp, described as a dense, impenetrable quagmire. Both of these features would soon be negotiated by troops in an impending Union attack.

THE BREAKTHROUGH

My command occupied Fort Fisher, a large earthwork on the line of the Third Division, Sixth Corps, near the signal tower, just in front of Patrick Station, which work I continued to occupy until the morning of April 2, 1865, when the Sixth Corps broke through the enemy's lines in front of Fort Fisher. ¹⁹³

Captain Romeo H. Stuart, 3rd Vermont Battery Vols.

On April 1st, General Grant received a note at his headquarters near Dabney's Mill, informing of Generals Sheridan and Warrens' success in routing southern cavalry and Pickett's infantry at Five Forks. With Robert E. Lee's right guard now beaten and scattered, the South Side Railroad was exposed. Grant was anxious to see his plan to fruition by dealing the final, devastating blow to his adversary to take Petersburg. Colonel Lyman witnessed this historic moment and later wrote, "Grant folded the slip of paper, and, looking at Meade, said, very quietly: 'very well, then I want Wright and Parke to assault to-morrow morning at four o'clock.' These dozen words settled the fate of Petersburg and of Richmond!" 194

George Gordon Meade now held the working orders he needed to strike the Army of Northern Virginia and put an end to the siege. Actions of March 25th secured the valuable ground needed for staging a massive charge on the Confederate works. General Meade stipulated that the 1st, 2nd and 3rd divisions of the 6th Corps would lead the attack. The corps commander, Major General Horatio Wright, could hardly contain his esprit-de-corps. Equally exuberant was General Ord, who promised Grant he'd plunge into the southerner's works, "...like a hot knife goes into butter." ¹⁹⁵ Wright responded to Meade by pronouncing, "Everything will be ready. The corps will go in solid, and I am sure will make the fur fly ...there will be no hesitation ...I expect we will have broken through the rebel lines fifteen minutes from the word 'go'." ¹⁹⁶

The plan of attack called for Wright's divisions to form in echelon between Fort Fisher and Fort Welch at midnight and await a signal gun from Fisher at 4:00 a.m. At that instant, the troops, resembling the form of a massive wedge, were to advance towards the enemy works between the burnt house and their left. 197 Contrary to a typical full tilt screaming charge, this pre-dawn maneuver was planned as a clandestine attack. Officers were ordered to inform the troops that musket fire was disallowed, for fear of divulging their advanced position. The orders read, "The necessity of perfect silence in this movement up to the time of making the assault cannot be too strongly impressed upon the command." 198 Knapsacks and canteens were left behind. Soldiers consigned their personal effects and letters to trusted friends who would remain safe behind the lines during the impending fight. Some pinned nametags to their coats in case of the inevitable. Axemen took the lead of the assaulting columns. Bayonets were mounted. Garrisons, purged of available troops from Forts Urmston east to Fort Howard, were reduced to a skeletal force to safeguard against a possible Rebel counterattack. In a brazen move, the rear lines stretching from Fort Urmston to Fort Gregg were abandoned. 199 The Union army wanted to display its full force for this event. The 2nd Division, positioned at the tip of the wedge and closest to the enemy's lines, would lead the attack. The date was April 2nd, 1865. Before Fort Fisher and Fort Welsh, the left flank of the Union army coiled its strength, ready to spring a frontal attack on the imposing, untested Confederate defenses poised before Petersburg. Within the next twenty-four hours, troops of the 6th Corps would pull the Confederate lynchpin by breaking siege lines and marching into Petersburg and on to Richmond. Strategy had been carefully mapped as Major General Wright attested, "The point chosen for the assault, selected after the most careful considerations, based upon personal examination and the reports of a large number of officers who had for a long time scanned the works of the enemy, was in front of Forts Fisher and Welch, over ground perfectly cleared of trees and offering few natural obstructions, except the marshes which the front of the enemy's line was intersected." 200

The prelude to the attack was a feat in itself since it involved a multitude of 17,000 troops. As early as 11:00 p.m. on April 1st, regiment after regiment, filed out of the works between the two forts, secretly blanketing the terrain with blue-coated forms laid prone in the night. A supply mule loaded with picks and shovels clattered onto the field in front of the 1st Division, inviting Rebel sharpshooter fire. This generated a series of heavy

volleys from Confederate trenches, incurring many Union casualties. Remarkably, however, according to an front-line officer, "the men behaved well during the whole of severe fire, without returning a shot or uttering a word to indicate their presence to the enemy." ²⁰² The patient attackers waited in the damp pre-dawn silence, completely exposed before their protective works. At 4:40 a.m., a delayed signal gun finally sounded from Fort Fisher, heralding the advance. ²⁰³ A dense fog muffled the sound of trampling boots and heavy breathing as the Union soldiers approached their foe.

The 2nd Division commander, General George Getty, described the ensuing charge, " ...just as the enemy's picket line was gained the silence was broken by a scattering volley. The troops instantly responded with a ringing cheer and pushed on in face of the enemy's fire, which was now spitting along the whole line." ²⁰⁴ Then, Confederate field guns opened up, hurling grape-shot and canister. The rst Brigade of the 3rd Division, led the charge before Fort Welch, its commander's report recounted the action, "Instantly a terrible fire of musketry and artillery was opened upon us by the enemy, but my men gallantly and bravely advanced at a double-quick and in a few moments scaled the breast-works, which at this place were from twelve to fifteen feet high." ²⁰⁵ The 2nd Brigade, to its right was trammeled by, "the deep darkness and the deep swamp to be passed through, and from a severe and annoying fire from the enemy." ²⁰⁶

Across the swamp to the east in front of Battery 27, troops of the 2nd Division's 2nd Brigade clamored uphill along a narrow ravine. Using the land as a shield from enemy fire, they poured through a fissure in the Confederate line. Footing was difficult for the attackers, running at a double-quick on soggy ground. Yet in almost total darkness, facing intense enemy fire, they pushed on. Once the forward entanglements of *abatis* were hacked away, troops scrambled over ditches and scaled steep parapets, others scurried through sally ports and traverses to gain access to the defensive works. A Colonel from Rhode Island offered his version of the story, "I fell into the ditch with a number of my men after me ...the Rebels fired their cannon and muskets over our heads, and then we crawled up the rope and onto the parapet of their works, stepping right among their muskets as they were aimed over the work. It was done so quick that the Rebels had no chance to fire again but dropped their guns and ran."²⁰⁷ Other versions of the conflict were not this simple. Most of the Federal onslaught was met at the southerner's works where brutal hand to hand combat ensued. An aide-de-camp observing the action wrote, "...the Rebel lines sorely beleaguered (in) outlying redoubts ...In one was a Rebel captain, who told his men to surrender to nobody. He himself fought to the last, and was killed with the butt end of a musket, and most of his command were slain in the work." ²⁰⁸

Great courage and sacrifice of southern soldiers could not offset an advantage of overwhelming numbers held by their opponent. With the Federals' prize within their grasp, the attackers advanced in frenzy despite stout resistance from skirmishers. Confederate troops scattered to the rear, abandoning their works. To add insult, those retreating were hounded by their own guns as Federal artillerists reversed cannon in the captured batteries and fired upon their dispersed enemy. Surrendering troops were rounded up and sent across the lines under guard. A Major from a Pennsylvania regiment tells of war-weary soldiers accepting their fate, "The colors ...soon gained the enemy's main works, behind which were discovered many rebels, who appeared only too glad of the opportunity of going to our lines."

Having been living idle in the trenches for a seemingly endless term, the Union soldiers were primed for this fight. The rampant drive that began in the pre-dawn darkness on April 2nd unleashed several companies of Union soldiers who rushed on past the fighting, crossing unfamiliar terrain, to Boydton Plank Road and then to the South Side Railroad. General Getty praised the blue-coated freshet in his official report, "The troops after breaking through the enemy's works, pressed forward with the greatest dash and enthusiasm and without order of formation, until at length they were halted with great difficulty and the lines reformed at a point on the Boydton plank road over a mile from the rebel lines... For over two miles the line moved forward over a wooded and difficult country, capturing flags, guns and prisoners at every step." ²¹⁰

By 9:00 a.m., Federal soldiers eventually lapped onto the South Side right-of-way. Eager troops, bent on destruction, tore up tracks and cut telegraph lines. Union Corporal John W. Mauk and Private Daniel Wolford of the 138th Pennsylvania Volunteer Regiment were returning from that wrecking crew and approached by two mounted Southerners. One of the mounted soldiers, armed only with a pistol, demanded their surrender. The Union corporal refused, raised his rifle and fatally shot him, later to learn that the dead man was renowned Confederate Lt. General A. P. Hill.²¹¹ Since the attack at dawn, over 3,000 Confederates had been captured, costing the 6th Corps 123 dead and 958 wounded.²¹² According to a member of Meade's staff, this successful assault on the western Confederate line sounded the death knell for General Lee's Army of Northern Virginia. The South Side Railroad was finally breached at Sutherland Station and Boydton Plank Road was inundated with Northern soldiers. A poignant commentary on the long-awaited reversal of Confederate trenches and march into Petersburg was penned by Colonel Lyman, who after the melee, crossed the lines on horseback and surveyed the scene:

It was now definitely known that the enemy had given up his whole line in this front and was retreating northwesterly ...the General (Meade) had got all his troops in motion ...the staff had come from camp. We all started up the (Boydton) plank road, straight towards the town ...passing their line with abatis, and heavy parapet ...up the road ...marked by deep ruts of the Rebel supply-trains. As we got to the top of the rise we struck open country that surrounds the town for several miles, and here the road was full of troops, who, catching a sight of the General trotting briskly by, began to cheer and wave their caps enthusiastically!... From this spot we had an admirable view of our own works, as the rebels had, for months, been used to look at them. There was that tall signal tower, over against us and the bastions of Fort Fisher. ²¹³

Aftermath

Early morning of April 3rd, Petersburg residents witnessed a continuous column of Federal troops, horses and wagons flow into their unguarded town. Union bands marched triumphantly through the deserted streets playing Yankee Doodle. The city that evaded capture for over nine months was soon inundated with Federal troops. Smoke billowed from tobacco warehouses set ablaze by a retreating Southern army, just hours ago. Moments before daylight, jubilant soldiers of the 1st Michigan Sharpshooters, climbed to the rooftop of the Courthouse and unfurled the Stars and Stripes.²¹⁴ At 8:00 a.m. Major General Meade arrived. An hour later he met with Lieutenant General Grant, who had already appropriated a brick residence as a temporary headquarters.215 By 10:00 a.m. a specially-configured train of the U.S. Military Railroad delivered President Lincoln to Hancock Station, a few miles south on Jerusalem Plank Road. Before boarding, the chief executive curiously scrutinized the train then quipped, "Has this railroad got a lawyer?" ²¹⁶ Grant sent a welcoming committee including his favorite horse to fetch the Commander-in-Chief. After a few stops along the siegeworks accompanied by cheering from Federal soldiers, the presidential party rode into Petersburg. Congratulations were in order. Lincoln beamed with joy, and as he pumped his general's hand with two of his own he remarked, "Do you know, general, I had a sort of sneaking idea all along that you intended to do something like this" ²¹⁷ After a short meeting the two commanders parted ways, Grant to the west to pursue Robert E. Lee and Lincoln east to City Point. Soon they would both learn that Richmond was captured during their meeting and was currently in flames. Meanwhile Robert E. Lee's beleaguered Army of Northern Virginia made its way westward toward Amelia Court House, in an attempt to rendezvous with other Confederate forces. The prospect of victory wafted in the air for the Union army.

The siege of Petersburg would mark the beginning of the Appomattox Campaign, the final contest between the Army of Northern Virginia and the Armies of the Potomac and James. In the final months, activities culminated at the western edge of Union Army lines opposing and constantly threatening the Confederate right. Referred to as "The Last Long Camp" by William Lemuel Peebles, heir to Peebles farm, the result of these actions initiated the denouement of this long-running conflict between a divided United States. Throughout the 9½ month siege, Union armies relentlessly attempted to outflank Lee, storm Petersburg and capture Richmond. At the onset, in June of 1864, General Lee forecasted that the outcome of such an event, "...will be a

mere question of time." ²¹⁸ His army, ravaged and starving was held in abeyance, bound to its trenches and obliged to defend Petersburg in hopes to preserve the Confederacy. Lee lacked adequate strength to mount an offensive against his overwhelming foe. Many brave attempts were made, some successful, yet the advantages held by his opponent would eventually become his undoing. In the final winter months of the siege, General Lee defended thirty-five miles of earthworks surrounding Petersburg with a force of 55,000 war-weary soldiers. Finally forced to abandon defenses and relinquish control of Petersburg, Lee's army pushed west until April 9, 1865 when the West Point graduate surrendered at Appomattox Court House and shook hands with Ulysses S. Grant. The Union General, in kind, afforded Lee his utmost respect and arranged for generous terms of surrender.²¹⁹ Lee requested that his southern horsemen were granted the courtesy of keeping their mounts, since the Confederate army didn't supply horses to the cavalry. Grant consented to this and as a measure of good will, arranged free passage home aboard Federal railroads for paroled Confederate troops.²²⁰ Over the next few days formal surrender ceremonies were held and more than 28,000 Southern troops relinquished their arms and battle flags.221 The last regiment surrendered their colors on April 12, under the civil command of Brigadier General Joshua Chamberlain, exactly four years to the day that the first shot was fired on Fort Sumter. True to his nature as a soldier-gentleman, Grant had already ordered a moratorium on victory celebrations and cheering in the presence of the demoralized Southern army. Chamberlain went a step further and risking censure, ordered his soldiers to the "carry-arms" position, in respectful salute of their former adversary.²²² "Never did victorious troops behave better," claimed a South Carolina volunteer, while a surgeon from the 9th Alabama added, "The conduct of the Federals was soothing and comforting beyond anything that words can express." ²²³ General Chamberlain later defended his act of chivalry stating, "Before us in proud humiliation stood the embodiment of manhood; men whom neither toils and sufferings, nor the fact of death, nor disaster, nor hopelessness, could bend from their resolve ...waking memories that bound us together as no other bond; was not such manhood to be welcomed into a Union so tested and so assured?" 224

In describing the historic events surrounding the siege of Petersburg, the author's primary intention was to focus on the Federal Fish Hook Line. This has admittedly narrowed the field of reference, certainly having no wish to diminish the importance of fighting and events that simultaneously occurred in nearby areas, especially since to a large degree those conflicts were related to the overall army strategy. The scope of this report dictated such a focused approach. Hopefully the narrative hasn't paraded as a full accounting of army actions during the siege et al., but mainly a recounting of wartime pressures upon a particular parcel of land situated at the extreme left of Union siege lines.

POST CIVIL WAR PERIOD

Four years of war, during which the law was executed only at the point of the bayonet throughout the States in rebellion, have left the people possibly in a condition not to yield that ready obedience to civil authority the American people have generally been in the habit of yielding.²²⁵

Lt. General U.S. Grant, December 18, 1865

THE ERASURE OF WAR

The thundering field guns and spitting muskets were now silent. The throng of men and military hardware inhabiting the landscape for ten months vanished like a summer rainstorm; the clamor of rattling sabers, trampling hooves and battle cries was gone. Cattle herds, drovers, supply and ambulance wagons, tents of sutlers, surgeons and newsagents were gone. A calm descended on the terrain as nature prevailed, mingling birdsong with the murmur of late spring breezes, fanning the desolate battlegrounds south of Petersburg. In the wake of this exodus lay the remnants of vast armies scattered among the ravaged fields. Hackneyed remains of

huts and earthen warrens pervaded an unoccupied landscape. When the contest was decided soldiers discarded their accoutrements of war, littering excavations of trench and overturned earth. A ground impregnated with lead and rusting shrapnel was inundated with splintered logs, stumps and cavities from exploded shells. Bodies lay twisted in dense thickets and swamps as carrion for airborne scavengers, or prostate, decomposing in shallow graves (Figure 2.42).

In the months and years to follow, vestiges of a once omnipresent war began to fade as its earthen telltale eroded from natural and unnatural circumstances.²²⁶ On the heels of vast armies, the first component of war extracted from the landscape was the railroads. As hardware vanished, a senseless trace marked the land. Tracks that once mimicked the course of defensive lines, now sat rusting at City Point. By late May 1865, the rolling stock of Grant's railroad was already a memory and the terrain began its reclamation. While rains softened the profiles of earthworks, primary succession ensued and souvenir-hunters plundered the battle grounds. Bodies were retrieved, farmers converted fields to agriculture, and ad hoc salvage operators combed excavations in search of lead minie-balls.

Visitors were inevitable. Many came to gawk at the aftermath of battle, roaming through dusty trenches and earthworks, assessing the spoils of war. Locals came to see where the fighting occurred for ten months, others came to mourn. Confederate soldiers came for a glimpse of the Union lines from another perspective. General P.T. Beauregard arrived in October of 1867. The first tourists, a small party of British and Americans, landed at City Point and approached the battlefield via military railroad on April 4, 1865. The dust of battle had barely subsided as these civilian visitors reviewed the scene, "the dead were buried on the plain, but in the trenches numbers were lying as they fell during the assault ...broken rifles, and bayonets, blood-stained uniforms were scattered all over the trenches." The party observed the officer's cabins and church of the 50th N.Y. Engineers camp and deeming it, "most elegant," comparing it to a Swiss village.

John Trowbridge included Petersburg in his tour of the southern states as he gathered material for a book depicting the devastated Confederacy. In late September of 1865, the journalist filed this description of the city, "Its business was shattered. Its well-built, pleasant streets ...were dirty and dilapidated ...the lower part of town showed the ruinous effect of the shelling it had received." ²³¹ The state of Petersburg was reflected in its impoverished residents- victims of a grossly devalued Confederate dollar. Streets were filled with former slaves in search of a new life, far from the plantations. Trowbridge ventured out into the siege lines, "A very good corduroy road, built by our army, took us through deserted villages of huts ...past abandoned plantations and ruined dwellings: over a plain ...covered with forests before the war, but where not a tree was now standing." ²³² After viewing the Crater and several fortifications, he came upon a scene that typified the aftermath of war, "In the earthworks I saw a Negro man and woman digging out bullets. They told me they got four cents a pound for them in Petersburg. It was hard work but they made a living at it." ²³³

After a respite in Petersburg, the adventuring writer explored the westernmost region of the Union lines. He marveled at the work of the 50th New York Engineers camp, situated east of Peebles farm, still posted under army guard as precaution against endemic vandalism, "Passing the winter quarters of the Sixth Corps, we approached one of the most beautiful villages ever seen. It was sheltered by a grove of murmuring pines. An arched gateway admitted us to its silent streets. It was constructed entirely of pine saplings and logs. Even the neat sidewalks were composed of the same material." ²³⁴ Trowbridge raved of the Engineers' church, referring to the structure as, "the gem of the place" and made special mention of a sentiment inscribed over the pulpit by its builders at war's end. ²³⁵ The message dedicated the church to the original Poplar Spring Meeting House congregation of Reverend Talmadge, whose original building had been destroyed during the conflict. ²³⁶ Although a movement was afoot to relocate the picturesque church to Central Park in New York City, the engineers thought it more appropriate to make reparations to the community violated by army maneuvers. The

church stood for almost three years after the war, becoming an unfortunate victim of neglect; it was razed in April of 1868.

Within a year of Trowbridge's survey, the Engineers camp began a transformation into a cemetery to inter Federal war fatalities. The site was designated as Poplar Grove National Cemetery by the War Department. By the summer of 1866 the "burial corps" formed into teams that systematically searched the battlegrounds for the remains of soldiers. In thickets, woodlots and swamps many were found where they fell. A solitary stake marked makeshift graves scattered among open fields. Corpses were gathered and transported by wagon to the new cemetery, then re-buried in wooden coffins. Locals received five dollars for any assemblage of bones that included a skull. That summer, as residents of Petersburg witnessed this macabre spectacle, airborne pestilence once again pervaded the region producing an epidemic of dysentery. ²³⁸

The first recorded commercial venture at Petersburg's siege lines was established by Napoleon Hawes, a former Confederate soldier, who began serving curious visitors soon after the smoke of battle had lifted.²³⁹ Advertised in the Petersburg newspaper as a "Retreat," Hawes served wines, liquors, lemonade and cakes at his popular location, "among the umbrageous foliage of the grove." ²⁴⁰

An industry of tourism began in earnest with the reopening of Jarratt's Hotel in Petersburg, in April of 1865. The new proprietor, Colonel James H. Platt of the 3rd Vermont Infantry, had served during the siege of Petersburg. Platt welcomed fellow Union officers as well as local visitors. Targeting a clientele from northern cities, he produced a promotional brochure in 1866 entitled, *A Guide to the Fortifications and Battlefields around Petersburg* (Figure 2.43). To encourage visitation, the brochure boasted convenient access from New York, Baltimore and Washington D.C., including train timetables that coincided with meals served at the hotel. Final pages of the manual were dedicated to classified and display advertising. ²⁴¹ Cleverly coded as a travel guide, this innovative twenty-seven page booklet offered a brief explanation of the siege illustrated by a site map of Major Michler U.S. Engineers, which included siege lines, dwellings, landmarks, roads and railroads. A narrative of his recent tour of the region written by Orange Judd, editor of the American Agriculturists, was included as well. This account mentions the popular attractions of the Crater and Engineers camp and of particular interest held a vivid description of the short-lived Union occupation:

... We advise every one coming to Petersburg, to visit...Fort Fisher and the observatory near by, study the whole field ...Fort Fisher, which is one of the finest constructed works to be seen here. From the top of Fort Fisher, and especially from the observatory near it, 150 feet high, one has a grand view of the fields already described, and can take in at a glance many square miles of the surrounding country.²⁴²

As curiosity increased, the condition of army entrenchments steadily declined as the process of erosion worked the landscape. Rain and wind buffeted parapets devoid of vegetation. Profiles softened as runoff filled trenches with water and silt. Human disruptions combined with natural forces deteriorated the siegeworks. When Orange Judd visited in June of 1865, he forecasted an eventual demise of these vulnerable constructions. Enumerating the pressures on the site he wrote:

Hundreds now come daily, from almost all parts of the country, and many thousands will doubtless visit this place the present year... Most of the abatis.. are being removed quite rapidly for firewood, by the negroes and other inhabitants of Petersburg. This, with the washing down of the many earth ridges and rifle-pits by rains... will materially change the appearance of the whole region ere long [sic].²⁴³

Almost ten months of siege war wracked Petersburg and decimated its surrounding forests. Bound by necessity, county and city residents harvested a bounty of building supplies from the fields outside their door. To most citizens, both Union and Confederate army constructions were not considered sacred, but rather essential for rebuilding their lives. Gun platforms, chevaux-de-frise, shacks and trestles were disassembled, and logs were pried from corduroy roads and revetments. Timber fragments were carted off as firewood. While subconsciously erasing the memory of conflict, underpinnings of siege works were torn from their earthen

bindings and pilfered as remuneration. Without revetments, these earthen forms were rendered vulnerable. Exposed to the ravages of time, their odds for survival were thin.

William Lemuel Peebles left home at sixteen to serve the Confederate cause. After the war he returned to the family homestead in Dinwiddie County. A landscape he knew just four years ago was unrecognizable. The original house and barns were razed. He was greeted by dilapidated outbuildings, camp tailings of the Union 6th Corps and an excavated ground of trenches, berms and redoubts scattered across his family's once productive farm. The imposing timber signal tower loomed over the property (Figure 2.44). Young William knew his father would not return for some time, as his health was poor since capture and incarceration aboard a Federal prison ship in Hampton Roads, Virginia. Enlisting the aid of a local freeman, William dismantled the signal tower. The timbers, he reasoned, would substitute for trees of his father's ten acre virgin forest felled by Federal troops. By reusing the timbers and with a loan from his future father-in-law, William procured the necessary materials and labor to build a modest gabled home on the signal tower site. He named the structure, "Fort Fisher Farm." (Figure 2.45)

In January 1866, William Peebles married Elizabeth A. Battle and shortly after built another home on the property to lodge his parents. In the following years after losing two wives and an infant son, William Lemuel Pebbles remarried a third time. With Annie Leighton Bradbury he raised five sons and two daughters. William hired free blacks to work in his cotton fields and built cabins for them on the property. Cotton production would cease to be viable by 1875-6, when field laborers traveled to northern cities in pursuit of higher wages. This absentee labor base contributed to a regional economic slump, forcing William Lemuel Pebbles to file bankruptcy in Dinnwiddie County Courthouse, March 29, 1875. County appraisers set the value of one hundred acres of his land at \$1,200.00. The county clerk recorded values of his household effects, "...I wash stand valued at \$10. I ward robe at \$35. I centre table at \$5.00 I carpet at \$15. 40 chickens at \$15. 2 tables at \$6. I doz chairs at \$12. 2 mules at \$125[sic]." Although bankrupt, William managed to retain ownership of his family property and then turned his land to a meager production of watermelons, peanuts, vegetables and tobacco. 248

William would later write, *Historic Dinwiddie County, Virginia or The Last Long Camp*, a promotional booklet to encourage a resurgence within the county. The small pamphlet held a collection of photos with descriptions of relevant historic sites, including the J.C. Boswell House situated due north of Fort Fisher and his own residence, Fort Fisher Farm.²⁴⁹ Here, William entertained northern soldiers who occasionally arrived at the farm to reminisce the war years. In one such instance, Captain Charles L. Davis of the U.S. Engineers, credited for building the signal tower visited and presented him with a photo of the tower taken immediately after its construction. Davis then a retired Brigadier General posed for a photo with W.L. Peebles, smiling admirably at each other as they crossed swords.²⁵⁰ William L. Peebles died in 1916, and a few years later Fort Fisher farm burned. His wife would survive him by fourteen years and carry out his bequest that Fort Fisher and a right-of-way for a road be transferred to the U.S. Government.²⁵¹ One of the earliest proponents for establishing a military park at Petersburg, William wrote:

Dinwiddie was the camping ground of the Armies of the Potomac and Northern Virginia for many months in 1864-'65, the last great camp of the civil war. In mere honor and justice to these two, ...Dinwiddie deserves a great National Park, and the Grand Army of the Republic should demand it, and there both North and South should meet and smoke the pipe of peace and good fellowship under the flag of the greatest nation on earth, 'Old Glory.' ²⁵²

Agriculture and Immigration

In Europe as their families grew, did not have enough land to support them so in 1887 started coming to America...they found Virginia was good....It was very hard for the first pioneers who were not welcome here. Merchants did not trust them and would not let the Czechs ever have a handful of salt or pinch of pepper on time.²⁵³

The war wrought drastic changes to the once productive landscape encircling Petersburg. Early attempts at reconstruction were fledgling yet the plow would eventually bring a profit to Dinwiddie County farmers who struggled to re-establish their pre-war agricultural lifestyle (Figure 2.46). Virginia was not readmitted to the Union until 1870. Throughout these interim years the state was regarded as Military District Number One, under jurisdiction of the U.S. Army. War veterans and civilian defenders of the Southern cause were denied citizenship and lost their right to vote. With Confederate currency devalued, citizens could scarcely buy necessities, seed or supplies. Carpetbaggers roamed the region, speculating on property and business opportunities. Some attempted a foray into politics stirring support of the free-black vote.

By 1870, productive acreage had tapered to roughly 65 percent from a decade earlier and land values had been reduced by half.²⁵⁴ U.S. Agricultural Census figures for 1870 show a drastic decrease in county production from the totals of 1860. Bushels harvested in wheat, tobacco and corn were reduced, respectively, to 20, 30 and 40 percent of earlier productions.255 Reverting rank trenches and fallow fields, farmers of Petersburg and Dinwiddie plowed bullet-encrusted soils into productive furrows, while land value dipped to barely four dollars an acre.²⁵⁶ Dependent upon railroads for shipping produce to market, Southside farmers paid higher freight rates fixed by Southern railroad cartels intent upon rebounding from wartime losses.²⁵⁷ The situation worsened, and as free blacks departed plantations en route to northern cities seeking jobs, a labor force was desperately needed to sustain the county's agriculturally based economy. The newly-founded Dinwiddie Immigration Society, the Petersburg Agricultural Society and the Petersburg Lodge of the Patrons of Husbandry, (the Grange) sent out a call to attract a replacement worker class to take up residence in the county.²⁵⁸ The appeal was answered when an influx of pioneers from northern states, capitalizing on affordable land prices, established homesteads among the barren fields.²⁵⁹ Simultaneously, an exodus of Eastern Europeans who fled their homelands under the tyranny of Austrian rule, landed on American shores. These émigrés arrived from Slovenia, Croatia, Hungary, Morovia and Bohemia.²⁶⁰ In Dinwiddie County Courthouse they signed on immigration rolls as "farmer" intent upon working the land- hopeful this frontier would bear prosperity.

A dispossessed landed class was pressed to divide their vast holdings. Large plantations were divvied into smaller, more affordable and easily managed farms. In 1850 Dinwiddie County registered 703 farms. By 1890 that number increased to 1,801 and twenty years later continued to rise to 2,274. ²⁶¹ More immigrants arrived toward the turn of the century from Poland, Russia and Yugoslavia, and Czechoslovakia. In the thirty years between 1880 and 1910 the average farm size was reduced from 173 to 116.3 acres. These changes, along with the reduced cost of land, permitted purchases of agricultural property for those in lower economic strata. Accordingly, the percentage of farm owner-operators increased proportionally throughout those years. By 1890 over half of the farm lands of Dinwiddie were worked by their owners and in 1910 that number reached almost 67 percent. ²⁶²

Since the Civil War, agrarian land ownership in Dinwiddie County shifted remarkably from a plantation property system controlled by a few wealthy land owners to a class of immigrant, subsistence farmers. Along with farming skills, new residents brought ethnic influences as well. Margaret C. Blaha, a first generation Czech, lived near Fort Urmston. She recounts the development of her parish, St John Nepomucene, on land directly south of that fort.

Following the war between the states, a small number of Czech immigrants came to the Petersburg area. As early as 1887, there was the hope of building a church in Dinwiddie County for the Czech-speaking Catholics ...The Catholic Church was built by parishioners in 1907, at its beginning, St. John's consisted of about 15 families ...in 1914, the parishioners formed a club to finance building of a hall ...to serve as a place to teach religion, a room for the priest to stay ...also to hold social events, pot luck dinners and dances ...(had a Czech brass band to play for dances and special occasions ...a lot of Czech men belonged to the Army band at the armory) In 1931, the wooden Church was replaced with a brick structure ...this is the present worship center ...its located on 16 acres of land donated by parish families ...at present time membership is 85 families and a growing faith community, a unique blend of second third and fourth generation Czech families.

PRESERVATION PERIOD

Beginning in 1888, various attempts were launched to establish a memorial battlefield park amidst the landscape surrounding Petersburg. That year Senator John W. Daniel introduced a bill in Congress promoting a park, but brought little result. Hin years later in 1897, Congressman Sydney P. Eppes of Virginia, took up the charge and introduced a bill in the House of Representatives proposing the establishment of Petersburg National Park, with an initial request of \$125,000. The proposal languished, then lost support due to the advent of the Spanish-American War. By 1907 the concept of a memorial park gained momentum. The campaign was renewed among citizens and veterans who had since risen to political prominence, endorsing a plan to re-enact the Battle of the Crater during opening ceremonies of a new park. This scheme, heralded as a great boost to the civic vitality of Petersburg, eventually faltered. In 1909, Francis Rives Lassiter attained Sydney Eppes' seat in the Fourth Congressional district. With the help of Army Assistant Chief of Staff, General W.W. Witherspoon, Lassiter sponsored a bill that focused on identifying the positions of various regiments during the war. Concurrent with the Lassiter proposal, Mr. Charles Davis Hall of Petersburg stirred interest for a park similar to those recently created at Gettysburg and Antietam, and included a grandiose plan for a memorial road connecting the Petersburg and Gettysburg battlefields. Park planners shied away from this idea deeming it too ambitious and unlikely to pass through Congress.

By 1913 Patrick Henry Drewry of the Virginia House of Delegates proposed an innovative plan to create a memorial boulevard on terrain between the Union and Confederate siege lines. This would encompass the city from its eastern bank on the Appomattox River in an arc towards the western bank. Securing title to such a collection of easements seemed unrealizable and the idea was overshadowed by another plan put forth by the A.P. Hill Camp of Confederate Veterans. Their proposal, to obtain large tracts of land and collectively form a park gained favor, and in 1923 Captain Carter Bishop, a Confederate veteran of the A.P. Hill Camp suggested that desirable parcels be surveyed and tabulated.

The following year P.H. Drewry now a U.S. Congressman, sought to introduce a new bill along with Speaker of the House, Frederick H. Gillette of Massachusetts. Carter Bishop joined forces with both the Governor of Pennsylvania and New York Senator Wadsworth, son of a deceased Union general and namesake of the Federal fort built at the Weldon Railroad in 1864. This formidable team prevailed and by February 1925, President Calvin Coolidge established a commission to study the "feasibility" of a battlefield park. A combined tract of 185 acres including roadways and markers was proposed in a bill introduced to Congress by Wadsworth and Drewry. Passing muster in both houses, it was signed into law by President Coolidge on July 3, 1926. ²⁶⁵ Sixty-one years had elapsed since the generals shook hands at Appomattox Courthouse. A National Military Park at Petersburg was finally established. The persistent efforts of veterans and concerned citizens to memorialize the longest siege fought on American soil had come to fruition.

WAR DEPARTMENT ADMINISTRATION

Administration of the newly founded park was given to the War Department and managed by the Petersburg National Military Park Commission, led by Captain Carter R. Bishop, Captain Henry N. Comey and Lt. Col. Henry C. Jewett. In June of 1928 the commission filed a report of intentions for the park with the Secretary of War, expressing the need for constructing roads adjacent to Union and Confederate siege lines, and garnering possession of all earthworks "contiguous to the roads included in the park." ²⁶⁶ Acquisition of Crater Battlefield, 200 acres of Camp Lee and supplemental acreage near Jordan House and Battery Five was requested, as well as an operating budget of \$885,000.00. ²⁶⁷ By early September 1928, Secretary of War Dwight F. Davis, responded favorably to the commission's proposal, outlining an early blueprint for preservation:

To preserve for historical purposes the breastworks, the earthworks, walls or other defenses or shelters used by the armies therein. This objective cannot be obtained by merely connecting with a road several isolated forts or earthworks ...It is most important that the Commission make every effort possible to secure the preservation of the forts and trenches adjacent to or in the immediate vicinity of the road and boulevard system. As far as possible, this land should be in one continuous strip. ²⁶⁸

The popular notion of combining automobile tour roads with memorial battlefields held sway among park framers. A report written for the park in 1929 by Francis Toms entitled, *The Historical Fortifications Around Petersburg Virginia and the Establishment of these Battlefields as a Memorial to the Soldiers of the War Between the States*, offers a view of challenges and issues facing the founding stewards. It is interesting to note that, as the title suggests, this park differs from the Gettysburg and Antietam Battlefield Parks recently created. The Petersburg park would exist as a collection of interdependent earthworks forming an aggregate landscape covering a large area, rather than a singular battlefield area as monument or war memorial. Another intriguing issue in park development is mentioned when Toms describes the work of the commissioners, "The government could not condemn land for use in the park and this made it necessary for the Commission to secure all land by donation." ²⁶⁹ For political reasons, the Federal government would not impose its right of eminent domain. The task of land acquisition fell to active citizens and leaders of the Petersburg Battlefield Park Association, who exercised a powerful influence over the local population. Toms' report continued to outline seven ideas promoted by the Commission reflecting policy on future development. Among the various concepts proposed, the following points were included:

- #1 The breastworks consist of raised fortifications of earth which are not suitable for agriculture, and ...should be turned over to the Commission by a great many of the owners.
- #3 Improved roads will be built, some concrete and some gravel surface oiled, in general running between the two lines of breastworks.
- #7 As the land is secured, the fortifications will be cleared of all brush and suitable tablets and markers will be placed at the most important points to describe the events and actions.²⁷⁰

These early intentions addressed an impending stewardship, and created a framework for future park managers. The Petersburg Military Park Commission outlined progress to date in its report of April 5, 1929, which included a proposed site plan and a detailed line-item budget. It described the ongoing publicity campaign launched by the Citizens Association and a host of civic organizations. Meetings, speeches and conferences were held to promote the park concept- exerting considerable pressure on property owners to ante portions of their farms, "Personal visits, with and without members of the Citizens' Association, to the owners of the tracts of land desired for the purpose of obtaining their promise to donate the land have frequently been made." ²⁷¹ The report estimated that approximately 500 acres of land would comprise the park, of which 215 had already been donated. Another 87.83 acres were promised, leaving 197 acres left to be acquired. Most of this land was concentrated on the Federal siege lines. ²⁷² In outlining the ambitious plan, the report described the system of connecting roads:

...a strip of land to be in general 100 feet wide, wider at the forts and narrower across ploughed fields ...It is intended the sites of all forts within the boulevard system, as well as those adjacent thereto, will be marked by a bronze tableted granite memorial or marker, have one or two guns and be inclosed [sic] by a fence." ²⁷³

Construction of twenty-one miles of roadway were proposed, sixteen of gravel and five miles of concrete, intending to match the quality of primary roads in Virginia. An attached site plan delineated in color outline the intended 'boulevard' following the line of fortifications south of the city. Of particular note, west of Squirrel Level Road the proposed 'boulevard' follows the Union lines, but crosses north of Fort Urmston, then returns behind the trench works connecting Fort Conahey and Fisher. It then heads north to the west of Fort Fisher on the existing Church Road towards Boydton Plank Road and Confederate Fort Gregg. The remaining siegeworks of the Federal Left, namely Forts Welch, Gregg, Wheaton and Battery 27, are left out of the tour loop. What appears as a straight access road runs west for 550 yards from Church Road at Fort Fisher into the Battery 27, Fort Welch area. Further plans called for the construction of seven monuments in various locations

throughout the park, but excluded mention of memorials on any Left Flank or Fish Hook fortifications. The total expenditure to realize this vision was set at \$747,842.00 to be spent over a five year period. The report concluded, "The Commission believes this plan of the park as outlined will be simple yet impressive, will not be exorbitant to establish and cost little for upkeep, lends itself to future development, and additions can be made at little or no expense to the Government." 274

Several revisions were suggested by Congress concerning the report. It was recommended that the section of Church Road connecting Fort Fisher with Confederate Fort Gregg not be included in park holdings and that it continue to be maintained by the State of Virginia. This omission would seriously weaken the planner's intention for a continuous park loop, and in effect, recreate the wartime gulf between the lines of the northern and southern armies. It would also sequester Fort Welch, Battery 27 and Union Fort Gregg to the end of the line. A further directive of the Board discouraged proposed construction of the seven monuments, advising that their cost, "...would not be at all commensurate with the subjects to be monumented." The founders pressed on, despite the fact that original ambitions for the project were unlikely to be realized. According to a progress report of December 10, 1929, "All work of surveying the land required for the park has been completed, with the exception of the Crater Golf Course." This update included a ledger of property owners with surveyed land parcels submitted for acquisition. The ledger, which included acreage from the estates of Joseph Kofron and Mrs. Annie B. Peebles, comprising much of the siegeworks of the Federal Left, was prefaced by the caveat, "Under the present law the land must be donated. The future (park) progress therefore depends entirely upon the speed and completeness with which the land is donated."

During the political maneuvering, physical changes to the landscape continued. Francis Toms reported ongoing activities within the park:

Work began in earnest during January 1929. The general condition of the fortifications was good with the exception of the lines and forts which have been destroyed. Beginning at one end of the entrenchments, crude but accessible roads were built to the points from nearby roads. Then all brush, decayed trees, and trash were removed from in and around the secured lines and forts. Bomb-proofs and powder magazines were reconstructed and finally, a sign was erected to inform visitors of the important point. Work of this nature was continued throughout the fall of 1929.²⁷⁸

The popular press kept citizens informed of the progress and pitfalls in developing their military park south of the city. As local workers toiled at retrieving earthworks buried in forest cover, Louise Aaron, a columnist for Petersburg's Progress-Index, wrote in July 1929:

Building the park was not merely a matter of erecting monuments and tablets, of constructing fine roads and publicity. One would hardly have guessed that great stretches of breastworks and other fortifications lay within the tangled undergrowth and dense trees that cover the greater part of the park area. To build a military park meant penetrating those woods and cleaning up. ²⁷⁹

Acquiring the Left Flank and Fish Hook

In 1929 the War Department ordered the U.S. Army Quartermaster Corps to survey and draw scale plans of land destined for park acquisition. The engineers completed their assessment of the Left Flank siegeworks and a total of 28.81 acres were prepared for transfer to the park. The ground of Fort Urmston and 900 feet of Union trench lines running west towards Fort Conahey was owned by Joseph Kofron. His property, comprising 4.87 acres was surveyed and mapped on September 16, 1929. The plan shows the footprint of a Catholic Church and cemetery lying due south of Fort Urmston (Figure 2.47). This building is mentioned by Margaret C. Blaha as St. John's, built in 1907. The park's intended parcel is divided by this property. To the west lay another tract of 16.19 acres, scheduled to be donated by the estate of Mrs. Annie L. Peebles. A site map, drawn earlier on July 31, shows the pledged property connecting to the Kofron section, following the line of works to include Fort Conahey and continuing west again to encompass Fort Fisher, terminating at the shoulder of Church Road. The third section, completing the ensemble, was also owned by Mrs. Peebles. Engineers surveyed these 7.75

acres last, on October 3, 1929. They were the least accessible among impenetrable growth and laden with ticks, snakes and mosquitoes. This tract began at the southwest parapet of Fort Fisher extending along trench works to include Battery 27 and Fort Welch, where it turned south into a dog-leg of trenches and rifle pits, terminating at the footprint of Fort Gregg. The share of the Federal Left Flank fortifications was transferred to the U.S. Government by the heirs of William Lemuel Peebles on July 29, 1933 for the consideration of one dollar. The share of the Federal Left Flank fortifications was transferred to the U.S. Government by the heirs of William Lemuel Peebles on July 29, 1933 for the consideration of one dollar.

In January 1931, Congressman P.H. Drewry appealed to the U.S. Treasury for continued appropriations for Petersburg National Military Park. Praising the involvement of Petersburg's citizenry he wrote, "Please let me also recall to your mind that this is the only instance, as far as I know, in which the land is donated to the Government for military park purposes. Out of 87 tracts desired by the Government, the Citizens' Committee has secured deeds and transfers and promises ... from about 83 land owners... The first section, of about three miles ...has been fully conveyed to the Government." ²⁸⁵ An inventory of park acquisitions that year totaled 507.38 acres. The aggregate property was divided into smaller sections referred to as "areas" to simplify the process of surveys and transfers. "The needed amount in the Battery Five area, 64.13 acres, was the first to be acquired in its entirety. The other areas into which the park was divided were: Fort Stedman, Fort Sedgewick, Fort Gregg (Confederate), Fort Howard, Fort Urmston; all other areas were classified under "detached areas." ²⁸⁶. It is interesting to note that the title "Fort Urmston Area" was most probably chosen as a term of convenience, since it was first in the line of forts west of Squirrel Level Road. Surprisingly, the Commission chose not to name this section after Fort Fisher, (or General Meade who headquartered there) heedless of its prominence and significance during the war. It is also important to note that, up to this date, inclusive of the war years there has been no mention of "Fish Hook Fortifications" when referring to this westernmost property of the Federal siege lines. The heading "Fort Urmston" is the first recorded term used by the War Department in 1931 to identify these earthworks.

A 1931 map of Piecek Farm drawn March 23, shows a revision in park-taking lines (Figure 2.48). It clearly outlines Fort Urmston with its southern portion eclipsed by the rectangular footprint of a schoolhouse. Bordered along the building's northern edge, and separating it from the ground of the fort, a fence runs for approximately 400 feet to Squirrel Level Road. Joseph Kofron is not mentioned on the plan. Since the schoolhouse did not appear on the earlier survey of Kofron's 4.42 acre plot, it is safely assumed that the southern parapets of Fort Urmston were destroyed sometime between September 16, 1929 and March 23, 1931. This is consistent with Margaret Blaha's story of her congregation constructing a new brick church in 1931. It is possible that the wood and materials of the original structure were used to frame the schoolhouse. A site plan of the park drawn one week later, dated March 31, shows these "areas" outlined and color-coded. It lists the Fort Urmston area at 33.27 acres (Figure 2.49). This map depicts a pipe-stem right-of-way leading from Church Road to the hexagonal trace of Fort Wheaton, which encloses number twenty. This number corresponds to a table on the plan entitled, "Detached Areas," which lists property donors. The donor on line twenty is Mrs. Annie E. Pegram. Her contribution of Fort Wheaton was 1.15 acres. It was conveyed to the U.S. Government on December 26, 1929 for the sum of one dollar.²⁸⁷

Tour Roads

On May 14, 1932 a ground–breaking ceremony marked construction of the park's first roadway. In early June, an article in the Washington Post announced that official opening ceremonies of the new park were set for June 20, calling it, "The fourth great military classroom and theatre of the War Department, the Petersburg Military Memorial Park." ²⁸⁸ The story continued, promising that President Hoover would be on hand to dedicate the park, " ...which already has been cleared of the ...tangle of shrubbery which has preserved the breastworks ...forts and other evidences of the struggle for 68 years ...The park is the gift of the people of Petersburg to the

War Department. No funds were appropriated for its purchase by Congress." ²⁸⁹ Hoover did not attend. Congressman Drewry presided over the festivities that attracted several thousand visitors. As the motoring public arrived in force to celebrate the coming of this latest auto-friendly park, nearly two thousand cars were parked at the Fort Stedman area. ²⁹⁰

Initial clearing and maintenance of the park was performed by a small crew of the Emergency Conservation Work agency (ECW). Then on July 13, 1933 a company of the Civilian Conservation Corps (CCC) set up camp near Fort Stedman. Veterans of the World War served in this peacetime corps. Bivouacking in tents, 173 men worked under the direction of Engineer, J.V. Colson. Considering field conditions, the charge to render the park into a manageable state was formidable. A report on the History of Company 1364 of the CCC detailed the task at hand:

The principle task of the men at the camp was at first to clean up the dense undergrowth from the earthworks so as to make them visible from park drives ...Having cleaned the fortifications of brush growth, it has been necessary to seed and sod the earthen banks with wire grass (Bermuda Grass) to prevent erosion of the soil ...tree planting has been important work...this crew moves an average of 500 trees a month to make an interesting variety of growth along the park drives. ²⁹¹

It appears that managers were leaning toward creating a destination that would appeal to visitors on a scenographic motor tour, who intended to view attractions (siegeworks) from the comfort of their Model A. The experience would resemble a drive along one of the popular parkways of the day, where motorists were rewarded with views of lovely scenery, rather than a literal restoration of the battlefield scene. "As the park has gradually emerged from its wild state the men have turned to various types of work intended to make the area more beautiful and interesting to the public." ²⁹² A carpet of turf was grown along the cleared road banks, trees were pruned and historical markers were set along the route. All work focused on removing any visual encumbrance to expose the earthwork attractions. A few days after the CCC arrived on the scene, the *Petersburg Progress-Index* published a story espousing the importance of these men:

Even those people who are so short-sighted as to fail to appreciate the value of the reforestation work of the CCC cannot fail to recognize the permanent worth of the work which 200 civilian workers are beginning today in the Petersburg National Military Park. Most people we daresay, who have not taken the trouble to familiarize themselves with this project think of it as Battery Five on the north side of the Hopewell Highway and the Fort Stedman area on the south side and have a vague idea that in time the park will include a larger territory. The truth is that in six months Petersburg will be almost surrounded by a military park of attractive appearance and, more important still of course, of deep and enduring importance to all lovers of history and especially to students of military history.²⁹³

Proposed as a stimulant to commercial vitality, this new park featuring motor roads was sure to attract visitors within driving range. Residents of Petersburg hoped to soon have their generosity and hard work rewarded by a grateful and appreciative public.

NATIONAL PARK SERVICE MANAGEMENT

Executive order #6166 of March 3, 1933 brought a change of command to the Petersburg Military Park, when it mandated the reorganization of Federal agencies. The Department of the Interior assumed responsibility for all Military Parks formerly managed by the War Department as of August 10 that year. B. Floyd Flickinger served as acting superintendent of the 346 acre park. The War Department hierarchy was relieved of its watch, yet John.V. Colston remained as supervisor of the CCC camp continuing efforts on the park development and beautification campaign. A forestry policy report was produced in October 1933 and approved one month later by Director Arno B. Cammerer. The document surveyed current conditions and outlined a treatment prescription generated by the new managing agency. The analysis of site conditions included praise of previous work completed by the War Department, mainly the clearing of trees and dense growth and some plantings at Forts Stedman and Battery 5. As the report stated, other park segments required attention:

The general condition that exists ...is that of heavy natural woods cover, usually of young loblolly pine. This typifies the aspect of Fort Lee, Fort Fisher, Fort Wheaton, Fort Urmston and the two Fort Greggs among others. Fort Wadsworth is well-nigh impenetrable wilderness of dense weeds and rank-growing brush, with only a few scattering trees.²⁹⁵

Treatment solutions were proposed by park managers who reiterated earlier War Department ambitions of purging imperfections visible from park roads in deference to the automobile tourist. Tree stands near roadsides that came within proximity of earthworks were to be, "opened up sufficiently to afford a view to one riding by." ²⁹⁶ Deadfall, standing snags and dead limbs considered unattractive, were to be removed as part of a "thinning" regimen (Figure 2.50). A concerted effort was begun to manicure areas having high profile attractions, while simultaneously attempting to preserve the natural character of woodlands. At issue was balancing the protection of site ecology with the rampant development spurred by increased visitation. The report bears a trace of this perennial debate within the National Park Service. Recommending first that wooded areas beyond view of the road be left in a natural state because they, "served to protect the old fortifications against erosion," the report contradicts itself by then adding:

In order to invite inspection, however, the stands must be made sufficiently open to provide visibility across the fort or other feature as well as freedom to wander about unencumbered by logs and tangled growth. To this end the dead and down material should be taken away as well as certain entangled masses be removed.²⁹⁷

A subsequent statement portends that clearing all undergrowth is contraindicated, yet a discrepancy arises when that essential vegetation (undergrowth) is assigned token representation, "Groups of it can be left here and there where it will help retain the woodland picture but still not interfere with the visibility or accessibility." Early park policy appears conflicted and weighted toward creating the illusion of a nature perfected. In the rush to present the wonders of the park's cultural resources to a smitten public, regard for protecting natural processes were overlooked. Allowing the curious visitor a free range over the earthworks is indicative of this attitude. Perhaps managers underestimated the ultimate value of balancing cultural and natural resources, and could not predict future problems this policy might create.

These ecological issues were brought into focus when the treatment discussion moved to protection of the earthworks. Although a mat of pine needles was considered adequate cover to protect against erosion on gentle grades, earthworks with high relief were in jeopardy of degrading once the dense brush was removed from their slopes. The park managers elected to use Bermuda Grass, *Synodon dactylon*, and Hall's Honeysuckle as an antidote to erosion, basing their decision on the performance of existing colonies as well as those recently installed by the E.C.W. projects. They cited the species' advantages:

Bermuda grass is found growing naturally in the vicinity and is being used in mixture with other grasses to form a continuous sod ...Hall's honeysuckle, an exceptionally good soil binding species, demonstrates its ability to form a pleasing cover over parts of the old fortifications . . .where it has voluntarily established itself. The planting of this species on certain bare earthworks where erosion has set in is recommended.²⁹⁹

In October 1933, National Park Service Director Arno Cammerer expressed his concern of using invasive species in a memo to John V. Colston, Camp Superintendent. He submitted this caveat:

You are using Bermuda grass on the trench works. If this is common to the park and has been used before, it is perfectly proper to use it again. However, we do not want to bring in a species of grass that will become a pest in the future unless native grasses will not do the work of controlling the erosion. This same thing holds true for honeysuckle.³⁰⁰

While the issue surrounding using invasive species was still being debated, work of thinning, grubbing and replanting continued. Photographs attached to a Narrative Report dated July 3, 1934 show the results of these operations. The narrative stated, "Breastworks sprigged with Bermuda grass last fall are being dressed with soil to assist the rooting of the runners coming from the sprigs." This treatment was used at the Fort Urmston area (Figure 2.51). The photos clearly show new grasses appearing as a vigorous groundcover. Interior views of Forts Fisher, Welch and Urmston document a cleared shrub layer and healthy understory growth (Figure 2.52). Among the earthworks are mixed stands of hardwood and pine, some with diameters at breast height (dbh) approaching twenty-four inches. These sentinel trees represent a successional forest grown up on an

abandoned battleground. Another view illustrates this vegetation as well as the Fish Hook access road which leads to Battery 27, Fort Welch, and Fort Gregg (Figure 2.53). With the terrain recently cleared of scrub, sightlines have been extended through the landscape. The arc of the road is discernable as it winds around a parapet from an easterly direction.

An exchange of correspondence initiated in 1934 between the Petersburg park and the Bureau of Public Roads, concerned a plan for an overpass to carry the park tour road over five tracks of the Atlantic Coast Line near Fort Wadsworth. This overpass would ensure unimpeded travel to the western properties within the park by eliminating a dangerous grade crossing, and help to complete an original intention of a loop road following the earthworks. After considerable debate the scheme for a reinforced concrete overpass was vetoed in favor of an underpass half a mile to the south. In a letter to the NPS Associate Director, H.J. Spelman an engineer for the Bureau of Public Roads (BPR) expressed the sentiments of those opposed to the plan:

There will be required 45,000 cubic yards of borrow fill for such a structure and the taking of such a quantity from anywhere in the neighborhood may result in an unsightly condition adjacent to the park. In addition, the erection of the structure 30 feet above the general surrounding terrain would introduce an objectionable landscape feature.³⁰²

Five days later, NPS Associate Director Demaray's response expressed both practicality and design sensitivity. Favoring the underpass option, he recommended that the structure remain in the original location, thereby not extending the road for over a mile and unnecessarily, "cause it to leave the line of defenses." ³⁰³

As the Fort Wadsworth underpass project was prepared for bid, an infusion of funding from the Public Roads Administration was earmarked to develop important roads within the park.³⁰⁴ That year, three and a quarter miles of paved roadway were constructed by the Bureau of Public Roads, following Federal lines from Jerusalem Plank Road west to Fort Wadsworth. Originally referred to as the *Davis-Wadsworth Road* in Park Service communications, Project 4A-1 was finished in the popular style of a manicured parkway with sweeping curves and cleared shoulders planted in Bermuda grass. The finished parkway was named Flank Road. To the north, construction plans were initiated for Defense Road in September 1935. Designed to connect Confederate Fort Lee with Battery Pegram, two miles to the east, the roadway mimicked the arc of intermediate trench lines between the two forts.

After the severe winter of 1935, Flank Road was resurfaced to repair damage done by frost heaves. In April of 1936, Branch Spalding, the new Coordinating Superintendent of the park wrote to NPS Director Cammerer stating, "I recommend that all further road construction, other than the Wadsworth underpass, be undertaken as Minor Road Projects for execution by our Branch of Engineers." ³⁰⁵ Concerned that Park Service standards were not being met by the Bureau of Roads, he wrote in a subsequent letter to Cammerer, "I hope it is needless to say that I am not so much concerned with who builds the roads as with what kinds of roads are built." ³⁰⁶ In September 1936, the construction of a concrete underpass would enable the planned Defense Road to cross the Halifax Road and Atlantic Coast Line Railroad without obstruction. R.B. Poeppell, the Resident Landscape Architect concerned with erosion on slopes adjacent to the road cut, wrote to Director Cammerer in Washington with a solution:

The road slopes ...will undoubtedly wash considerably unless steps are taken to prevent it immediately after it is accepted by the Park Service from the contractor ...It is suggested that CCC labor be employed to plant these slopes thickly with honeysuckle or to cover them with a mulch of leaves ...to be held in place by a screen of four inch mesh securely pegged with long stakes. The latter has worked well in a final solution of holding a similar high cut bank on the Sickle Drive in the Chancellorsville Battlefield.³⁰⁷

In November, treatment of the underpass bank was decided. The Honeysuckle groundcover scheme was vetoed; instead, horizontal rows of sod were planted, covered with top soil and mulch of hay and straw. A "binder twine" was tied to pegs driven into the ground to secure this arrangement on the slope. By years end, the combined effect of these early projects contributed significantly toward achieving the concept of a dedicated and uninterrupted park loop road.

Management objectives for the park continued to focus on circulation and access, motivated by a necessity to accommodate visitation. In February 1937, as construction documents were nearing completion for the Flank Road underpass at Fort Wadsworth, Park Superintendent Coleman promoted a plan to move a 2.2 mile section of the Halifax Road to the west of the Atlantic Coast Line Railroad, so as to eliminate two at-grade railroad crossings. Goleman's straightforward rationale relied on similar logic for building the Wadsworth underpass. Halifax Road was a major access route to the park and the, "elimination of the grade crossings would be desirable not only to the general public but to the National Park Service, as they constitute a hazard to park visitors." By October of 1938, the concrete paving on Defense Road was underway between Fort Lee and Battery Pegram. It was opened for public use before the end of the year.

Extant Conditions, 1937

An aerial photograph taken in March 1937, documents the existing conditions at the Federal Left Flank, Fish Hook and surrounding areas as well as the results of clearing and maintenance performed by the ECW and CCC since the park's establishment in 1926 (Figure 2.54). Clearly evident in the image is the orientation of Squirrel Level and Church Roads which define the terrain comprised primarily of forest and agricultural fields. There is little evidence of suburban or industrial development. The agrarian imprint of tilled fields still marks the perimeter of Civil War-era Peebles and Pegram farmsteads. Similarly, to the north of Fort Fisher, the lower segment of Boswell's farm appears at the top of the photo. A thin, dark line represents the early dirt access road which paralleled Union trenches from Fort Urmston west to Fort Fisher. Fort Urmston's outline is plainly visible due to a dense stand of conifers within its boundary. The access road eclipses the southern quadrant of the fort. On the cleared site are two main structures, the schoolhouse and Catholic Church of St. John Nepomucene, with an adjacent graveyard to the west.

A mixed woodland has filled in the area between Fort Urmston and Fort Conahey with pine as the predominate species. The footprint of Fort Conahey is indiscernible, its volume and relief camouflaged by the forest cover. A clear division of vegetation exists on either side of the trench lines running from Fort Conahey to Fort Fisher. On the northern boundary, mid-stage, old field succession is evident, grown almost exclusively in deciduous species with a dense shrub and understory layer. To the south, the parcels are heavily populated with pines. Bordering this area to the west lays Fort Fisher. Its sharply etched bastions filled with dark coniferous growth, are offset from the surrounding terrain of a leafless deciduous forest. The fort's peneplain is visible and sparsely vegetated in young scrub pines and grasses. West of Fort Fisher and the Church Road a thin, discernable white line represent a recently cut access road into Battery 27 and Forts Welch and Gregg. Tilled fields are visible to the north of the Federal trench lines leading to Battery 27 with a thin buffer of tall pines marking their edge.

The pattern of Battery 27 is well-defined by a dense stand of tall, dark pines growing just outside the parapets forming a silhouette against the white background of fields to the north. Inside the redoubt, small clumps of pine are offset by mixed deciduous species growing on a partially cleared ground. The line of the access road denotes recent construction, as it follows the form of a fish hook to Fort Welch and heads towards Fort Gregg. The pentagonal geometry of Fort Welch telegraphs strongly from the depths of its perimeter trenches. An agrarian lot borders its northern face, while a dense mixed forest abuts the remaining four sides of its perimeter. Heading south, the signature access road is less distinct as it cuts through mixed forest cover to Fort Gregg. A small, sandy open area, evidently a vehicle turn-around signals the road's terminus just north of the earthwork. The irregular western aspect of this earthwork is partially obscured by a mixed canopy, yet the perimeter trenches show clearly as dark hollows engraved into the landscape. A few clumps of pine volunteer on the interior. Fort Gregg, isolated at the tip of the NPS holdings is encompassed by dense forest and scrub, it reads as the most remote of all fortifications in the region.

Observations from an aerial photo and a July 1937 report by William Howard, NPS Regional Wildlife Technician, present a more complete account of existing vegetation at ground level and introduce the problem of plant succession within the park at the time. In discussing the open areas in the park he wrote:

It is my belief that such areas should produce a vegetative cover which will prevent erosion and be of use to wildlife. Few plants are more desirable than native legumes. We know of but two ways to retain a fair stand of native legumes, one by burning, the other by liming ... The vegetation is sparse. Herbaceous material is represented by broom sedge, Andropogon sp., sorrel, Rumex sp., poverty grass, Aristida sp., while the shrubs are represented by bayberry, wildplum and blackberry. Shrubs are very rare. You will recognize the plants are pioneer, by nature, and will be replaced by pine seedlings that are gradually closing in on all sides. ³¹³

It is apparent that as early as 1937, both the persistent growth of pioneer pines and the question of the utility of native species would present recurrent issues for park managers regarding a treatment policy. Resolutions were deferred as appropriations dwindled significantly with the advent of world war.

Wartime Maneuvers

During the Second World War, Petersburg battlefields hosted modern armies on their terrain. Land was granted to the military for a hospital and training school, roads were widened, power lines were strung and once again the landscape supplied water and fire wood to army regiments as they swept through the area bound for other camps. In August 1941 the 139 members of the Civilian Conservation Corps camp were transferred to a National Defense Department detail. These veteran workers of the resident CCC camp had tended to the clearing, preening and maintenance of park property since July 1933. A skeleton crew remained on duty until July of 1942 when the camp was disbanded and replaced by U.S. Army troops.³¹⁴

Despite wartime pressures, a shortage of labor and supplies, and opposition within the National Park Service, construction began on the Fort Wadsworth underpass for the Atlantic Coast Line Railroad on September 25, 1941. The contract was awarded at the price of \$107,854.60, which was a considerable sum for a wartime disbursement. Earlier that year, NPS Chief of Planning Thos. C. Vint, registered his dissenting opinion in a memorandum to the National Park Service Director, threatening the underpass project as well as the existence of fortifications in the western range of the park:

The more distant forts and emplacements lying south and west of Petersburg are primarily of interest to the occasional military student. The land acquisition priorities now aim at completing the holdings east of town ...before going after the more remote and much smaller tracts west of Fort Wadsworth. I, therefore, conclude that a heavy expenditure for underpass at Fort Wadsworth may represent an investment which we cannot use for some years, and possibly never. It would prove embarrassing to find ourselves possessing such a structure toward the end of a stub road. 316

Despite this critique, the underpass project ensued and although expected to run for two years, work was halted after fourteen months by a Federal government embroiled in war. However, local political pressure and the presence of U.S. Army activity at nearby Camp Lee commuted sentencing of the structure. A strong argument favoring the necessity of the underpass spoke to the absolute safety and efficiency of troop transport in the area. This reasoning proved effective and work resumed. The Fort Wadsworth underpass, Project 5-AI, was finally completed on 12th of August, 1944. Six years later, Flank Road would be extended west from Fort Wadsworth to Vaughan Road near Fort Keene. This newly surfaced primary park road, Project 5-A2, followed the line of trenches leading further west to the Federal Left Flank. The combination of bridge and road created a portal to outlying acreage of the Left Flank and Fish Hook fortifications.

Shortly after the completion of Wadsworth underpass, Congressman Drewry again stoked the political boilers, encouraging closure of the park loop that traced the line of the Federal Left Flank siegeworks. In a letter to Associate Director Demaray, he stressed the importance of honoring an earlier commitment, "with the people on the southwest portion of the park area where there are a number of most interesting forts." Noting that local residents donated their land to the government in exchange for a military park and road adjacent to

the earthworks, Demaray begged the question with his superior, NPS Director Newton B. Drury, " ...you should consider the matter of building the park road a little later, along the breastworks from Fort Urmston, past Fort Conahey, Fort Fisher, Fort Welch, and then on to Federal Fort Gregg. A narrow driveway should be constructed to Fort Wheaton from Church Road." ³¹⁸

The final two pieces of the plan to incorporate Left Flank siegeworks into the park loop was referred to in the earlier Park Master Plan of 1936 as Project 5-BI, stretching from Fort Urmston to Fort Fisher and Project 5-CI, continuing from Fisher to Gregg. Although avidly proposed, Drury shelved the proposal indefinitely when he replied to Demaray a week later, "The memorandum ...refers to an extension of the Forts Wadsworth-Keene Road as far as Fort Gregg, but we have not planned to go beyond Fort Keene: consequently, no plans or estimates have been submitted for such an extension." ³¹⁹

Post War Development and Divestiture

By the late 1940's, post-war pressures of suburban development began to infringe on the park. Farm lands bordering Flank Road were subdivided into smaller building lots which held transferable easements through the park's right-of-way. Issues of preservation and land use were hotly contested when park superintendents, expected to allow new owners access to their property, refused to do so.³²⁰ To parry the controversy, NPS Assistant Director Tolson suggested transferring ownership of Flank Road to the State of Virginia, a move intended to divest the park of the imbroglio yet still maintain control of the fortifications beyond. Congressman Drewry raised the earliest battle cry against this motion, when he wrote again to Newton Drury, informing him of this recent "rumor":

Briefly, it is a question of the roads through the park to the Southwest of Petersburg, and there is some talk of turning over the roads, which have been developed by the Park Service, to the State of Virginia. I think this would be a big mistake from the standpoint of the development of the park . . .I cannot think that the Park Service is going to release the land which we had so much trouble in getting for the park.³²¹

The debate over ownership rights persisted from the 1950's into the 1970's. An aggravated local citizenry felt that their gift of lands, donated for historical and civic purposes, was no longer secure under the stewardship of the National Park Service. Acting NPS Regional Director Elbert Cox and Petersburg Superintendent George Emery, heedless of the popular will, began preparations for the transfer in 1950, the same year Flank Road was officially opened for public use. Four years later, Cox advised then Superintendent Floyd Taylor to make arrangements to convey the newly minted Defense Road and Flank Road to the State of Virginia, based on a rationale which considered them approach roads to the park.³²² Taylor penned his dissatisfaction:

...every reason which dictated the Service's decision to 'keep the roads' still continues with even stronger justification ...the moral obligation cannot be easily erased ...any relinquishment of the roads to permit unrestricted travel would certainly diminish if not destroy this significant and large section of the over-all Park Tour Route. 323

In 1963 increased momentum for enhancements of National Park Service property under "Mission 66" program spurred the Bureau of Public Roads to produce drawings for the completion of Project 10-A1, the long-anticipated section of park road between Fort Urmston and Fort Fisher. The plan, shelved since 1945, was now resurrected. A continuation of Flank Road, it began at Squirrel Level Road and ran west, clearing a right-of-way thirty to thirty-four feet wide. Following a CCC access road which hugged the original line of Federal fortifications, the design provided for twin, nine-foot wide travel lanes with three-foot grass shoulders, terminating at the intersection of Church Road. Parking turnouts were carved out of the north road shoulders adjacent to Forts Conahey and Fisher. The parking turnout for Fort Urmston was located on the south shoulder, due to the road's proximity to the eclipsed southern perimeter of Fort Urmston.

By 1964 the political tide shifted in favor of transferring Flank and Defense Roads to State control when Petersburg's city limits were proposed to extend south into Prince George County. Against stiff county

resistance this measure was approved by the state, and Petersburg Park Superintendent, John T. Willett prepared to offer deeds to Petersburg's City Council.³²⁶ Shortly thereafter, Congressman Watkins Abbitt, Superintendent Willett and Regional Director Cox brought their proposal, now in the form of draft legislation, to National Park Service Assistant Director Howard Baker in Washington D.C. This maneuver evoked considerable fervor among preservationists and raised the ire of NPS Historian Ed Bearss, who immediately expressed dissatisfaction. Ironically, debate on this issue occurred in 1966, the golden anniversary of Park Service establishment. Bearss wrote:

We feel that such an action by the National Park Service will emasculate the Petersburg story. Except for the attack of July 30 at the Crater, all Union movements aimed at compelling the Army of Northern Virginia to abandon Petersburg from June 18, 1864, were directed against the Confederate right. The loss of Flank and Defense Roads will ...have given up vital ground in telling the story of ten months of Union effort to turn Lee's right. 327

Bearss went on to warn of the inherent dangers when relinquishing control:

Along these roads are the best preserved earthworks in the battlefield, including Fort Fisher, the largest Civil War fort in the United States. Experience at Vicksburg, where land was conveyed to the city with a reservation that the city fathers were to maintain these lands in a "Park-like manner," has shown that real estate developers will lose little time in calling in their bulldozers and leveling the earthworks as soon as they are no longer protected by the Service. 328

Although the historian cited the significance of Federal Left Flank siege lines, and offered a compelling argument for their preservation, politics prevailed over preservation as Regional Director Cox secured the final word on the matter. Expressing his understanding of NPS policy, Cox submitted the following justification for the forfeiture of park lands. In a memo to Director Hartzog, he cited the three "most important and significant" areas of the Petersburg Park as Battery 5, the Crater and Fort Stedman. Arguing that these sites held "substantial areas within the park boundary" and possessed "meaningful interpretation" and "receive by far the most legitimate visitor use," they were most worthy of management and preservation. Perhaps not completely aware of their intrinsic value, Cox described Fish Hook properties as, "the narrow strips of land acquired by the War Department (were) minimal at the time and became increasingly inadequate as urbanization, industrial development, and similar changes occur." Sharing the views of Thomas Vint, Cox espoused a preservation policy akin to natural selection. This survival-of -the- fittest approach led to a disregard for the Federal Left Flank and Fish Hook fortifications, affording the status of a stepchild, forgotten in the western range of the park.

On February 8, 1973, the deeds for the park lands in question were finally transferred to the City of Petersburg. The State of Virginia now had responsibility for maintenance of the road. Yet it was soon discovered that a 1.2 mile section of Flank Road laid outside the new city limits within Dinwiddie County. Although county managers were also willing to accept this parcel, including the road, they would not guarantee protection of the adjacent earthworks from development. Reacting to this potential calamity, the careful forethought of Charles Marshall, Director of the NPS Virginia State Office, proposed that the Park Service retain control of this small section of road:

In view of the strong position we have taken elsewhere on the preservation of park values threatened by highway development, and in view of our obligation to the Congress and the public to protect historical remains, we concluded that the long term interest of the public and the Service dictates that we not transfer the 1.2 mile section of Flank Road to another jurisdiction.³³¹

Treatment Policy

By 1974, park administration was wrestling with issues of encroachment, pilfering of artifacts, archaeological interpretation, vegetative treatments and misdirected management. Intent upon negotiating these potential threats to park resources and in an attempt to raise awareness for preservation, a conference was called by Superintendent Hakel in July. In his, *History of the Petersburg Battlefield Park:* 1957-1982, Martin Conway

outlines five of seventeen important recommendations decided during the Earthworks Management Conference:

- 1. The removal of large trees on the earthworks should receive careful consideration. Trees do compete for soil nutrients and moisture and tend to deteriorate the original manmade earth forms. This competition makes it difficult or impossible to establish and maintain a protective vegetative cover.
- 2. Improve existing soil or add topsoil to support effective plant growth on earthworks.
- 3. Select appropriate plants depending on the situation.
- 4. The least expensive and among the best plants from a maintenance standpoint is grass.
- 5. To support visitor impact consider the use of stabilized turf walks constructed on top or bottom of embankments. 332

While the conference results are open to question, several treatment alternatives in practice during this timeframe were deemed unfavorable and soon discontinued. To deter relic hunters armed with metal detectors, from digging potholes in remote areas of the Fish Hook, "Superintendent Hakel had 1,507 pounds of slugs broadcast over the parapets and ditches of Forts Welch, Urmston, Fisher, and Conahey." ³³³ Earlier in 1969, while attempting to discourage visitor circulation on earthwork features, a warning sign was posted that read "Beware of Snakes on Earthworks." Conway commented on its effect, "Rather than decreasing earthworks strolling, it appeared to increase it. The sign was removed." ³³⁴ Following the conference in 1975, fencing was employed by Superintendent Elms, to help discourage visitors from trampling sensitive areas at the Crater and Fort Stedman, and in 1978 to further the 'effect' for interpretation, a work party of the Youth Conservation Corps (YCC), cleared a two-acre swath through the wooded area between Fort Morton and the Crater. ³³⁵ The YCC worked four summers in the park from 1977-1980, clearing existing viewsheds, removing brush and maintaining trails. There is no record or evidence of crews entering and pruning or cleaning any of the Fish Hook or Left Flank properties. Within those four years the park witnessed its greatest visitation from 1977 to 1981, tallying a high count of 665,942 in 1978. ³³⁶

By 1982 the Flank Road transfer persisted as a problematic issue for park management while development along that corridor continually impacted park resources. Martin Conway wrote, "Former Superintendent Elms, in retrospect, questions the National Park Service's wisdom in conveying park roads to the City of Petersburg, and the ability of all parties to live up to the letter of the legislation making the transfer possible." ³³⁷ In a telephone interview with Ed Bearss, Elms related that he did, "...not believe that the earthworks on the lands adjacent to the roads are well protected ...to make matters worse, is the moral issue – the National Park Service divested itself of lands that had been donated to the American people." ³³⁸

FIGURES - SITE HISTORY

CULTURAL LANDSCAPE REPORT FOR THE FEDERAL LEFT FLANK AND FISH HOOK SIEGEWORKS - PETERSBURG NATIONAL BATTLEFIELD	

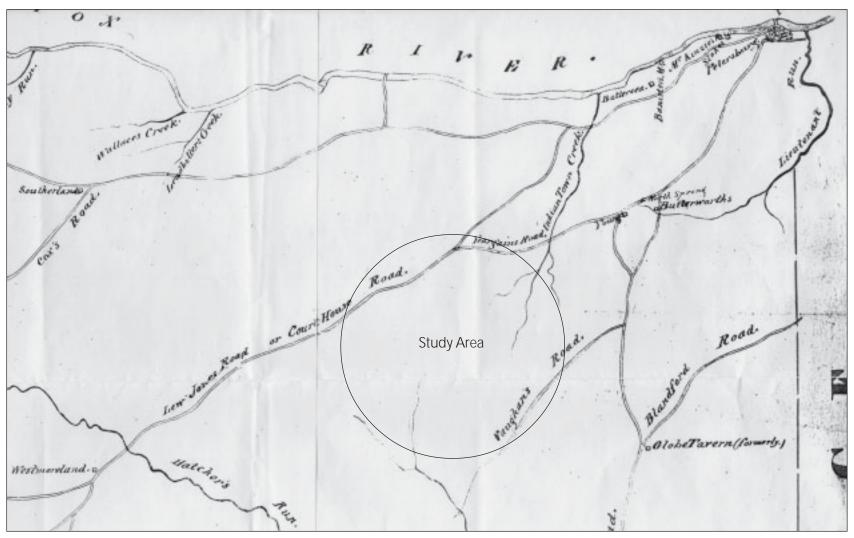


Figure 2.1: Detail from a map of the vicinity of Petersburg Virginia. John Wood, c. 1829. This map depicts most of Dinwiddie County's streams. A scarcity of roads is also evident. The place-name 'Indian Town Creek' is derived from a Native-American village, once located just upstream from Petersburg on the Appomattox River. The study area, occupying an area between two watershed is read as high ground. Confederate forces recognized the strategic value of this area when constructing fortifications early in the course of the Civil War. Courtesy Virginia State Library.



Figure 2.2: Detail from 1827 map of Petersburg, emphasizing regional hydrology and Petersburg's relationship with its waterfront. Isham Hargraves, Dinwiddie Co. Surveyor. Courtesy Dinwiddie County Court House. Photo by Roger C. Sherry.



Figure 2.3: Keiley Map. This map of 1854 clearly indicates the Boydton Plank Road, its toll gate and mile markers, measuring distances from Petersburg shown in the upper right. As crude as it may be, such a map would have been of service to Frederick Law Olmsted, Sr. on his horseback ride south of Petersburg in 1853, a trip during which he became lost amongst the old fields and Loblolly Pines. Boydton Plank Road would eventually become a segment of modern day U.S. 1. Courtesy Virginia State Library.

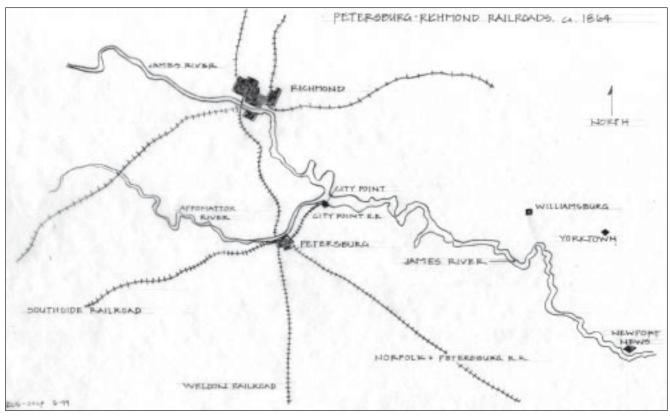


Figure 2.4: Five railroads emanated from Petersburg in 1864, forming a nexus of commerce and transportation. Graphic by Roger C. Sherry.

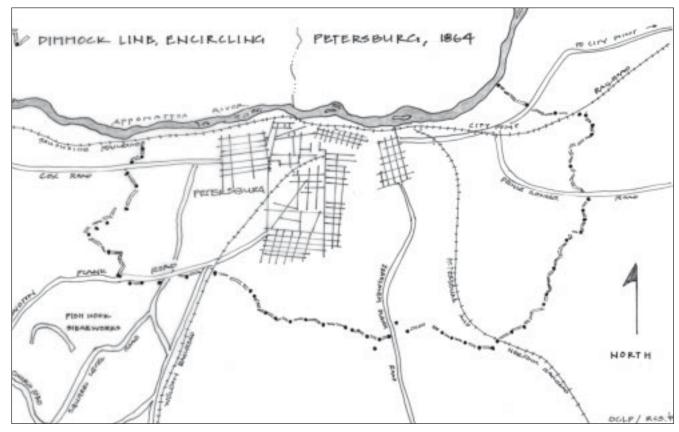


Figure 2.5: The earthen defenses of the Dimmock Line, built in part with slave labor, encircled Petersburg for over ten miles and included fifty-five artillery batteries. Graphic by Roger C. Sherry.



Figure 2.6: Rows of sharpened stakes placed out in front of fortification were used to help repel an attacking force. Library of Congress.



Figure 2.7: As artillery barrages reduced its masonry surfaces to rubble, Fort Sumter was revetted with gabions filled with cotton and sand - effectively making it into an earthen fortification - and more resistant to attack. Library of Congress.



Figure 2.8: A typical Signal Corps lookout perched atop a pine tree commands a view of the surrounding terrain. Harper's Weekly, 5 November 1864.



Figure 2.9: Print of Union troops arriving by train at the front 'before Petersburg.' The railroad quickly became a vital component of General Grant's siege on Petersburg, expediting men and material to the front lines. Frank Leslie's Illustrated Newspaper. 22 October 1864.



Figure 2.10: Federal troops heated captured southern rails over fires fueled by cross-ties, then bent them into forms popularly known as 'Grant's hairpins.' Harper's Weekly 31 December 1864.




Figure 2.11: Print of U.S. Military Railroad on trestle. While the railroad responded to demands of the camps and adapted to their position, it simultaneously conformed to the topography of the landscape. Harper's Weekly, 5 November 1864.



Figure 2.12: Federal troops cutting a railroad through dense forests south of Petersburg. Frank Leslie's Illustrated Newspaper, 1 October 1864.



Figure 2.13: This pontoon bridge carried the Army of the Potomac towards Petersburg in June of 1864. Patriot Publishing Company.




Figure 2.14: The landscape surrounding Petersburg was devastated by the armies to create fields of fire and to provide materials for construction. Library of Congress.



Figure 2.15: Sap rollers provided cover from sharpshooter's bullets as soldiers dug new trenches and traverses into fields of fire. This work was often accomplished at night. Alfred R. Waud, July 1864.



Figure 2.16: Clumps of trees stood as remnants of the previous forest amidst a changing landscape of militarized terrrain around Petersburg. Harper's Weekly 5 November 1864.



Figure 2.17: Bombproofs built of logs and soil protected soldiers from artillery blasts, flying shrapnel, exploding shells and inclement weather. Library of Congress.



Figure 2.18: Sharpshooters and pickets hunkered down in makeshift rifle pits dug in advance of the fortified lines. Harper's Weekly, 5 November 1864.



Figure 2.19: Soldiers in the trenches were acutely aware of incoming sniper fire which was deadly accurate. Notice soldier pointing to the hole in his hat. Harper's Weekly 24 September 1864.



Figure 2.20: New agents from northern papers hawked headlines along rail sidings and behind the camps. Library of Congress.



Figure 2.21: Advertisements featuring prosthetics appeared regularly in newspapers and weeklies. This ad appealed directly to Civil War veterans. Frank Leslie's Illustrated Newspaper, 22 February 1865.



Figure 2.22: This photo taken by Alexander Gardner shows an officer's tent adorned with pine boughs and foliage from the surrounding forest to create shade and 'individualize' the accommodations. Dover Press.




Figure 2.23: Camp amusements took many forms; here a popular game of ten pins was improvised from a log frame that was sometimes used as a gallows to execute deserters. Frank Leslie's Illustrated Newspaper, 3 Deccember 1864.



Figure 2.24: Cockfighting was not generally sanctioned on Union lines. Alexander Gardner captured this rare scene on the Petersburg front. August 1864. Dover Press.



Figure 2.25: The Union 9th Corps passes the small Meeting House at Poplar Spring en route to Peebles farm. Frank Leslie's Illustrated Newspaper, 22 October 1864.




Figure 2.26: Colonel Norval Welch mounts the parapet while leading the 5th Corps charge on Fort Archer. He is fatally shot a moment later. Harper's Weekly, 22 October 1864.



Figure 2.27: Federal troops arrive at Warren Station to fight at Peebles farm 30 September 1864. Harper's Weekly, 22 October 1864.



Figure 2.28: Following the Battle of Peebles Farm, Union Engineers directed construction of Fort Welch. The ruins of the Peagram house are situated just beyond the construction. Harper's Weekly, 5 November




Figure 2.29: This front page engraving and its acompanying story, appeared thee weeks after the Battle of Peeble's Farm. It depicts both the approach of the 9th Corps as they passed the meeting house, and the charge on Confederate Fort Archer. The battle is also referred to as the "Battle of Poplar Spring Church." Frank Leslie's Illustrated Newspaper, 22 October 1864.




Figure 2.30: Harper's Weekly named the 5th Corps assault on Confederate positions at Peeble's farm the "Battle of Peebles Farm." The story and engravings appeared in the October 22 issue - the same day as Harper's rival, Frank Leslie's Illustrated Newspaper. Harper's Weekly, 22 October 1864.

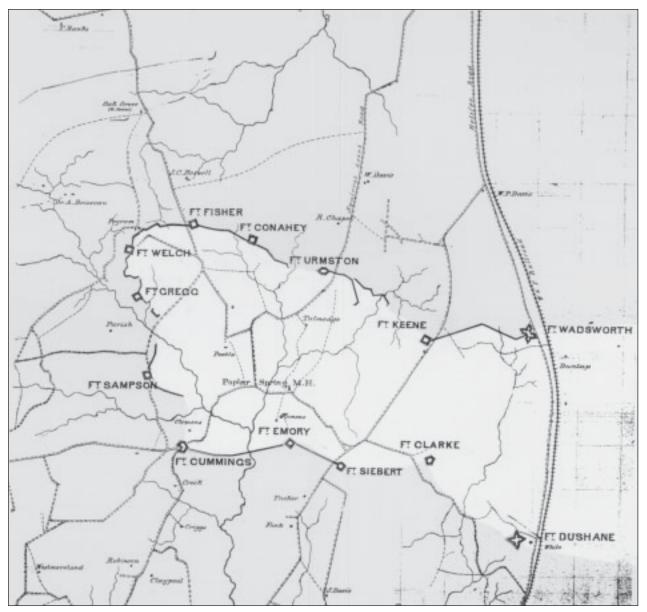


Figure 2.31: Union engineers created this map of existing fortifications early during the winter of 1864-1865. The map shows the original square footprint of Fort Fisher prior to its expansion. The map does not show the signal tower on Peebles farm which was not yet completed. Graphic shows Fort(s) Urmston, Conahey, Battery 27, Welch, and Gregg, the focus of this report, as part of a larger system of Union fortification penetrating into Confederate territory. National Archives.



Figure 2.32: This group of Federal engineers posed for the camera in front of their tent at Petersburg, 1864. Library of Congress.

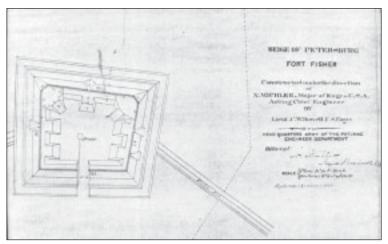


Figure 2.33: This tracing of the original design for Fort Fisher shows its original four-sided configuration prior to expansion. Petersburg NB park archives.

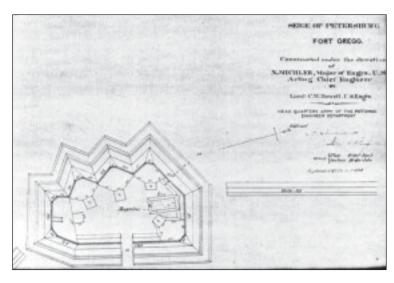


Figure 2.34: The dentate western face of Fort Gregg, shown in this measured 1864 tracing, covered over a 200 degrees battlefield terrain. Petersburg NB archives.

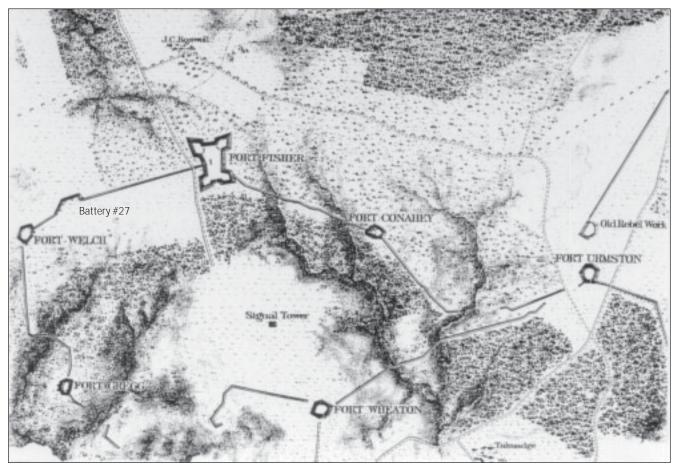


Figure 2.35: This map, drawn under the direction of Colonel Michler following the end of the war in 1865, depicts with precise detail the existing terrain and final development of the Federal Left Flank and Fish Hook Siegeworks. Petersburg NB archives.




Figure 2.36: This engraving, probably made from a photograph taken in early 1865 from the nearby signal tower on Peeble's farm, shows work underway on Fort Fisher's expansion into a four-bastioned fort - the largest fort constructed on the Union siegelines surrounding Petersburg. The Confederate camps, the Southside Railroad and Petersburg's steeples are visible in the distance. Library of Congress.



Figure 2.37: This photograph taken from the Union Signal Corps' tower at Peebles' farm, clearly documents the heavily slashed woodland north of the Federal Left Flank. Notice the casemate openings for artillery built into the fort, which was unusual for an earthern fort. Also evident is the log palisade which served as a traverse dividing the fort. Library of Congress.



Figure 2.38: This photograph shows the picturesque cabin of Colonel Michler, Commanding 50th N.Y. Engineers at Petersburg. Patriot Publishing.



Figure 2.39: This axonometric sketch of the 50th N.Y. Engineer's camp at Petersburg depicts the structures, organization, facilities and landscape of the site that eventually became the Poplar Grove Cemetery. Virginia Historical Society.



Figure 2.40: The headquarters tent of the 50th N.Y. Engineers is shown here covered in laurel. It resembled a topiary complete with Gothic arches and official insignia. Library of Congress.



Figure 2.41: This chapel, considered the centerpiece of the Engineers' camp, functioned as both a religious and seccular venue. Dover Press.



Figure 2.42: This view taken, in the aftermath of war, typifies the scene found at Petersburg in the late spring of 1865. Library of Congress.




Figure 2.43: This brochure was privately printed as Petersburg's first battlefield tour guide. It included train timetables, advertising, and a site map by Major Michler of the U.S. Army Engineers. Library of Congress.




Figure 2.44: This photo of the Union signal tower, also documents the devastated conditions of the Peebles farm following the end of the war. Note the razed buildings and standing chimneys and hewn timbers. Library of Congress.




Figure 2.45: This dwelling, named 'Fort Fisher Farm' was built from timbers salvaged from the Federal signal tower by William Lemuel Peebles. The scale of the square porch supports is similar to the dimensions of the timbers used on the tower. Note the billygoat on the front walk. University of Virginia Special Collections.



Figure 2.46: This genre scene from the 20 July 1867 edition of Harper's Weekly depicts the common practice of reusing battlefield landscapes for agriculture. Art such as this, which in this case was accompanied by poetry, promoted sectional healing after the war. Harper's Weekly.




Figure 2.47: This Quartermaster Corps site plan shows land identified for aquisition in the area of Fort Urmston. Petersburg NB archives.

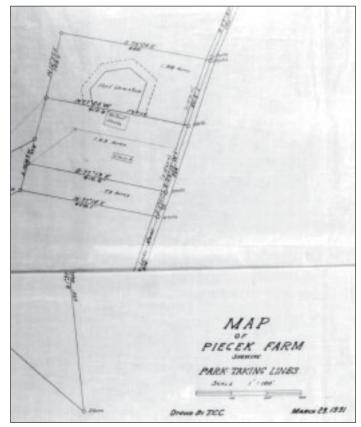


Figure 2.48: This map from 1931 shows proposed park taking lines and the southern parapets of Fort Urmston eclipsed by a fence and a schoolhouse. Pencil lines tentatively deliniate an intended course for the NPS Flank Road that would not be completed until 1963. Petersburg NB archives.

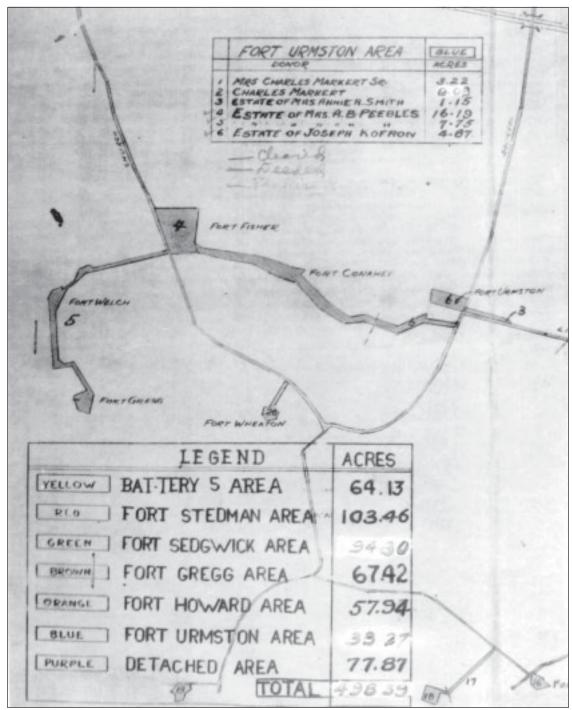


Figure 2.49: This working plan for the 'Fort Urmston Area' of the fledgling Petersburg National Military Park shows the limited extent of the real estate holdings planned for this outlying area. Being within a stable rural area, only the fortifications themselves were identified for aquistion, leaving little buffer against future development. Petersburg NB archives.



Figure 2.50: This photograph show CCC crew members removing dead limbs at Fort Fisher. Petersburg's CCC camp was comprised of World War I veterans. Petersburg NB archives.



Figure 2.51: This photograph taken during April of 1934, shows CCC members 'plugging' Bermudagrass into the parapets of Fort Welch. In addition to the Bermudagrass, it appears that small shrubs have been planted on the berm. Note the midsuccession pines in the background. Petersburg NB archives.



Figure 2.52: This image taken on 19 April 1934, shows Flowering Dogwood (Cornus florida), in bloom within the understory vegetatation on Fort Fisher's peneplane. Petersburg NB archives.



Figure 2.53: This view of Fort Welch's eastern parapet clearly shows the fish Hook access road to the right, mid-succession pines and hardwoods with a cleared understory immediately surrounding the historic fortifications. The back of the original photo is given the caption, 'clearing complete.' Petersburg NB archives.



Figure 2.54: This aerial photograph, taken on 28 March 1937, documents the character of the landscape surrounding the Federal Left Flank and Fish Hook Siegeworks shortly after the NPS began its stewardship of the property. Patterns of tilled fields, pasture, young forest and woodland are apparent. The path from Fort Fisher west to Fort Welch is especially clear. This photo was taken prior to the construction of the final segment of Flank Road in this area. National Archives. FG6-64

EXISTING CONDITIONS

The Federal Left Flank and Fish Hook siege lines are situated west of the Main Unit of Petersburg National Battlefield. The Federal Left Flank, comprised of Fort Fisher, Fort Conahey, Fort Urmston and defensive 'curtains' connecting them, is set within a re-forested ecotone wedged between an 800-acre industrial site to the north and a suburban residential development to the south (Figure 3.1). This sliver of parkland is separated from their greater context by three roads, minimal woodlands, and a large earthen berm. Its fate was sealed in the early 1930s, when local residents donated lands to establish a military park. At that time, the need for a protective buffer zone was not anticipated. Park Service boundaries were established at the very edge of trench lines, severing fortifications from historically significant fabric. The resultant parkland footprint reads as a sylvan stencil printed over a matrix of development and change. Although forest straddles most boundaries, the disparate interests of ownership and use collide. A fourth fortification in the Federal Left Flank, Fort Wheaton, is barely discernable from its wooded surroundings. This important redoubt is currently landlocked within its historical context no longer under NPS control and potentially threatened by conflicting intentions (Figure 3.2).

The outlying property referred to as the Fish Hook Fortifications, is also sequestered within a forested tract that lies west of Church Road. This parcel includes Battery 27, Fort Welch and Fort Gregg. Access has traditionally been limited to a narrow, cleared track and foot trail which begins at Church Road and leads to distant Fort Gregg. The forts and siege lines of the Fish Hook Fortification stand among a mixed-species second growth forest extending beyond park boundary lines. The character of the land surrounding this terminus of Federal siege lines has changed little since Park Service acquisition. The siege lines remain as tilled, fallow, and mid-stage succession agricultural fields, mixed species forest, and first order streams, bogs and ponds (Figure 3.3). Excepting two residences on Church Road which border the access road entrance, this extremity retains various elements of nineteenth century pre-war, wartime, and post-war setting, and represents one of the few extant areas in the park. The Fish Hook area is imbued with an enhanced setting and mood, offering excellent opportunities for interpretation and preservation.

Throughout the NPS stewardship of this property, both Left Flank and Fish Hook sites have been overlooked and even considered for divestment. This disregard has wrought continual deterioration due to logging and clearing, introduction of invasive species, animal burrowing, relic hunting and storm damage. Natural succession, and the proliferation of Poison ivy, *Rhus radicans* Honeysuckle, *Lonicera japonica*, Cat briar, *Smilax rotundifolia* and Tree of Heaven *Ailanthus altissima*, have overwhelmed the terrain and historic features, concealing them and consequently limiting visitor access. In a 1998 report entitled, *Assessment of the Principal Earthworks Federal Fish Hook Line, Petersburg, Virginia*, David Lowe, GIS specialist for the NPS produced findings from extensive field surveys taken early that year. At the time Lowe stated, "Tree throw on the Fish Hook line was not found to be a problem generally, but storm damage could be catastrophic." ³³⁹ In the short time since the report was published, several storms have battered the area. At Fort Fisher in particular, blow-down of several large caliper trees has compromised the integrity of the earthworks and produced dangerous conditions at the site (Figure 3.4).

The following assessment of current conditions at Left Flank and Fish Hook properties includes relevant passages from the Lowe report, which was invaluable for its methodology in chronicling overall integrity at each site. Lowe's team conducted GPS surveys and compiled data based on three categories; Clarity of Detail, Damage Observed, and Setting. The total of ratings from each category measured the overall integrity of each site (Figure 3.5).

A second valuable study entitled, *Preserve Earthen Forts Report*, was prepared by Dave Shockley, Resources Manager at Petersburg National Battlefield, and Betty Janes of Denver Service Center. It includes a value and cost analysis of treatment alternatives for the Left Flank and Fish Hook Fortifications, and an inventory of tree species, referencing their size and location on the property.³⁴⁰ In addition to these resources, impressions were formed from site visits at various times throughout the year. Aerial reconnaissance and bushwhacking in daylight and evening hours has helped to glean much from the experience of these unique places. Existing conditions were documented for areas associated with the Federal Left Flank and forts. The conditions focus on surviving features, setting, feeling, vegetation, aspect, slope and condition of the earthworks, and finally, context and connection to other park sites and properties within the county.

The Federal Left Flank is bounded on the west by Church Road, on the east by Squirrel Level Road, and to the south by Flank Road. Built by Federal engineers and troops following the Battle of Peebles Farm in October 1864, these siegeworks guarded newly acquired land and camps to the south, while providing protection to extend the Union offensive westward. Built with the expediency and skill of an army seasoned by three years of war, and situated at the fringe of tilled fields on Peebles Farm, the redoubts, trenches and rifle pits faced well-entrenched positions of the Confederate's line protecting Petersburg. Heavy slashing to the north opened fields of fire and provided materials for construction. A remnant forest to the south separated them from the camps. When completed, these fortifications were interdependent and capable of delivering heavy artillery fire.

Currently, St. John's Catholic Church and cemetery, and single-story suburban residences mark the southwestern and southeastern corners of Squirrel Level and Flank Road intersection respectively, while a newly approved suburban residential development infills the southern exposure between Flank Road and Church Road. At the eastern edge of Fort Urmston, a small NPS boundary marker announces arrival to this area. One hundred and fifty yards further north on Squirrel Level Road, the St. John's community center and parking lot carves a niche from surrounding woodlands. Opposing the fortifications to the north sits a sprawling, 800 acre landscape intervention currently in final stages of construction. The Chaparral Steel Recycling plant comprises several large buildings, including a rolling mill, melt shop, shredder, and various storage sheds, scrap yards and paved parking fields (Figure 3.6). This large industrial facility will be accessed by trucks from Church Road and a railroad siding from the Norfolk Southern line. A large horseshoe-shaped earthen berm has been constructed north of Fort Conahey (Figure 3.7). The proximity of this berm, pressing on the NPS boundary, confuses visitors as its mass looms above the historic fortifications, dwarfing their size and stature. This contemporary earthwork planted in cultivated grasses is intended to diffuse noises originating at the site and hide the recycling plant from view. Its effectiveness is debatable. From Fort Conahey the plant's largest building is highly discernable above the berm's crest, and the clamor of construction resonates across the landscape to adjacent earthworks as far south as Fort Wheaton.

FORT WHEATON

Fort Wheaton, originally an integral part of the Union army camp at Peebles Farm, is now a satellite of the Federal Left Flank property (Figure 3.8). Its hexagonal footprint stands as a mounded island embedded within a wooded tract, 500 yards due south of Fort Conahey off Church Road. This redoubt, originally named Fort Archer, was dug by slaves as part of Confederate defenses along Squirrel Level Road and captured by Union troops in the Battle of Peebles Farm. Following the battle, Union engineers reversed Archer's sally port and refitted the work as a defensive battery. Fort Wheaton is one of two extant Southern earthworks in this Federal section of the park. For the Park of the

The current NPS parcel straddles entrenchments of Squirrel Level Line and runs south from Church Road, forming a narrow pipestem for 200 yards which leads directly to the fort. These earthworks transect a forest of large pines. Hiking and access is hindered by Cat briar, Blackberry, *Rubus speciosa*, and Blueberry, *Vaccinium*

angustofolium, which grow among an understory of Sweet Gum, *Liquidambar styracyflua*, Holly, *Ilex opaca*, and Eastern Red Cedar, *Juniperis virginiana*. Lacking a cleared trail to follow, the visitor is encouraged to meander and chooses the discernible crest of parapets that lead through the forest. To avoid a fallen tree or dense brush, one is detoured down the scarp into the ditch. Leaf litter is abundant and few indications of erosion were found. Storm damage is evident here as several pines are up-rooted and snapped at their trunks.³⁴³

After entering the forest for twenty yards, the visual connection to Church Road is lost. Upon further exploration, the din of machinery emanating from Fort Conahey's new neighbor, Chaparral Steel, becomes apparent. The interior of Fort Wheaton is relatively clear of large trees and dense undergrowth. This allows exceptional visibility of the perimeter and surviving features creating a sense of scale and boundary, and generating a strong sense of place within the forest. Parapets and ditches are grown up predominantly in pines, with several near and over 24"dbh. Shine snags stand on the site and an unusually deep layer of duff covers most of the landforms. A narrow road leading to a private residence follows Wheaton's southwestern exposure, compromising setting in that area. As visitors are given an incongruous glimpse of automobiles, boats, bicycles and trailers this has altered the feeling associated with this space. Through an easement, the National Park Service has access to the fort for periodic maintenance. On Church Road, an approved residential subdivision will further impact this site (Figure 3.9). Currently Fort Wheaton's narrow pipestem is difficult to find from Church Road. The lack of adequate signage, entry trail, and parking turnoff, when combined with a "No Trespassing" sign posted at the adjacent private road, discourages visitation to this site. Fort Wheaton is considered to be in 'Fair' condition. Lowe explains:

The earthwork has experienced an overall softening of angles due to past erosion. There has been a great deal of casual visitation over the years, though little currently. The redoubt's basic features remain intact, but it is encroached upon from all sides. The park boundary follows the outer perimeter of the ditch. The neighboring landowner recently clear-cut right up to the park boundary, perhaps even burying or uprooting one of the property markers. Heavy equipment ruts come up to the edge of the redoubt's ditch at one or two places and may have caused some slumping of the counterscarp. The area has been sown in new pines that have grown into an impenetrable thicket. While the sense of place within the redoubt is strong, from without the viewer feels cramped and disoriented. The ground adjacent to gun platform #3 was disturbed by past logging or human digging. The original sally port of Fort Archer has eroded out, though erosion does not appear ongoing. The surrounding landscape has not been recontoured; meaning that some integrity of setting could be reclaimed. 346

FORT URMSTON

Fort Urmston was built on the tilled fields of Chappell's Farm a few hundred feet south of a Confederate redan labeled on Colonel Michler's map as "Old Rebel Work." ³⁴⁷ This land and cleared fields to the northwest and northeast have since grown into a mature pine and oak-hickory forest periodically logged (Figure 3.10). St John's Parish community center and parking lot fronts Squirrel Level Road just north of the fort. ³⁴⁸ Urmston's north and northwestern parapets border Chaparral steel mill property. Fortunately, a substantial tract of forest obscures sightlines toward the mill and its berm from within the fort's enclosure. The abbreviated edges of Fort Urmston along the shoulder of Flank Road are in a particularly vulnerable position. Circa 1930, the southernmost section was severed from the fort. Parapets, two gun ramps, platforms and the original sally port were leveled to clear land for a schoolhouse across from St. John's Catholic Church ³⁴⁹ (Figure 3.11). Later in 1964, with the schoolhouse razed, the completion of Flank Road right-of-way rendered that intervention permanent. Without adequate property fronting the fort, a visitor parking turnout was located across Flank Road adjacent to St John's cemetery. Understanding

Fort Urmston has suffered the detriment of logging and clearing operations during the 1960's. It is the first of two forts that caused Superintendent Mike Hill to comment regrettably on previous management practices, "...we [NPS] really did the wrong thing at Urmston and Conahey, it was like scraping the paint off and not putting any back on." ³⁵⁰ The earthwork's outline is barely visible to an unseasoned visitor approaching from Flank or Squirrel Level Roads, as its interior and parapets blend amidst the shrub layer, standing snags and

understory trees. The majority of tree growth is on parapets and in ditches; the peneplain is relatively free of trees yet covered with a vigorous growth of shrubs and vines. During winter months the appearance of this earthwork is disguised among resident forest and scrub. Ironically, Fort Urmston is the closest of all fortifications to a roadway, yet motorists can easily drive past without noticing its profiles. Although a small, barely visible NPS boundary marker identifies the space, the absence of interpretive signage and/ or a defined entry is problematic for approaching pedestrian visitors. Similar to the approach to Fort Wheaton, site circulation is not well defined allowing visitors to create their own paths. Surrounding poison ivy, brambles and saplings distract the visitor from the historical features and site topography. The experience is both disorienting and disappointing and offers a poor introduction to this section of the park. Once inside the fort, an audible and sometimes visual connection is maintained with Squirrel Level Road, Flank Road, and the adjoining woodlands. The vegetative condition of the peneplain, parapets, ditches and fields of fire, tends to interrupt the fort's contextual relationship with adjacent areas of historical importance such as the *Old Rebel Work*, Squirrel Level Road and neighboring Fort Conahey. Due to poor maintenance, problematic circulation patterns and lack of preservation/ stabilization efforts, Fort Urmston is considered to be in 'Poor' condition. Lowe writes:

Fort Urmston contains four gun platforms, two of which are very clear, and four gun ramps, three of which are in decent condition. The site was cleared within the last twenty years in a manner that was insensitive to surviving features, and the parapet has suffered serious erosion. Angles are blurred, and earth from the parapet has slumped into the water-filled ditch at several points. Undergrowth is heavy. The southern face was destroyed at some point by road construction, taking most of two gun platforms and ramps with it. Two old social trails cross the ditch and enter the redoubt at guns 3 and 5, causing severe compaction and subsequent erosion. A shallow ditch (drainage or relic hunting) was dug at some point behind gun ramps 2 and 3 and much of the spoil was thrown onto gun ramp #3. Tree throw has damaged the parapet in one place in the north face. The setting appears to have been at least moderately degraded for years. There is evidence of ground disturbance, probably due to logging, in the fields of fire to the north. 352

From Fort Urmston to Fort Conahey stretches approximately one-half mile of trenches. Designed as infantry entrenchments, the trenches have a frontal ditch, parapet and a rear trench. With an average relief of five feet and softened profiles, the trenches are in good condition. Although covered in dense underbrush within mixed species wooded terrain, the trenches remain recognizable from Flank Road which closely follows their profile. At two places the Flank Road right-of-way has intercepted and eliminated these earthworks.

FORT CONAHEY

This fort has cost more labour than any other, has afforded an admirable lesson in engineering, and is one of the sights to show strangers. Further than this, I doubt the value of its elaborations.

Col. Charles Wainwright U.S. Army, November 20, 1864

Fort Conahey, constructed as an exemplar of mid-nineteenth century military engineering, has been subjected to repeated acts of degradation. Built into a slope as a two tiered or casemated fortification, the structure relied on heavy timbers to reinforce its roof and upper gun emplacements (Figure 3.12). Artillery crews aimed cannons through embrasures, while protected from hostile fire in the chambers below. A stout log palisade bisected the interior, allowing for safe troop circulation (Figure 3.13). Following the war, Fort Conahey fell prey to local scavengers in search of building materials. Lacking its original revetments the structure collapsed, diminishing relief and filling its ditches. Succession ensued and over time and its profiles continually softened. Seventy years later the NPS inherited the vegetative covered earthwork. As in nearby Fort Urmston, lumbering and clearing regimes have encouraged erosion and further erosion of existing features. Of all the earthworks in this region of the park, Fort Conahey is considered to be in 'Poor' condition. David Lowe writes:

The second story collapsed onto itself many years ago, burying many of these original features. Two gun platforms in the east face are better defined. At some point, the western portion of the ditch was filled in by work on Flank Road. The site was cleared of trees in the recent past and then allowed to grow up in pines and woody scrub. This tree clearing set off serious

erosion, compounded by visitation that has removed the cover of leaf litter and compacted the earth on the northern face. Because large segments of parapet are showing greater than 40% bare earth, erosion would appear ongoing. Two gun platforms in the dentate north face are visible but poorly defined. There was evidence of relic hunting activity (at least three large holes). The setting of the redoubt has been seriously degraded by new construction adjacent to the park, which has completely reshaped the terrain, removing all historic integrity right up to the park boundary. Flank Road encroaches from the rear. This unique redoubt appears to have suffered unnecessarily from tree clearing without appropriate follow up. 353

Arrival at Fort Conahey is marked by a parking turnout and an interpretive sign. These amenities induce visitors to stop and explore. A well worn path leads through a stand of young pines and over a land bridge through the original sally port. The compacted path continues through the dense interior of the half-acre site with only twenty-three trees over 13" (dbh). Predominately an oak-hickory complex, these trees stand among ditch and parapet, affording the peneplain almost full sun and encouraging vigorous growth of the shrub layer.³⁵⁴ Surviving features and the spatial organization of the fort are indistinguishable amongst the herbaceous and woody underbrush. Visitors soon develop a tendency to venture toward the perimeter in hopes of finding a vantage point for orientation. On several occasions visitors were observed exploring the interior, climbing the northern parapet, observing the dentate exposure, and surveying the opposing fields. From the parapet elevation a nominal glimpse of the fort's interior, ditch and facing terrain is gained. Unfortunately, Chaparral Steel's clear-cut land presses against this boundary and an adjacent berm rises fifty feet above present day fields of fire. Crane spires and the roofline of a mill structure loom over the berm's ridge (Figure 3.14). A tree planting on the upper slope has been promised by Chaparral to screen the industrial complex from view.³⁵⁵ While inside the fort, sound from cars passing on Flank Road dissipates. However, during working hours the noise of ongoing construction emanates from site work to the north (projected to continue until early 2000). In winter months the fort's perimeter is partially defined, giving a sense of scale and position, however, a visual connection to neighboring Fort Fisher is not established. By late April, the shrub layer had leafed out, obstructing sightlines to the fort's edges and the terrain beyond. In mid-July a profusion of blueberries adorned the peneplain. Well into late fall, visitors will gravitate to the parapets, attempting an assessment of the site. Without the benefit of interpretation and a cleared peneplain, visitors cannot discern significant features and fully appreciate this site. Similar to the experience at Fort Urmston, the visitor is likely to emerge somewhat frustrated and disappointed by conditions.

Wetlands claim over 200 feet of territory west of Fort Conahey. Rising at the western edge of the bog is a continuous curtain wall stretching over 400 yards before connecting with Fort Fisher. The wall closely parallels Flank Road and consists of a frontal ditch, parapet and rear trench. In front several holes are extant, most-likely advance rifle pits of the Federal infantry. Except for three breaks in the parapet and a few compacted areas, the wall and surrounding features remains in good condition among understory and canopy trees.

FORT FISHER

Today I have been in charge of a detail of 600 men at work on a fort called Fort Fisher...It rained all day, and we worked in the mud and water. This fort will be a strong one, and as it is in sight of the Rebels we shall have music before it is finished.³⁵⁶

Lt. Colonel Elisha H. Rhodes

Fort Fisher is known as the largest earthen Civil War fort constructed by Federal forces during the Petersburg campaign.³⁵⁷ As the site where the Union army's breakout overwhelmed Confederate lines on April 2, 1865, this 4.3 acre, bastioned fort holds great significance and is frequently visited (Figures 2.15-2.16). The current arrival and entry sequence at Fort Fisher is hardly proportionate with the historic earthwork. A parking turnout on the north side of Flank Road aligns with the original sally port. Nearby, at the southwest bastion, two large pines lay as casualties of a recent storm, one snapped, the other uprooted (Figure 3.17). Adjacent to the parking area in a flat apron of sand is a standard-issue NPS interpretive wayside and trash receptacle welcoming visitors. From this vantage point, one can survey Fisher's deep ditch and glimpse its interior

through a break in its high-relief parapets. However, the magnitude of this earthwork precludes an understanding of the fort's geometry.³⁵⁸ The absence of directional signage at this point briefly confuses visitors, who then follow a compacted trail down the counterscarp and up the salient to arrive on the peneplain. A less rigorous entry is available 150 feet west at the intersection of Church and Flank Roads, where in the late sixties, the south west bastion were re-contoured for machinery access. A wide earthen ramp begins at Church Road, filling the ditch of the southwestern bastion, and meeting grade at the gun platform inside. A simple log barrier controls vehicle access yet allows pedestrians to freely pass through (Figure 3.18).

Traffic flow on Church Road (County Road 672) is relatively light except during peak travel times. A southbound straightaway leads into a tight-radius, left-handed curve just beyond Flank Road. From inside Fort Fisher, the noise of automobiles and trucks were audible from certain areas on the peneplain. In the warm season this disturbance was slightly less noticeable due to foliage.

Fort Fisher has over 230 substantial trees of various species growing within its perimeter. From any vantage point this produces a perspective of countless trunks merging to fill the field of view. Storms in the spring of 1999 dealt a heavy blow to resources. Mature and top-heavy trees snapped at their trunks or were uprooted, forming large craters and exposed root balls. Massive trunks took down smaller trees as they fell; crashing into parapets they lay strewn across ditches and on the peneplain. Damage from a fallen, 43" caliper Red Oak on the northwest bastion was particularly devastating. Heedless of these natural and unnatural disruptions, Fort Fisher evokes a strong feeling, delivering a powerful experience from either side of its earthen defenses.

During the spring season, the deep ditch encircling Fort Fisher will often have one to two feet of standing water visible. In wet seasons it is not uncommon to find the fort surrounded by a moat (Figure 3.19). By late April the sally port ditch is dry, yet beginning a few meters in either direction opaque, black water persisted, a product of tannin leached from fallen oak leaves. Once inside the parapets during the winter months, greater visibility is obtained. Anchoring the site, both the northeast and northwest bastions rise dramatically in opposing corners, and the main traverse forms a deep gully dividing over 200 feet of the interior floor. Collapsed remains of two large magazines create hollows over six feet deep covered in a blanket of oak leaves. Gun ramps, gun platforms and banquettes are well preserved. At intervals embrasures are easily understood as they break parapet profiles. During the warm season, a thick shrub and understory layer obscures features and impedes circulation. As in other sites, cat-briars and poison ivy grow profusely and the absence of a cleared, designated path encourages bushwhacking, compelling explorers to venture along a datum. In the case of Fort Fisher, evidence of compaction on the parapet crest strongly suggests they are frequently traveled and ironically, much to the detriment of the resource, this pedestrian right-of-way is relatively free of nuisance vegetation. The extant fortifications, drainage system, and surrounding contextual landscape contribute to the Fort's overall 'Good' condition. Lowe explains:

The interior is rich in legible detail. There are positions for nineteen field guns, two with recessed platforms, four ramps leading to guns in the bastion angles, a large oblique traverse with a collapsed magazine, two smaller traverses in the northeast and northwest bastions, each with a large collapsed magazine, long segments of surviving banquette, particularly in the northeast bastion, and the remnants of the fort's drainage system. The drainage system is a particularly rare survival. Shallow ditches run from the fort's two northern bastions, conjoin, and then drain into a sump adjacent to the western face. The ditch of the central traverse drained into this sump, as well. A collapsed portion of the parapet next to the sump might be evidence of a culvert (wooden) that passed water out of the fort into the outer ditch. A similar slumping was observed on the opposite face. Isolated spots of erosion were seen in several places in the parapet. Two compacted areas appear have been caused by animals, particularly in the northeast bastion near gun #12 where a trail was worn along the outer edge of the parapet. Only one example of tree throw was found, adjacent to the parapet but causing little damage. When surveyed in April 1998, Fort Fisher received a higher mark for setting, despite its location at the intersection of Church and Flank roads. The terrain to the north and northeast was largely intact. On a follow-up visit in May, it was apparent that new construction on private property adjacent to the park had degraded the setting within the fort's northern and eastern fields of fire. Trees can be replaced but the contour of the land cannot be rehabilitated in any historically meaningful way.

FISH HOOK FORTIFICATIONS

Hurried construction of defensive works at the intersection of Peebles and Pegram's farms occurred simultaneously with those at the Left Flank. By late October 1864, Fort Welch and Fort Gregg were completed, stitching the leading edge of Federal fortifications to the landscape. With new ground now secured behind a continuous line of entrenchments, the Union army relaxed its offensive, enabling troops to prepare for the coming winter. Responding to a Confederate buildup in January of 1865, Union engineers dug Battery 27, bolstering defenses in the western segment of their lines. ³⁶¹

Across from Fort Fisher on Flank Road a large NPS sign announces, "Now Leaving Petersburg National Battlefield." Turning right onto Church Road and driving north, the ditch and parapets of Fort Fisher are clearly visible. Across the road, behind a horizontal log barricade, an unmarked swath leads through a stand of pine into ten acres of siege lines, rifle pits and fortifications referred to as the Fish Hook Line. To access this area, one must walk from the parking area at Fort Fisher, and decipher a combination of misleading and inadequate signage. Since its entrance is not posted, the Park Service sends a confusing message to an unfamiliar visitor to this location, suggesting that Fish Hook fortifications are no longer within Petersburg National Battlefield (Figure 3.20). Consequently, these earthworks encapsulated in their overgrown domain, embody one of the most powerful and rewarding experiences within the park.

The trail leading to Battery 27 runs west in a straight line for 550 yards. Tunneling through a stand of tall pines and crowded undergrowth, this passage forms a cathedral-shaped void, rising from the forest floor to the underside of the canopy (Figure 3.21). At its edge, poison ivy and blackberry are prolific and Virginia creeper, cat briar and honeysuckle wind their way up host trunks and over shrubs, framing the walls of this long and narrow avenue. At midday the space remains cool and shaded. By late afternoon, oblique rays of sunlight illuminate the climbers and the understory of dogwood, holly, hickory, sweet gum and tulip poplar. This landscape's link with the past is strengthened by its distance from Church Road and as one venture further in, the din of a modern world is left behind.

Looking south through the edge of the woods, cleared and early-stage succession fields are visible. In one section, young conifers grow in ordered rows. The northern margin of this right-of-way is defined by a continuous line of entrenchments averaging 5 to 6½ feet of relief. These works orient the visitor directly 'behind the lines' of a re-forested space. Then abruptly, 150 yards in from Church Road, the woods halt at an agricultural field currently sown in hay. From behind the parapets an exceptional vista extends across this clearing to its northern forested edge. Within these near-silent woods surviving features resound an historical chord of slashing, defenses and fields of fire. Few locations within the park reflect such an association to the period of significance. The mood here primes a visitor for the experience ahead, where in a few hundred yards one will descend upon Siege Battery 27 and discover more unique attributes of the Fish Hook line (Figure 3.22).

BATTERY 27

Within a dense and tangled copse, infantry breastworks abruptly rise to nearly ten feet forming the salient of Siege Battery 27 (Figure 3.23). The scarp of this formidable gun emplacement courses for 144 yards, forming a three-sided facade. Four earthen traverses buttress the articulated defensive edge, metering positions for eleven artillery pieces and two magazines. Embrasures and gun platforms, apparent during leafless seasons, become more difficult to decipher when under the pervasive cover of poison ivy, briar and honeysuckle. A profusion of over eighty trees growing on the siege battery contributes to its misunderstanding and diminished overall feeling. Tree-of-Heaven, *Ailanthus altissima*, volunteers incongruously tower fifty feet above parapets. Several large native hollies, *Ilex sp.* and various species of fern also inhabit the site. The earthwork is

categorized as, "generally in excellent condition with crisp profile," and assigned the highest marks, along with Fort Welch, for overall condition.³⁶³

It is a well-preserved example of an artillery position constructed late in the war. The battery has a clean profile with well-defined angles. It is rich in detail with four large traverses, all sharply defined, eight positions for large caliber guns, and a probable mortar platform, as well as two magazines constructed behind the parapet in the angles of the traverses. Little damage was noted in the interior, except for a large animal burrowing in the magazine adjacent to gun # 8. 364

Indeed, the features and details of this earthwork are well preserved, yet for the visitor who happens upon Battery 27, the effect is more akin to the discovery of a lost ruin in a tropical jungle. Its orientation to the siege lines, proximity to the trail, (the westernmost gun ramp is actually eclipsed by the trail) and accessible parapets, coax visitors to mount the work and peer into opposing terrain. The region is now heavily forested and, unlike during the Civil War, views are limited.³⁶⁵ As in the Left Flank Fortifications, the aspect of Battery 27 replicates the experience of a defending Union soldier. The effect is heightened here by the exposed flank of this unenclosed salient, where at various positions behind its facade and traverses, one can sense the importance of complimentary fire from curtain walls and adjacent forts. Unfortunately from this location, Fort Fisher seems distant and a visual connection cannot be made to neighboring Fort Welch. The lack of visual connectedness encourages further exploration down the trail, to Fort Welch.

FORT WELCH

This pentagonal redoubt was established at the western frontier of the new Federal estate created after the Battle of Peebles Farm. Fort Welch has weathered the passage of time in this remote location and today is considered the finest surviving earthwork in the western range of the park.³⁶⁶ The fort sits at the intersection of two logging and agricultural roads, in the midst of a maturing, re-established woodland (Figure 3.24). During the war, this high ground tucked into a corner of Pegram's farm looked to the north and east over furrowed fields. The earthwork loomed above a source of two first-order streams flowing south and west, and after considerable slashing; these swales were exposed to create a firing range. Welch's parapets enclosed o.8 acres and rise over 12 feet from it's often water filled moat. The presence of this moat complicates pedestrian access and when coupled with a steeply-angled scarp dressed in gnarly scrub, Fort Welch is nearly impossible to enter. In warmer months, copious stands of Poison ivy grow in a wily habit reaching up over two feet from the ground, fending off visitors at the perimeter. These factors have spared the earthwork from degradations caused by human intervention. David Lowe writes:

Fort Welch is a small redoubt with steep slopes and well defined angles that is filled with interesting survivals—nine gun positions with platforms and ramps, four embrasures with good definition, a magazine, and segments of surviving banquette connection gun platforms ...Little damage to the interior was observed, although animals are burrowing into the parapet in at least four places, primarily in the northwest face. This infestation might easily worsen and begin doing serious damage to the parapet. The terrain in the immediate vicinity has remained largely undisturbed and thus retains high integrity. ³⁶⁷

Inside the fort, a discontinuous canopy allows for a dense undergrowth. Eleven substantial trees grow on the interior, with the majority populating the parapets and ditch.³⁶⁸ Species are predominantly pine. A large caliper, hollow oak and two dead pines stand on the parapet and moat, posing a potential hazard to both visitors and the earthwork. An understanding of the fort's geometry and features is difficult to grasp while standing on the peneplain. Climbing onto the banquette offered little help, but insured a view deeper into the opposing forests, north, west and southwest. A visual reference to Battery 27 was not possible, yet overall the setting of Fort Welch, atop its slight promontory, promotes both a strong feeling of protection from behind its indomitable walls as well as a command over the landscape.

FORT GREGG

Leaving Fort Welch, a road trace runs westward beyond the park trail and another continues northwest; both disappear into the woods. The visitor must turn left onto a trail which follows the curve of the fortifications, yet at this junction there is no distance or directional marker to Fort Gregg, 550 yards to the south. As one rambles down a gentle slope through tall pines and Tulip Poplars, the essence of the Fish Hook experience is finally understood. This sylvan walking circuit is like no other within the park. Recently, the trail has been cleared of saplings and deadfall. Sections of log obstructions have been cut out and set along the wayside, defining a narrow woodland avenue. Marked trees guide the pedestrian visitor over gradual grade changes, although a hiker often refers to fragmented berms, trenches and rifle pits dug by Union soldiers, which form a datum at the western edge of the right-of-way.

Walking deeper into the woods through a low lying bog, a trickle of water is heard in the distance where a newly-built wooden bridge crosses a small stream. On several occasions while journeying out to Fort Gregg, a variety of mushrooms and morels were observed, along with several species of birds and small mammals. In this remote and still precinct, a strong association with the past is felt as each step marks the foot fall of a soldier dispatched to a far outpost to defend vulnerable terrain. The importance of an interconnected line of works is readily understood. Out here, deep in the Fish Hook, the visitor reflects on the distance and orientation of each node of support passed along the way of this historic military landscape.

The irregular signature of Fort Gregg encloses half an acre, forming the terminus of the Fish Hook siegeworks. Gregg's parapet walls rise to a relief of twelve feet from the floor of a mature mixed species forest with filtered light. This isolated redoubt holds the high ground and was designed for six field guns to ward off attack from two hundred degrees of approach (Figure 3.25). Inherent in its plan and unique among siege fortifications in the park is Fort Gregg's dentate, western facade. Articulated with seven facets, this sawtoothed exposure enabled a barrage of *enfiladed* artillery fire. Standing on the parapet crest affords an excellent survey of this earthen arrangement whose profiles survive slightly eroded, and planted in tall pines and poplars. From this vantage point, long views into the firing range are gleaned through the relatively clear understory of a tall-canopy forest beyond. Looking back into the peneplain, this six-sided redoubt is filled with saplings of Black Cherry, *Prunus serotina*, Sweet Gum, *Liquidambar styraciflua*, and Tulip Poplar, *Liriodendron tulipifera*. The ground is covered in duff, with Low Bush Blueberry, *Vaccinnium angustifolium*, Honeysuckle, *Lonicera japonica*, and Blackberry, *Rubus sp.*, competing for available light. Wood Fern, *Polystichum acrostichoides*, grace the shaded recesses of salient and counterscarp. Canopy is represented by tall pines and poplars distributed throughout the earthwork, with over thirty-five specimens exceeding 12" caliper. The absolute isolation of Fort Gregg at the end of the Fish Hook has encouraged animals and relic hunters to appropriate the terrain.

Animal burrowing is a severe problem. Foxes and ground hogs have dug at least seven large burrows and appear to have a system of linked tunnels within the parapet. This could lead eventually to a collapse of the parapet from within. Several eroded areas in the southern face may have resulted from old burrows ...The parapets fronting the west face have experienced past erosion, almost to the level of the gun platforms. A now unused social trail enters the fort at gun # 2. There was evidence of recent relic hunting in at least two locations- between guns #1 and #2 and in the outside of the north face. Although Fort Gregg is farthest removed from a public access point, it has been visited heavily over the years, probably by local children and more recently relic hunters. Logging occurred, perhaps in the 1960's but was not heavy-handed. The redoubt retains a strong sense of place, but its small size tends to magnify the negative effects of damage. ³⁷⁰

Visitors find a threshold into Fort Gregg through its original sally port on the eastern facade, which conveniently appears as a finale to the approach trail. Inside, visibility to the perimeter is good, and surviving features are recognizable. By this juncture of Fish Hook exploration, partially obscured and softened details of gun ramps, platforms and magazines are more readily observed and Fort Gregg soon becomes a familiar entity, comfortable in scale and presence. Except for recent trail maintenance, there is little semblance of civilized

 $CULTURAL\ LANDSCAPE\ REPORT\ FOR\ THE\ FEDERAL\ LEFT\ FLANK\ AND\ FISH\ HOOK\ SIEGEWORKS-PETERSBURG\ NATIONAL\ BATTLEFIELD$ terrain anywhere near Fort Gregg. Situated in remote woodlands, Fort Gregg has no visual connection to other forts and is well beyond earshot of settlement.



TURAL LANDSCAPE REPORT F	OR THE FEDERAL LEFT FL	.ank and Fish Hook S	Siegeworks - Peterse	urg National Batti	LEFIELD	

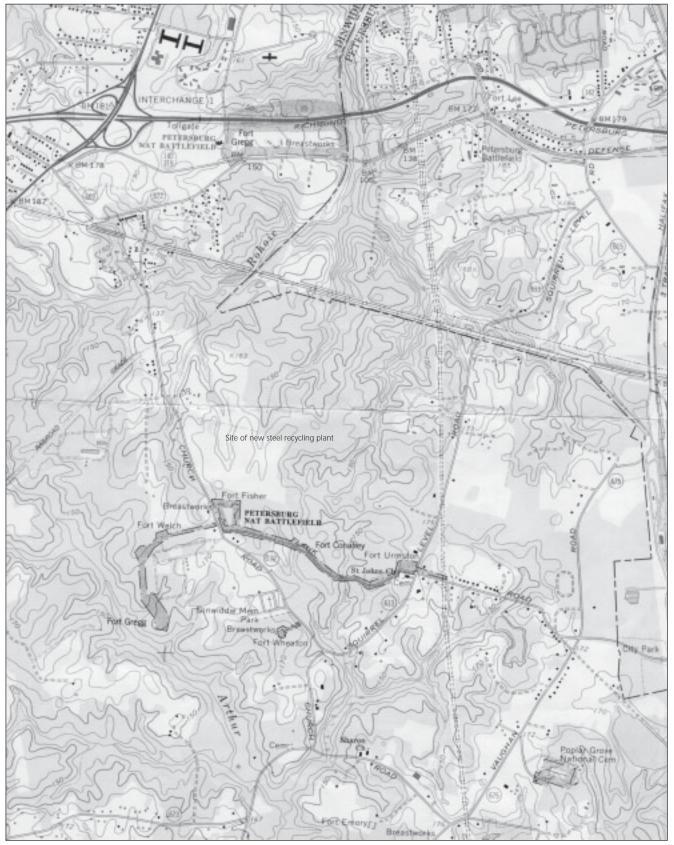


Figure 3.1: Detail of USGS Quadrangle map for Petersburg, Virginia. This map helps to establish the landscape context for the existing conditions of the historic Federal Left Flank and Fish Hook Siegeworks. United States Geological Survey.

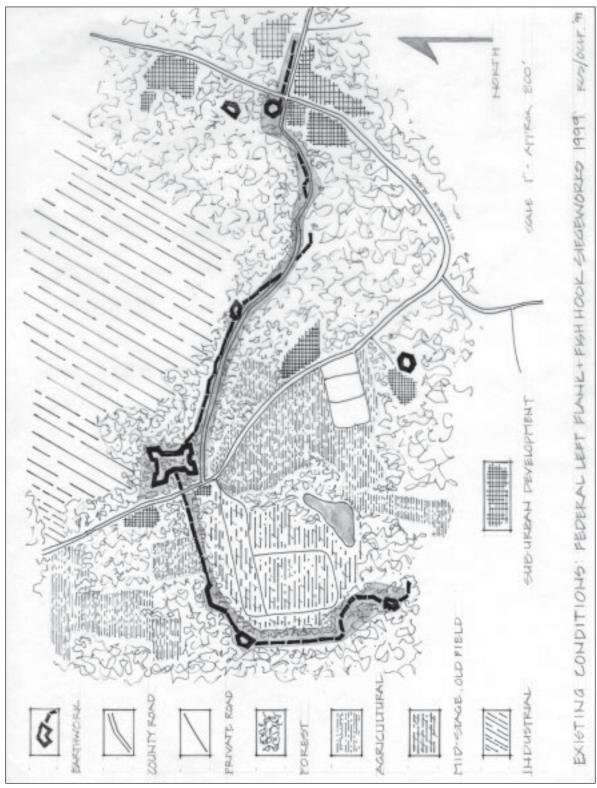


Figure 3.2: Diagram documenting land-use patterns at the Federal Left Flank and Fish Hook Siegeworks, 1998. Graphic by Roger Sherry.



Figure 3.3: This aerial photograph taken from 3000 feet shows the arc which gives the Fish Hook area of the park its popular name. This illustration shows how something as abstract as a property line will result in a tangible pattern on the landscape. Photo by author.



Figure 3.4: Storm induced blow-down of large caliper trees such as this on the parapets of Fort Fisher create a potentially dangerous condition for visitors and work to destroy the physical integrity of the historic earthworks. Photo by author.

Assessment of the Principal Earthworks Federal Fish Hook Line, Petersburg, Virginia Clarity of Damage Overall Integrity Detail + Observed : 12 good FORT WELCH 12 good SIEGE BATTERY 10 good FORT FISHER 9 fair FORT GREGG 8 fair FORT WHEATON 4 poor FORT URMSTON 3 poor FORT CONAHEY

Figure 3.5: Chart excerpted from 'Assessment of the Principal Earthworks -Federal Fish Hook Line, Petersburg, Virginia.' Prepared June 1998 by NPS Cultural Resources GIS, Washington, D.C.



Figure 3.6: This aerial view looks north toward the newly constructed steel recycling plant, now pressing close to the boundary of the Federal Left Flank. Note the arc of the Fish Hook area to the left and foreground. A light dashed line is added to this figure to aid visibility. Photo by the author.



Figure 3.7: This aerial view of Fort Conahey shows its proximity and scale compared to the oversized earthen berm installed by the steel recycling plant. The berm was intended to block the steel plant from view. Fort Conahey and the berm have been outlined with a light grey line for visibility. Photo by the author.

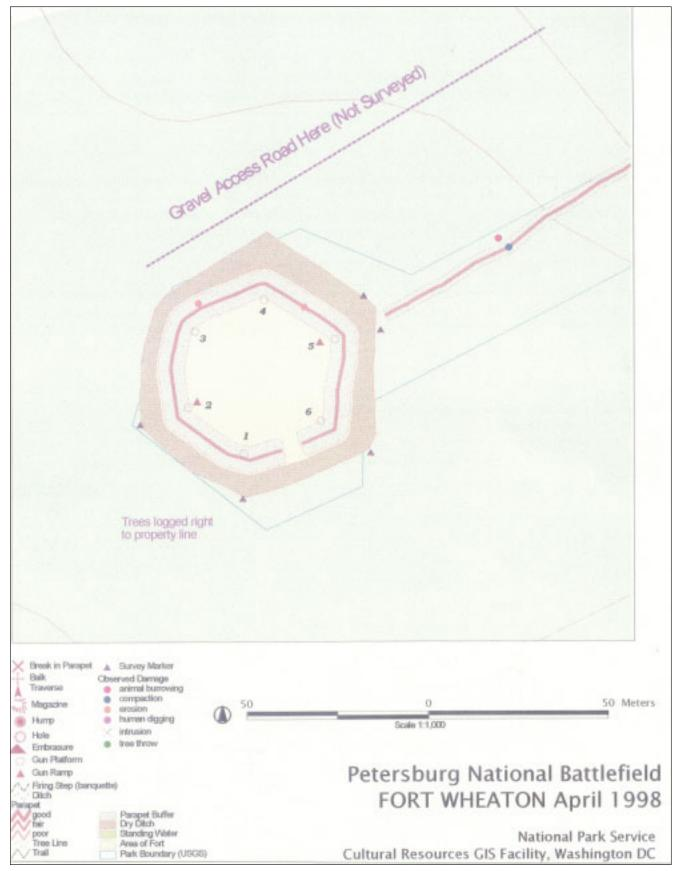


Figure 3.8: Fort Wheaton GIS Survey, WASO Cultural Resources GIS, April, 1998.



Figure 3.9: View of recent residential development situated between Fort Fisher and Fort Wheaton. Additional development such as this can reasonably be anticipated in the future. Photo by the author.

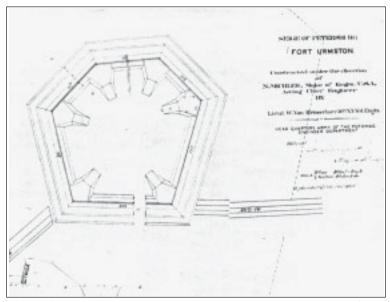


Figure 3.10: U.S. Army Engineers drawing of Fort Urmston, 1865. Petersburg NB archives.

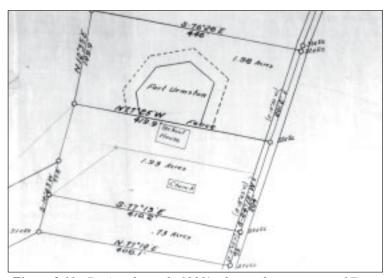


Figure 3.11: During the early 1930's, the southern parapet of Fort Urmston was leveled to provide a level setting for a school house associated with the St. John's Catholic Church. Petersburg NB archives.

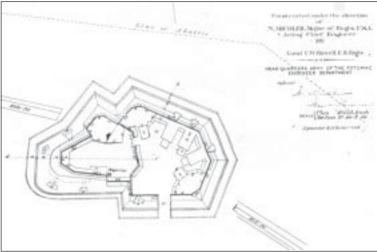


Figure 3.12: U.S. Army Engineers plan of Fort Conahey, 1865. Petersburg NB archives.




Figure 3.13: This drawing by Alfred Waud, made in 1864, shows Fort Conahey's casemated design, upper level and interior traverse, all constructed of heavy timber. Taking notice of the great quantity of timber used in the construction of this fort, it is easy to see how valuable these materials would have been to local residents during the austere years following the war. The salvage of these timbers, of course, led to the fort's deterioration. Library of Congress.



Figure 3.14: This photograph shows the upper section of the Chaparral Steel Recycling Plant, from a vantage point within the interior of Fort Conahey. As is apparent in this view, the facility looms high above the new earthen berm intended to screen the view. Photo by the author.



Figure 3.15: Oblique aerial photograph of Fort Fisher from the north, looking south. This view establishes a context for Fort Fisher's current setting, amidst blocks of woodland, bordered by Flank Road to the south and Church Road to the west. The cleared land of the steel recycling plant is seen in the foreground to the left. A light grey line has been added to this graphic to aid in visibility of the fort. Photo by the author.

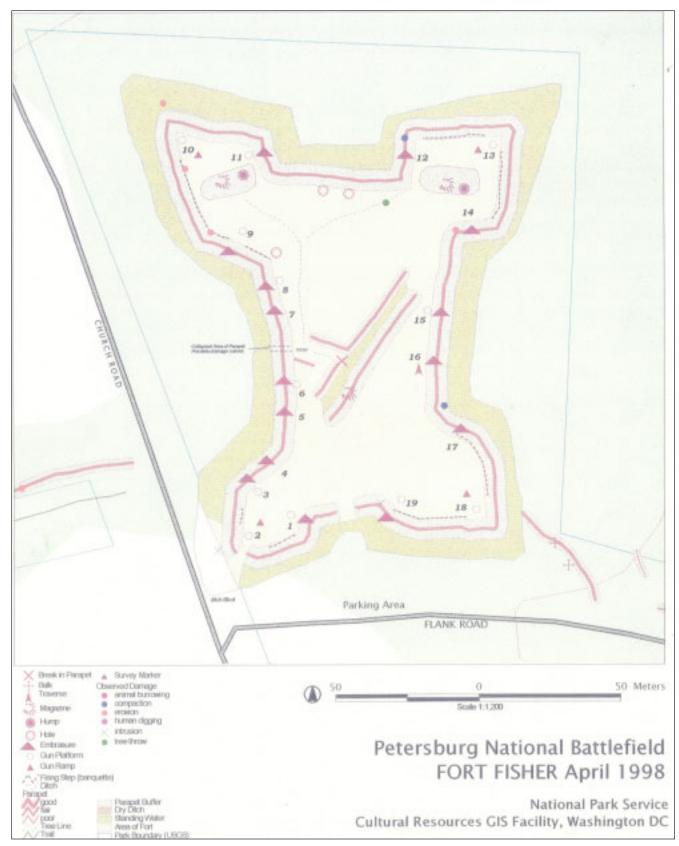


Figure 3.16: Fort Fisher GIS Survey, WASO Cultural Resources GIS, April, 1998.



Figure 3.17: The interpretive wayside at Fort Fisher welcomes visitors arriving from Flank Road. Recently, tall pines have blown down onto parapets and across ditches. Photo by the author.



Figure 3.18: This view of Fort Fisher's southwest bastion shows the original ditch filled with soil to create a ramp for park maintenace vehicles. Photo by the author.



Figure 3.19: This view looks east into the standing water of Fort Fisher's southern ditch where a pine tree has recently been up rooted by strong winds. Flank Road is seen to the right. Photo by the author.



Figure 3.20: This sign is located at the western terminus of Flank Road at its intersection with Church Road. The sign is a bit misleading in that it disregards the NPS land holdings comprising, Battery #27, Fort Welch, Fort Gregg (US) and Fort Wheaton further to the west. These westernmost sites must be visited on foot. Photo by the author.



Figure 3.21: This aerial view of the Fish Hook access trail shows the thin strip of trees between cultivated and fallow farm fields, that form an arched void above the trail. Photo by the author.



Figure 3.22: This photograph shows the open fields north of the rifle pits parallel to the Fish Hook trail. These remote earthworks offer a more secluded and contemplative experience than the earthworks along Flank Road. Photo by the author.

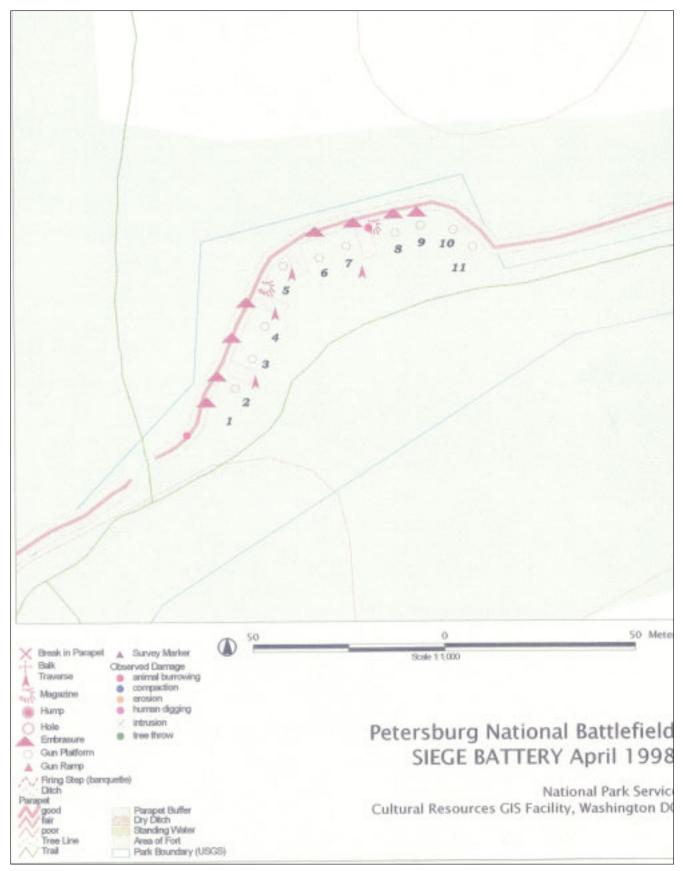


Figure 3.23: Battery #27 GIS Survey, WASO Cultural Resources GIS, April, 1998.

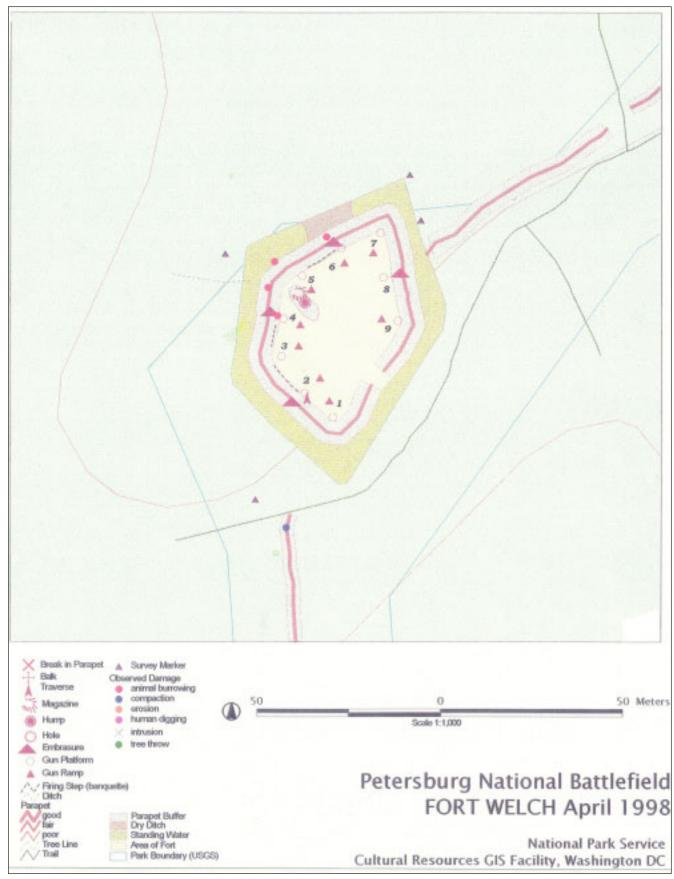


Figure 3.24: Fort Welch GIS Survey, WASO Cultural Resources GIS, April, 1998.

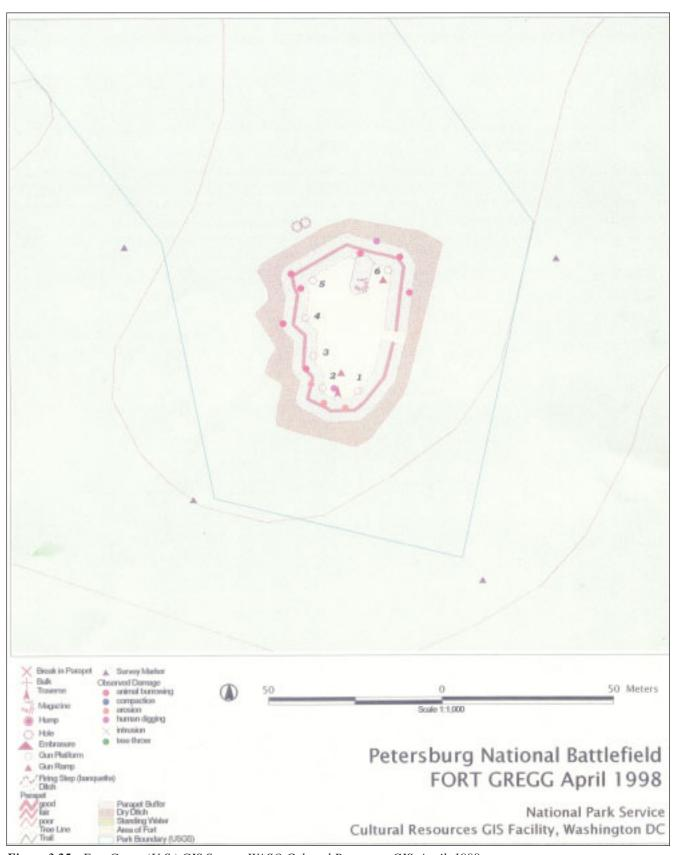


Figure 3.25: Fort Gregg (U.S.) GIS Survey, WASO Cultural Resources GIS, April, 1998.

SIGNIFICANCE AND INTEGRITY

In justifying the original creation of Petersburg National Military Park, a 1926 House of Representatives report recognized the significance of military operations at Petersburg to the American Civil War, writing:

Manassas was, in the largest sense, the beginning of the [land] war; Gettysburg was the high tide of hostilities on both sides, but Petersburg was the final field where the fratricidal struggle was fought to a finish. ³⁷¹

CURRENT NATIONAL REGISTER STATUS

As a result of the National Historic Preservation Act of 1966, Petersburg National Battlefield was administratively listed on the National Register of Historic Places, yet an official nomination form was never completed. Over thirty years later, National Register documentation for the site has been in progress, but remains a draft.

The draft National Register nomination of Petersburg National Battlefield documents the site having significance under National Register Criterion A- properties associated with events that have made a significant contribution to the broad patterns of American history. Petersburg National Battlefield is significant for its association with the American Civil War, specifically in the area of Military History. The 1864-1865 siege of Petersburg is the longest unbroken campaign against a single American city in the history of the United States. As a national military park established by Congress in 1926, Petersburg National Military Park [Battlefield] was established, "to commemorate the campaign and siege and defense of Petersburg, Virginia in 1864 and 1865."

In addition to Petersburg National Battlefield having significance under Criterion A, the Federal Left Flank and Fish Hook Siegeworks are considered eligible for the National Register under Criterion B- for association with individuals whose activities are significant within a local, state or national historic context. Of the many individuals associated with the Federal Left Flank, of particular significance is Union General Meade, Commander of the Army of the Potomac, who made his headquarters at the Pebbles' farm homestead.

The draft National Register nomination also identifies the Federal Left Flank and Fish Hook Siegeworks significant in part for the survival of, "the extensive network of earthworks constructed during the siege." ³⁷² These surviving earthworks are eligible for the National Register under Criterion C- for their embodiment of distinctive characteristics of a type, period, or method of construction, or that represent the work of a master, or that possess high artistic values, or that represent a significant and distinguished entity whose components may lack individual distinction. The Federal Left Flank and Fish Hook Siegeworks earthen fortifications are significant in the area of Engineering, specifically the subfield of Military Engineering. Trench or position warfare technologically advanced during the final year of the American Civil War. It is frequently cited as a precursor to the tactics of 1914-1918, employed during the First World War in Europe. Engineering and technology played a pivotal role in the siege 'before Petersburg' in 1864-1865. This came about due to the recent development of rifled ordnance, which rendered masonry fortifications obsolete, and General Grant's tactical use of the steam railroad to rapidly deploy soldiers and material to critical areas along the front lines. In addition, the United States Signal Corps adapted nascent electronic communication technology to warfare, with strategic use of the telegraph.

The design of the Federal Left Flank and Fish Hook Siegeworks evolved from French precedents modified in response to emerging technology. According to military historian Jay Luvaas, the American Civil War was, "...in short, a total war, the first great war fought with the tools and weapons of the Industrial Revolution." Federal Left Flank and Fish Hook Siegeworks were constructed late in the war by accomplished military specialists, and

survive as exemplars of military engineering. As such, these structures are significant under Criterion C, in their embodiment of distinctive characteristics and master craftsmanship.

The Federal Left Flank and Fish Hook Siegeworks are also eligible for National Register listing under Criterion D- for their ability to yield information important in prehistory or history. As ruins, these earthworks hold in their soil the fabric of warfare and military camp life, which in the future may lead to a greater understanding of the Siege of Petersburg.

EVALUATING THE MILITARY SIGNIFICANCE OF THE FEDERAL LEFT FLANK AND FISH HOOK SIEGEWORKS

In 1966, one hundred years after the siege, the National Park Service sought to divest much of its Federal Left Flank and Fish Hook Siegeworks landholdings to local municipalities. Ironically, this was the same year that saw passage of the National Historic Preservation Act. In an appeal against the proposed divestiture, former Chief Historian of the National Park Service, Edwin C. Bearss made the following argument on behalf of retaining the property:

...Except for the attack of July 30 at the Crater, all Union movements aimed at compelling the Army of Northern Virginia to abandon Petersburg from June 18, 1864 were directed against the Confederate right. The loss of Flank and Defense Roads will defeat the purpose of acquiring the area of Five Forks because we will have given up vital ground in telling the story of ten months of Union effort to turn Lee's right.³⁷⁴

The significance of these earthworks located southwest of Petersburg, are attributed to their physical embodiment of Union strategy during the siege. There is also significance in the greater landscape that these fortifications occupy- the site of the Battle of Peebles Farm, which preceded their construction.

THE BATTLE OF PEEBLES FARM

Throughout the spring of 1864, General U.S. Grant waged a costly and unsuccessful campaign aimed at taking the Confederate capital of Richmond, Virginia. Severely criticized for squandering soldier's lives, he realized the futility of his tactics and adopted a new strategy. By focusing attention on capturing Petersburg, a major railroad hub thirty miles to the south, he planned to cripple Richmond by cutting its source of supply. By mid June, Grant's Army of the Potomac crossed the James River and massed 130,000 strong, at the eastern margins of Petersburg. The city sat with its back to the Appomattox River entrenched behind ten miles of earthen defenses dug two years earlier by Confederate engineers and slaves. Confederate forces were outnumbered by almost ten to one. The ensuing Battle of Petersburg raged on for four days. Unable to break the southerner's defenses and resolve, Grant resigned his forces to a stalemate. He commented, "I am perfectly satisfied that all has been done that could be done ...Now we will rest the men and use the spade for their protection until a new vein can be struck." Both sides dug in deeper initiating a siege that would endure for 9½ months.

During the summer months Grant launched an offensive pushing southwestward- encircling Petersburg with intentions of ultimately turning the right flank of his adversary, General Robert E. Lee. Each successful move added more land to Federal control and severed another railroad leading to the city. By late September the remaining rail link was within the Union's grasp. On September 30, Union General Warren's Fifth Corps, marching under orders to capture the South Side Railroad, were met by stout Confederate opposition entrenched just west of Squirrel Level Road. Fighting began when Union troops mounted a fearless attack on Fort Archer, a Confederate redoubt situated amidst the fields of Peebles Farm. General Warren described the scene to a New York Herald correspondent, "a more magnificent charge was never made by any troops in any war." The Battle of Peebles Farm continued for three days resulting in over 1300 Confederate casualties and more than 2600 for the Federals.

Although the Union effort failed to capture the South Side Railroad, the outcome of the battle resulted in extending their siege lines west for three miles, effectively placing further strain on Confederate resources. On this newly-gained land, Union forces constructed Forts Urmston, Conahey, Fisher, Battery 27, as well as Forts Welch and Gregg. Confederate Fort Archer was modified and renamed Union Fort Wheaton. General George Gordon Meade quickly established his sixth Corps Headquarters at the Peebles house site, accompanied by the tallest signal tower of the siege built by Federal engineers. Within five weeks, the engineers and troops extended the U.S. Military Railroad to supply this westernmost camp with a terminal named Patrick Station. This railroad, for the first time in military history, carried troops and supplies to, from and between the front lines of battle. The railroad also brought dignitaries and statesmen to this remote region to observe fortifications which were then considered exemplars of military earthwork engineering. Included among these visitors was President Abraham Lincoln and Secretary of War, Edwin Stanton. During the final days of the siege, Fort Fisher, Battery 27 and Fort Welch would become a pivotal staging ground for assembling troops in the final Union assault on Petersburg's defensive lines. On April 2, 1865 this frenzied charge, referred to as the "breakthrough" was signaled by a canon fired from Fort Fisher, the largest earthen fortification dug during the siege.

CIVIL WAR SITES ADVISORY COMMISSION ASSESSMENT

According to the Civil War Sites Advisory Commission's *Report on the Nation's Civil War Battlefields*, *Technical Volume II: Battle Summaries*, there were approximately 10,500 armed conflicts occurring during the Civil war ranging from major battles to minor skirmishes. Out of these thousands, only 384 conflicts were identified by the commission's scholars as principal battles. As part of their work, the commission has classified the 384 principal battles of the Civil War into four categories based on an evaluation of their historical significance. Class A and B battlefields represent the principal strategic operations of the war. Class C and D Battlefield usually represent operations with limited tactical objective of enforcement and occupation. As part of this effort, the commission has identified the Battle of Peebles Farm as a <u>Class B</u> battlefield for its direct and decisive influence on the Petersburg-Richmond Campaign of June 1864-March 1865. This evaluation rank the significance of the Battle of Peebles Farm as within the top two percent of the approximate 10,500 armed conflicts of the American Civil War and within the top forty percent of the 384 principal battles. ³⁷⁷

Perhaps more germane to the many of the surviving earthen fortifications, which are the focus of this Cultural Landscape Report (CLR), the commission has ranked the final Union assault on Petersburg, or "Breakthrough" of April 2, 1865 as a Class A battlefield for having a decisive influence on the Appomattox Campaign of March-April 1865, and for having a direct impact on the course of the war. In relative terms of historical significance, the commission's evaluation places the Union Breakthrough at Petersburg in the company of battlefields such as Gettysburg and First and Second Manassas. The earthen fortifications addressed as the subject matter of this report, specifically Fort(s) Urmston, Conahey, Fisher, Battery 27, Welch and Gregg all shared a role in support of that decisive final Union assault, and may attribute much of their individual significance to an association with this pivotal event in American history.

INTEGRITY

Integrity is the ability of a property to convey its historical identity during a particular period in history or its period of significance. The National Register identifies seven aspects of integrity for historic properties. These are: *location, design, setting, materials, workmanship, feeling and association*. To retain integrity a property needs to possess several or most of these qualities to convey the sense of a particular time and place. The Federal Left Flank and Fish Hook Siegeworks retain integrity of location, design, setting, materials and association since the surviving earthen fortifications remain and continue to recall the image of a war-time landscape.

Mentioned throughout the CLR, the Federal Left Flank and Fish Hook earthworks were designed and built as temporary structures. Subject to natural processes, the timeworn effects of erosion and human interventions has altered the physical appearance of these historic structures resulting in ruins. In relating the evocative power of ruins, J.B. Jackson reminds us that, "A monument can be nothing more than a rough stone, a fragment of a ruined wall ...a tree, or a cross. Its sanctity is not a matter of beauty or of use or of age; it is venerated not as a work of art or as an antique, but as an echo from the remote past suddenly become present and actual." ³⁷⁸ While perhaps diminished due to deterioration, design integrity is retained in the outline and relief of the earthen parapets and ditches, and the working surfaces of the historic fortifications.

The setting is partially threatened by encroaching suburbanization and industrialization within several areas, yet the western region of the Fish Hook retains its historic character and physical features. The earthen fortifications of the Federal Left Flank and Fish Hook Siegeworks remain intact since the Union army's campaign towards Richmond and siege of Petersburg in 1864-1865. Therefore, the quality of association with the siege has been retained. However, due to continual erosion, vegetation growth on the earthworks structures and the absence of supporting structures and features the quality of workmanship at the site retains little integrity.

In addition to the National Register evaluation of integrity, the Civil War Site Advisory Commission has assessed the integrity and ranked the preservation priority of 384 principal battlefields of the American Civil War. The commission has identified Petersburg's Breakthrough Battlefield (VAo89), historically associated with the Federal Left Flank and Fish Hook Siegeworks, as a Priority I Battlefield having critical needs for coordinated nationwide action by the year 2000. By placing Petersburg's Breakthrough Battlefield in a Priority I category, the commission found the integrity of the battlefield to be in good to fair condition and having moderate to high threats with less than twenty percent of the core area protected.

The Commission regards the battlefield of Peebles Farm (VAo74), as a Priority II Battlefield, for having opportunities for comprehensive preservation. This is especially true recognizing the overlap between the Peebles Farm and Breakthrough battlefield(s)- recalling that on Peebles Farm, the Left Flank and Fish Hook fortifications were built. The commission's evaluation of Peebles Farm battlefield's integrity is "good to fair," having low threats with less than twenty percent of the core battlefield area protected. However, considering the recent development of the industrial complex to the north, joined with accelerated suburban development and a proposed highway bypass though the heart of the site, subsequent evaluations by the Commission may identify the Peebles Farm battlefield as among the most threatened in the nation.

FIGURES - SIGNIFICANCE

LTURAL LANDSCAPE REPORT FOR	THE FEDERAL LEFT FLANK	AND FISH HOOK SIEGE	WORKS - PETERSBURG	NATIONAL BATTLEFIEL	.D




Figure 4.1: Union wagon train entering Petersburg - 2 April 1865. Edwin J. Meeker. For its role in the Union 'Breakthrough' on April 2nd, the Federal Left Flank and Fish Hook Siegeworks are closely associated with what the Civil War Sites Advisory Commission considers a 'Class A' battle, owing to the decisive influence on both the Appomattox Campaign, and to the course of the war.

LANDSCAPE TREATMENT

Preservation of the surviving earthen fortifications was established as a primary objective of Petersburg National Military Park in 1926 with the passage of its enabling legislation:

Be it enacted by the Senate and House of Representatives of the United States of America in Congress assembled, that in order to commemorate the campaign and siege and defense of Petersburg, Virginia, in 1864 and 1865 and to preserve for historical purposes the breastworks, earthworks, walls and other defenses or shelters used by the armies therein the battle fields at Petersburg, in the State of Virginia, are hereby declared a national military park ³⁷⁹

Originally administered under the Department of War, Petersburg National Military Park was transferred to the National Park Service in 1933, during the first months of Franklin Roosevelt's presidency. Since the transfer, the agency in 1937 developed its first formal policies regarding the treatment of historic sites and structures, responding to the passage of the Historic Sites Act of 1935. These policies embraced then current international historic preservation principles and included the remarkable qualitative statement, "Better preserve than repair, better repair than restore, better restore than (re)construct. ³⁸⁰ Since the 1930s, National Park Service policies have been continually refined through passage of subsequent law and public policy. These policies are intended to provide the philosophical basis for the National Park Service's long standing traditions in the stewardship of cultural property. Since the creation of the park in 1926, there have been no changes to policy or approach that would contradict the primary goal of preserving the physical forms of the historical earthworks.

The purpose of this historic landscape preservation project is consistent with the enabling legislation and current management policies of the National Park Service (NPS), and has been included in the original project agreement which has led to the preparation of this Cultural Landscape Report:

...protect and preserve selected Civil War earthen forts and breastworks related to the Siege of Petersburg. This will be accomplished by completing a thorough survey of the project earthworks, identifying the major threats to the resource, developing a preferred alternative for a long-term management of the earthworks system, developing a treatment plan that outlines an approach to vegetation management and visitor access and implementing the treatment plan to ensure long-term resource preservation. ³⁸¹

The previous sections of this Cultural Landscape Report (CLR) have addressed the historic development and existing conditions of the Federal Left Flank and Fish Hook siegeworks. The following section identifies major threats to the earthen fortifications at Petersburg National Battlefield and documents the process through which a preferred treatment plan alternative has been developed for their site specific treatment. These recommendations are targeted specifically at the earthworks in the study area, and should not be made to serve as a general guide for the treatment of earthworks elsewhere.

THREATS TO EARTHWORKS PRESERVATION

The preservation of historic battlefields requires a broad approach taking into account both preservation of physical remnants of military engagement as well as the historic character of the property. Southwest of Petersburg, the historic character of NPS properties is being threatened by encroaching suburban and industrial development. The recent developments are compromising the character of what has, until recently, been a stable rural setting. The resolution of these off-site issues is beyond the scope of this project. The treatment recommendations will focus on treats within the park boundaries relating to the preservation of physical landforms at the Federal Left-Flank and Fish Hook siegeworks.

MASS WASTING

Mass wasting is a term used by physical geologists to describe gravitational effects on landform. The steep embankments of the Federal Left Flank and Fish Hook seigeworks are at risk of either slow mass-wasting processes or rapid mass-wasting events depending on their soil composition. Each soil type and composition has a slightly higher or lower angle of repose- the angle at which soils are stable given their physical properties. Stony and sandy soils will naturally have a steeper angle of repose than soils composed of fine clays. The natural processes of soil erosion and mass-wasting will eventually soften the earthworks' profiles and reduce the steep slopes of earthen parapets to gentle undulations. The intention of this project is to provide recommendations which will minimize the effects of this process.

Slow mass-wasting processes are typified by slump, earth flow and creep. Slump is the intermittent movement, or slipping, of a mass of earth or rock along a curved plane. A slump is most likely to occur after a heavy rain, on a steep slope with deep, clay-rich soils. Earth flows are more fluid, shallower, and smaller than slumps. Creep is the slowest and least noticeable, but most widespread of the slow mass-wasting processes. Creep involves an entire slope, and is characterized by very slow movement of soil or rock material over a period of several years. Slow mass-wasting processes occur from the relationship between soil physics and gravity - they are processes at work independent of vegetative cover.

Rapid mass-wasting is an event rather than a process. It is perceptible movement. Avalanches and landslides create rapid mass-wasting. These events are shorter in duration, more destructive, and occur on relatively steep slopes. Wind-throw of large trees figures in the equation of mass wasting on engineered earthworks. Disturbed and unvegetated soil is often subject to the more prosaic processes of sheet and rill type soil erosion.

SOIL EROSION

Recent studies of Civil War earthworks have generated a healthy discussion pertaining to optimal vegetation for erosion control on earthworks.³⁸² Current literature generally cites the superiority of forest cover for erosion control. Forest cover has indeed been found effective in preserving many Civil War fortifications, although *succession* to woodland has traditionally been used as the default treatment. However, there are also successful case studies where earthworks have been more actively managed utilizing mixed herbaceous cover.

The science of predicting soil erosion helps make the case that either woodland or herbaceous cover may serve effectively in controlling erosion. In the United States, the origins of soil erosion forecasting began in 1929 when Congress funded nationwide soil erosion research. This research effort was focused on the compilation of a large database to be used in concert with the Universal Soil Loss Equation (USLE) under development by soil conservation pioneer Walter H. Wischmeier. The USLE, and its offspring, have since become the basis of a technique for numerically evaluating effects of climate, soil properties, topography, agricultural and conservation practices, and other variables that affect the rate of soil erosion, and its effects on natural resources. The USLE database is made up of the results of the empirical analysis of more than 11,000 plot-years of research data from forty-seven locations in twenty-four states. The USLE and USLE database remains the predictive tool employed by the Natural Resource Conservation Service, formerly the Soil Conservation Service. The equation for predicting soil loss due to erosion for both the USLE and R (revised) USLE is:

 $A=R \times K \times LS \times C \times P$

Where:

A = estimated average annual soil loss in tons/ acre caused by sheet and rill erosion.

R = rainfall erosivity factor

K = the soil erodibility factor.

LS = the slope length and steepness factor.

C = the cover and management factor.

P = the support practice factor.

Arriving at the factors to be entered into the equation are themselves made up of a number of variables. As an exercise, equalizing all variables in the equation other than the "C" vegetative cover and management factor will help to isolate the quantifiable benefits of one cover type versus another. Comparison of "C" factors in use by soil scientists will permit some generalizations regarding the potential for erosion in land under forest cover to land under grass cover (see appendix). The greater the numerical value of the factor directly correlates to greater risk of erosion.

USLE "C" Factor Ranges

Cover Type	"C" Factor Range
Forested or wooded land	.0090001
Grassland	.0011005

It can be implied based on the range of values for the USLE "C" factor that, all other factors being equal, it is possible for a vigorous stand of grasses to do an equal or better job of preventing erosion than a poor stand of trees or woody vegetation. Conversely, a stand of healthy woodland will out perform a weak population of grasses and forbs. The success of a vegetative cover recommendation for erosion control and earthwork preservation is therefore dependent upon a careful assessment of site-specific conditions.

Both grass and tree cover, if thriving and well-managed, have the potential to yield erosion predictions of less than one ton/acre/year. A common rule-of-thumb employed in visualizing soil loss in tons/acre/year requires one to imagine one ton of soil, spread out over an acre of ground, and realize that this thin layer would be measured in thousandths of an inch, the thickness of a piece of notebook paper. In such a stable condition, erosion may be measured in inches, over one thousand years! However, this does not preclude the fact that an earthwork might undergo deformation and change through mass-wasting as well as other biological and physical disturbances.

Where USLE "C" factors for different vegetative cover types are close in value, and where both factors in application yield soil loss predictions of less than one ton per acre per year, the usefulness of cover type as a predictor of soil loss becomes statistically insignificant. Whatever distinction there is between grass and trees for erosion control are not helpful when they both have the potential to be equivalent and valid options. Evaluating the broad choice between grass cover and woody vegetation may be better assessed against other management objectives.

HAZARD TREES

The greatest potential benefit for earthworks preservation at Petersburg National Battlefield is to minimize the physical disturbances. Major and minor disturbances are the agents that destabilize earthworks, subjecting exposed soil to the effects of water and wind.

Recent discussions involving effective earthworks management have focused on the benefits of forest canopy at Petersburg, evaluating the ability of forest canopy to dissipate the erosive energy of rainfall against the risks that large trees pose to landforms. Frequent local storm events have demonstrated that the mature forest covering the earthworks has entered into a disturbance phase of its life cycle, raising concerns that the stability of the earthworks is now threatened.

The hazards posed by mature trees are a concern to the preservation of surviving earthworks as well as public safety. These trees, with sail-like canopies and structural defects due to old age, topple during storm events causing the upheaval of soil- which is the primary component of the historic resource. Falling limbs and massive trunks further impact the landforms. These well-known risks are routinely considered in the design and management of engineered landforms such as high-hazard earthen dams and solid-waste landfills, where the growth of trees is discouraged.

The NPS has reached a consensus regarding the size of trees permitted to grow on, or within striking distance of, an earthen parapet. National Park Service discussions presently use twelve inches at breast height as a rule-of-thumb to judge trees which meet the lower threshold of risk to the historic landform. ³⁸³ The rationale behind this understanding may be supplemented with the knowledge that canopy heights greater than thirty-three feet are of inconsequential value for erosion control as rain drops accelerate to terminal velocity within that distance. ³⁸⁴ Furthermore, younger forests are also more efficient producers of biomass, leaf and litter, which comprises protective forest duff. The inherent risks of large, mature trees outweigh the benefits.

PEDESTRIAN TRAFFIC AND MAINTENANCE EQUIPMENT

Pedestrian traffic over earthworks poses a cumulative threat to the historic resource. The earthen parapets are often used as vantage points to gain a better view of the surrounding landscape. In addition to pedestrian traffic, aggressive plant species such as poison ivy, cat briar and honeysuckle create a dense cover obscuring the legibility of features and encouraging the public to bushwhack over parapets and through ditches and details. Typically less vegetated, the dry soils at the top of earthen berms present the clearest, most logical route for a visitor to follow through a wooded site. Pedestrian traffic is by no means eliminated where earthworks are managed in exposed sites under grass cover. Even in the presence of signs and personnel directing visitors to do otherwise, curiosity will tempt visitors to the top of the parapet. On a non-forested site, visitor pedestrian traffic is supplemented by park personnel and equipment required to maintain grass cover. Physical disturbance due to maintenance activities may be minimized by mowing with specialized slope or boom mowing equipment and limiting cuts to once or twice per growing season. Allowing tall grass to grow on the parapets helps to dissipate the erosive energy in rainfall and further discourages pedestrian traffic by making it awkward and uncomfortable.

VANDALISM AND RELIC HUNTING

Petersburg and other Civil War sites are often targets of vandals and relic-hunters using metal detectors to illegally locate and unearth artifacts. This activity is usually done at night in remote park areas with dense

vegetative cover. Assessments of the Left Flank and Fish Hook siegeworks have documented several instances of damage from relic hunters who excavate earthworks and then flee with their plunder. Relic hunting is a longstanding practice on these lands that began in 1865, when local citizens salvaged remnants of the ninemonth siege in an attempt to rebuild their lives. Today, people are still drawn to these sites, hoping to find sometime as small as a shell fragment or brass button. Instead, what they are most likely to find is one or more of the thousands of metal slugs scattered over the earthworks by the NPS in the 1970s, intended to discourage the practice. ³⁸⁵ Relic hunters, who work under cover of darkness are aware that their practice is illegal, yet when apprehended often offer the weak excuse that, "they didn't know they were in a national park," confessing to a lesser charge of trespassing on vacant private land. The negative perceptions created by neglected, historic earthworks under woodland cover have posed an ongoing public relations and law enforcement challenge to the NPS.

ANIMAL DAMAGE

Evidence of fox holes and ground hog dens are found throughout the Left Flank and Fish Hook siegeworks and are particularly prevalent in sites with dense cover. These small mammal habitats reflect healthy site ecology, yet unfortunately, subterranean excavations can disrupt the integrity of surviving historic landforms and features. It is suggested that an animal management policy be instituted to relocate species from sensitive historic sites.

REACHING CONSENSUS ON VEGETATION MANAGEMENT

The "Choosing by Advantages" (CBA) process is used extensively by government agencies and the private sector to evaluate various interventions and projected outcomes by identifying and comparing the relative advantages of each according to a set of criteria. It has been adopted by the National Park Service as a tool for making rational decisions. A meeting held in Philadelphia on II June 1988 applied the CBA process to developing a vegetation management approach for Petersburg National Battlefield's Left-Flank and Fish Hook siegeworks. The process involved the establishment of six factors essential to the purpose of the park, and weighed alternatives by comparing the utility of four different vegetative treatments in fulfilling management objectives. The four vegetation alternatives identified during this exercise were:

Recognizing the subjectivity inherent in selecting factors and assigning relative value, a multi-disciplinary group of NPS professionals was assigned the task. This group included Petersburg National Battlefield management and staff as well as an interpretive specialist and natural and cultural resource professionals from NPS central offices.³⁸⁷

These factors were listed as: Preservation of the Landform, Interpretive Value, Visitor Safety, Access, Maintainability, and Effect on Other Resources. Numerical values were assigned each factor with Preservation of the Landform serving as the "anchor" factor after being assigned the maximum 1000 point value (Table 5.5 Chart: CBA Factors and Values).

Table 5.1: Choosing by Advantages - Vegetative Treatment Alternatives: Left Flank and Fish Hook Earthworks

- 1. No Action n/a
- 2. Manage forest to eliminate trees exceeding 12" DBH risk threshold

Selective removal of trees greater than 12" diameter at breast height, promoting vigorous growth of young trees and shrubs (*Johnson*).

3. Removal of all trees/ Revegetate with grasses

Removal of all woody vegetation and hydro-seed with a non-native turf-type grass for fast and effective erosion control. Native plants to be encouraged to colonize after initial treatment.

4. Manage Individual Hazard Trees

Identify individual trees posing a hazard to the historic earthworks and prescribe action accordingly. This may involve pruning to reduce canopy size, weak limbs, or complete removal of the tree depending on evaluation (*Johnson*).

Table 5.2: CBA Factors	and Values	
Factor	Max.	Rationale
	Value	
Preservation of	1000	Assigning a percentage of this maximum point value to a
Landform		vegetative treatment serves as a relative assessment of
		ability to preserve the physical earthen landforms. Enabling
		legislation cites primary purpose of park to "preserve for
		historical purposes the breastworks, earthworks,
		walls"etc.
Interpretive Value	900	Assigning a percentage of this maximum point value to a
		vegetative treatment alternative serves as a relative
		assessment of its ability to further a visitor's understanding
		of historical events, personalities or concepts. NPS Organic
		Act itself encourages a management approach striking a
		balance between the competing purposes of preservation and
		public "enjoyment."
Visitor Safety	600	Assigning a percentage of this maximum point value to a
		vegetative treatment alternative serves as a relative
		assessment of ability to minimize hazards to visitors caused
		by falling limbs, awkward footing, etc.
Access	800	Assigning a percentage of this maximum point value to a
		vegetative treatment serves as a relative assessment of
		ability to afford physical and/or visual access to the historic
		resources.
Maintainability/	850	Assigning a percentage of this maximum point value to a
cost effectiveness		vegetative treatment alternative serves as a relative
		assessment of potential effectiveness from a budgetary and
		park operations perspective.
Effect on other	800	Assigning a percentage of this maximum point value to a
resources		vegetative treatment alternative serves as a relative
		assessment of effects on other natural and cultural park
		resources, including archaeology and endangered plant and
		animal species.

SUMMARY OF CBA ALTERNATIVES

ALTERNATIVE 1: NO ACTION

This alternative maintains the existing condition of the earthworks under forest cover. Erosion protection under this alternative comes from forest canopy and leaf litter. The threat of wind-thrown trees remains. This alternative was assigned inferior values for *Preservation of Landform* and for the three factors relating to public visitation. Values assigned this alternative for *Maintainability/Cost* and *Effect on Other Resources* were superior to other options.

ALTERNATIVE 2: REMOVE TREES > 12" DBH

A large percentage of trees on site are greater than 12" dbh. This treatment alternative suggests the removal of trees greater than 12" dbh to encourage forest understory growth by allowing additional sunlight to reach the forest floor. To recover, the understory would require one to two growing seasons. During this time unprotected soil would be subject to sheet and rill erosion. This treatment was assigned lower values against all factors than the *No Action* alternative.

ALTERNATIVE 3: REMOVAL OF ALL TREES, RE-VEGETATE WITH GRASSES

The forest cover over earthworks in the Federal Left Flank area tend to be even-aged and generally greater than 12" DBH, this treatment would remove the threat of wind throw and at the same time provide for an immediate substitute cover of grasses. This alternative was assigned the highest values among the four choices for the factor, Preservation of Landform and the lowest values of the four for its potential Effect on Other Resources. Regarding the factors, Interpretive Value, Visitor Safety, and Access, (all three relating to public visitation) this alternative was assigned twice the aggregate value of the other three treatment options.

ALTERNATIVE 4: MANAGE FOR HAZARD TREES

This alternative requires the periodic assessment of individual trees growing on or near an earthwork by a professional forester or certified arborist. Determination of risk would be made by evaluating tree size, height, species, health, location, weight distribution and orientation, soil composition and physics, drainage, root mass, adjacent trees, etc., rather than by arbitrary measurement of diameter at breast height. Recommendations resulting from this assessment would be flexibly employed and may involve pruning to reduce canopy size, weak limbs, or outright removal of the hazardous tree. This alternative would further permit management to reduce the size of trees over the earthworks in phases, achieving the same result as Alternative 2, without the negative impacts of a large scale intervention.

As a result, this alternative was rated highly especially in terms of the factors, Preservation of Landform and Effect on Other Resources. Ratings of value for Maintainability were generally equivalent with Alternative three. Values for factors related to visitation and use, such as Interpretive Value, Visitor Safety, and Access are below values for Alternative 3 / Remove All Trees, for the earthworks east of Church Road, owing to the increased density of understory and reduced visibility that this alternative would tend to promote.

Due to unique conditions found at each fortification, the four Alternatives were evaluated for each of six Factors in a fort by fort basis, resulting in a numerical score. Values were assigned through debate and discussion among the multi-disciplinary group (Table 5.5: Chart: Site Specific CBA).

					ALT	ERN	ALTERNATIVES							
		1				2			3				4	
FACTORS		No Action	ion		Remo	ove Trees	Remove Trees > 12" dbh		Remove All Trees	III Trees		Mai	Manage Hazard Trees	and Trees
	Ur/Co	Fisher	27/W/G/Wh	1/Wh	Ur/Co	Fisher	27/W/G/Wh	Ur/Co	Fisher	27/W/G/Wh	3/Wh	Ur/Co	Fisher	27/W/G/Wh
Preservation of Landform 1000	200	200	800		200	200	400	1000	1000	1000		700	700	1000
Interpretive Value	400	200	27/Wh	D/M	500	200	27/W W/G	006	006	27/Wh	D/M	450	200	27/ W/G
006			800	800			700 500			0006	700			006 006
Visitor Safety	200	90	300		400	200	200	009	009	009		300	300	450
009														
Access	90	100	009		50	50	400	800	800	800		90	100	200
008														
Maintainability/Mgt. Cost	850	850	850		009	550	200	009	009	27/Wh/W	9	009	200	700
850										400	300			
Effect on Other Resources	800	800	800		009	009	009	200	100	100		700	700	700
800														
TOTALS	2800	2800	4150		2150	1800	2700	4100	4000	3250		2800	2800	4450

CBA CONCLUSIONS:

Application of the CBA process began with an evaluation of four vegetation alternatives applied according to the six factors against Fort Fisher, the largest and most prominent of the seven fortifications. This process was then duplicated for the remaining six properties in an attempt to make recommendations as site-specific as possible. As an exercise, the CBA process pointed park management toward two alternatives for earthworks vegetation management. These were Alternatives 3 and 4; *Remove all Trees*, and *Manage Hazard Trees*, respectively. Alternative 2, *Remove Trees* > 12" *DBH* was recognized through the process as much too arbitrary in its assignment of risk and inadequately providing substitute vegetation for erosion control. While the worksession was designed to consider each fortification individually, the process revealed similarities and differences which allowed them to be categorized or grouped as follows:

Table 5.4: CBA Preferred A	Iternatives	
Left Flank Earthworks	Fort(s) Urmston, Conahey and	Preferred Alternative Identified:
	Fisher	Remove All Trees
Fish Hook Earthworks	Fort(s) Welch, Gregg, Wheaton	Preferred Alternative Identified:
	and Battery 27	Manage Hazard Trees

Proximity to a public road serves as one of the primary contextual distinctions between these two groups of earthworks. Flank Road, constructed in 1963-1964 by the NPS to connect Fort Urmston, Fort Conahey and Fort Fisher, runs immediately to the south adjacent to the earthworks. Prior to the acquisition of the Five Forks Unit, Flank Road's intersection with Church Road at Fort Fisher marked the furthest point on the park driving tour. Beyond Fort Fisher, the driving tour led the visitor north on Church Road to survey Confederate lines of defense. Union Forts Welch, Gregg, Wheaton and Battery 27, west and southwest of Church Road, were left to those visitors enthusiastic enough to leave their cars behind and invest in a twenty minute walk through the woods.

The proximity to the road was critical in evaluating the factors, Interpretive Value, and Access. For the earthworks adjacent to Flank Road, this circumstance did indeed contribute to high evaluations for the alternative Remove All Trees. However, as the CBA process developed, evaluation of factors with respect to remote earthworks was found roughly equivalent between the two viable treatments. This can be understood in view of the group's recognition that automobile access, while an opportunity to serve a larger public, is not necessarily superior to pedestrian access, and that interpretive value is not necessarily measured in visitor counts.

The younger composition and vigorous forest covering the remote Fish Hook fortifications, which are smaller in size than that east of Church Road, lead to higher Preservation of Landform evaluations for the Manage Hazard Trees alternative on these four sites. This evaluation was coupled with higher values for Effect on Other Resources accruing to this light-handed approach, resulting in the identification of Manage Hazard Trees as the preferred alternative for the more remote earthworks.

PROPOSED REFINEMENT TO CBA ALTERNATIVE 3:

Since the completion of the CBA work session in June of 1998, the construction of an 800 acre industrial facility north of the Left Flank earthworks (Urmston, Conahey and Fisher) has challenged one of the assumptions informing the CBA process. A forested buffer between park property and the industrial site was delineated in the initial planning stages to screen development.

Regrettably, this proposed buffer was clear-cut to the boundary of Fort Conahey. The Army Corps of Engineers ordered the developer to construct a large earthen berm to shield their facility from view. Unfortunately, the industrial structure currently looms over the berm, visible from NPS holdings. This gigantic earthen berm has become a dominant landscape feature, visually dwarfing the Federal earthen fortifications of 134 years ago.

Pursuing the third alternative Remove All Trees from the Choosing by Advantages work-session would eliminate an existing visual barrier between NPS property and the imposing industrial site. The adjacency of the industrial plant calls into question the judiciousness of strictly applying the treatment Remove All Trees within the northern portion of Fort Conahey. Alternative 3, identified through the CBA process might be profitably revised for interpretive effectiveness by retaining trees on NPS lands up to the industrial site boundary, and suggesting that the industrial facility preserve any remaining trees as well. This fringe of trees would help to screen views of the berm and steel mill until tree and other vegetative cover is re-established on the berm and buffer strip.

REFINING VEGETATIVE TREATMENTS AT PETERSBURG NATIONAL BATTLEFIELD

Barren fields marked by extensive excavations once characterized the battlefields and siegelines at Petersburg. Following the removal of structural elements designed to stabilize soil conditions, endemic vegetation competed with non-native plants encroaching from agricultural fields. Native species including Poverty Grass, Virginia Wild Rye, Broomsedge, and Indian Grass grew alongside non-native species such as Orchard grass, Timothy, Clover, Rye Grass and a variety of introduced Fescues.³⁸⁸ These diverse mixes of plants commonly found during the post-war period were well adapted to the variable conditions of the disturbed landscape. In 1883, a visitor to nearby Fort Sedgwick described the existing condition of these plant communities inhabiting the earthworks:

...parapets were intact, but the fort had grown up in tall grass and young pines.... rifle pits...were found to be splendidly preserved by the deep-rooted grass which prevented erosion better than the original wooden revetments. ³⁸⁹

A successional forest of Oak, Hickory and mixed conifers cover the earthworks today. Component layers of decomposed leaves and needles [duff], herbaceous plants, shrubs and climbing vines, have combined to protect the earthworks from erosion. However the forest is in decline and at several sites the size and weakened condition of mature trees threaten the earthworks. The hazards posed by this declining woodland, combined with management's objective to present these cultural landforms to the visitor more legibly, form the basis for the decision to remove the trees and re-establish grass cover at three of the seven sites in the Federal Left Flank and Fish Hook Siegeworks.

NATIVE AND NON-NATIVE VEGETATION

The findings of this CLR suggest that grass and woody vegetation are valid options for erosion protection on earthworks. Where grass and herbaceous plant cover has been identified as the preferred treatment over woody vegetation, as has been the case with three of the seven sites, the issue is then to develop a recommendation for which specific grasses to use. Various prescriptions have been made over the decades. New Deal Civilian Conservation crews planted Bermuda grass and honeysuckle during the 1930s in an effort to slow soil erosion on the earthworks. During this period, the Department of the Interior's *Manual of Emergency Conservation Work* generally specified the use of native plants in national parks, but made an exception for areas of lawn, military parks, and cemeteries where non-native grass seed was found acceptable. ³⁹⁰ Since that time, this exception has continued to serve as the normative approach for earthwork vegetation in a non-forested site. During the 1974 National Earthworks Preservation Conference held in Petersburg, grass generically was identified as the superior vegetative cover from the standpoint of earthwork maintenance. ³⁹¹

This approach was revisited first in 1983 when a NPS sponsored report prescribed the use of "native ground cover or sod" on earthworks, making reference to a proposed treatment of Union Fort DeRussy, one of the Circle Forts surrounding Washington, D.C. ³⁹² In 1989 the promotion of native grasses for earthworks management was reinforced in a new report entitled, *Earthworks Landscape Management Manual*, prepared for the NPS by Andropogon Associates. ³⁹³ This report encouraged the maintenance of taller grass cover where earthworks are not forested, and also recommended the use of native species. The recommendation of native plants followed the reasoning that indigenous species are superior for erosion control and earthwork preservation and more economical to maintain by virtue of their long period of adaptation to regional climatic and soil conditions. The use of native plants on the level surfaces of earthen fortifications, the surfaces on which visitors would be permitted to walk, was not strongly encouraged by the 1989 manual.

In collaboration with the Georgia Trust for Historic Preservation, the NPS has further refined their guidance on earthworks management. The most recent volume, *Guide to Sustainable Earthworks Management*, builds on the recommendations in the earlier manual, providing additional guidance concerning establishing native species on earthworks.

Native grasses have been used successfully to promote biodiversity within meadows and utility rights-of-way where erosion control is not the primary issue. Yet the reports cited above and anecdotal accounts of success where native grasses have been prescribed exclusively have not persuaded battlefield park managers to alter their current management for the fragile earthworks. Native grass use as erosion control cover on steeply sloped earthworks is currently being field tested and evaluated including field tests at Petersburg National Battlefield. As information is collected, recommendations for using native herbaceous plants for earthwork preservation will be further refined. Several battlefield park managers have become more aware of the desirable aspects of native vegetation, yet have expressed caution regarding changing practices that have been effectively used at their parks to protect important earthworks. Until substantial research and field trials on the efficacy of native grasses for erosion control is completed, a park's successful track record in protecting its resources with proven materials and methods may serve as a compelling reason to continue current practices. The selection of an optimal seed mix prescription for the cleared earthworks at Petersburg National Battlefield will depend upon the outcome of experimental field trials performed at the park.

CONVERGENCE OF OUTCOMES

The resource management and maintenance staff of Petersburg National Battlefield are recognized within the NPS for their valuable experience in re-vegetating non-forested earthworks. Based on this experience, the park has drawn conclusions leading to the adoption of a non-native turf type grass, known commonly as "Tall Fescue". This non-native grass variety was identified and evaluated as part of the CBA decision making exercise undertaken in June of 1998. Its use was identified as part of the "Preferred Alternative" for three of the seven fortifications under consideration and was originally recommended to the park by the Natural Resource Conservation Service. The single-stem, improved turf- type Tall Fescue, which the park has been employing to control erosion on earthworks, is listed as minimally invasive on various national lists, yet is widely planted regionally, including parcels adjacent to the study area. This is largely due to Tall Fescue's documented success in controlling erosion and providing a durable, low maintenance ground cover.

The land surrounding Petersburg, Virginia has been settled for almost four hundred years. The battlefield property is a profoundly disturbed landscape. The passage of time and depth of human intervention here constitute a fundamental difference between Petersburg National Battlefield and larger national parks where wilderness values predominate. At Petersburg, the co-existence of native and non-native species is a common occurrence. Given the place and circumstances, prescribing either a native plant restoration or alternately a non-native monoculture, will result in a convergence of outcomes. Following either initial scenario, a mix of non-native and native species will eventually prevail on the property unless high levels of specialized maintenance are directed at its prevention. This has been documented at Petersburg National Battlefield after the passage of five years, where earthworks initially seeded with Tall Fescue, have been colonized with a variety of native plants. ³⁹⁴ Without periodic over-seeding and continual maintenance which ensures the success of turf-type cultivars, the park's experience has shown that populations of native grass increase proportionally over time.

DEVELOPING VEGETATION ALTERNATIVES AT PETERSBURG NATIONAL BATTLEFIELD

A three-step process is suggested for developing vegetation alternatives for use on earthworks following the removal of forest cover. The process should:

- 1. Assess site conditions and operational considerations.
- 2. Establish criteria to evaluate species and select practicable options.
- 3. Specify vegetation alternatives that are compatible with site conditions and objectives.

ASSESSING SITE CONDITIONS:

The following site conditions need to be carefully assessed to insure that a plant species is adaptable to, and will provide cover for a specific earthwork:

Aspect: How much sunlight is available during the day? A southern-facing slope will support

different plants than a northern facing slope.

Slope: Will the slope of the earthwork allow for successful establishment of plantings, will it

allow for maintenance if required?

Soil Type: What are the relative proportions of sand, silt and clay?

Soil Horizon: Will the soil support deeply rooted plants or will shallow rooted plants be needed? Is

the topsoil layer adequate to support grasses?

Soil Chemistry: Is soil pH and fertility sufficient to support vigorous plant growth?

Hydrology: Is the site part of a greater watershed, or wetland? Is it well drained, or poorly drained?

Is it hydric, mesic, or xeric? Are their seasonal variations in site conditions?

Access: Is the earthwork accessible to maintenance equipment, machinery and delivery of

materials?

CONSIDERING PARK OPERATIONS

After assessing site conditions, the park's operational parameters need to be considered. Recommendations should be weighed against operational factors, answering the question, "Are these recommendations practical; given budgetary, regulatory, procurement and maintenance constraints?" These factors include:

Cost: Is the cost of seeds and plants, establishment and maintenance affordable?

Pests/ Disease: Are there any known plant pests or diseases in the region that will adversely

affect the propagation and health of proposed vegetation?

Regulatory: Are there any local, state or federal restrictions on planting certain species?

Source/ Quality: Are there adequate sources of seeds and plants available to establish and maintain

the desired density of vegetative cover?

Maintenance: Are park maintenance resources available to meet the 'time and materials'

requirements of a proposed vegetative cover?

ESTABLISHING CRITERIA: FINDING AN OPTIMUM PLANT PALATE FOR EARTHWORKS

A thorough evaluation of existing site conditions and park operations will help inform the plant selection process and lead to determining a practicable and sustainable vegetative treatment for the earthworks at Petersburg NB. Forecasting performance against the following criteria should be considered when evaluating a species for application on earthwork sites with removed forest cover, and with forest cover significantly thinned, as well as in cleared areas with remnant specimen trees.

I. Erosion Control: The ability of a plant to hold soil once leaf litter produced by forest cover is removed.

Stoloniferous and rhizome-forming root systems are known to work best here. On applications where the slope is too severe for effective hydro seeding, (over 20%) specify commercial erosion control blankets (ECB) of ash-fiber matting, coco-jute liners etc. These products are compatible with plantings, biodegradable and will not

compromise future archaeological procedures.

2. Maintenance: The ability to reduce or streamline site maintenance. Plants that do not require the

application of fertilizers reduce maintenance cost. Plants that have an acceptable terminal growth habit do not need cutting. Plants that establish vigorous cover will gradually inhibit colonies of aggressive plants and woody growth. Plants with a seasonal cutting cycle or bi-annual burning regime offer greater efficiency, allowing

less intense management. This is particularly important on applications where steep parapet slopes demand the careful attention of maintenance crews.

3. Compatibility: The ability of a plant to co-exist as a member of a healthy, diverse community of

species. This is an assessment of a plant potentially invasive characteristic with the scale of value ranging from benign (4) to invasive (1). Allelopathic species are not

conducive to creating healthy and diverse plant communities.

4. Sustainability: Ability of a plant, once established, to thrive and suppress woody growth, invasive and

volunteers, maintain its cover type and require minimal input of resources (water,

nutrients, pH regulators, pest control, maintenance, etc.).

5. Range: The habitat of a species can vary from small ecotones, to broad regions to entire

continents. This range is a valuable criterion for earthworks plant specification. Although endemic species are the optimal choice for encouraging bio-diversity on the site, other factors affect plant selection. ³⁹⁵ In pursuit of promoting natural habitats, endemic species are accorded superior evaluations. Conversely, the introduction of exotic species may discourage complex biological relationships. The evaluation scale ranges from (4) endemic to the site, (3) endemic in similar region yet highly adaptable,

(2) indigenous to the area, (I) not commonly associated with the region.

6. Deterrent: The ability of a plant to discourage people from climbing on or digging in the

earthworks. In the strategic battle to keep visitors off the earthworks- the park usually loses. Plants can become a manager's ally in this conflict. A practicable application of ground cover with an intrinsic ability to repel or discourage visitors from "trooping over the works" is essential in treatment recommendations. Plants with aesthetic appeal that also telegraph advance warnings of caution of uneasiness, or create doubt

or mystery (what lives in there?) are optimal for this application.

7. Soil Recharge: Legumes and other nitrogen fixing plants have the ability to replenish the ground with

nutrients due to a symbiotic relationship of their roots with soil. The application of these species in the plant palate may eliminate the need for chemical fertilizers,

contributing to the health or 'benign' state of the site.

8. Establishment: The ability of plant to establish itself quickly and economically, protecting the soil from

erosion. Plants with a vigorous growth rate score high in this category. The extent and cost of planting procedures must be considered. Self-seeding plants rate high (4) hand-

planted and plugged varieties requiring labor intensive procedures score low (1).

A PRACTICABLE TAXONOMY OF PLANT SPECIES FOR EARTHWORK FORTIFICATIONS:

The following chart (Table 5.7), was developed as a tool to assist in formulating vegetative recommendations for the Federal Left Flank and Fish Hook Siegeworks at Petersburg NB. Chart nomenclature sets parameters for plant specification on earthworks by measuring a species' conformity against eight criteria and assigning a performance value from 1 to 4 in each category. A plant which performs well in one category may perform poorly in another. Prioritizing criteria becomes the responsibility of managers, choosing from the best possible combinations of plants that score high across the field. Although the Olmsted Center for Landscape Preservation (OCLP) and other consultants suggest priorities and recommend plants, ultimately park managers

must use their judgement based upon site conditions and park maintenance resources. This chart is a helpful tool to guide park managers toward making well-informed decisions. Values assigned in this chart are an assessment by the author based upon research performed for this report. Others using the chart to make a similar evaluation may arrive at different values.

Table 5.7: A Practicable Taxonomy of Plant Species for Left Flank and Fish Hook Earthworks at Petersburg N.B.

SPECIES	Erosion Control	Maintenance	Compatibility	Sustainability	Range	Deterrent	Soil Recharge	Establishment	TOTALS
Full Sun								-	100
Andropogon virginicus Broomsedge*	3	3	3	3	4	4	3	4	27
Cynodon dactylon Bermuda Grass	4	3	1	4	1	1	1	3	18
Eragrostis curvula Weeping Love Grass	4	4	2	3	2	4	2	2	23
Eragrostis spectabilis Purple Lovegrass	3	3	3	3	4	3	2	3	25
Eupatorium fistulosum Joe Pye Weed*	2	3	4	3	3	3	4	3	24
Festuca duriscula Hard Fescue	4	3	2	4	2	2	1	4	24
Festuca glauca Blue Fescue	4	3	2	3	1	2	1	4	20
Schizachyrium scoparium Little Bluestem*	3	3	4	3	4	4	3	3	27
Partial shade / sun		1		3	4	13		1	38
Aristida purpurescens Arrowfeather Threeawn	3	3	4	3	3	3	2	3	24
Agrostis gigantea Redtop*	3	3	4	4	4	3	2	3	26
Agrostis perennans Autumn Bentgrass*	3	3	4	3	4	3	3	3	26
Agrostis stolonifera Creeping Bentgrass	4	3	3	3	4	3	3	3	26
Chamaecrista fasculata Partridge pea *	2	4	3	3	4	3	4	3	26
Festuca elatior [pratensis] Tall or Meadow Fescue	4	3	2	4	2	2	1	4	22

Lespedeza captitula Round headed Bush Clover*	4	3	3	3	3	3	4	2	25
Schizachyrium scoparium Little Bluestem*	3	3	4	3	4	4	3	3	27
Shade Tolerant	3		4		9	12	18	13	
Festuca meullerii Blue Fescue "meullers fescue"	4	3	2	4	2	2	1	4	24
Festuca rubra Creeping Red Fescue	4	3	3	2	4	3	2	3	24
Phlox stolonifera Creeping Phlox *	4	3	4	2	4	3	4	4	28
Sorghastrum nutans Indian Grass	3	3	4	2	4	3	2	3	24
Tridens flavus Purple Top (Drought tolerant)	3	3	4	2	4	3	2	3	24
Nurse Grasses	4:		3	W.	5			19	34 - 1
Bouteloua curtipendula Side Oats Grama 3-5 years	3	4	4	2	3	4	4	4	28
Elymus canadensis Canadian wild rye	3	3	4	2	3	3	2	3	23
Elymus villosus Silky Wild Rye 2-3 years grows early spring	3	3	4	2	3	3	2	3	23
Elymus virginicus Virginia Wild Rye shade tolerant 2-3 years Hydric	3	3	4	3	4	3	3	4	27
Festuca duriusculs, Hard Fescue	4	3	3	1	2	2	3	2	20
Festuca elatior [pratensis] Tall or Meadow Fescue	4	3	2	4	2	2	1	4	22
Festuca ovina [glauca] Sheeps Fescue to 3-years Full sun	4	3 heremetrane	3	1 Sustance symple	3	2	3	2	21

SEED MIX ALTERNATIVES

Following the development and review of preliminary recommendations prepared in this CLR, park management decided to proceed with an Environmental Assessment (EA) of the proposed earthwork treatment. The EA document is currently being prepared under the coordination of the NPS Natural Resource Management Division - Philadelphia Support Office. The following five seed mix alternatives were selected for evaluation in consultation with staff at the NPS Philadelphia Systems Office. For additional information on the characteristics of individual species making up the five different mixes see appendix.

FIELD TRIALS SEED MIX

During discussions planning the Environmental Assessment (EA) of the proposed earthwork treatment, park management decided to conduct a qualitative, short-term field trial to evaluate the effectiveness of four alternative seed mixes against current practice in controlling erosion and preserving the historic earthen fortifications at Petersburg National Battlefield. Criteria for evaluating the success of the various alternatives was estimated by the density of plant cover, expressed as a percentage of total plot area, and the rapidity with which that cover is established. Perhaps an imperfect measure, plant density was identified to serve as the primary criteria for evaluating the five different seed mixes. For the purpose of the proposed field trial density estimates will be further documented photographically. The trial period for the evaluation was established to last for ninety days following planting, after which a preferred alternative will be selected, however the test plots are to remain in place over multiple growing seasons to evaluate longer term criteria. Planting for the field trial is forecast for spring of 2000. The field trial has been designed by staff at the Olmsted Center for Landscape Preservation (OCLP), subject to input and critique from NPS regional and park staff, and an outline of its procedures appear as an appendix to this report. The superintendent and staff of Petersburg National Battlefield have been identified as bearing the responsibility for initiating and documenting the field trial. The responsibility for judging the success of the five different alternatives and choosing the preferred alternative has been determined to rest with the park superintendent.

Choice of vegetative cover to be planted as part of the earthworks treatment project is subject to the results of the field trial of the five different alternatives shown below.

SEED MIX ALTERNATIVES (LBS./ACRE)

MIX #1 NATIVE SPECIES:

8lbs. Wild Virginia Rye, Elymus virginicus

5lbs. Little Bluestem, Schizachyrium scoparium

3lbs. Purple top Tridens flavus

2lbs. Side Oats Grama, Bouteloua curtipendula

2lbs. Round Headed Bush Clover, Lespedeza capitata Note: Request that seed be inoculated

(substitute with Partridge pea, Chamaecrista fasculata depending on availability)

1lbs. Broomsedge,Andropogon virginicus1lbs. Indian Grass,Sorghastrum nutans1lbs. Joe Pye WeedEupatorium fistulosum

substitute w/ Creeping Phlox, Phlox stolonifera (depending on availability)

MIX #2 NATIVE AND NON-NATIVE SPECIES:

5lbs. Canadian Wild Rye, Elymus canadensis
10lbs. Hard Fescue, Festuca duriuscula

2lbs. Little Bluestem, Schizachyrium scoparium

2lbs. Purple top, Tridens flavus

1lbs. Side Oats Grama, Bouteloua curtipendula

2lbs. Round Headed Bush Clover, Lespedeza capitata Note: Request that seed be inoculated

(substitute w/ Partridge Pea, Chamaecrista fasculata depending on availability)

1lbs. Broomsedge,Andropogon virginicus1lbs. Indian Grass,Sorghastrum nutans1lbs. Joe Pye WeedEupatorium fistulosum

(substitute w/ Creeping Phlox, Phlox stolonifera depending on availability)

MIX #3 NATIVE AND NON-NATIVE SPECIES

5lbs. Canadian Wild Rye, Elymus canadensis

(substitute with Silky Wild Rye, Elymus villosus depending on availability)

10lbs. Red Fescue, Festuca rubra

2lbs. Little Bluestem, Schizachyrium scoparium

2lbs. Purple top, Tridens flavus

2lbs. Side Oats Grama, Bouteloua curtipendula

2lbs. Round Headed Bush Clover, Lespedeza capitata NOTE: Request that seed be inoculated

(substitute with Partridge pea, *Chamaecrista fasculata* depending on availability)

1lbs. Broomsedge,Andropogon virginicus1lbs. Indian Grass,Sorghastrum nutans1lbs. Joe Pye Weed,Eupatorium fistulosum

substitute w/ Creeping Phlox, *Phlox stolonifera* (depending on availability.)

MIX #4 NATIVE AND NON-NATIVE SPECIES

5lbs. Canadian Wild Rye, Elymus canadensis

substitute w/ Silky Wild rye, Elymus villosus (depending on availability)

8lbs. Single-stem Tall Fescue, Festuca pratensis
5lbs. Red Fescue, Festuca rubra

2lbs. Little Bluestem, Schizachyrium scoparium

2lbs. Purple Top, Tridens flavus

2lbs. Side Oats Grama, Bouteloua curtipendula

2lbs. Round Headed Bush Clover, Lespedeza capitata Note: Request that seed be inoculated

(substitute w/ Partridge pea, *Chamaecrista fasculata* depending on availability)

1lbs. Broomsedge,Andropogon virginicus1lbs. Indian Grass,Sorghasrum nutans

1lbs. Joe Pye Weed, Eupatorium fistulosum (substitute with Creeping Phlox, Phlox stolonifera depending on availability)

MIX #5

NON-NATIVE TURF CULTIVAR

30lbs. Single stem Tall Fescue

Festuca elatior / Festuca pratensis

- - -

MAKING CHOICES REGARDING SEEDS AND SPECIES

- •Virginia, Canadian, and Silky Wild Rye are employed as nurse grasses. These species will germinate first and prevent erosion during the transition period from clearing to established grass cover. They are shade-tolerant and self-seeding if not mown preceding inflorescence. They will die off in 3-5 years, allowing long-lived species a necessary period of time to establish on the site.
- •Tall Fescue is an excellent cover on poor dry soils, commonly found on the inverted profiles of earthworks.
- •Red Fescue is rhizomatous, providing erosion control and will thrive in hydric conditions often found at the base of a parapet ditch. Red Fescue also grows in shade, which is found on north-facing slopes, under sentinel trees, and in grove conditions.
- •Side Oats Grama are also included in these respective mixes to provide quick vegetation on the site. They are rhizomatous, short-lived (2-5 years); eventually they will disappear through succession.
- •Bluestem is drought tolerant and has great longevity but will not tolerate full shade.
- •For hydric and lightly shaded areas in the lower sections of earthwork ditches, substitute Little Bluestem with native, Autumn Bentgrass, *Agrostis perennans*.
- •For hydric areas typically found in earthwork ditches, an alternative planting of Creeping Bentgrass, *Agrostis stolonifera*, may be hand broadcast and raked in, prior to hydro-seeding. Creeping Bentgrass grows well in fresh water marshes and hydric fields.
- •For limited areas of partial sun to shade, substitute Little Bluestem with Red Fescue, which is shade tolerant and rhizomatous, forming an erosion controlling sod. Field trials can determine the invasive characteristic of this plant at Petersburg, before including it into final mix.
- •For limited areas of shade and hydric conditions, substitute Tall Fescue with Red Fescue to insure adequate cover.
- •Bush Clover, Little Bluestem, Purple Top, Red Fescue Side oatsand Creeping Phlox will provide erosion control, as their rhizomes and stolons form a dense mat in the soil. This compliment of diverse species offers good cover and rooting and is visually appealing.
- •While both Bush Clover and Little Bluestem require a nurse grass prior to their establishment, they perform well in partial shade as well as full sun. Bush Clover has yellow to white flowers and provides food for birds.
- Both Creeping Phlox and Joe Pye Weed have showy pink and purplish flowers that attract butterflies. The height and color they attain will provide visual interest and create a 'human scale' helpful in understanding and interpreting earthworks.
- ■Bush Clover and Partridge Pea are nitrogen-fixing legumes, compatible with grasses and most helpful in re-charging soil, curtailing the necessity of chemical fertilizers.
- •In these mixes the long-term character of the site will be provided by the Broomsedge, Purple Top, Little Bluestem, Roundheaded Bush Clover and Indian grass. These species have fibrous roots that will hold soil in place, preventing erosion.
- •Due to their high seed counts, when planting native seeds, agronomists and horticulturists recommend applying 10 to 20 pounds [#'s] of seed per acre. [15#'s is usually considered optimal] An abundance of seed will adversely affect germination by causing greater competition among seedlings.

•Seed Counts: Bush Clover: 80,000 seeds/# Little Bluestem: 165,000 / # Broomsedge: 500,000 / # Purple Top: 452,000 / #

IMPLEMENTING TREATMENTS: FEDERAL LEFT FLANK AND FISH HOOK SIEGEWORKS

Based on the CBA process outlined above, this project has identified two vegetative alternatives for the Federal Left Flank and Fish Hook Siegeworks. The first of those alternatives would leave the earthwork forested while managing for hazardous and risk-prone trees. The second of the alternatives would remove forest cover and install a replacement grass cover. Careful implementation of either of these two alternatives requires that a number of component steps be followed. These steps are outlined below.

1. MANAGING SITES FOR HAZARD TREES (CBA ALTERNATIVE 4)

The CLR recommends four out of the seven earthworks in the Federal Left Flank and Fish Hook Siegeworks area to remain wooded and managed for individual hazard trees. These earthworks include Fort Wheaton, Battery 27, Fort Welch and Fort Gregg. Tasks involved in implementing this treatment include:

- •Prune all trees with dead and diseases branches and clean all trunks of lower snag branches and limb up remaining trees to eight feet on fort interior to facilitate safe visitor circulation.
- •Remove all deadfall from areas near proposed trails. Other deadfall may be left to decompose as nutrients to regenerate the forest floor.
- •After evaluation by a qualified arborist, trees identified as presenting an unacceptable risk to historical features and visitors shall be clearly marked. Depending on the advice of the arborist, the tree may be pruned to lighten the canopy, to remove dead limbs, or be removed altogether. Special care is to be taken when felling trees in the vicinity of historical features or healthy trees. Minimum impact techniques should be employed, just as one would use when taking a tree down in the vicinity of a valuable building. Boles of trees should be felled onto collected brush to cushion impact. Avoid skidding trees over duff and creating gullies into topsoil. Stumps are to be flush cut with surrounding grade.
- •Identify standing snags which pose no threat to cultural resources or visitors and retain to encourage wildlife habitat. Taller more dangerous snags may be topped to reduce height to retain as a wildlife den tree.
- •Carefully cover tree roots with bark and wood chips, mulch and soil in proximity to foot trails, to avoid trip hazards and protect trees.

2. CLEARING THE SITE FOR PLANTING OF TALL GRASS COVER (CBA ALTERNATIVE 3)

Three fortifications at the Federal Left Flank, consisting of Forts Urmston, Conahey and Fisher are recommended by this report for clearing and replacement cover with tall grass. Component tasks involved in this treatment include:

- •In early spring as plants leaf out, all overgrown areas of the fortification should be treated with an application of an approved broadleaf herbicide, as per label instructions.
- •All saplings and shrub layer vegetation should be cut to ground level and removed from site. Smaller plants should be cut with a mulching lawn mower or a tractor mounted boom mower that will not damage the earthwork.
- •Soil samples should be taken from various locations on the site and subjected to laboratory analysis to determine existing nutrient and pH levels.
- •All trees will be removed from peneplain, parapets ditches, and fields of fire within striking distance of features, except those listed in Figure 5.13. Special care is to be taken when felling trees in the vicinity of historical features. Minimum impact techniques should be employed. Contracted tree crews should be closely supervised by NPS resource protection staff at all times.

- •Trees proposed to remain on site are identified as "Extant" in Figure 5.13 Extant Tree Schedule, and should be clearly marked at base of trunk and breast height, and protected with temporary construction fencing to drip line.
- •Deciduous stumps to be cut flush with grade and treated with an application of an approved herbicide according to label directions within eight hours of cutting to discourage suckering. A second application may be necessary.
- •Grind all Conifer stumps to 6" below grade and cover with topsoil.
- Immediately prior to seeding, carefully rake all leaf litter, duff and remaining organic matter from parapets, ditches and interior ground of fort. Special attention must be given so as not to disturb the valuable layer of top soil that lies beneath. This layer is essential in establishing a healthy grass cover.
- •Aerate soil with a spike type aerifier. Do not disturb soil more than 2" in depth.
- •Amend soil serving as the seed bed with limestone and fertilizer based on laboratory analysis.
- •Hydro-seed areas of parapets, ditch, bombproofs, magazines and traverses before seeding the flat interior and approaches to fort. Carefully follow hydro-seeding procedures outlined supplementary recommendations.
- •Due to the delicacy and small size of many native seeds, care must be taken during application with a hydro-seeder. Specialists in the native seed industry generally recommend a first application of native seeds through a hydro-seeder in water alone, followed with an immediate, application of cellulose mulch and fertilizer.³⁹⁶ This technique insures adequate contact between seed and soil creating a protective layer of mulch and eliminates the risk of fragile seeds being trapped in the mulch layer where they may perish through exposure and lack of moisture. When a mix of native and non-native seed is specified; following the initial 'native sequence' a second application will include non-native seed, cellulose mulch and fertilizer.
- ■The application of Aspen-fiber erosion control blankets is highly recommended for installation on all earthworks with greater than a I:I slope (45 degrees). This application will insure against erosion and washing of seed before grasses can establish an effective cover. Erosion control blankets are typically made from biodegradable fibers, covered with photodegradable polypropylene netting. Proper application as per manufacturer's instructions will not threaten the integrity of earthworks.

SUPPLEMENTARY RECOMMENDATIONS

In addition to the recommendations outlined above, supplementary recommendations have been tailored to meet the specific needs of the Federal Left Flank and Fish Hook Siegeworks at Petersburg NB. The additional recommendations listed below also refer to schematic drawings accompanying this report, see Figure(s) 5.7 - 5.14.

PRESERVING SPECIMEN TREES

On several sites, healthy existing trees are proposed to remain on site to create a grove, enhance interpretation, or reference specific terrain. NPS personnel should be present and responsibly administer all logging operations and devote careful attention to trees marked for preservation. In the design proposal for Fort Fisher, specimen trees which mark the four bastions are referred to as "Sentinel Trees". Selected trees proposed to remain on the northwestern park boundary between Fort Conahey and the industrial site will help to screen views of the neighboring facility (Refer to Figure 5.13: Extant tree schedule).

A qualified arborist shall check the age and condition of trees. Only trees with a healthy crown and root structure and a maximum caliper of 12" to 16" are to be selected. Trees with noticeable disease, crotch failure, leaning or weak habit should not be utilized. Pine species should not be utilized as they are more susceptible to blow down. Sentinel and grove trees should be identified with non-permanent paint and/or surveyor's tape at the base of their trunk and at breast height. Temporary tree fencing should also be set at the drip line to protect root systems and trunks from equipment and machinery.

MANAGING SITES WITH TREE AND GRASS COVER FOR INTERPRETIVE VALUE

Two relatively small areas of the Federal Left Flank are proposed within the recommendations of this report to be managed as open groves for interpretive value and informal circulation. These are the narrow strip of land west of Fort Fisher to the boundary of Church Road, and the densely wooded area east of Fort Urmston extending east to the shoulder of Squirrel Level Road.

After hazardous trees have been removed from these areas, remaining tree canopy and understory vegetation should be selectively thinned and pruned. Larger trees should have their lower branches 'limbed up' to sixteen feet above ground level. Saplings and underbrush, including aggressive vines and briars, should be removed to create the effect of a grove and to facilitate views of the earthworks from Squirrel Level, Flank, and Church Roads. Management of these areas should also place a high value on the retention of native hardwoods, existing dogwood and holly, and the removal of invasive species such as *Ailanthus altissima*. In areas lacking sufficient leaf litter, shade-tolerant grass should be planted according to this report's seed mix recommendations.

PLANTING PROPOSED TREES AND SHRUBS

The schematic designs for several fortifications of the Federal Left Flank and Fish Hook Siegeworks specify the planting of additional trees and shrubs. Procedures for a low impact planting method are detailed in Figure 5.II, Minimum Intervention Planting Detail. This method minimizes ground disturbance by adding soil at or above grade. Aerate compacted soil below grade to facilitate root establishment. Raised planting beds are constructed with a gravel sub-surface to facilitate drainage. Geotextile filter fabrics are specified for weed control. Also recommended is the application of a 4" to 6" layer of shredded bark mulch over newly planted areas to the edge of drip lines, or the edge of planting beds to facilitate the retention of moisture and protect plant roots from maintenance equipment.

Salvaging Site Resources

The secondary growth woodlands of Forts Urmston, Conahey and Fisher may provide many of the materials specified in proposed design interventions. During clearing operations attention should be given towards salvaging, storing, and recycling site resources. Several large caliper trees survive as products of a transformed landscape wrought by civil war. They should be revered for their 134 year tenure on site. Harvesting these resources should be approached with a sensitivity consistent with practices during the period of significance, where trees felled by soldiers were used first for fortifications, then for structures and dwellings and finally, for fuel.

Mature trees proposed for use as components of site constructions can be identified by non-permanent paint and tape markings at base and at breast height. After being inventoried by age and location, they should be transported to a holding area within the park, then utilized in the construction of proposed site furnishings such as benches, bridges, seats and railings- all components used and touched daily by visitors. Refer to: Figure 5.14: Tree Recycling Schedule. In this way, the forest will once again provide for site amenities. Proposed structures may be identified by the trees that provided the materials. For example, "This entrance bridge to Fort Fisher is built of logs cut from a red oak that stood on the north-west bastion of this fort for 134 years." Enabling Civil War enthusiasts and park benefactors to 'sponsor' construction of a bridge or other built project, will give the community a permanent affiliation with the park. Such investment programs may help expense the

project and ensure a public pride of place similar to the 'donation of lands' program instituted at Petersburg during the early 1930s.

Wood chips and shredded bark mulch, a by-product of logging and clearing, can be made on site, stockpiled and used as protective ground cover for proposed tree and shrub plantings. Leaf litter [duff] which is to be carefully removed from parapets, peneplain, ditches and fields of fire, should be retained in a designated composting area of the park for future use in soil amendments.

Maintenance

After treatment, maintenance is an often forgotten aspect of landscape stewardship, yet one critical to the long-term success of a project. In Virginia, grassland is a transient stage of a progression from bare ground to hardwood forest. Where management objectives require that a parcel of land be held in such a transitory state, diligent maintenance is required.

For weed control in the establishment year of planting, the earthwork sites at Petersburg should be mowed twice a year to a height of six inches as many grasses store their energy for re-growth in the four inches of growth just above the soil. Mowing should cut the first growth of the season and then again in the fall. In subsequent years, the site should be mowed only once in March or April, depending upon weather conditions, to prevent growth of successional woody vegetation.

Monitoring and selective pruning of woody growth and invasive species should be conducted periodically. Registered-use, broadleaf herbicides should be applied according to principles of Integrated Pest Management to control nuisance plants such as poison ivy and honeysuckle. Based on regular monitoring, soil areas where grass cover is poorly established should be re-tested for fertility and pH, appropriate amendments made, and promptly over-seeded with an approved seed mix.

SCHEMATIC DESIGNS FOR FEDERAL LEFT FLANK AND FISH HOOK SIEGEWORKS

All sections, plans, elevations, and construction details designed and drawn for the Federal Left Flank and Fish Hook Siegeworks are schematic design proposals, and not intended for immediate construction. Due to the lack of recent survey data and the generally overgrown and inaccessible conditions at these sites, topography, contours, tree sizes and locations, and positions of site amenities are approximate and not drawn to scale. It is advised that preceding construction of any site amenities, all measurements, dimensions, elevations, grades and footprints should be verified in the field by qualified park service personnel to insure the protection of sensitive and irreplaceable site resources.

Table 5.8: Land	Iscape Treatment Drawings for Left Flank and Fish Hook Siegeworks
Figure 5.1	Proposed Site Plan of Fort Urmston and Fort Conahey
Figure 5.2	Proposed Site Plan of Fort Fisher
Figure 5.3	Proposed Site Plan of Fort Welch and Fort Gregg
Figure 5.4	Proposed Site Plan of Fort Wheaton and Battery 27
Figure 5.5	Elevation of Parapet Overlook
Figure 5.6	Section of Parapet Overlook
Figure 5.7	Section/Elevation of Sally port Bridge and Access Ramp
Figure 5.8	Section/Elevation of Sally Port Bridge Typical
Figure 5.9	Section through Grove, Fort Fisher Typ.
Figure 5.10	Sections/Details: Raised Wooden Walkway, and Above Grade Stone Dust Trail
Figure 5.11	Sections/Details: Wooden Gun Platform w/Ramp, Min. Intervention Planting, Log
	Bench, Rustic Sign, Rustic Fence
Figure 5.12	Construction and Joinery Details:
Figure 5.13	Extant Tree Schedule
Figure 5.14	Tree Re-cycling Schedule

FEDERAL LEFT FLANK SIEGEWORKS: FORTS URMSTON, CONAHEY, FISHER AND WHEATON

FORT URMSTON

Fort Urmston is situated on the northwest corner of the Squirrel Level-Flank Road intersection, marking the eastern edge of the Federal Left Flank. Strategically positioned, it once guarded Squirrel Level Road and with its construction in 1864 began the westward extension of Union lines immediately following the Battle of Peebles' Farm. Fort Urmston's southern parapets were removed in the early 1930s. Later in 1964, its footprint was exposed to the shoulder of newly-completed Flank Road. The following treatment recommendations will help Fort Urmston to once again serve as a sentry post signaling visitor arrival at the Left Flank region of the park (Figure 5.1: Proposed Site Plan of Fort Urmston).

Vegetative Treatment

Fort Urmston is currently overgrown and in a deteriorated condition. To a visitor either driving or walking on adjacent Flank Road, Urmston's earthworks are obscure. When passing on nearby Squirrel Level Road the fort is completely invisible. To encourage visitor interest, facilitate a better understanding of Fort Urmston's profile setting and location, and to increase opportunities for interpretation, existing vegetation on earthworks,

peneplain and adjacent fields of fire within the park boundary should be cleared and planted in tall grasses, as per CBA Alternative 3 using the seed mix judged most successful in park field trials. Tall grass cover will accentuate the height of the parapet and help to deter visitors from climbing these escarpments. Large caliper hazard trees on fields of fire within range of ditches and parapets should be cleared from the site. Selected hardwood and pine species should be salvaged for use as components in the construction of site amenities (Figure 5.14: Tree Recycling Schedule). The parkland to the east of Fort Urmston, extending to the shoulder of Squirrel Level Road, is vegetated with mixed-species canopy trees, and a dense understory and shrub layer which is physically and visually impenetrable. Clearing the shrub layer and aggressive vines in this very public area, followed by a selective thinning of the understory, including the pruning and removal of unhealthy trees, will further enhance recognition and appreciation of Fort Urmston from the road. In this area as well as on fields of fire, special consideration should be given to encourage the growth of existing native species of Dogwood, Black Cherry, Sassafras, and Holly. The resultant grove between the fort and Squirrel Level Road should be planted in shade-tolerant grasses and canopy trees should be limbed up to sixteen feet. This treatment will provide views and help define this strategic site from within the fort as well as from both Squirrel Level and Flank Roads.

A simple planting scheme is proposed to redefine and assist in the understanding of Fort Urmston's original boundary and configuration, southern parapets and sally port, which have been destroyed. A row of Dwarf Southern Waxmytle, *Myrica cerifera* var. *pumila*, planted on axis with a dashed indicator line painted across Flank road, connects with a row of similar plants on the southern side of the road within NPS property lines. The perimeter of this planted arrangement marks the fort's original footprint. Dwarf Waxmyrtle is also planted along the edge of Flank Road. A break in the planting will allow access through a portal, on the approximate location of the original sally port. Planting two full size Southern Wax Myrtle pruned to a height of five feet will achieve the effect of compression experienced during entrance though the historic sally port. Dwarf Waxmyrtle may be expected to grow to a height of thirty to forty-eight inches. After two to three seasons, plant rows should be trimmed annually to encourage a naturally shaped hedge. This evergreen hedge will not obstruct views into and out of the fort yet will serve to discourage intrusions, ushering visitors toward the sally port. All shrubs are to be planted as outlined previously in "Supplementary Recommendations," in this chapter (Figure 5.11: Minimum Intervention Planting Detail).

Circulation

With excessive vegetation cleared and the proposed planting scheme in place, visitors will be able to see the fort and its entrance from a distance at the parking turnout. An interpretive sign set just east of the entrance defines a small reception area. Once through the sally port and inside the fort, a circular trail of compacted stone dust directs circulation on the fort's peneplain. The trail widens into interpretive niches set across from surviving features. Raised wooden gun ramps and platforms which adapt to the configuration of existing features allow visitors to engage the parapet and view both the peneplain and fields of fire. From these vantage points, an understanding of relationships to Squirrel Level Road and "Old Rebel Work" can be appreciated. Sections of a rustic tripod and sapling fence form a barrier where necessary, to protect accessible landforms and surviving features from visitor foot traffic. This simple circulation pattern assists visitors in understanding Fort Urmston's small scale, and mitigates visitor contact with features, perimeter earthworks and adjacent terrain. All grades approaching and within the fort are intended to be compatible with regulations concerning universal accessibility. The adjacent grove between the fort and Squirrel Level Road may encourage visitors to meander

under shade while viewing the exterior of the fort and may result in an informal network of benign social trails in this exterior area.

Interpretation

Interpretive signs positioned at the entrance and trail waysides are proposed to discuss the details, history and significance of Fort Urmston. Since the fort's original purpose was to guard Squirrel Level Road and extend the Left Flank, the newly established connection and view of both Squirrel Level and Flank Roads will strengthen this appreciation. At the entrance, interpretive waysides should focus upon strategic location, construction, and Fort Urmston's relative position in the Federal expansion of siegeworks following the Battle of Peebles Farm and the skirmish at Chappell's Farm. A brief discussion of St. John's Catholic Church, schoolhouse and the construction of Flank Road might also be included. Marking Flank Road with an outline of paint will represent parapets destroyed in the early 1930s and define the original footprint of the fort. Interpretive waysides inside the fort should focus upon surviving details and features, relevant defensive and firing positions, and make reference to important adjacencies, such as "Old Rebel Work," the defense of Squirrel Level Road, and Fort Urmston's interdependence with Fort Conahey. The interpretation should not only explain inherent values of Fort Urmston, but also discuss the concept of linked fortifications, creating an expectation in the visitor of other forts and experiences to be discovered further west along the Federal Left Flank and Fish Hook Siegeworks.

Signage

Fort Urmston comprises the eastern portal of the Federal Left Flank section of the park. The existing NPS sign at the northwest corner of the Flank and Squirrel Level Road intersection should be amended to read, "Entering Petersburg National Battlefield, Federal Left Flank Siegeworks". Directly across the street, on the southern shoulder of Flank Road a similar sign should read, "Leaving Petersburg National Battlefield, Left Flank Siegeworks". To announce the site from Squirrel Level Road, two standard NPS signs identifying the site by directional arrows should be erected. One should serve the northbound lane, positioned on the east shoulder, fifty feet south of the Flank Road intersection. The other should mark arrival to the southbound lane positioned on the west shoulder fifty feet north of the intersection. A small sign at the parking turnout southwest of the fort should designate parking; pavement should be marked for priority handicapped parking and access. A proposed interpretive sign set east of the sally port entrance will communicate arrival to the fort.

Site Constructions

A rustic interpretive sign is proposed to be located six feet to the east of the sally port entrance. A six foot wide trail of compacted stone dust, built above grade leads into and around the peneplain. The trail is designed with a slight crown and graded shoulder to accommodate drainage and unimpeded movement of park maintenance equipment on site. Rustic, tripod-sapling fences are situated at sensitive areas throughout the fort between the path and surviving features. In two places along the interior path, raised wooden gun ramp covers are proposed to protect the actual historic earthen features below. These constructions conform approximately to the shape of existing features and are set slightly above grade on cross ties. Opposite each gun ramp, an interpretive signpost is set into a widened area of the trail to allow unobstructed circulation (Figure(s) 5.II -5.I2).

FORT CONAHEY

Fort Conahey is situated amidst a forested tract west of Fort Urmston and adjacent to Flank Road. This bilevel, casemated earthwork, originally a proud and unique example of military engineering on the Federal Left Flank, has suffered continual collapse, degradation and erosion since it was abandoned in 1865. The fort is currently in a degraded condition and covered with dense vegetation. It is wedged between an oversized berm of an industrial complex to the north and the Flank Road right-of-way to the south. Despite its contemporary neighbors, Fort Conahey offers great potential for interpretation and presents a valuable experience for the visitor to the Left Flank (Figure 5.1: Site plan Fort Conahey).

Vegetative Treatment

Consistent with its historical significance, enclosure is vital to the experience at Fort Conahey. Historically, on the lower level, the design allowed occupants framed views of the terrain through casemates designed for artillery. Exposed upper level platforms set artillery behind a parapet, firing both *en barbette* and through embrasures. Views of opposing terrain were limited to these breaks in the parapet. Circulation on the interior ground, upper deck and along the main traverse was protected from enemy sniper fire. The traverse which once bisected the fort was originally built as a heavy timber palisade with an elevated catwalk. A proposed planting of Southern Wax Myrtle, *Myrica cerifera* is intended to divide the fort in a similar fashion. When allowed to reach a height of eight feet and pruned into a hedge, the form will replicate the experience of a logged palisade.

To enable a better understanding of Fort Conahey, its earthworks and peneplain should be cleared and planted in tall grasses. Fields of fire to the northwest, and east should be cleared for a fifty-foot buffer and planted in tall grasses as well. Treatment of these areas should adopt specifications in Treatment Alternative 2 (CBA Alternative 3) followed by planting in tall grass using a seed mix alternative found most successful in park field trials. Fields of fire to the north should be managed for hazard trees and where bare areas of ground are encountered, planted in tall grasses using the seed mix alternative judged most successful in park field trials. This will aid in screening views of the large berm and upper structure of the steel recycling facility situated immediately to the north. Since the NPS boundary lies at the northern edge of Fort Conahey's ditch, permission to initiate these treatments, as well as the proposed plantings of Eastern Red Cedar on the crest and base of the berm, must be secured from the owner of the neighboring industrial property. Currently the berm, originally planted in annual rye grass which did not survived the summer drought of 1999, is in degraded condition. From inside Fort Conahey, the berm's barren, windswept profile dominates the northern viewshed; its exposed southern aspect is devoid of topsoil- etched with rills, ruts and deep gullies of exposed aggregates and fill. It is essential to the experience at Fort Conahey that this berm, required as a pre-condition to the adjacent industrial development, be managed to serve its intended purpose as a buffer. In its current state, the berm threatens park resources and creates an eyesore for park visitors. To remedy this situation, this nonhistoric landform should be replenished with topsoil, covered with erosion control blankets and planted in tall grasses consistent with those prescribed for Fort Conahey. Proposed trees should be planted on the slope of the berm in planting pits and covered with mulch to the drip line. Annual monitoring and maintenance should be required until a permanent and healthy plant community is established on this non-historic landform.

To the south, on Fort Conahey's exposure to Flank Road, clearing of all vegetation and planting of tall grasses is recommended between the outer ditch perimeter and the road shoulder. These grasses should be

maintained as turf to feature the relief of Conahey's earthworks, allow visitors to assemble at the entrance and create a well-kept, welcoming appearance from the roadside and parking turnout.

Circulation

The proposed treatment for Fort Urmston provides for a six-foot wide stone dust path, originating at the parking turnout to the east, leading via an existing land bridge through the historic sally port. The trail leads into the fort following the edge of a waxmyrtle hedge to the west. A spur trail breaks off to the east leading visitors through tall grass to an interpretive wayside placed between two gun platforms on the eastern parapet. As the primary trail continues north twenty-five feet beyond the spur, a break in the myrtle hedge turns the trail into the western section of Fort Conahey's interior. Since the fort is currently impacted by unfortunate views of its northern industrial neighbor, it is best at this point to direct visitor attention away from these non-historic features. Beyond the waxmyrtle threshold the trail splits to form an elongated loop which ushers visitors to an interpretive niche at the westernmost exposure in the direction of neighboring Fort Fisher. Circulation on the peneplain will benefit from tall grass cover bordering the trail, intended to encourage visitors to stay on the prescribed course and refrain from climbing onto significant earthen features.

Interpretation

The dentate face of Fort Conahey was designed by engineers to interlock with bastions of Fort Fisher, creating a field of impenetrable enfiladed fire. Although this connection is no longer easily understood due to the forested tract grown up between and in front of these forts, it is essential in realizing the inherent value of Fort Conahey. The proposed interpretive sign at the fort's western exposure should discuss this link to neighboring Fort Fisher and the intentions of slashing fields of fire as well. Central to understanding the present degraded condition of Conahey's earthen forms is the story of its disintegration following the war. This explanation, along with sketches and photos of its original prominence, will serve the visitor well if displayed within interpretive signage at the entrance. A third interpretive sign placed at the end of the eastern spur trail will explain existing features; discuss artillery batteries and the relationship to neighboring Fort Urmston to the east.

Site Constructions

Proposed constructed site amenities at Fort Conahey are minimal due its current condition and location. The above-grade stone dust trail allows visitor access into the interior while a continuous, rustic tripod-sapling fence is situated throughout the fort at the base of surviving features. This fence, which is designed to minimize below grade disturbance, continues through the sally port and fronts the outer ditch of the southern exposure. When seen from the Flank Road, it creates a psychological barrier, framing the perimeter of the earthwork at the edge of the grass apron (Figure 5.II).

FORT FISHER

Prominently situated at the corner of Flank and Church Roads, Fort Fisher is the largest earthen Federal fort constructed during the Petersburg siege. The fort receives steady visitation throughout the year from visitors who venture into the Left Flank area of the park. Historically, this 4.3 acre earthen fortification guarding Church Road was the stronghold of the Federal Left Flank and was the staging area for the Union 6th Corps

advance directly related to the final assault on Petersburg's defensive lines. Fort Fisher has the potential to provide an exceptional visitor experience. Its extensive acreage allows for an unencumbered arrangement of interpretive waysides, trails and observation platforms. Its surviving features are in excellent condition offering a vivid and broad representation of military engineering of the period. Treatments prescribed for Fort Fisher are consistent with results of the CBA Guidelines for Left Flank and Fish Hook properties and are drawn on the proposed site plan for vegetation, circulation and interpretation (Figure 5.2: Proposed Site Plan of Fort Fisher).

Vegetative Treatment

Fort Fisher is currently forested, its features mostly inaccessible and hidden by dense vegetation. The prevailing route visitors' use to experience the fort is uncontrolled, random, and destructive to surviving resources. To develop a clear understanding of this important site, facilitate interpretation, and enhance the visitor experience, it is necessary to clear earthworks, ditches, and the peneplain of canopy and understory trees, saplings, shrubs, vines and nuisance species as per Treatment Alternative 2 (CBA Alternative 3). This clearing project is proposed to be immediately followed by establishing tall grasses using one of the seed mix alternatives found most successful following park field trials. The eastern, northern and western fields of fire beyond the fort are to be cleared and planted in grass for a protective and interpretive buffer of fifty to sixty feet, or relative to the striking distance of larger trees to the parapets. Beyond this buffer, continuing to the NPS boundary and west to Church Road, the existing forest is to be managed for hazardous trees and selectively thinned of aggressive understory to encourage a greater diversity of species. In the area between the fort and the public road, the shrub layer and nuisance species should be thinned and remaining canopy trees limbed up to sixteen to eighteen feet. Bare areas on the ground plane at this location are to be planted in shade-tolerant grasses. This treatment will allow Fort Fisher to be highly visible from Church Road.

When clearing the interior of Fort Fisher, careful attention is necessary to preserve one healthy canopy tree in each corner bastion of the fort. Proposed to stand as "sentinel trees," they will offer shade, cover and provide visual interest. The trees selected for this role should be younger specimens which would have a better chance of successfully adapting to their new open growing conditions. Within the 4.3 acre expanse of Fort Fisher these sentinel trees will mark its bastions and also provide an understanding of scale and distance. Several canopy trees on the peneplain northwest of the main traverse are proposed to remain as well, forming the basis of a small grove. Trees identified to remain are listed in Figure 5.13: Extant Tree Schedule. Within this grove, ground cover will be of shade tolerant grasses, mulch and seasonal leaf litter, and a copse comprised of existing American Holly, Ilex opaca and proposed Dogwood, Cornus florida, and Red Bud, Cercis canadensis will create an understory with dappled light. This grove is intended as a respite from the summer sun, an interpretive niche for gathering and a refuge for quiet reflection and commemoration. A similar planting treatment is designed for the arrival sequence on the front apron of Fort Fisher along the Flank Road. This area is to be planted in a utility turf species currently used by the park at its developed areas and managed as mown turf, to allow free visitor movement on the apron. A proposed staggered line of Dogwood and Redbud planted parallel to Fisher's southern parapets will welcome visitors by shading a pair of interpretive signs and picnic tables. In early spring these flowering trees will produce colorful blooms to memorialize historical events of the spring of 1865.

Circulation

Currently, access to Fort Fisher is random and destructive to the resources. Most visitors disembark from automobiles on the turnout on Flank Road, and after reading the interpretive sign juxtaposed by a trash receptacle, proceed along a compacted social trail which leads down to the ditch and up the scarp through the original sally port. For those who currently venture towards the west to survey the fort's exterior, a second entrance becomes apparent via another well worn trail leading over a ramped earth land bridge which fills the ditch of the southwest bastion. This land bridge, installed in the 1960s to facilitate maintenance, should be removed thereby reestablishing the original footprint and profile of the earthwork. For a large portion of the year, Fort Fisher's ditch typically presents a barrier of standing water and muck. The proposed excavation of the non-historic entrance will eliminate alternative access and restrict entry through the original sally port. At that historic location on the southern parapet, a new proposed log bridge will span the existing ditch. The bridge would be connected to a curving ramp that meets grade at the exterior approach and the interior of the fort. Visible from the parking area as an obvious threshold to the fort's interior, the proposed bridge is intended to conform to American Disability Act (ADA) standards and if constructed would eliminate the current entry sequence confusion. The log bridge is also designed to accommodate lightweight vehicles and maintenance equipment (Figure 5.7: Section-Elevation of Sally Port Bridge and Access Ramp).

Inside Fort Fisher, circulation is inhibited by dense existing vegetation forcing visitors to explore the fort along the sparsely vegetated parapet crest. However, the visitation to the parapet crest is very destructive to the historic resource. To alleviate this problem, an interior circulation system is proposed allowing visitors a seemingly unlimited access, yet limits them to a prescribed path- designed to prevent damage to the resource. Suggested is a low-impact, raised wooden walkway connecting the sally port bridge and ramp to the fort's interior, constituting the primary passage (Figure 5.10: Section of raised wooden walkway). This walkway is designed to meet ADA specifications. Just past the ramp to the east a spur trail surfaced in stone dust is proposed to lead visitors to explore the area of the southeast bastion, then wind back north where it detours to a niche providing a view of the main traverse. This secondary trail would continue north bordering the terreplein, then turns west where it finally connects to the central grove (Figure 5.10: Section of above-grade stone dust trail). From its first intersection, the wooden walkway leads north along the peneplain towards the main traverse. Here situated at an interpretive wayside is found an exceptional 'long view' of this prominent and important feature. The wooden walk then winds through uneven terrain to the grove. Within this grove, rustic bench seating set into a raised planter wall serves as a mount for interpretive signage. The proposed wooden platform is enlarged here to provide ample space for the exhibit and seating (Figure 5.9: Section through grove). At this location, the retention of a grove of young canopy and understory trees will provide welcome shade in summer, creating a place for relaxation and reflection, and form a destination and turnaround for the handicapped access trail originating at the existing parking turnout.

Extending from this central grove, another stone dust trail leads north through tall grass cover where it intersects with a transverse trail meandering to the east and west. The eastern trail forms a loop which circles around a magazine situated in the northeast bastion. Here, an interpretive niche is situated opposite a wooden gun ramp and platform which allows a view over the parapets into the ditch and northeastern fields of fire. From the gun platform's elevation in this extreme quadrant, visitors gain an appreciation of the surviving magazine's crater-like landform as well as the scale of the peneplain, traverse and distant bastions. Returning along the trail to the west visitors will encounter on the northern parapet an elevated parapet walk and lookout. This structure, straddling the parapet crest, affords an exceptional view of the fort and its surrounds as well,

and is intended to accommodate small groups (Figure 5.5, 5.6, Section and Elevation of Parapet Overlook). An interpretive niche is situated opposite its stairway. The trail then continues west, circulating closely around another magazine and bringing visitors to a hidden wooden gun ramp and platform situated on the northwest bastion. This elevated platform provides glimpses of Church Road, northwestern fields of fire, the northeast bastion and surviving features on the peneplain. An interpretive niche is proposed just opposite this location. Doubling back, the trail will return the visitor to the grove and wooden walkway, leading the way out through the sally port, arrival apron, and parking turnout.

Once outside the fort, circulation is informal. Although a prescribed trail is not proposed to be built on fields of fire beyond the parapets of Fort Fisher, the tall grass cover will undoubtedly become etched with a benign social trail. Such a trail in this area will afford curious visitors an alternative view of Fort Fisher's formidable works from an attacker's perspective. Historically though, Fort Fisher did not ward off an enemy attack, although many southern deserters were received through its defenses.

Interpretation

Fort Fisher offers many fine surviving examples of military earthwork features, providing an opportunity for interpretation. On the arrival apron, two displays with graphics and explanations of the fort's history and development, including Meade's headquarters, Patrick Station, and the Federal signal tower should pique curiosity and encourage entry. Five interpretive areas are distributed throughout the fort's interior. The first interpretive wayside, positioned at the long view of the main traverse might discuss its purpose, scale and function including interesting facts such as interior drainage. The niche placed in the interior grove may recount the 6th Corps massing and canon signaling the breakout on April 2, 1865. The proposed interpretive wayside at the parapet overlook could include an explanation of adjacent banquettes, embrasures and the effectiveness of enfiladed fire toward the ditch and firing range north to 'no-man's land.' A mention of hardship endured by Confederate troops in the winter of 1864-1865 including trading and migration across the lines would be appropriate. The proposed niche at the base of the northwest bastion might possibly discuss Fort Fisher's stance at Church Road and its relationship to the outlying siegeworks of Fish Hook to the west. The niche at the northeast bastion should explain its link with the defenses of Fort Conahey and the Left Flank line, and then discuss the details of artillery platforms, ordnance and interior appointments such as the adjacent powder magazine.

Signage

The existing NPS sign on southern side of Flank Road across from Fort Fisher might be amended and relocated to address treatment recommendations proposed for the Fish Hook and Left Flank. The sign which reads "Leaving Petersburg National Battlefield" should be removed from it current position and relocated to Church Road approximately one hundred feet south of the intersection with Flank Road on the eastern side of the northbound lane. There it can advise motorists heading south on Church Road that they have passed the Federal Left Flank and Fish Hook Siegeworks of Petersburg National Battlefield. On the other side of Church Road, facing northbound traffic, a new sign should read, "Entering Petersburg National Battlefield, Federal Left Flank and Fish Hook Siegeworks." A third sign should be erected on the western shoulder of the southbound lane of Church Road, approximately two hundred feet north of the entrance to the Fish Hook Trail. It should announce arrival to the area when facing the southbound traffic and departure to northbound traffic.

Site Constructions

The constructions designed for Fort Fisher are intended to control circulation, increase views, protect resources, and enhance the overall visitor experience. These proposed site amenities will help transform the fort into a more desirable destination. Wooden picnic tables and benches placed on the arrival apron amid shade trees will allow visitors to enjoy a rest area. Trash and recycle bins are to be provided and maintained. The ramped entry walkway and log bridge carries pedestrians, maintenance machinery and lightweight vehicles over the ditch, through the sally port and onto the peneplain, preventing compaction and damage to earthworks. Simple, rustic details are appropriate to the character of the place, without attempting to mimic period construction techniques. On the peneplain, the elevated wooden walk ushers pedestrians and wheelchairs over a dry and secure passage. Spur trails of compacted stone dust over gravel are built above grade and crowned for drainage, providing a solid footing. Both trail systems are free of vegetation and encumbrances.

In the grove, a crib wall of logs taken from the site frame one side of a planting bed for flowering trees. On the other side of the planter a log wall supports a horizontal seat surface of flat sawn, rot-resistant White Oak. Gun ramps and platforms are installed on the northwest and northeast bastions at shallow angles just above grade. These allow access to and views from gun emplacements, yet keep visitors from treading on the historic resources. Rustic log interpretive signposts are installed at important interpretive opportunities. Resting on the center of the northern parapet, a log and timber overlook platform allows visitors to survey the fort's interior as well as the fields of fire from an elevation equivalent to the parapet crest. Providing this substitute vantage point will alleviate the destructive desire of visitors to scramble up to the top of the works. This structure is designed to minimize ground disturbance as all load-bearing posts are carried on 6"x6" pillow blocks of pressure-treated pine. Rustic tripod and sapling fencing, fabricated from trees cleared from the site, is proposed to be placed throughout the fort. The fencing structures, too weak to support a person yet tall enough to prevent straddling, are designed to dissuade most curious visitors from trooping over the earthworks.

FORT WHEATON

This fort holds the distinction of being the only Federal fortification in this region of the park that was not erected by Union soldiers. It was dug by slaves earlier in the war when Petersburg was constructing its own earthen defenses. This redoubt, originally named Fort Archer, was once part of the Confederate, Squirrel Level Line and connected to another fort due north of Fort Urmston referred to on period maps as, "Old Rebel work".

Vegetation

The interior ground of Fort Wheaton is relatively clear of large trees and dense undergrowth. This offers exceptional visibility and a feeling of accessibility to perimeter details and parapets. The interior experience offers the visitor an acute sense of scale and boundary. Following the direction of CBA Alternative 4, Fort Wheaton is to be managed for hazardous trees. Based on the assessment of a certified arborist, those trees found to be risk-prone on parapets, ditches, and peneplain and in range on the fields of fire should be carefully removed. A deep layer of leaf litter covers Fort Wheaton's sandy loam. Areas where this cover is non-existent or too thin to prevent the regeneration of a healthy understory should be prepared for the planting of shade-

tolerant grasses. Parapets and ditches with inadequate leaf cover should be prepared for grass seeding as well, with special attention given to slopes of 1:1 or greater. These should be covered with erosion control blankets after seeding. It is important to include fast-growing nurse grasses in the seed mix to insure quick vegetative cover during the critical transition period following clearing. Consistent with seeding recommendations elsewhere, this area should be replanted with the seed mix found to be most successful during park field trials. A grove proposed on the peneplain is comprised of several large canopy trees and an additional planting of ten Dogwood set into above-grade, log planters (Figure 5.9: Section through Grove, typ). A staggered double row of twenty Eastern Red Cedars is proposed to be planted just west of the fort. This evergreen fence should adequately screen an adjacent residential property from view. The proposed trail and shoulders which leads into Fort Wheaton along Confederate earthworks from Church Road is to be cleared of brush and nuisance vegetation and managed for hazard trees. Open areas that receive sunlight should be planted in shade-tolerant grasses. Trail shoulders should be covered with leaf litter and a layer of shredded bark mulch. A general clearing and clean-up at the Church Road trailhead will announce arrival to the entrance of Fort Wheaton.

Circulation

Most visitors arrive at unmarked Fort Wheaton by car and encounter parking difficulty. Without a designated parking area, visitors are forced to park along the dangerously narrow shoulder of Church Road or often park on a nearby private residential driveway. In an effort to alleviate the parking confusion, a suggested solution would be to develop a cooperative agreement with the private cemetery one-quarter mile west on Church Road. There visitors could be directed to park and walk to Fort Wheaton's access trailhead. Currently the site of the proposed trail along Confederate earthworks is overgrown and impassable. This trail should be cleared and constructed of compacted gravel and a stone dust surface (Figure 5.11: Stone dust trail). The trail would lead directly to an interpretive niche at the northeast bastion, and then turn south to bring visitors to the existing sally port. A section of the trail between the niche and sally port crosses beyond NPS property lines requiring the agency to obtain an easement from current owners. If such access is not possible, an alternative is proposed that will bring visitors to the west from the interpretive niche where they climb to a stile-type crossing over the northern parapet. Park maintenance crews will continue to access the fort via the private residential drive to the west. The preferred scheme where the existing sally port entrance is accessed via a proposed ramp and log bridge, is designed for use by maintenance equipment and lightweight vehicles as well as visitors, and meets ADA requirements. Inside the fort, a looped stone dust trail directs visitors to a historic gun ramp fitted with a protective wooden platform and interpretive niche in the northeast bastion, the optional stile crossing, and the gun ramp/platform on the northern parapet. The trail then continues its circuit through the interior grove where rustic log benches created from trees cleared at Fort Fisher, and log seat walls allow visitors a place to rest and reflect.

Interpretation

The interpretive niche at the northeast bastion greets visitors after their walk along extant Confederate earthworks. Here is an opportunity to discuss the 5th Corp's charge in the Battle of Peebles' Farm, and the history of original constructions along the Dimmock Line. Interpretive signage at the sally port bridge should mention the modification of Fort Archer by Union forces, as well as the role of Fort Wheaton as a secondary defense in the Union effort. From the elevated position on the gun platform in the northeast bastion, a visitor can understand the orientation of the fort to the Dimmock line. On interpretive signage at the peneplain below,

a graphic and written explanation might be given of the extent of southern defenses surrounding Petersburg, and of Fort Wheaton's relative distance from that city.

Site Constructions

The preferred entry, via the Union sally port, is by means of a log bridge spanning the ditch and wooden ramps to meet grade. Simple rustic tripod and sapling fencing will discourage visitors from scrambling into the ditches nearby, and frame the interpretive niche. An overlook platform with a stile type crossing will allow visitors to cross the northern parapet and enter the fort if the preferred entry route is not possible. Inside the fort, a trail constructed of compacted gravel and stone dust, slightly crowned for drainage leads the visitor along rustic log crib walls and seat walls proposed for the interior grove. The log crib walls should be constructed of cedar logs while the seat surface should consist of rot-resistant White Oak (Refer to notes in Figure 5.9: Section through grove). Two above grade gun ramps and platforms are proposed for the northeast and northern parapets. From this vantage point, views of the fort's interior, earthen details, and out to the Dimmock Line and fields of fire can be obtained.

Signage

Currently, Fort Wheaton is easily bypassed by park visitors as no signage exists along Church Road to announce an access point. A pair of concrete boundary markers defines the thin strip of park property leading to the fort. Following implementation of these proposed site interventions, proper signage should be erected along both sides of Church Road identifying the fort. A parking area should be designated and sign-posted as well. These minor enhancements will facilitate visitation to this site.

FISH HOOK SIEGEWORKS: BATTERY 27, FORT WELCH, FORT GREGG

ACCESS TRAIL

Opposite the western parapets of Fort Fisher, a wide access trail leads from the shoulder of Church Road to the Fish Hook Siegeworks. This entrance should be marked by a planting of six native Dogwood trees, three flanking each side. The existing log barrier should remain to prohibit entry of unauthorized vehicles, but a narrow cutout to the south is needed to allow unimpeded pedestrian flow leading to the main trail. This entrance should be properly furnished with a mounted trail map to familiarize visitors with the site. The remote location of these western siegeworks has eluded popularity and currently, most visitors are unaware of historic resources sequestered in this range of the park. The rare enthusiast who ventures out in the Fish Hook will be rewarded with a sublime experience. This area still evokes a wartime likeness, producing strong feelings of apprehension and surprise as one follows along rifle pits and breastworks punctuated by steeply-profiled fortifications which seem to erupt from the forest floor. Few places in the park offer this affinity with the past, a time when fields and woodlots were found in a peaceful, undisturbed condition.

The existing Fish Hook access trail runs for 550 yards to Siege Battery 27. Ten to twelve feet wide and covered in a thick layer of duff, the trail carves a cathedral-shaped void through a strip of mixed species forest. A continuous line of earthworks averaging three feet tall comprise its northern margin. At intervals, the forest opens up to views of fields which lay beyond the works, duplicating the open character of the historic fields of

fire. These slumped parapets and swollen ditches should be managed for hazard trees, and selectively thinned of aggressive vegetation to encourage a greater diversity of species. The proposed landscape treatment will help foster a feeling of traveling behind the lines from one fort to another under protection of the Union fortifications. An interpretive niche is placed a few hundred feet down the trail from Church Road. At this location, a discussion of these invaluable infantry works connecting fortifications and protecting an extended line is appropriate. Encumbrances, bare and pot-holed sections of this trail should be repaired with soil and a thick layer of shredded bark mulch. The surface should be slightly crowned to facilitate drainage and possible compaction from passing emergency vehicles and park maintenance equipment. The privately owned, adjoining properties on either side of the NPS Fish Hook parcel are agricultural, mid-stage old field and successional forest tracts. The character of these lands adds much to the overall setting at the Fish Hook Siegeworks, effectively buffering parkland from development. To insure the existing setting, feeling, and character of the Fish Hook property, the adjacent parcels should be protected. The National Park Service may pursue the acquisition of "less-than-fee" scenic easements on the parcels abutting current park holdings. If this is not realizable, a campaign encouraging present owners to secure conservation and/or agricultural easements would insure the landscape integrity and preserve this valuable buffer and viewshed.

BATTERY 27

Vegetation

The landscape of Battery 27 is densely overgrown obscuring the landscape features from view. Although the selected CBA Treatment Alternative recommended for Battery 27 is to, "manage for hazard trees," it is important to mention that this site will benefit significantly by selective pruning and clearing. Currently a variety of tree species stand precariously on the parapets, traverses, peneplain, and ditches of this open sided work, including specimens of Ailanthus altissima which rise to fifty feet. A dense blanket of poison ivy, briar, and honeysuckle covers the ground plane. To facilitate an appreciation and better understanding of Battery 27, this shrub layer, consisting of aggressive species should be thinned and managed to encourage a greater diversity of woodland species. Promoting a lower growing ground cover will accentuate the high relief and sharp angles of Battery 27. Consideration should also be given to retaining existing American Holly and Eastern Red Cedar as sentinel trees, which pose no threat to the historic earthworks, and will provide scale and visual interest throughout the year. Open areas devoid of adequate leaf litter should be protected with erosion control blankets on slopes greater than 1:1 and planted with shade-tolerant grasses until the slope can be colonized by native understory species. The peneplain should be planted with grasses in open areas as well, to help define the unique spatial characteristic of this fortification. Proposed plantings of dogwood trees cluster at each confluence of the stone dust trail, marking a formal entrance from either direction along the wider Fish Hook trail (Figure 5.4: Proposed Site Plan of Battery 27).

Battery 27's footprint bears closely on NPS boundary lines established in the early 1930s. The encroaching forest populates fields of fire and obscures views from the work to Fort Welch, its strategic southwest neighbor. Managing hazard trees and selective thinning of canopy, understory trees and shrub layer up to the property line will create a margin of open space to offset escarpments from forest cover and help visitors to visualize opposing terrain from behind the earthwork's formidable defenses.

Circulation

Battery 27 is situated directly alongside and parallel to the Fish Hook trail. Its orientation is easily understood as a continuum of the siegelines, and its immediate accessibility encourages a visitor to mount the parapet and peer beyond into the northern terrain. Since Battery 27 is an unenclosed earthwork, its visitor sequence is laid out as a simple detour off the existing access trail. When approaching from Church Road, a proposed stone dust spur trail branches off northward towards the earthwork a few yards past the easternmost escarpment. An interpretive wayside is placed at this intersection, highlighted by a proposed planting of flowering dogwood, *Cornus florida*. The smaller foot trail leads visitors close by the northern traverse where it continues its arc west toward the northwestern hinge of Battery 27's footprint. Here, an elevated overlook which conforms to this angle is proposed to sit atop the parapet. From this vantage, visitors are afforded excellent views of fields of fire as well as the historic arrangement of gun positions, traverses and peneplain. An interpretive sign borders each side of the overlook entrance stair. The proposed trail continues from this interpretive niche in a southerly direction through an interior grove and then reconnects with the wider Fish Hook trail. This intersection is also marked with a dogwood planting.

Interpretation

As in previous fortifications of the Federal Left Flank, the proposed site plan of Battery 27 is intended to portray the defenses and experiences of the Union army. This effect is garnered from interpreting the protected side of a formidable escarpment with an obviously vulnerable back. Such an orientation communicates a quick understanding of the siege battery concept. Traverses that flare off the facets of the leading edge are well-defined and prominent. From a position on the proposed parapet overlook, one senses a command of the terrain and protection from incoming fire. This can be explained in the interpretive signage at the base of the parapet overlook, along with the arrangement and function of traverses, gun positions and the asymmetrical articulation of a work so essential to defending a critical area of terrain. The interpretive wayside at the trail intersection may appropriately discuss the history and ad-hoc development of Battery 27 in response to the sudden Confederate build-up opposing the vulnerable segment of the Federal line. Historically, this fortification stood at the edge of Pegram's farm fields and held a clear view of the open terrain to the northwest. This can be portrayed perhaps through the use of Colonel Michler's maps. Since there are no direct sight lines to Fort Welch, visitors will need to consult interpretive media to understand this strategic connection.

Site Constructions

With the exception of the stone dust trail loop and proposed plantings of dogwood trees within the grove and at trail entrance intersections, proposed site construction at Battery 27 is limited to the angled parapet overlook. Accessed by a stair, and designed to trace the earthwork's angle, this structure protects the resource while providing the visitor an elevated prospect with desirable views of surrounding terrain, significant surviving features, and an understanding of the battery's defensive footprint.

FORT WELCH

Continuing along the Fish Hook access trail towards the southwest is Fort Welch. This is the first enclosed fort encountered deep in the woods, far removed from the hum and distraction of twentieth century development. Fort Welch has been described as the finest surviving earthwork in this region of the park. Its

sheer parapets on five sides dive into deep trenches, which in some areas are filled almost year-round with tannic black water. The combination of sharp relief, standing water and densely tangled vegetation makes this fort virtually impenetrable (Figure 5.4: Proposed Site Plan of Fort Welch).

Vegetative Treatment

To transform Fort Welch into a visible interpretative site and to protect the integrity of its valuable surviving features, a minimum of impacts are proposed. The treatment initiatives proposed during the June 1998 CBA work session, suggest that Fort Welch should be left forested but managed for hazardous trees. Clearing a hazard tree buffer beyond Fort Welch's parapets to the NPS boundary line, and managing for aggressive scrub and nuisance vegetation is further proposed to encourage a greater diversity of plant species. On the fort's parapets, ditches and peneplain, hazard trees should be phased for removal within three years. Deadfall should be cleared from areas proposed for visitor circulation. All open areas devoid of adequate leaf litter within the fort and on the earthworks should be planted with shade-tolerant grasses and left to colonize with native woody plants. Uncovered slopes with a grade of 1:1 or greater remain vulnerable to erosion and should be protected with erosion control blankets and planted in shade tolerant grasses.

Circulation

A log bridge and ramp of similar design proposed at Fort Fisher will provide access to Fort Welch from the Fish Hook trail. Located at the original sally port, this structure will accommodate visitors as well as park maintenance personnel and lightweight vehicles. When arriving at the interior from the bridge ramp, the wooden walkway intersects with a stone dust loop trail configured in the shape of an expanded figure-eight. To discourage off-trail access, rustic fencing is proposed at intervals where landform features meet grade on the peneplain. The intent here is to bring visitors close to an appreciable view of gun ramps and platforms, magazines, traverses and embrasures, without tempting them to climb over the works. Halfway into the first loop in the northeastern quadrant of the fort, a wooden ramp and gun platform is proposed. This structure would allow views over Welch's tall parapets designed to protect the landform beneath. Continuing on the loop trail, pedestrians are directed past another earthen ramp before the trail crimps inward, skirting the base of the fort's large magazine. Once past the magazine, the trail curves again to face a second wooden gun ramp and platform which conforms roughly to the shape of its host landform. From here visitors can view fields of fire to the northwest and survey the parapets, peneplain and arrangement of defensive landforms within this well preserved fortification. As the trail returns toward the entry ramp, a narrow path exits, leading toward a notch in the southern bastion. A rustic log bench is located in this shaded space intended for rest and reflection.

Interpretation

An interpretive wayside is proposed at the entrance to the fort aside the entry ramp. Here a description of events at Peebles' Farm leading to construction of the fort on the margin of Federal territory should be displayed. A mention of a fast track, seven day construction timetable, including an original line drawing of Union army engineers, would aid visitors understand of the extant earthwork. Once inside the fort, an interpretive niche is proposed at the base of each constructed gun ramp and platform. Explanations regarding artillery batteries and ordnance on this western-most Federal frontier can be offered at these locations, along with statistics on Fort Welch's impressive escarpments. Specifically, on the northwestern gun platform, a

narrative and image of the nearby Pegram house ruins can be displayed, graphically placing this exceptionally preserved redoubt in an historical frame.

Site Constructions

Rustic tripod and sapling fences flank either side of the entrance apron, funneling all approaching pedestrians over the wooden ramp and log bridge. This fencing is also proposed at strategic locations inside the fort to discourage curious and adventurous visitors. Gun ramps are constructed using a minimum impact design, resting on pillow blocks at grade. Likewise, a low impact, crowned stone dust trail constructed above grade organizes interior circulation. A final site construction consists of a simple log bench fabricated from large oak timbers cleared from Fort Fisher.

Signage and connections

Leaving Fort Welch, just beyond the southern bastion a rarely used agricultural road runs due west beyond the park boundary into a pine forest, eventually leading to the former site of the Pegram House. Beyond this intersection a visitor must make a left turn to follow the curve of the Fish Hook. Further along another road trace heads southwest. This random collection of sylvan byways causes confusion for the visitor. A directional marker with orientation is necessary here to direct visitors onward to Fort Gregg and to keep them within NPS property. Following a few paces along the Fish Hook trail, rifle pits re-emerge in the underbrush, providing a familiar datum of earthen defenses that guide explorers of this remote region to its extremity, Union Fort Gregg. A few hundred yards before arriving at Fort Gregg, the trail enters lowland and crosses a perennial stream. A recently constructed bridge should be extended to provide dry crossings during intervals of high water.

Forest cover in this area is mature with a higher canopy and sparse understory. Sightlines are good and the trail is well marked and easily navigated due to recent maintenance. The surface should be supplemented in areas with soil and shredded bark mulch, and managed for hazard trees, limbs and nuisance vegetation to preserve its pristine wooded character. Rifle pits and infantry parapets are covered with an adequate layer of leaf litter yet should be routinely cleared of aggressive nuisance vegetation to encourage a greater diversity of species in the area.

FORT GREGG

Fort Gregg stands as an outpost in the woods of the Fish Hook. This outlying fort, only found among dense woods and mature high-canopied forest setting, provides long sightlines into surrounding terrain. For a graphic representation of the following treatment recommendations refer to Figure 5.3: Proposed site plan for Fort Gregg.

Vegetative Treatment

Fort Gregg is grown up with tall Pines, Oak and Tulip Poplars with a mixed understory consisting of Sweet Gum saplings, *Liquidambar styraciflua*, and occasional Cherry, Red Cedar, Dogwood and Holly. Earthworks and many areas on the peneplain are covered in a deep cushion of duff. The fort is scheduled for management of hazard trees according to CBA findings. A selective understory thinning, mainly of a profusion of sweet

gums, and a clearing of aggressive shrubs will encourage a greater diversity of species in this area and open the fort's interior for uninterrupted views. American Holly, Cherry, Cedar and Dogwood should remain, since these trees offer shade, scale, and beauty and are easily managed. Young Sweet Gums should be carefully selected to be retained as specimen trees. With the proposed partial thinning of trees, open areas of bare soil receiving partial sunlight should be planted in shade tolerant grasses for erosion protection, and left to recolonize with native woody plants. Large trees growing on dentate faces must be carefully removed to prevent damage from storm induced wind-throw and to reestablish a clear profile for successful interpretation of this fort's unique landforms. Large unhealthy trees in fields of fire within threatening range of earthworks should be removed, while those out of range should be retained for wildlife habitats. After clearing operations on earthworks, any bare soil areas should be amended followed by seeding with shade-tolerant grasses and the installation of erosion control blankets on any slopes greater than 2:1.

Circulation

Since the trail to Fort Gregg has been recently cleared, unencumbered site access provides a valuable experience of 'movement behind the lines.' When approached from a northerly direction, the fort's steep parapets rise dominantly from the surrounding landscape. The access trail skirts the northernmost bastion and parallels the rear eastern exposure where visitors enter the fort's interior through the historic sally port via an existing land bridge. A proposed simple, meandering loop trail of stone dust will circulate visitors to relevant sections of the interior and provide access to significant features. Movement originating at the eastern sally port is directed toward Fort Gregg's more important western exposures.

Just past the fort's magazine a short stem trail leads off the primary trail to the northwest face where an interpretive niche and parapet overlook are to be located. From this elevation on the parapet crest the configuration and details of Fort Gregg are well understood. Returning to the trail and continuing south, it then passes a shaded wayside where a rustic log bench can be found. Further along, an interpretive niche is set opposite a wooden gun ramp and platform which straddles one of three saw-toothed landforms facing western terrain. Here, visitors can survey the prominence of Fort Gregg relative to 180 degrees of opposing terrain, as the landscape drops off significantly from the northwest to southeast. The trail then returns to the sally port in the eastern facade.

Interpretation

The proposed interpretive signage niche set outside Fort Gregg's entrance also establishes a terminus of the Fish Hook trail. It is important to mention here that Fort Gregg was dug on high ground beyond the western fringe of Peebles' Farm to maintain a critically defensible position. This vulnerable leading edge of the Union lines faced great exposure to a possible enemy flanking attack. At this point these lines of entrenchments and fortification turned, and then doubled back in an easterly direction, protecting the interior camps from the south. Considerable slashing of the surrounding forest had occurred in this area to clear fields of fire as well as access to camps. This can be understood when referencing the current agricultural field to the east. The Signal Tower was most likely visible from Fort Gregg across this field. Inside the fort, two interpretive areas should discuss the unique aspects of earthen defenses found at this site, the degree of enhanced military engineering by this late stage of the war and the efficiency and value of articulated works when defending large stretches of terrain. A mention of adjacent Fort Welch to the north and Fort Sampson to the distant south is valuable in

understanding the context of Union army occupation, and adequately portrays how the Fish Hook is but a remnant of a vast network of Federal positions which once marked this landscape.

Site Construction

The constructed elements designed for use at Fort Gregg have been proposed for other sites within the Federal Left Flank and Fish Hook siegeworks and described in previous passages. A minimum of intrusion at Fort Gregg is proposed and all constructions are intended to utilize minimum impact building techniques. Archaeological resources will be further protected by these low impact interventions. An above grade stone dust trail organizes circulation and allows access to a wooden parapet overlook and an at grade wooden gun ramp accessing a gun platform. Other site amenities include a rustic log bench fabricated from oak timbers cleared from Fort Fisher, and rustic, tripod and sapling rail fencing placed across sensitive thresholds to deter trespassing on the fort's significant features.

CULTURAL LANDSCAPE REPORT FOR THE FEDERAL LEFT FLANK AND FISH HOOK SIEGEWORKS - PETERSBURG NATIONAL BATTLEFIELD					

T	ANDSCAPE	PREATMENT	۰

FIGURES - LANDSCAPE TREATMENT

CULTURAL LANDSCAPE REPORT FOR THE FEDERAL LEFT FLANK AND FISH HOOK SIEGEWORKS - PETERSBURG NATIONAL BATTLEFIELD				

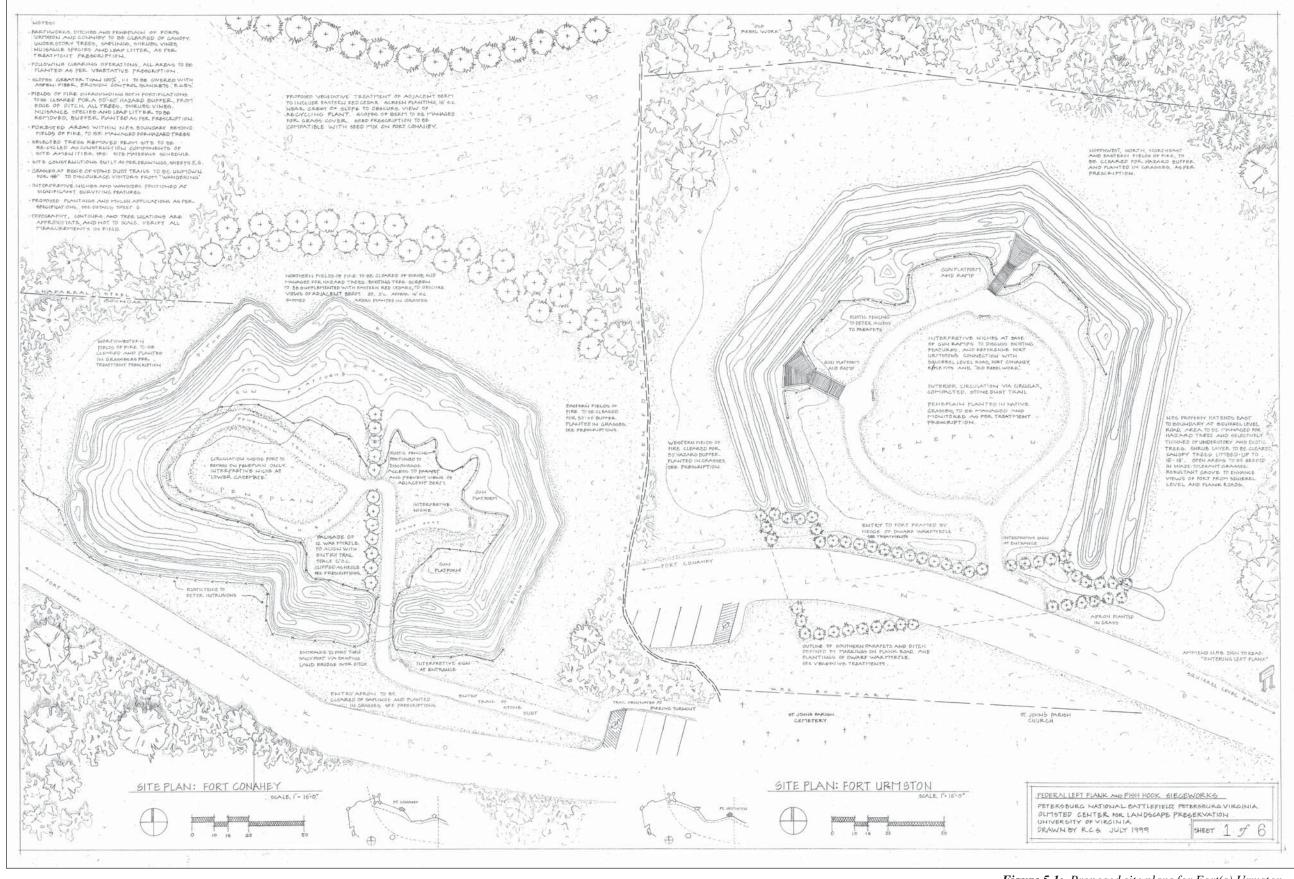


Figure 5.1: Proposed site plans for Fort(s) Urmston and Conahey.

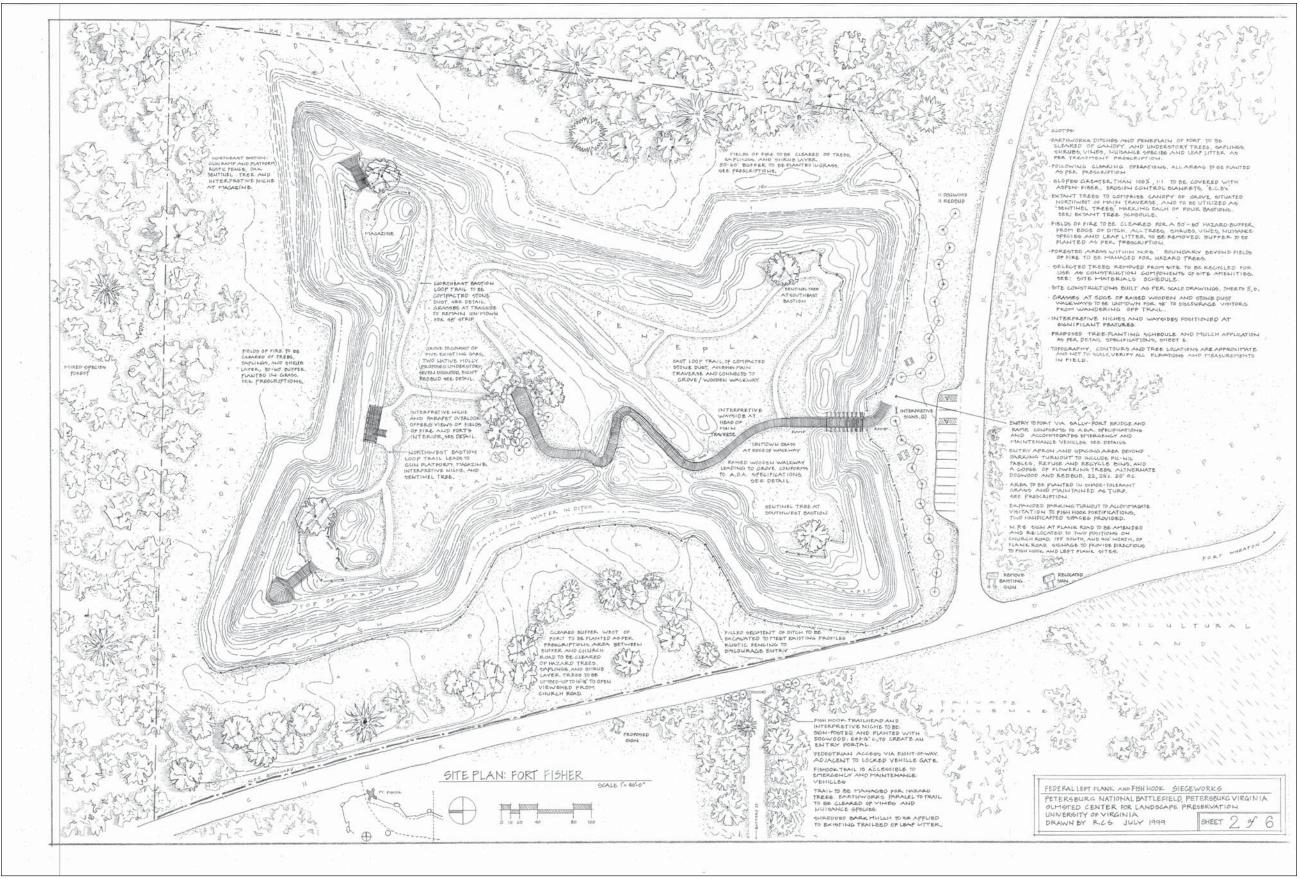


Figure 5.2: Proposed site plan for Fort Fisher.

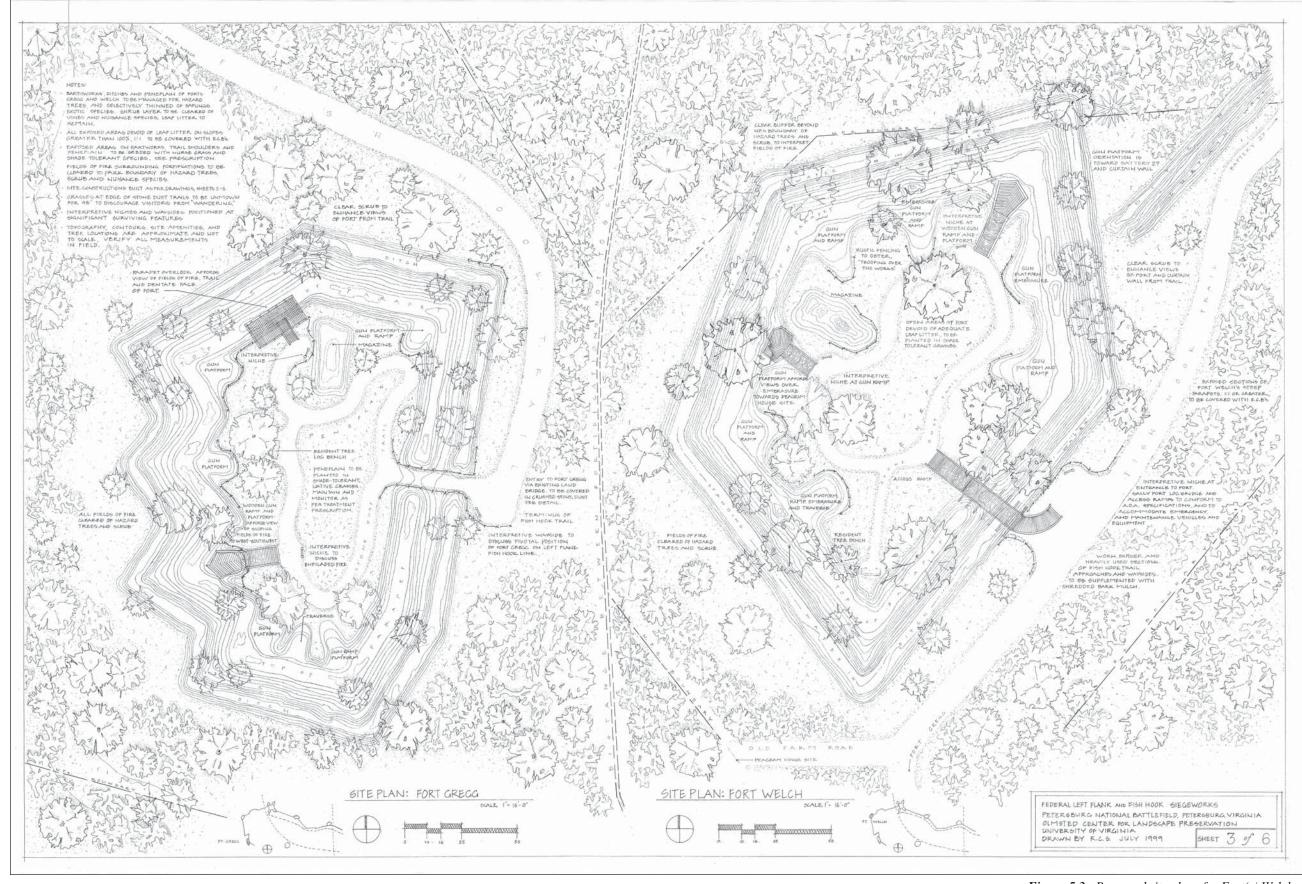


Figure 5.3: Proposed site plans for Fort(s) Welch and Gregg.

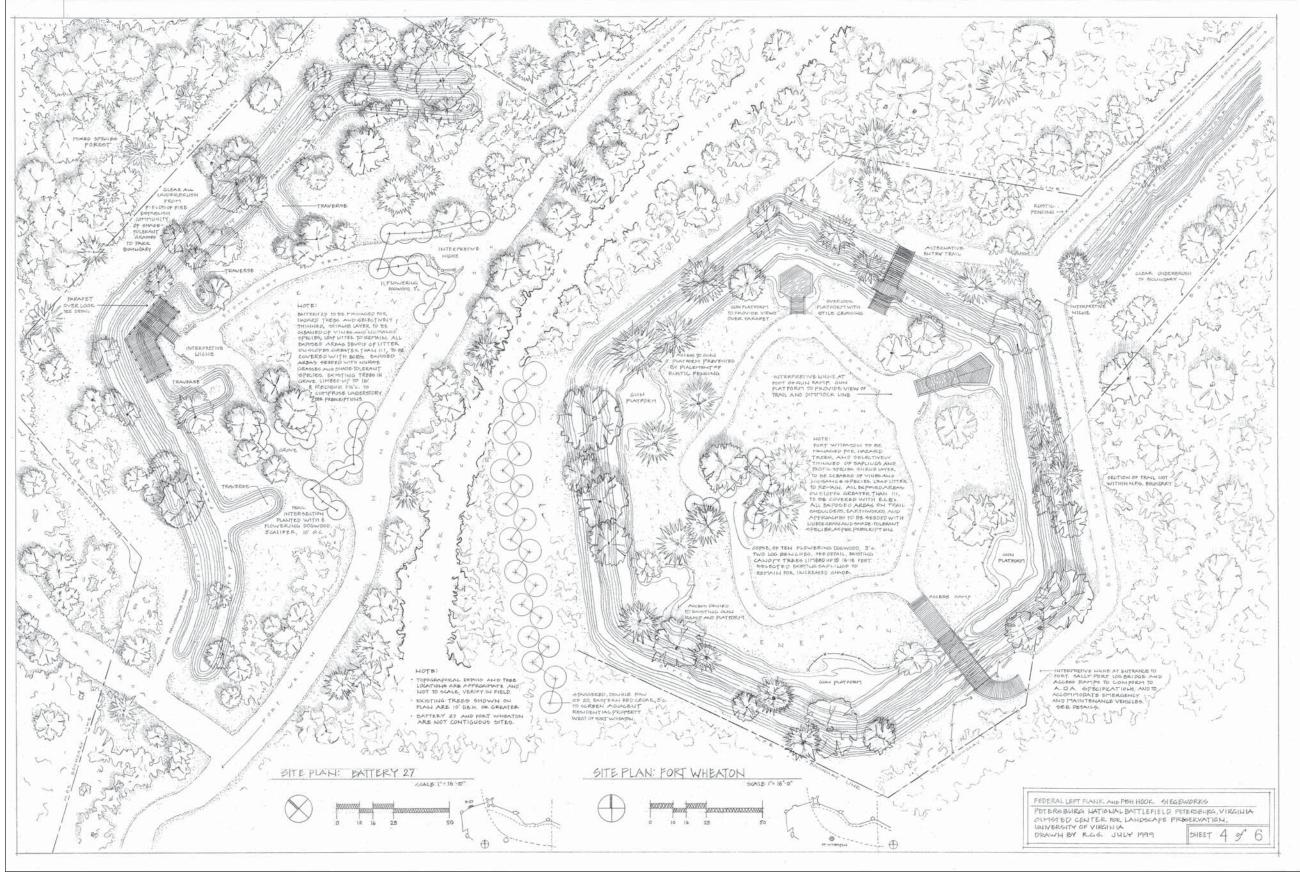


Figure 5.4: Proposed site plans for Battery 27 and Fort Wheaton.

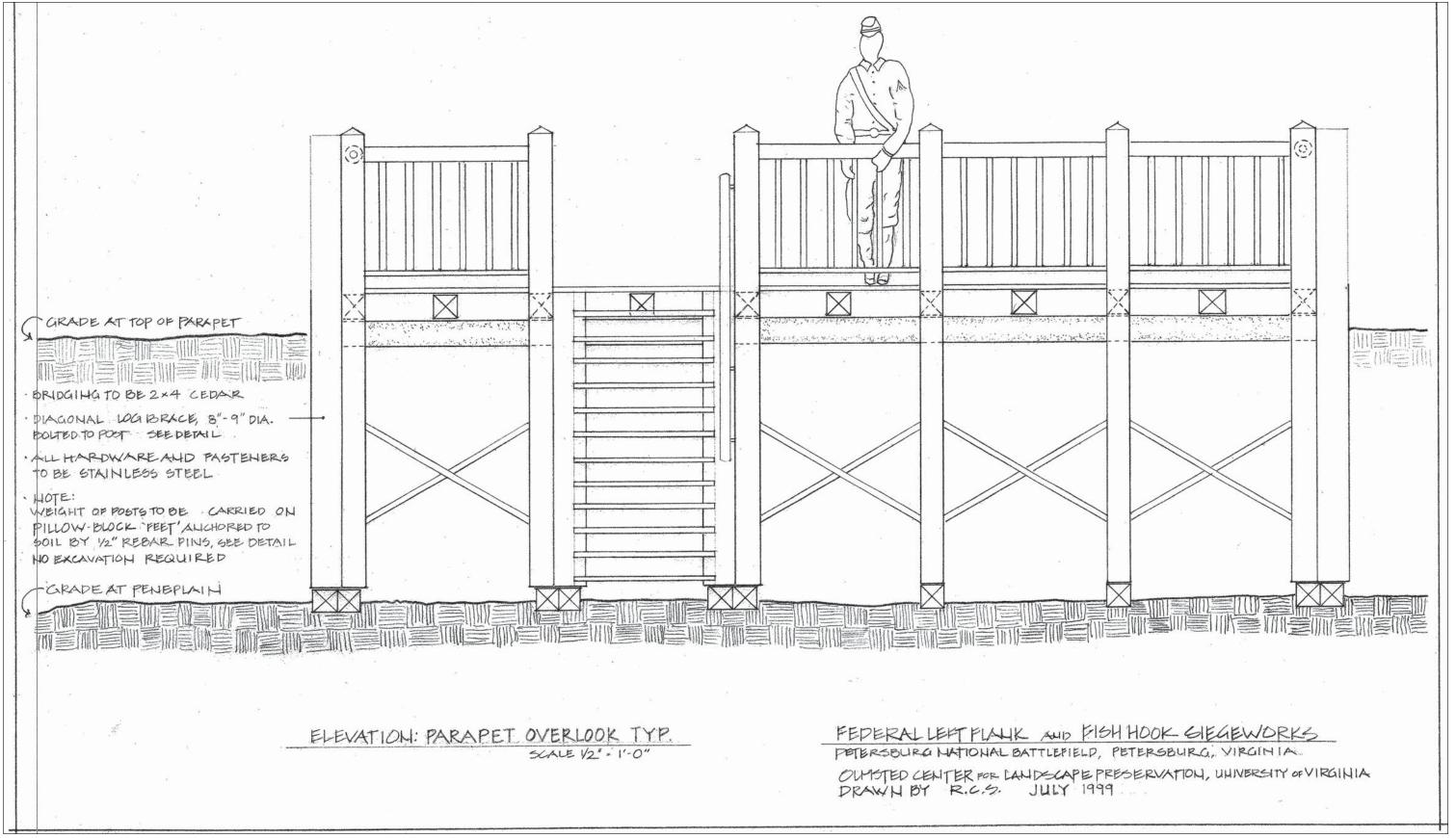


Figure 5.5: Proposed elevation of parapet overlook.

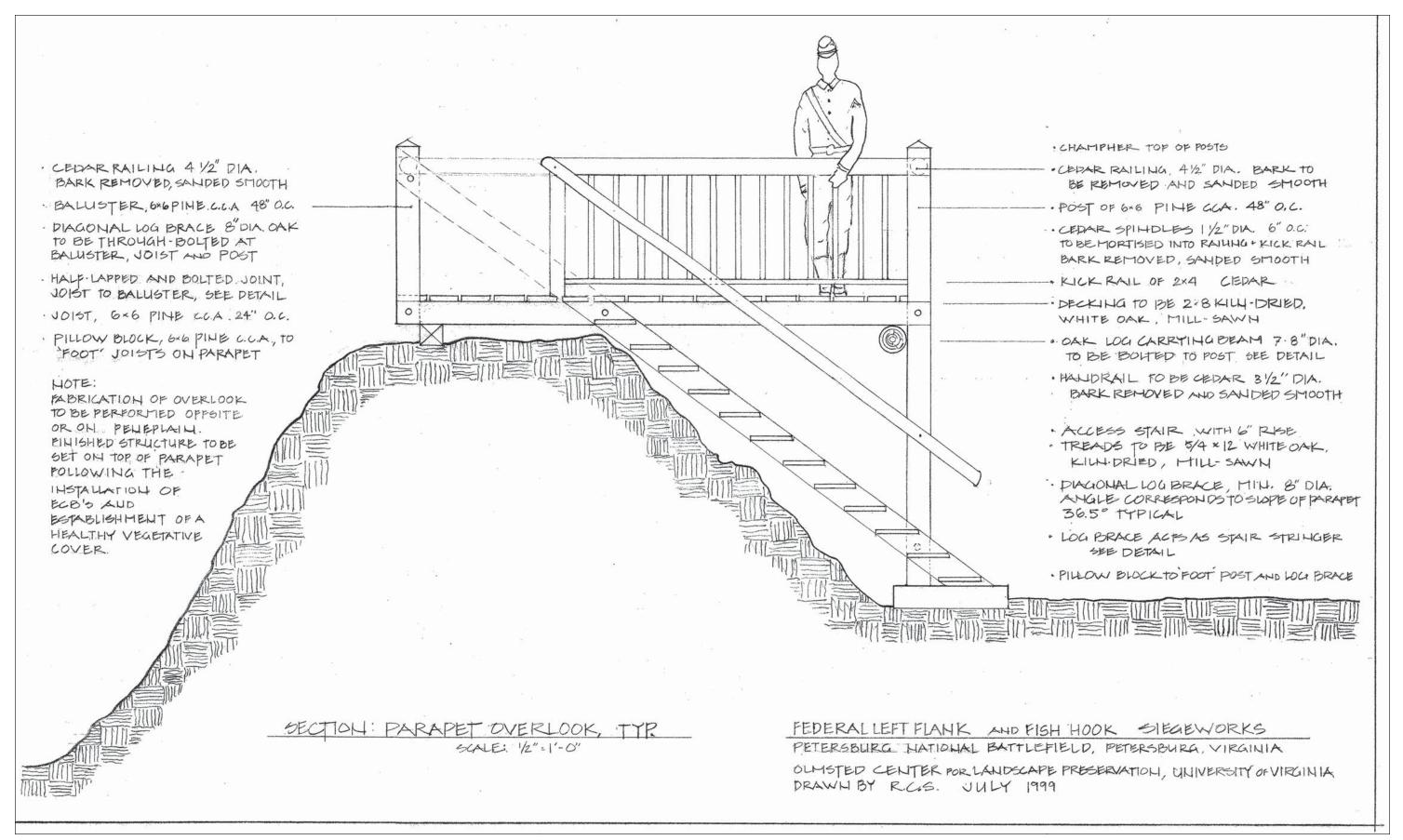


Figure 5.6: Proposed section of parapet overlook.

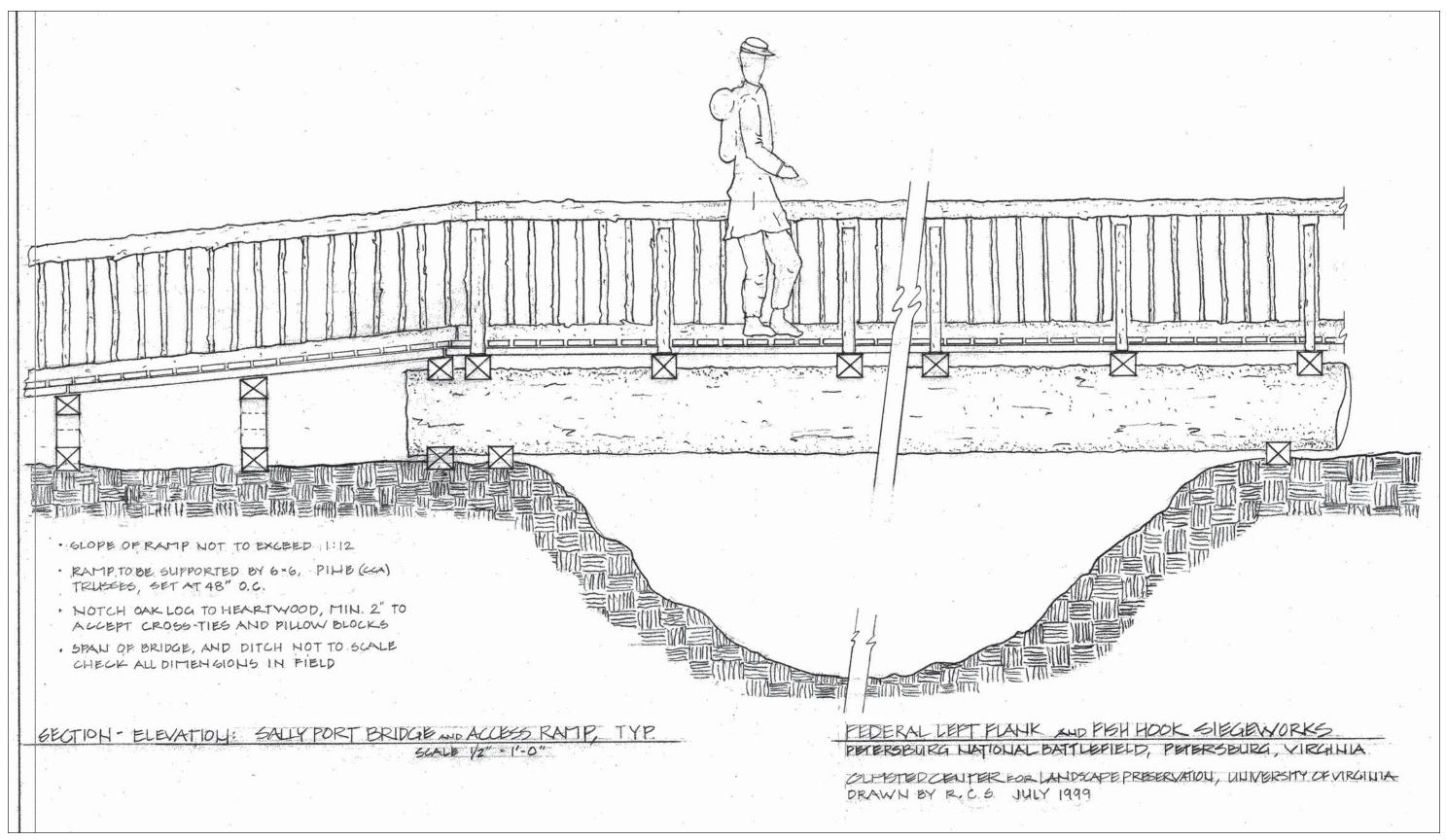


Figure 5.7: Proposed section-elevation of sally port bridge and access ramp.

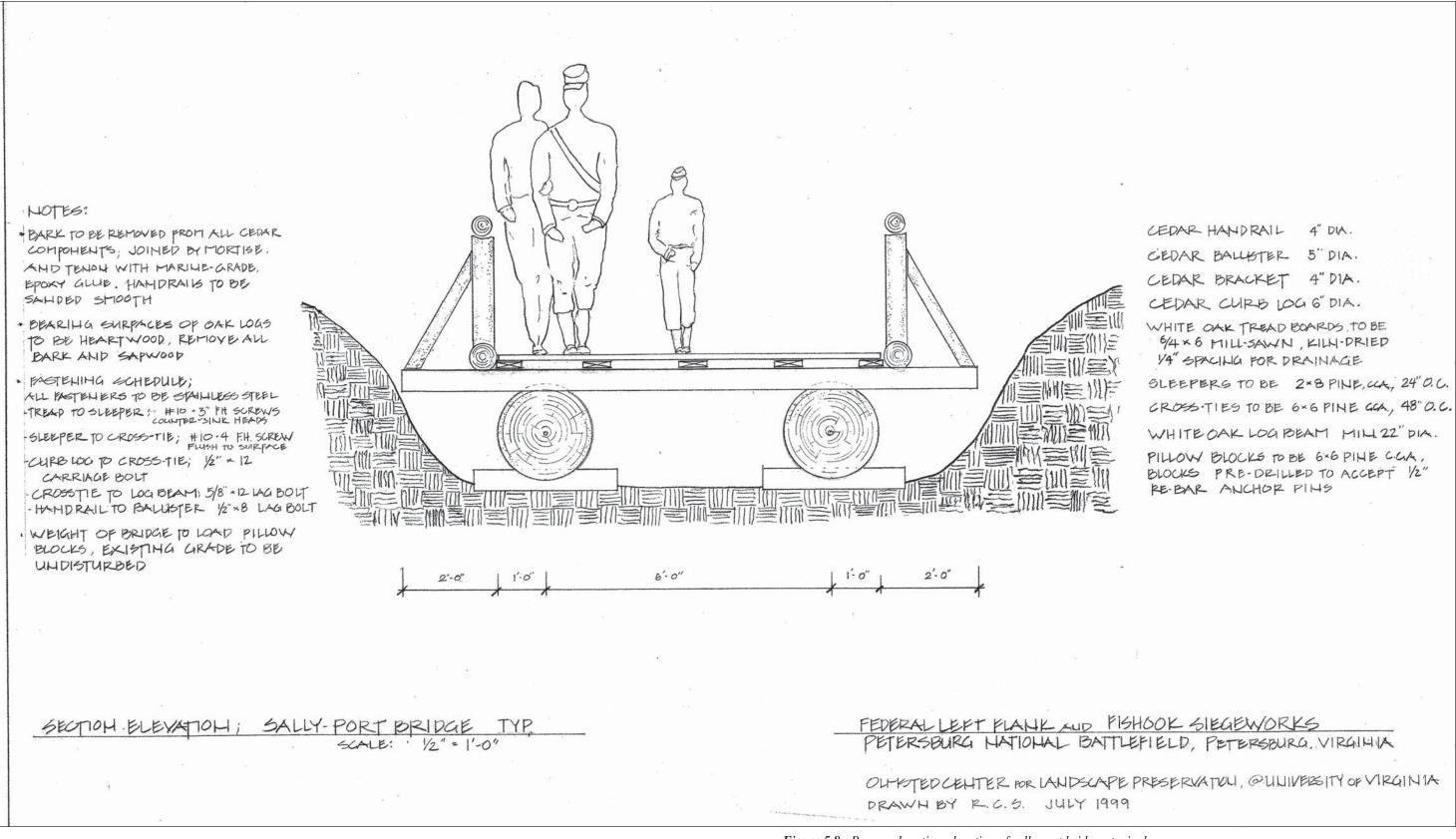


Figure 5.8: Proposed section-elevation of sally port bridge - typical.




Figure 5.9: Proposed section through grove, Fort Fisher and typical.

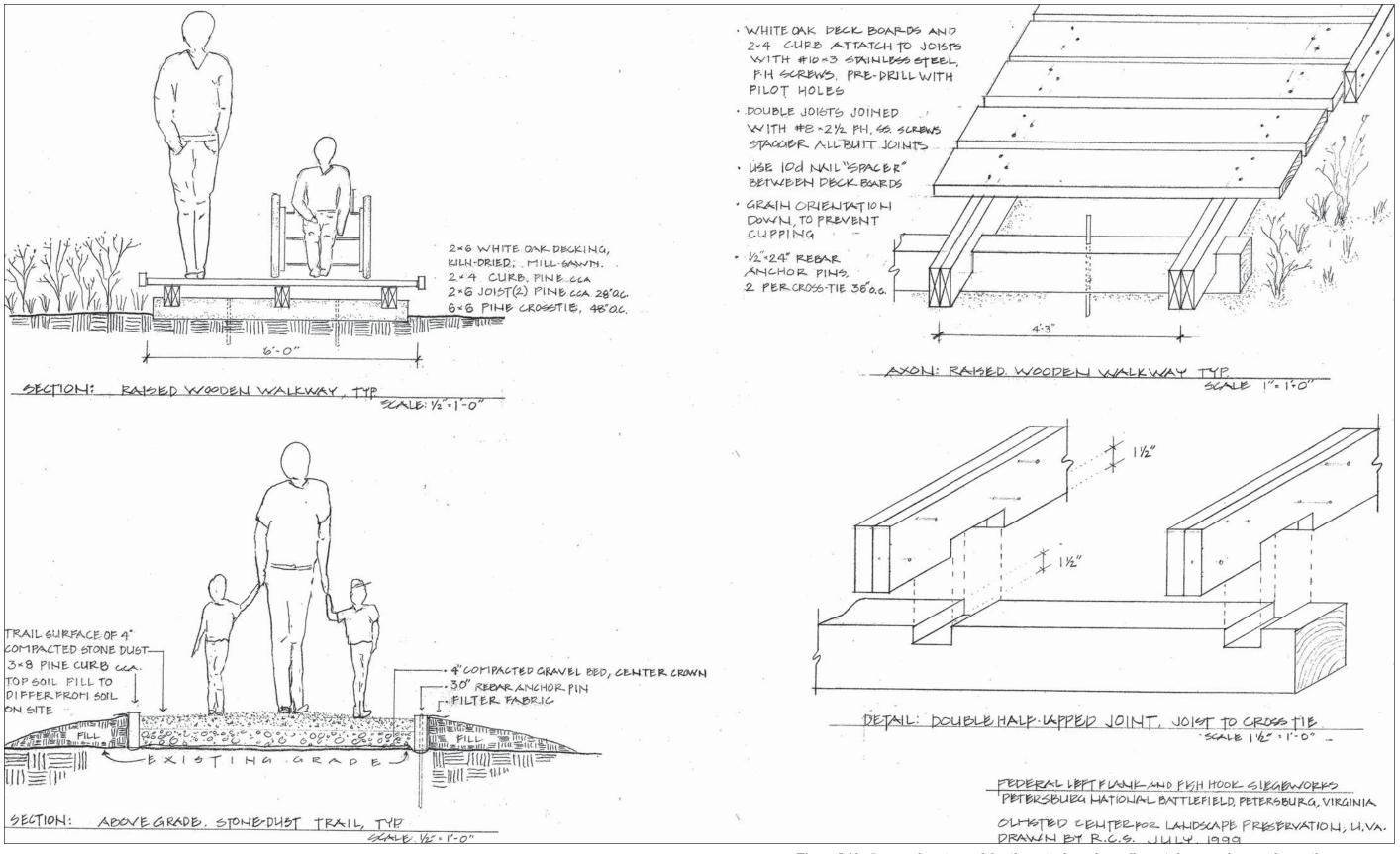


Figure 5.10: Proposed section and details - raised wooden walkway / above-grade stone dust trail.

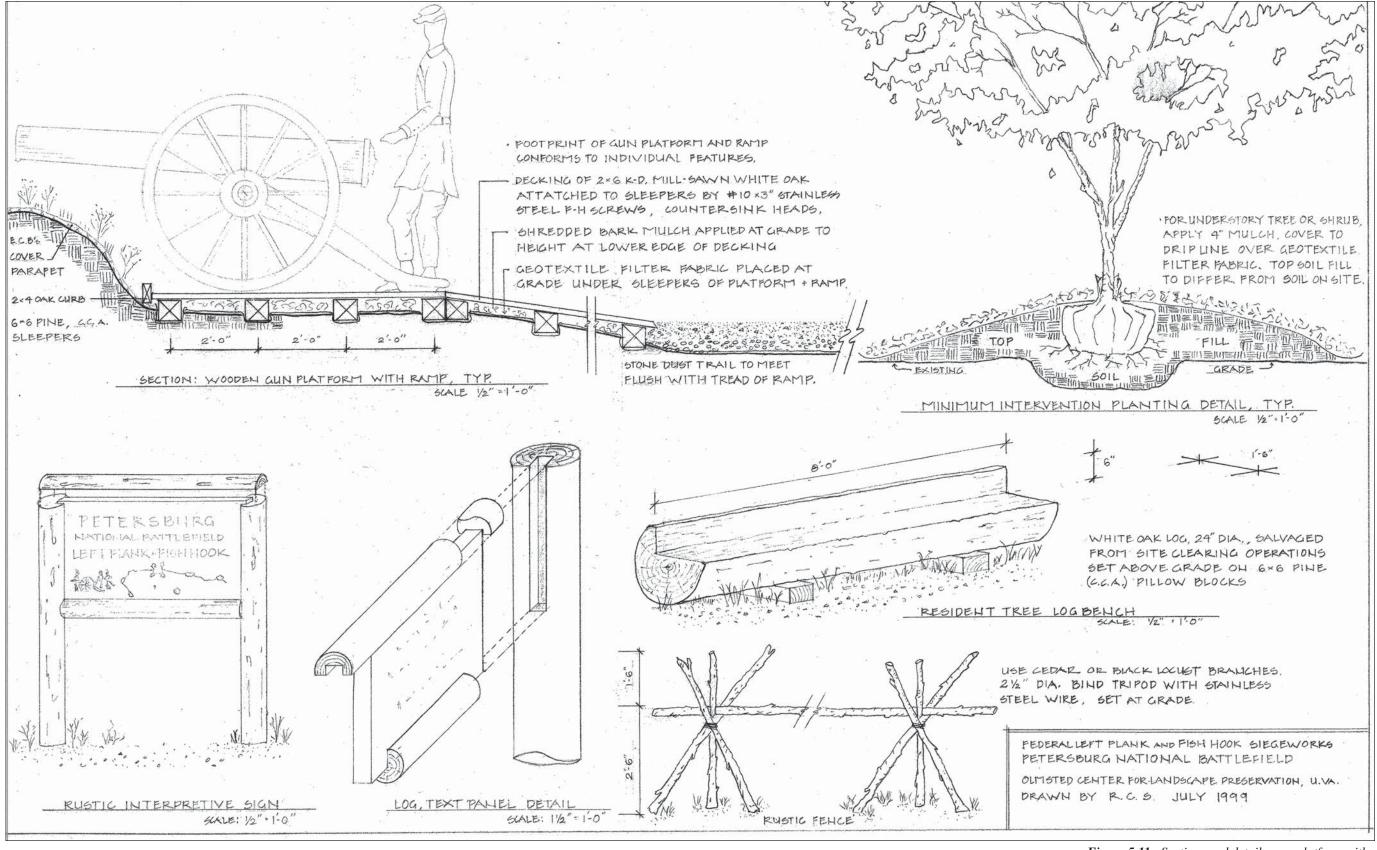


Figure 5.11: Sections and details, gun platform with ramp to stone dust trail, min. disturbance planting detail, log bench, sign, fence.

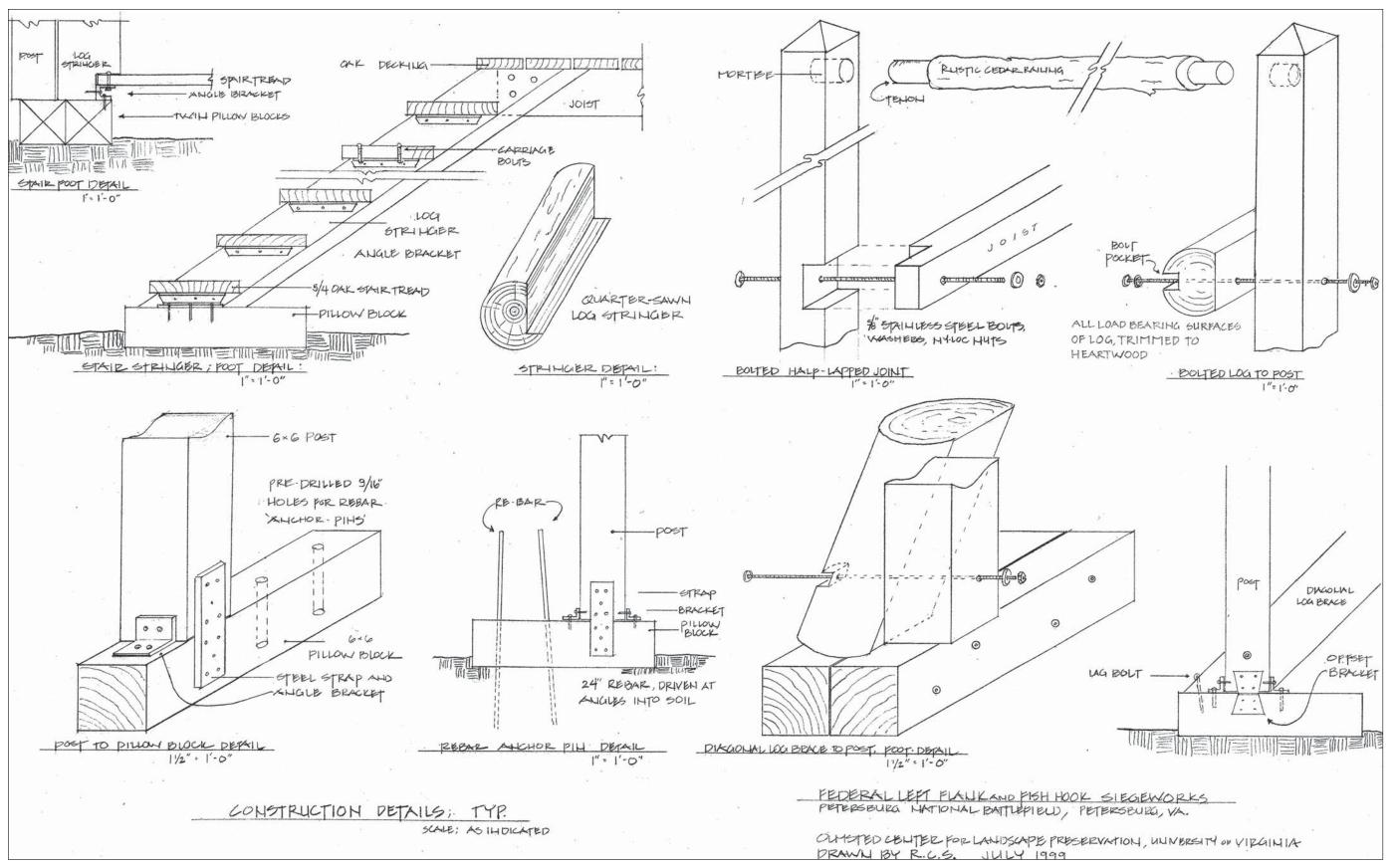


Figure 5.12: Proposed construction and joinery details.

Sources

- Adams, George Washington. *Doctors in Blue, The Medical History of The Union Army in The Civil War*, Louisiana State University Press, Baton Rouge and London 1980.
- Agassiz, George R., ed. *Meade's Headquarters*, 1863-1865: Letters of Colonel Theodore Lyman from the Wilderrness to Appomattox. Boston: Atlantic Monthly Press, 1922.
- Bacon, Benjamin W. Sinews of War How Technology, Industry, and Transportation Won The Civil War. Novato, California: Presidio Press, 1997.
- Benson, Susan Williams., ed. *Berry Benson's Civil War Book, Memoirs of a Confederate Scout and Sharpshooter*, Athens, Georgia: University of Georgia Press, 1962.
- Boatner, Mark Mayo III. The Civil War Dictionary, New York: David McKay Company, 1959.
- Bonn, Richard. *Civil War Letters of Richard Bonn 205th Pennsylvania Infantry*, Aldermann Library, Special Collections, MSS 11418; diary entries of October 17, 30, 1864.
- Boritt, Gabor S., ed, Lincoln's Generals. New York: Oxford University Press, 1994.
- Brooks, Stewart. Civil War Medicine. Springfield, Illinois: Charles C. Thomas, 1966.
- Calkins, Chris M. *The Final Bivouac*, *The Surrender Parade at Appomattox and the Disbanding of the Armies*, *April 10- May 20, 1865*, Lynchburg, Virginia: H.E. Howard, 1988.
- Chapman, G.P. Grass Evolution and Domestication. Cambridge, United Kingdom: Cambridge University Press, 1992.
- Chapman, G.P. The Biology of Grasses. Wallingford, United Kingdom: CAB International, 1996.
- Conway, Martin R. *A History of Petersburg National Military Park*, 1957-1982. Washington D.C. Department of the Interior, National Park Service History Division, 1983.
- Current, Richard Nelson. *Arguing With Historians, Essays on the Historical and the Unhistorical*. Middletown, Connecticut: Wesleyan University Press, 1963.
- Daniel, Dr. W.H. and Dr. R.P. Freeborg. Turf Managers' Handbook. Cleveland, Ohio: Harvest Publishing Company, 1979.
- Darke, Rick., ed. Royal Horticultural Society Manual of Grasses. Portland, Oregon: Timber Press, 1994.
- Davis, William C. Stand in the Day of Battle, Vol. 2 The Imperiled Union 1861-1865, Garden City, New York: Doubleday and Company, 1983.
- Dickerson, John and Brent Wark. *Vegetating with Native Grasses in Northeastern North America*. Washington D.C.: U.S. Department of Agriculture, Natural Resources Conservation Service, Plant Materials Program, 1998.
- Flint, Charles. A Practical Treatise on Grasses and Forage Plants. New York: A. O. Moore Agricultural Book Publisher, 1858.
- Floyd, Dale E. and David W. Lowe. Civil War Sites Advisory Commission, Report on the Nation's Battlefields, Technical Volume II: Battle Summaries. Washington, D.C.: National Park Service, revised 1998.
- Fox, William F. Regimental Losses in The American Civil War 1861-1865, Albany, New York: Albany Publishing Company, 1889.
- Freeman, Douglas Southall. Lee of Virginia, New York: Charles Scribner's Sons, 1957.
- Freeman, Douglas Southall. Lee's Dispatches, Unpublished Letters of General Robert E. Lee, C.S.A. to Jefferson Davis and the War Department of the Confederate States of America 1862-65 New York: G.P. Putnam's Sons, 1957.
- Freeman, Douglas Southall. R. E. Lee A Biography, Volume I, Volume III, New York: Charles Scribner's Sons, 1934, 1935.
- Freemon, Frank R. *Gangrene and Glory: Medical Care During the Civil War*. Madison, New Jersey: Fairleigh Dickenson University Press, 1938.
- Gardner, Alexander. Gardner's Photographic Sketchbook of the Civil War. New York: Dover Publications, 1959.
- Gray, Donald H. and Robbin B. Sotir. *Biotechnical and Soil Boiengineeering Slope Stabilization: A Practical Guide for Erosion Control*. New York: John Wiley & Sons, 1996.

- Hagerman, Edward. *The American Civil War and The Origins of Modern Warfare*. Indianapolis, Indiana: Indiana University Press, 1988.
- Haynes, Chaplain E. M. A History of the 10th Regiment Vermont Volunteers. Tenth Vermont Regimental Association, 1870.
- Heffernan, Kevin. *Managing Invasive Alien Plants in Natural Areas, Parks and Woodlands*. Richmond Virginia: National Heritage Technical Report 98-25, Virginia Department of Conservation and Recreation, Natural Heritage Program, 1998.
- Henderson, William D. Gilded Age City: Politics, Life and Labor in Petersburg, Virginia, 1874-1899. University Press of America, Lanham, Md. 1980.
- Hitchcock, A. S. Manual of The Grasses of the United States. vol. one, New York: Dover Publications, 1971.
- Hitchcock, A.S. *Manual of Grasses of the United States*. vol. one. New York: Dover Publications, 1971. (Republication of the U.S. Department of Agriculture Miscellaneous Publication No. 200 1950).
- Holmes, Roger. ed., Taylor's Guide to Ornamental Grasses. Boston and New York: Houghton Mifflin Company, 1997.
- Horn, John. The Petersburg Campaign June 1864- April 1865. Conshohoken, Pennsylvania: Combined Books, 1993.
- Hudson, Norman. Soil Conservation. Ithaca, New York: Cornell University Press, 1981.
- Humphreys, Andrew A. The Virginia Campaign of '64 and '65. New York: Charles Scribner's Sons, 1883.
- Jackson, John Brinckerhoff. A Sense of Place, A Sense of Time. London and New Haven, Connecticut: Yale University Press, 1994.
- Jackson, John Brinckerhoff. The Necessity for Ruins. Amherst, Massachusetts: The University of Massachusetts Press, 1969.
- Jefferson, Thomas. *Notes on the State of Virginia*. William Peden ed. Chapel Hill, North Carolina: University of North Carolina Press, 1955.
- Johnston, Angus James II. Virginia Railroads in the Civil War. Chapel Hill, North Carolina: The University of North Carolina Press, 1961.
- Jones, Reverend William, J. D.D. *Life and Letters of Robert Edward Lee*, *Soldier and Man.* New York and Washington D.C.: Neale Publishing Co., 1906.
- Jones, Richard. Dinwiddie County: Carrefour of the Commonwealth. Richmond, Virginia: Whittet & Shepperson, 1976.
- Keiley, Anthony M. *Prisoner Of War or Five Months Among the Yankees by A Rifleman, Esq., Gent.* Richmond, Virginia: West and Johnson, 1865.
- Liethead, Horace Lewis, and L. Yarlett and Thomas Shiflet. 100 Native Forage Grasses in 11 Southern States. Agricultural Handbook No. 389. ashington D.C.: U.S. Department of Agriculture, Soil Conservation Service, 1971.
- Linenthal, Edward Tabor. Sacred Ground, Americans and their Battlefields. Urbanna and Chicago: University of Illinois Press, 1993.
- Logan, William Bryant. Dirt, The Ecstatic Skin of the Earth, New York: Riverhead Books, 1995.
- Long, E. B., ed. Personal Memoirs of U.S. Grant. New York: Da Cappo Press, 1982.
- Lossing, Benson J., LL.D. A History of The Civil War 1861-65 and The Causes That Led Up To The Great Conflict. New York: The War Memorial Association, 1912.
- Lowe, David W. Assessment of the Principle Earthworks Federal Fish Hook Line, Petersburg, Virginia. Washington D.C.: National Park Service Cultural Resources GIS, 1998.
- McFeely, Mary Drake and William S. Ed.. *Ulysses S. Grant Memoirs and Selected Letters*, 1839-1865. New York: Library Classics of the United States, 1990.
- McPherson, James., ed., Battle Chronicles of the Civil War 1864. New York: MacMillan Publishing Co. 1989.
- Meade, George. The Life and Letters of General George Gordon Meade, vol. 2. New York: Charles Scribner's Sons, 1913.
- Miller, Francis Trevelyan, ed. *The Photographic History of The Civil War*. vol. v, vol. viii. Springfield, Massachusetts: Patriot Publishing Co., 1911.

- Mudgett, Timothy B. *Make the Fur Fly: A History of a Union Volunteer Division in the American Civil War*. Shippensburg, Pennsylvania: The Burd Street Press, 1997.
- National Park Service, "Review Environmental Assessment and Assessment of Effect for the Preservation of Civil War Earthen Fortifications at Petersburg National Battlefield," Petersburg, Virginia: Petersburg National Battlefield, August 2001.
- National Park Service, Petersburg National Battlefield: Draft General Management Plan and Environmental Impact Statement Petersburg, Virginia: Petersburg National Battlefield, March 2004.
- Olmsted, Frederick Law. *A Journey in the Seaboard Slave States with Remarks on Their Economy*, New York: Mason Brothers, 1863.
- Pearson, C. J. and R. L. Ison. Agronomy of Grassland System. Cambridge, Massachusetts: Cambridge University Press, 1987.
- Pohl, Richard W. The Grasses. Dubuque, Iowa: Wm. C. Brown Company, 1968.
- Porter, Gen. Horace. Campaigning with Grant. Bloomington, Indiana: Indiana University Press, 1961.
- Raup, Hallock F. Letters From A Pennsylvania Chaplain at the Siege of Petersburg 1865. Kent, Ohio: Kent State University 1961.
- Rhodes, Elisha Hunt. *All For The Union The Civil War Diary and Letters of Elisha Hunt Rhodes*. Robert Hunt Rhodes, ed., New York: Orion Books, 1991.
- Rhodic, Burleigh Cushing. Appomattox: The Last Campaign. New York: Philosophical Press, 1965.
- Roberts, W. H. *Drums and Guns Around Petersburg, Diary of Richard Patton, Drum Major* 9th *Corps, Army of the Potomac.* Bowie, Maryland: Hermitage Books, 1995.
- Fisk, Wilbur. Hard Marching Every Day, The Civil War Letters of Private Wilbur Fisk, 1861-1865. Emil Rosenblatt, ed., Lawrence, Kansas: University Press of Kansas, 1983.
- Rosenzweig, Michael S. and Duncan M. Porter. *Flora of Petersburg National Battlefield*. Technical Report NPS/MAR/NRTR 90/048, U.S. Department of the Interior, National Park Service, 1991.
- Schurz, Carl. Report on the Condition of the South. New York: Arno Press and the New York Times, 1969.
- Scott, James, G. and Edward A. Wyatt IV. Petersburg's Story, A History. Petersburg, Virginia: Titus Optical Company, 1960.
- Shockley, Dave. *Preserve Earthen Forts Report.* Petersburg, Virginia: National Park Service, North East Region, Petersburg National Battlefield, July 21, 1998.
- Somers, Robert. The Southern States Since The War 1870-71. Tuscaloosa, Alabama: University of Alabama Press, 1965.
- Sommers, Richard. Richmond Redeemed, The Siege at Petersburg. Garden City, New York: Doubleday and Co. 1981
- Taylor, Walter H. Four Years with General Lee. New York: D. Appleton and Company, 1877.
- Trowbridge, John T., Gordon Carroll, ed. The Desolate South 1865-1866. Boston: Little, Brown and Company, 1956.
- Trudeau, Noah Andre. The Last Citadel. Boston: Little, Brown and Company, 1991.
- Trumbull, H. Clay. War Memories of an Army Chaplain. New York: Charles Scribner's Sons, 1898.
- Turner, George Edgar. Victory Rode the Rails, The Strategic Place of the Railroads in the Civil War. Westport, Connecticut: Greenwood Press, 1972.
- Virginia Writers Project. *Dinwiddie County, The Countrey of Apamatica*. Richmond, Virginia: Whittlet and Shepperson, 1942.
- Wallace, Lee A. A History of Petersburg National Military Park, Virginia. Washington D.C.: U.S. Department of the Interior, National Park Service History Division, 1957.
- Wiegley, Russell F. *Quartermaster General of the Union Army, A Biography of M.C. Miegs*. New York: Columbia University Press, 1959.
- Wilson, James Grant, ed., General *Grant's Letters to a Friend*, 1861-1880. New York and Boston: T.Y. Crowell & Company, 1897.

APPENDICES

CULTURAL LANDSCAPE REPORT FOR THE FEDERAL LEFT FLANK AND FISH HOOK SIEG	SEWORKS	

PETERSBURG JOURNAL

Customs House, Philadelphia

June 11, 1998

A case for preserving the cultural landscape while providing access and site interpretation.

Introduction

The following report is based upon proceedings held within the National Park Service Mid-Atlantic Headquarters offices on June 11,1998. The focus of the meeting was a Life Cycle/Value Analysis for various treatment alternatives for the Fish Hook Fortifications at Petersburg, Virginia. The meeting was chaired by Betty Janes of the N.P.S. Denver Service Center. At the onset, Ms. Janes put forth the primary objective for this meeting: to determine the treatment recommendations which hold the most value to the N.P.S. at Petersburg. To achieve this end, she adopted a procedure of "Choosing, by Advantages" [CBA]. This process outlines "Factors" essential to the purpose/mission of the park and assigns them a priority value 0-1000. Treatment "Alternatives" are reviewed for each of the various sites of the Fish Hook Line [forts and earthworks] and are then given a relative percentage of the factor value. Accordingly, a highly valuable Treatment Alternative is assigned a greater percentage of Factor value for a specific site; an unfavorable alternative will be awarded a relatively low Factor value. The merits of this process are to assign fairly, through debate and discussion, the relative value of treatment alternatives- vis-a-vis, factors to specific park sites. The ensuing discussion provided an open forum that aired the disparate views held by various disciplines within the National Park Service.

In attendance were: Mike Hill, Superintendent, Petersburg NB, Dave Shockley, Chief of Resource Management at Petersburg NB, Ed Baron, Chief of Maintenance, Petersburg NB, Bob Page, Cultural Landscape Architect WASO, Dave Reynolds, Natural Resources Group Mgr. N.P.S., Russ Smith-Chief of Interpretation N.P.S., Eliot Foulds-Historical Landscape Architect Olmsted Center, and Roger Sherry- OCLP/U.Va. Cultural Landscape Research & Design Fellow.

Problem Statement

Opening the meeting, superintendent Mike Hill defined the inherent management problems and dilemmas facing the park. Prompted by a question from Dave Reynolds as to any new plans for "interpretation" on the Fish Hook line, Hill stressed the current need for a greater interpretive campaign for these resources. Hill pointed out the various threats to the setting of Forts Urmston, Fisher and Conahey presented by recent suburban development along Flank Road to the south and a steel recycling plant under construction to the north. Furthermore, the integrity of the earthworks is threatened by the presence of mature trees growing on and about the landforms. Blow down of these large trees can cause severe damage and increase the possibility of erosion. He suggests that careful removal of these trees is recommended. However, a dilemma exists in that these standing trees protect landforms[when in full canopy] from the buffeting of rains and also supply an essential ground cover of leaf litter, acting as the primary defense against soil erosion. While cutting down trees may eliminate the possibility of damage from blowdown it could actually add to the possibility of erosion due to insufficient leaf cover. Pointing out as examples Forts Urmston and Conahey, Superintendent Hill recognized that previous clear-cut treatments lacked the necessary follow-up procedureestablishing a protective cover. This resulted in rendering those landforms vulnerable to the ravages of erosion and have consequently caused their degradation. Recognizing the dangers of this incomplete approach he said, "we really made a mistake at Urmston and Conahey, we did the wrong thing...its like scraping the paint off and not putting any back on."

The assembled group referred to a recent report compiled by David Lowe, Cultural Resources GIS Washington. D.C. entitled, Assessment of the Principal Earthworks Federal Fish Hook Line, Petersburg, Virginia.

June 1998. Lowe's report clearly states in the section entitled Earthworks Husbandry, "the superiority of mature forest canopy as protection." Warning of the inherent danger of tree throw on the Fish Hook line it suggests that storm damage could be catastrophic. The Lowe report goes on to state that, "The greatest damage to earthworks occurs when all large trees are removed without providing a new parapet cover." Once this protective canopy is removed the leaf litter cover is washed away with the next storm, erosion then begins to soften the profiles of the landforms. The solution in this case is to properly and efficiently make the transition from canopy/leaf litter to live vegetative cover [grasses]. This "transition [is]...the most dangerous time of the process." According to Lowe, "Grasses need to be sown and cultivated, while maintaining a protective surface cover."

After a considerable group discussion on the merits of grass cover, succession, and maintenance regimes, it was recognized by the group that the most effective method to span this transition period is Hydro-seeding with single stem fesque a non native hybrid grass. This method is currently used at Petersburg Park. Its application in field conditions has not resulted in a uniform monoculture, but instead has stood as a "nurse crop into which sensitive native plants can colonize. Mowing once or twice annually [depending on the conditions and interpretive value of a site] will effectively control woody succession.

To further complicate matters at Petersburg, other threats lurk in the forests of the Fish Hook line wreaking potential havoc on its delicate landforms. Falling trees, suburban development and industry notwithstanding, persistent foes of these cultural resources include; burrowing animals- such as foxes and groundhogs, relic hunters who dig holes and pits, visitors trampling social trails and children playing and bicycle riding.

CBA Process

Now better acquainted with the problems facing the site, the group set out to delineate factors relevant to the park's mission and to define a listing of "Treatment Alternatives". To reach this juncture several reports were cited and referred to for their valuable and pertinent information.

Fish Hook Line Tree Inventory June 1998 Dave Shockley

Managing Earthworks Under Forest Cover January 1998 James Johnson of Virginia Tech

Assessment of the Principle Earthworks, Federal Fish Hook Line June 1998 David Lowe NPS/GIS

Earthworks Landscape Management Manual 1989 Andropogon Associates.

The conversation critiqued the various Factor categories proposed; Preservation of structures, Interpretive value, Maintainability, Access and some additional factors were created. Dave Reynolds suggested a category that emphasizes the impact upon other park resources, such as Archaeology, referring to a park mandate that implies protection for all resources within the park. Eliot Foulds stated, "Here is a situation where cultural resources and natural resources are in apparent conflict with each other...a standoff." Bob Page added, "We should always consider the affect on other resources even though they may not be as significant." Superintendent Hill, expressed the management bind that these multiple resource goals have placed him in, "it is the fundamental dilemma of the park...we've got [118] historic structures made of dirt...they are the substrate for natural resources to live on." Dave Shockley expressed the need for a Visitor Safety Factor, due to the danger of falling branches and deep holes caused by animals and rotting stumps. Dave Reynolds raised the question of the interpretive value of sites relative to the preservation of structures, opening a discussion on the disparity of interpretive potential between various sites. For example, forts Fisher and Conahey both possess high interpretive potential in the area of military engineering. Fisher, unique because its size [the largest of the Petersburg front] has surviving features such as drainage ditches, not found anywhere else, where Conahey is unique for its casemates.

Ed Baron stated, "We have Fort Lee right next door...constantly sending military classes over here." Mike Hill embellished, "There is a new demand for studying military engineering, they use the Civil War as a point of departure for modem warfare and training modern officers ...there is definitely a demand out there." Moving towards establishing factors for interpretive potential, Bob Page explained, "When we are looking at interpretive value...if something is unique at one of those forts, there is a higher need to protect and preserve it...because it gives you an opportunity there that you don't have potentially someplace else. We're looking at those things that have an incredibly high value for interpretation because they are not one of several." Dave Reynolds offered a caveat to separate interpretive value from research value. The former is directed towards the education of the general public, the latter is considered for special interest groups such as archaeologists, military historians and Civil War enthusiasts. It was agreed by the group that for the purposes of this exercise only the interpretive value for the general public will be considered. Regarding public access it was agreed that access to and within the sites is not necessarily limited to physical accessibility. Roger Sherry suggested that visual access is equally important to the factors of interpretation and preservation and mentioned, "In some instances, restricting access to the visual may be a preferred treatment for interpretation and actually foster resource preservation."

Establishment of Factors, Values and Alternatives

Preservation of Structures [landforms]	1000	Purpose of the park is to preserve for historical purposes the earthworks, breastworks, walls, forts and other structures
Interpretive Value	900	To interpret to the public the integrity and significance of the site and it's structures
Visitor Safety	600	To protect people from falling objects, holes from rotting stumps and ground creatures.
Access	80O	Rating of physical and visual access and restrictions
Maintainability	850	Ability to maintain treatment over time, [improve efficiency and sustainability
Effect on Other Resources	800	Minimize the effects upon other resources i.e. water quality, soil erosion and drainage, archaeology, endangered species

Treatment Alternatives:

1. No Action {no husbandry}

2. Remove Trees over 12"dbh

3. Remove all trees

Tree husbandry on trees on or within falling distance of earthworks

Hydroseeding with single-stem fescue as a nurse grass to encourage native

plant colonies

4. Manage for Hazard Trees

Selectively log trees posing a potential danger to landforms

Categorizing the Earthworks

A discussion on a methodology for the categorization of forts and landforms followed the charting of factors and alternatives. Because of site specific characteristics it was generally agreed that the forts be divided into separate categories. Fort Fisher due to its size and unique character defining features was placed its own category. Likewise Forts Urmston and Conahey due to their recent degradation, proximity to the Flank Road and potentially high interpretive value, were classified in one category. Forts Wheaton, Gregg, Welch and Battery 27 were grouped together because they are situated in woodlands and are protected by forest canopy. Also, since they are not adjacent to a paved road, visitor access is limited. Battery 27 and Fort Welch are in excellent condition. Forts Gregg and Wheaton are in fair condition. In the Interpretive Value Factor, Battery 27 & Welch were separated into a subcategory due to their high integrity of surviving details, [gun platforms, embrasures, ramps etc.] and because of an existing foot path that offers pedestrian access. In the Maintainability Factor, Forts Wheaton, Welch and Battery 27 were combined in one group and Fort Gregg was given its own category, this was necessary in assigning value to Alternative #3, because Fort Gregg will be most difficult to maintain since it has no vehicular access.

Methodology and Rationale for Fort Fisher

With the organization of forts into respective groups, members assigned a value to each Treatment Alternative relative to Factors. Ms. Janes suggested that Alternatives for Fort Fisher be discussed first. Their rationale is as follows:

Preservation of Structures:

Alternative #1 No action / no husbandry.

This treatment allows for a vigorous forest creating protection through canopy and ample quantities of leaf litter. However the constant threat of wind throw makes this alternative less than desirable. This treatment was assigned 500 points

Alternative #2 Removing all trees over 12" dbh.

This treatment will actually encourage the forest understory and give the fast growing trees like Loblolly pine and sweet gum a jump start. Loblolly, a species especially prone to blow-down could become a recurring threat to the earthworks. It is also recognized that removing 12"dbh trees will severely limit the supply of leaf litter which cover the site and prevents erosion. This alternative creates recurring detrimental effects upon the site. This treatment was assigned 200 points.

Alternative #3 Removal of all trees.

In the case of Fort Fisher, because of the width of its walls and the design of the earthworks, removal of all trees and seeding is recommended as the best Treatment for Preservation. Fisher's walls are so steep that the leaf litter doesn't remain on the slope. Leaves are deposited in gullies or the moat [ditch], leaving the landforms vulnerable to erosion. Therefore a mass removal of trees combined with hydro-seeding is ultimately more efficient than selective cutting of hazard trees or Alternative #2. This treatment was assigned 1000 points.

Alternative #4 Manage for Hazard trees.

It is difficult to accurately predict when a tree growing on the peneplain will fall upon the earthwork. Storms can blow down healthy trees as well as sick trees, also it is difficult and expensive to access trees for removal within the forest and removal is sometimes disruptive or damaging to the earthworks. This Alternative is necessary in cases where large trees pose an immediate threat to resources but in terms of Preservation of Fort Fisher the risk here is not visable. This treatment was assigned 700 points.

Interpretive Value:

Alternative #1 No action / no husbandry.

Left to present management levels the significant characteristics of this site will continue to degrade over time. The existence of forest and undergrowth will tend to inhibit the interpretive ability of the site. This treatment was assigned 500 points.

Alternative #2 Removing all trees over 12"dbh

As explained earlier, this treatment will contribute to an increased degradation of the earthworks on this site, creating irreversible damage and inhibiting interpretive value.

This treatment was assigned 200 points.

Alternative #3 Removal of all trees.

This treatment will serve to create the highest degree of Interpretive value. Cleared earthworks securely covered in native grasses will protect the site's resources as well as offering visibility contributing to a greater understanding of integrity and significance. This treatment was assigned 900 points.

Alternative #4 Manage for Hazard trees.

Although removing dangerous trees will protect landforms, the Interpretive capacity of the site will not necessarily be enhanced by this treatment. Vigorous undergrowth and erosion will persist, threatening the integrity of the earthworks. This treatment was assigned 500 points.

Visitor Safety:

Alternative #1 No action / no husbandry

Obviously a policy of no action here on this site will drastically increase the potential danger to the visitor over time. An unacceptable solution. This treatment was assigned 50 points.

Alternative #2 Removing all trees over 12"dbh

Removal of the larger trees, as stated earlier, will contribute to erosion due to inadequate leaf litter, and create a muddy condition following a rain. Removal of 12"dbh trees will also encourage invasives [such as poison ivy] and a greater density in the understory which will adversely affect visitor safety. This treatment was assigned 200 points

Alternative #3 Removal of all trees

Lumbering the trees and establishing a ground cover mix of native and non-native grasses will lessen the danger of falling limbs and holes from rotting stumps. This is by far the safest alternative. This treatment was assigned 600 points.

Alternative #4 Manage for Hazard trees

Removal of the trees deemed hazardous will increase visitor safety, yet the other current dangers to park visitors will not be eliminated by this treatment. Safety precaution is only reduced to half. This treatment was assigned 300 points.

Access:

Alternative #1 No action / no husbandry

Physical and visual access is poor on the existing site, with a policy of no action in place, access would surely not improve. This treatment was assigned 100 points.

Alternative #2 Removing all trees over 12"dbh

With the removal of the larger trees and the subsequent increase in succession, including invasives and a vigorous understory, physical and visual access would certainly deteriorate relative to existing conditions. This treatment was assigned 50 points.

Alternative #3 Removal of all trees

With the application of this treatment the visual and physical access to the fort from within and without would improve dramatically. This treatment was assigned 800 points.

Alternative #4 Managing for Hazard trees

Clearing select dangerous trees would not necessarily have a positive effect upon access, the effect would be similar to treatment #I. This treatment was assigned 100 points.

Maintainability:

Alternative #1 No action / no husbandry

No action is obviously by far the cheapest maintenance regimen. Assigned 850 points.

Alternative #2 Removing all trees over 12"dbh.

Large trees can be logged and allowed to fall on top of each other to buffer the ground from impact and spare damage to the earthworks. This would require periodic yet infrequent maintenance. Assigned 550 points.

Alternative #3 Removal of all trees

The most cost effective method for logging is a clear cut operation followed by a mowing schedule. This would require semi-annual mowing of established turf. Assigned 600 points.

Alternative #4 Manage for Hazard trees

Since there is no access for heavy equipment, trees that present a hazard must be selectively logged, cut in manageable pieces and carefully removed from the site, a labor intensive and expensive undertaking. Assigned 500 points.

Effect on Other Resources:

Alternative #1 No action / no husbandry

Although a policy of No Action may contribute a negative affect upon factors of preservation, interpretation, safety and access; in terms of resource degradation the negative effect here will certainly be minimal. Assigned 800 points.

Alternative #2 Removing all trees over 12"dbh

Large tree removal [12" dbh or greater], will disrupt the habitat of various species and create a possible disturbance of known and potential archaeological sites. Assigned 600 points.

Alternative #3 Removal of all trees.

This treatment, will have the greatest impact upon other resources. Woody plant diversity and existing species will suffer. Ecotones will be altered from center to edge. The initial result will be a monoculture of grass until native species can establish. Assigned 100 points

Alternative #4 Manage for Hazard trees

Standing snags and trees in a degraded condition create habitat for species, such as the woodpecker. Their removal will adversely effect those species. However, the site will maintain species diversity and other resources [archaeology] will be relatively undisturbed. Assigned 700 points.

With the completion of assigning values for Treatment Alternatives to their relative Factors for Fort Fisher the group then began the task of assigning values for each of the other forts in the Fish Hook Line. The rationale remained constant for the other forts and was applied in terms relevant to each successive category. Issues of integrity, significance, efficiency, etc. were weighed at each instance, the results of which are too lengthy to cover within the scope of this report. Please refer to the attached chart for the final value assignments.

Conclusion

Highest Values Obtained for Treatment Alternatives:

Treatment Alternative #4 for Forts Wheaton, Welch	Gregg and Battery 274450 points
Treatment Alternative #3 for Forts Urmston and Cor	nahey4100 points
Treatment Alternative #3 for Fort Fisher	4000 points
Lowest Values Obtained for Treatment Alternatives:	
Treatment Alternative #2 for Forts Wheaton, Welch,	, Gregg and Battery 272700 points
Treatment Alternative #2 for Forts Urnston and Cona	ahey2150 points
Treatment Alternative #2 for Fort Fisher	

According to this process, the resultant values assigned to Treatment Alternatives point the way to a clear direction for future park management policy. Forts that possess a potentially high degree of interpretive value and are currently threatened by detrimental pressures[Fisher, Urmston and Conahey] should be given a higher management priority i.e. Treatment #3. The results of pursuing Treatment #3, will: 1. Prevent cultural resource degradation, 2. Enhance interpretive value. 3. Improve safety. 4. Promote access and sustainability. Forts Wheaton, Gregg, Welch and Battery 27 will be managed with Treatment #4, attempting to insure against windthrow and relying upon protective forest cover to stabilize these sites for the immediate future.

"Choosing By Advantages"	Advant		A Site Specific Evaluation of Alternatives at Petersburg's Left-Flank and Fish Hook	Evaluat	tion of	Alternative	s at Pete	rsburg's]	Left-Flan	kand	Fish H	ook		
			A	L T	E E	R	Z	A T	Ι	>	田	S		
		1			2			8				4		
FACTORS		No Action	ion	Remo	ove Trees	Remove Trees > 12" dbh		Remove All Trees.	Il Trees.		Man	age Haza	Manage Hazard Trees	
	Ur/Co	Fisher	27/W/G/Wh	Ur/Co	Fisher	27/W/G/Wh	Ur/Co	Fisher	27/W/G/Wh	Vh	Ur/Co	Fisher	27/W/G/Wh	/Wh
Preservation of Landform 1000	200	200	008	200	200	400	1000	1000	1000		700	700	1000	
Interpretive Value	400	500	27/Wh W/G	500	200	27/Wh W/G	006	006	27/Wh	7 D/M	450	500	27/ Wh	D/M
006			800 800			700 500	T		006	200				006
Visitor Safety	200	50	300	400	200	200	009	009	009	(6)	300	300	450	
Access 800	50	100	009	50	50	400	800	008	800	4,	50	100	700	
Maintainability/Mgt. Cost 850	850	850	850	009	550	200	009	009	27/WhW 400	300	009	500	700	
Effect on Other Resources 800	800	800	800	009	009	009	200	100	100		700	700	700	
TOTALS	2800	2800	4150	2150	180	2700	4100	4000	3250		2800	280	4450	

Hay land "C" Factors for establishment year					Factor "C	"		
Previous Crop/High Residue	Spring Seedin	g			.13			
Previous Crop/Low Residue	Summer Seed	ing			.15		a very series	
Established Meadows								2001000
Grass (5% Bare Ground)					.005			
Legume (5% Bare Ground)					.005			
(20% Bare Ground)					.01			
(40% Bare Ground)					.02			
USLE Undisturbed Forest Land "C" Factors:	-USDA-SCS Field	Office Techn	ical Guide	e Section I	-C. Table 6	- March 19	89	
Pct. of area covered by canopy of trees and undergrowth	Percent of area	covered by d	uff		Factor "C	"		
100-75	100-90				.000100	1		
70-45	85-75				.002004			
40-20	70-40				.003009			
USLE "C" Factors for Permanent Pasture, Gra March 1989 (*1) Vegetative Canopy	ized Woodland and	d Idle Land: U						
	D 4 (#2)	T (\$4.)			that contact	60	80	95+
Type and Height (*2)	Pct. cover (*3)	Type (*4)	0	20		-	-	
No appreciable canopy		G W	0.45	0.20	0.10	0.042	0.013	0.003
		W	0.45	0.24	0.15	0.091	0.43	0.011
					0.00	0.000	0.010	0.000
	25	G	0.36	0.17	0.09	0.038	0.013	0.003
Tall grass, weeds or short brushes with average drop fall height of less than 3 ft.	50	W G	0.36	0.20	0.13	0.083	0.041	0.011
	30	W	0.26	0.13	0.07	0.033	0.012	0.003
	75	G	0.26	0.10	0.11	0.076	0.039	0.011
	13	W	0.17	0.10	0.06	0.032	0.011	0.003
		W	0.17	0.12	0.09	0.008	0.038	0.011
Appreciable brush or brushes, with average	25	G	0.40	0.18	0.09	0.040	0.013	0.003
drop fall height of 6.5 feet.	23	W	0.40	0.18	0.09	0.040	0.013	0.003
drop fair neight of 0.5 feet.	50	G	0.40	0.22	0.14	0.087	0.042	0.011
	30	W	0.34	0.10	0.08	0.038	0.012	0.003
	75	G	0.34	0.19	0.13	0.082	0.041	0.011
	13	W	0.28	0.14	0.08	0.038	0.012	0.003
		**	0.26	0.17	0.12	0.078	0.040	0.011
Trees, but no appreciable low brush.	25	G	0.42	0.19	0.10	0.041	0.013	0.003
Average drop hall height of 13 feet.		W	0.42	0.23	0.14	0.089	0.042	0.011
	50	G	0.39	0.18	0.09	0.04	0.013	0.003
		W	0.39	0.21	0.14	0.087	0.042	0.011
	75	G	0.36	0.17	0.09	0.39	0.012	0.003
		W	0.36	0.20	0.13	0.84	0.41	0.11

Notes: *1) The listed C values assume that the vegetation and mulch are randomly distributed over the entire area.

^{*2)} Canopy height is measured as the ave. fall height of water drops from falling from the canopy to the ground. Canopy effect is inversely proportional to drop fall height and is negligible if fall height exceeds 33 feet. Rain drops reach terminal velocity after a 33 foot fall.

^{*3)} Portion of total area surface that would be hidden from bird's-eye-view by canopy

^{*4)} G = cover at the surface is grass, grasslike plants, or decaying compacted duff. W = cover at surface is mostly broadleaf herbaceous plants (as weeds with little lateral-root network near the surface) or undecayed residues or both.

^{*5)} The portion of a grass or weed cover that contacts the soil surface during a rainstorm and interferes with water flow over the soil surface is included in the "cover of the surface." The remainder is included in canopy cover. For nearly complete grass cover use "C" factor for an established hay crop.

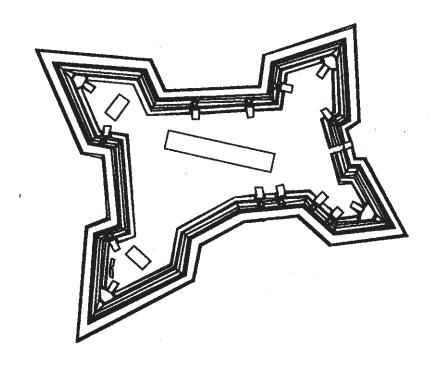
Cultural Landscape Report for the Federal Left Flank and Fish Hook Siegeworks - Petersburg Nation	val Battlefield



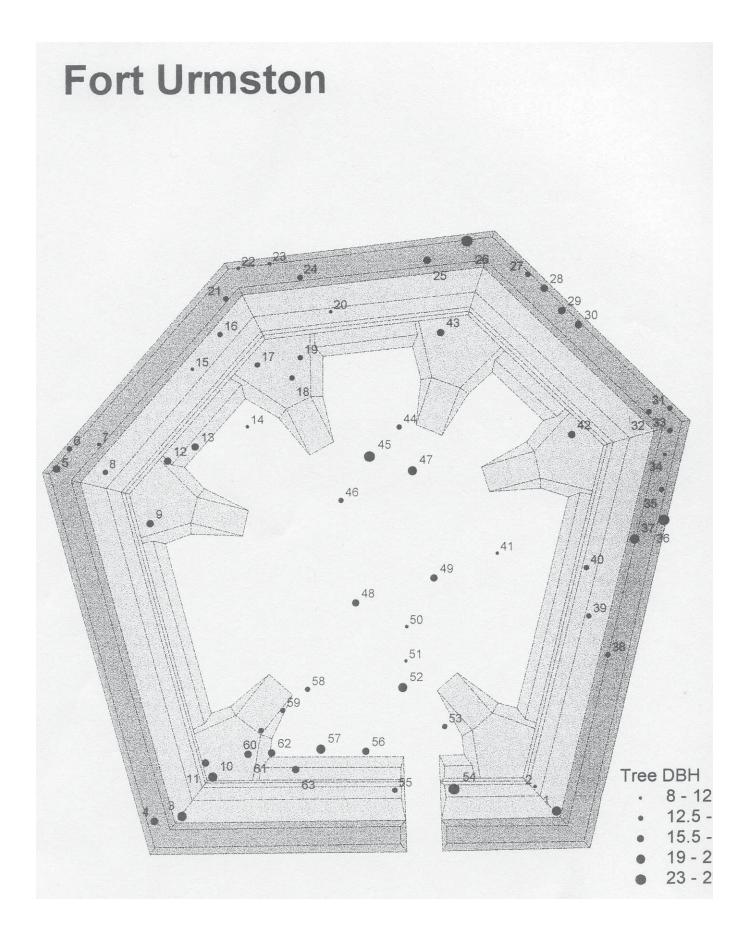
PRESERVE EARTHERN FORTS REPORT

Package #: PETE 163 July 21, 1998

NATIONAL PARK SERVICE NORTH EAST REGION PETERSBURG NATIONAL BATTLEFIELD



Petersburg National Battlefield 1539 Hickory Hill Road Petersburg, Virginia 23803

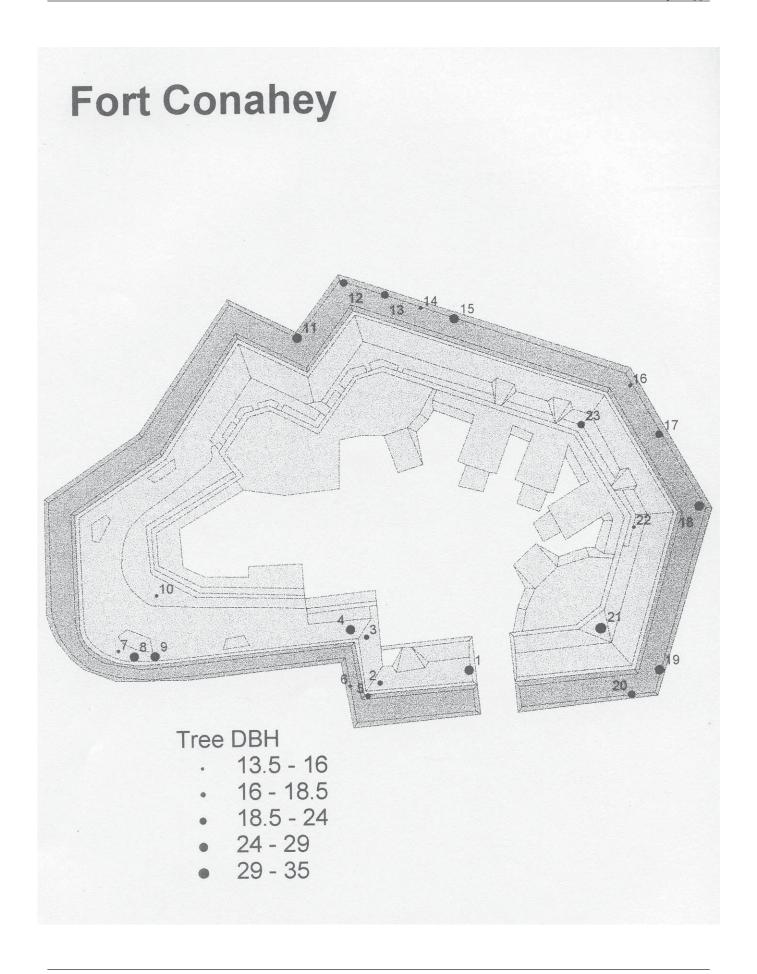


Fort Urmston

Number	Location	Species	Dbh	Hazard	Comments	Cost	Adjusted Cost
1	Wall	Pine	20.5			600	450
2	Wall	Snag	8	Yes		150	150
3	Wall	Maple	20		Butt rot	550	550
4	Moat	Hickory	17			425	425
5	Moat	Pine	16			300	225
6	Moat	Pine	13			200	150
7	Moat	Pine	12			200	150
.8	Wall	Oak	14			200	200
9	Wali	Oak	16			300	300
10	Wall	Oak	19.5			550	550
11	Wall	Oak	18			425	425
12	Wall	Oak	16			300	300
13	Wall/Floor		17.5			425	425
14	Floor	Pine	12			200	150
15	Wall	Pine	12.5			200	150
16	Wall	Pine	14			200	150
17	Floor	Pine	13			200	150
18	Floor	Oak	13			200	200
19	Floor	Pine	14.5			300	225
20	Wali	Tulip Popl	٤12.5			200	200
21	Moat	Hickory	14			200	200
22	Moat	Snag	8	Yes		150	150
23	Moat	Mapie	12.5			200	200
24	Moat	Pine	14			200	150
25	Moat	Maple	17			425	425
26	Moat	Oak	26			700	700
27	Moat	Pine	13			200	. 150
28	Moat	Pine	17			425	318.75
29	Moat	Pine	18			425	318.75
30	Moat	Pine	19			550	412.5
31	Moat	Mapie	15		Double stem	300	300
32	Moat	Maple	15		Double stem	300	300
33	Moat	Sweet Gui				200	200
34	Moat	Sweet Gur				200	200
35	Moat	Sweet Gur				200	200
36	Moat	Pine	26			700	525
37	Moat	Sweet Gur				600	600
38	Moat	Sweet Gur	15.5			300	300
39	Waii	Snag	13.5			200	200
40	Wall	Sweet Gur				300	300
41	Floor	Pine	12.5			200	150
42	Wall	Snag	18			425	425
43	Wail	Oak	16	∢.		300	300
44	Floor	Pine	15			300	225
45	Floor	Oak	26			700	700
46	Floor	Oak	13			200	200
47	Floor	Oak	22			600	600
48	Floor	Pine	16			300	225

				Total Price	\$21,650	\$18,900
63	Floor	Pine	17		425	318.75
62	Floor	Pine	17.5		425	318.75
61	Floor	Pine	18		425	318.75
60	Floor	Pine	14	-	200	150
59	Floor	Pine	15		300	225
58	Floor	Pine	13		200	150
57	Floor	Pine	23		650	487.5
56	Floor	Pine	18		425	318.75
55	Floor	Pine	14.5		300	225
54	Floor	Pine	25		700	525
53	Floor	Pine	13.5		200	150
52	Floor	Pine	22.5		650	487.5
51	Floor	Pine	12		200	150
50	Floor	Pine	12		200	150
49	Floor	Sweet 6	Sur 17 _. 5		425	425

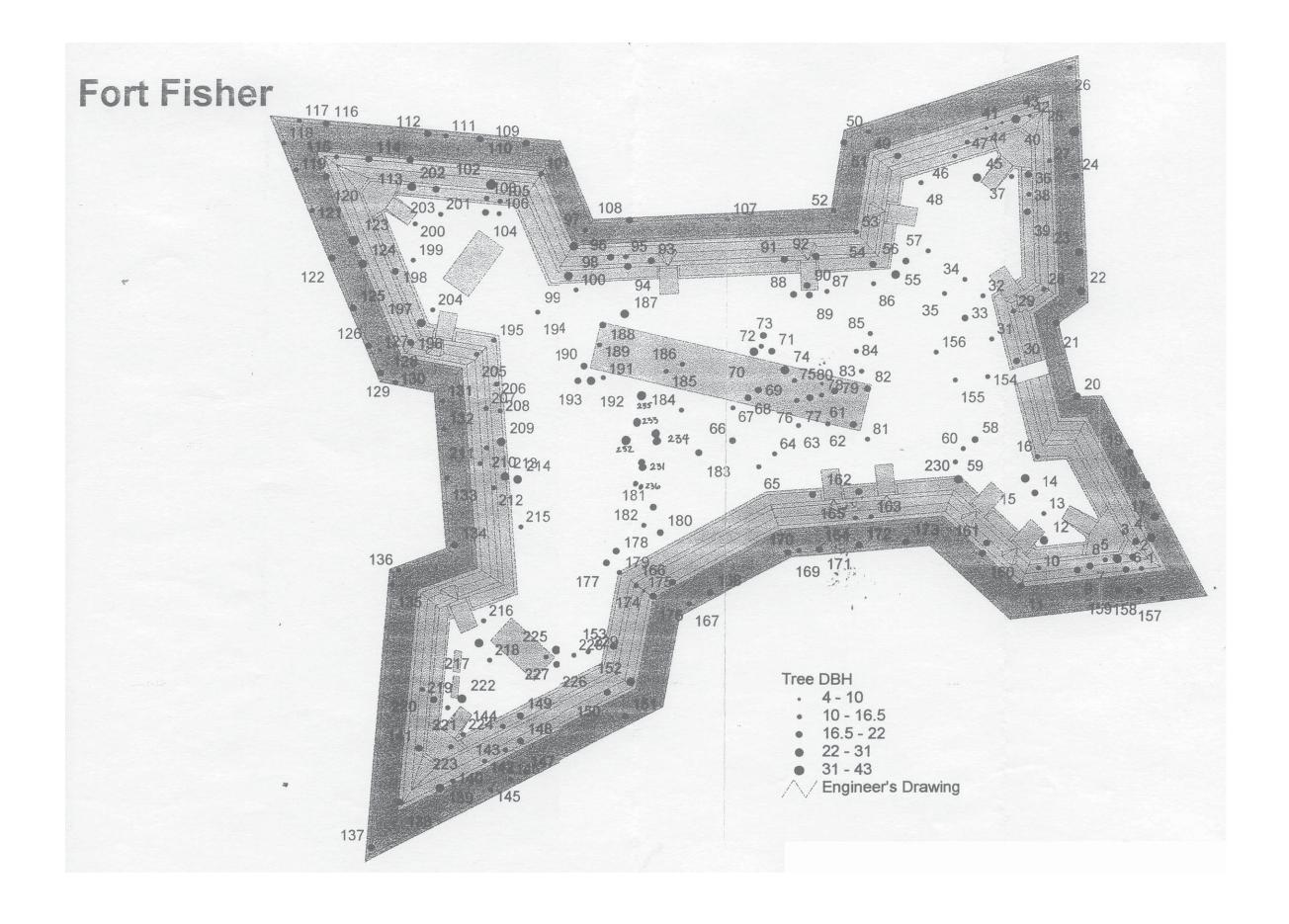
Cruised by Brian McCleaf 9/10/97



Fort Conahey

Number	Location	Species	Dbh	Hazard	Comment	Cost	Adjusted Cost
1	Wall	Oak	25.5			700	700
2	Wall	Hickory	18			425	425
3	Wall	Oak	17		Double Stem	425	425
4	Wall	Oak	26		Double Stem	700	700
5	Wall/Moat	Sweet Gun	18.5			550	550
6	Moat	Pine	15.5			300	
7	Wali	Pine	16			300	225
8	Wall	Oak	26		Double Stem	700	
9	Wall	Oak	26		Double Stem	700	700
10	Wall	Hickory	13.5			\$00)	
11	Moat	Oak	28			750	
12	Moat	Oak	20.5			600	
13	Moat	Oak	23			650	
14	Moat	Oak	16			300	
15	Moat	Oak	29	4		800	
16	Moat	Oak	14.5			300	
17	Moat	Oak	21			600	600
18	Moat	Oak	29	•		- 800	800
19	Moat	Oak	26			700	
20	Moat	Oak	24			650	650
21	Wali	Sweet Gur	35			950	950
× 23	Wall	Oak	22			600	
₫ 22	Wall	Sweet Gu	15			300	
					Total Price	\$13,000	\$12,850

Cruised by Brian McCleaf 9/10/97



Fort Fisher

Wall	Number	Location	Species	Dbh	Hazard	Comment	Cost	Adjusted Cost
2 Wall Pine 20 550 412.5 3 Wall Pine 17 425 318.75 4 Moat Pine 27 750 562.5 5 Wall Pine 23 650 487.5 6 Wall Pine 19 550 412.5 7 Wall Pine 21 600 450 8 Wall Maple 12 200 200 9 Wall Pine 21 600 450 10 Wall Pine 22 600 450 11 Wall Pine 23 650 412.5 12 Floor Pine 23 650 487.5 12 Floor Pine 23 650 487.5 15 Floor Oak 18.5 550 550 15 Floor Oak 26 700 700 <t< td=""><td></td><td></td><td></td><td></td><td></td><td></td><td></td><td></td></t<>								
3 Wall Pine 17 425 318.75 4 Moat Pine 27 750 562.5 5 Wall Pine 23 650 487.5 6 Wall Pine 19 550 412.5 7 Wall Pine 21 600 450 8 Wall Maple 12 200 200 9 Wall Pine 22 600 450 10 Wall Oak 15 300 300 11 Wall Pine 19 550 412.5 12 Floor Pine 23 650 487.5 13 Floor Hickory 13 200 200 14 Floor Oak 18.5 550 550 15 Floor Oak 26 700 700 16 Floor Oak 16 300 300 17 Moat Pine 25 700 525 18 Moat Pine 25 700 525 19 Moat Pine 21 600 450 20 Moat Hickory 22 Double Stem 600 600 21 Moat Oak 19 550 550 22 Moat Hickory 23.5 650 650 23 Moat Maple 16 300 300 25 Moat Maple 16 300 300 26 Wall Maple 16 300 300 27 Moat Maple 16 300 300 28 Wall Maple 16 300 300 29 Wall Pine 14.5 300 300 300 300 300 31 Floor Tulip Popla 19 550 550 33 Floor Tulip Popla 19 550 550 34 Floor Tulip Popla 13 7es 7es 7es 7es 7es 34 Floor Tulip Popla 13 7es 7es 7es 7es 7es 7es 36 Wall Oak 19 7es 7es 7es 7es 7es 7es 7es 36 Wall Oak 15.5 Double Stem 300 300 37 Wall Oak 15.5 Double Stem 300 300 38 Wall Oak 15.5 Double Stem 300 300 39 Wall Oak 18 7es 7es			*					
4 Moat Pine 27 750 562.5 5 Wall Pine 23 650 487.5 6 Wall Pine 19 550 412.5 7 Wall Pine 21 600 450 8 Wall Maple 12 200 200 10 Wall Pine 22 600 450 10 Wall Pine 19 550 412.5 10 Wall Pine 22 600 450 11 Wall Pine 13 300 300 300 11 Wall Pine 13 650 487.5 550 487.5 13 Floor Pine 23 650 487.5 550 550 550 550 550 550 550 550 550 550 550 550 550 550 550 550 550 550								
5 Wall Pine 23 650 487.5 6 Wall Pine 19 550 412.5 7 Wall Pine 21 600 450 8 Wall Maple 12 200 200 9 Wall Pine 22 600 450 10 Wall Pine 22 600 450 11 Wall Pine 19 550 412.5 12 Floor Pine 23 650 487.5 12 Floor Oak 18.5 550 487.5 13 Floor Oak 26 700 200 14 Floor Oak 26 700 700 15 Floor Oak 26 700 700 16 Floor Oak 16 300 300 17 Moat Pine 21 600 450 <								
6 Wall Pine 19 550 412.5 7 Wall Pine 21 600 450 8 Wall Maple 12 200 200 9 Wall Pine 22 600 450 10 Wall Pine 22 600 450 10 Wall Pine 22 600 450 10 Wall Pine 19 550 412.5 12 Floor Pine 23 650 487.5 13 Floor Pine 23 200 200 14 Floor Oak 18.5 550 550 15 Floor Oak 16 300 300 300 17 Moat Pine 25 700 525 18 Moat Pine 25 700 525 18 Moat Pine 21 600 450 600 4								
77 Wall Pine 21 600 450 8 Wall Maple 12 200 200 9 Wall Pine 22 600 450 10 Wall Pine 22 600 412.5 11 Wall Pine 19 550 412.5 12 Floor Pine 23 650 487.5 13 Floor Plickory 13 200 200 14 Floor Oak 18.5 550 550 15 Floor Oak 16 300 300 16 Floor Oak 26 700 700 16 Floor Oak 16 300 300 17 Moat Pine 25 700 525 18 Moat Pine 25 700 525 19 Moat Hickory 22 Double Stem 600								
8 Wall Maple 12 200 200 9 Wall Pine 22 600 450 10 Wall Pine 22 600 450 10 Wall Pine 19 550 412.5 12 Floor Pine 23 650 487.5 13 Floor Pine 23 200 200 14 Floor Oak 26 700 700 15 Floor Oak 26 700 700 16 Floor Oak 26 700 525 18 Moat Pine 25 700 525 18 Moat Pine 21 600 450 20 Moat Hickory 22 Double Stem 600 600 21 Moat Hickory 23.5 650 650 650 22 Moat Maple 24								
9 Wall Pine 22 600 450 10 Wall Oak 15 300 300 11 Wall Pine 19 550 412.5 12 Floor Pine 23 650 487.5 13 Floor Hickory 13 200 200 14 Floor Oak 18.5 550 550 15 Floor Oak 26 700 700 16 Floor Oak 16 300 300 17 Moat Pine 26 700 525 18 Moat Pine 25 700 525 19 Moat Pine 21 600 450 20 Moat Hickory 22 Double Stem 600 600 21 Moat Oak 19 550 550 23 Moat Maple 24 650 650 24 Moat Pine 25 660 650 25 Moat Maple 16 300 300 300 26 Moat Maple 16 300 300 300 27 Moat Maple 16 300 300 300 28 Wall Maple 16 300 300 300 300 300 300 300 300 300 300								
10 Wall Oak 15 300 300 11 Wall Pine 19 550 412.5 12 Floor Pine 23 650 487.5 13 Floor Hickory 13 200 200 14 Floor Oak 16 700 700 15 Floor Oak 26 700 700 16 Floor Oak 16 3000 300 17 Moat Pine 26 700 525 18 Moat Pine 25 700 525 19 Moat Pine 21 600 450 20 Moat Hickory 23.5 650 650 21 Moat Maple 24 650 650 22 Moat Hickory 23.5 650 650 23 Moat Maple 24 650 650								
11 Wall Pine 19 550 412.5 12 Floor Pine 23 650 487.5 13 Floor Oak 18.5 550 550 15 Floor Oak 16. 700 700 700 16 Floor Oak 16. 300 300 300 17 Moat Pine 26. 700 525 18 Moat Pine 25. 700 525 19 Moat Pine 21. 600 450 20 Moat Hickory 22. Double Stem 600 600 21 Moat Oak 19. 550 550 550 22 Moat Hickory 23.5 650 650 650 650 650 650 650 650 650 650 650 650 650 650 650 650 650 650 <t< td=""><td></td><td></td><td></td><td></td><td></td><td></td><td></td><td></td></t<>								
12								
13								
14 Floor Oak 18.5 550 550 15 Floor Oak 26 700 700 16 Floor Oak 16 300 300 17 Moat Pine 26 700 525 18 Moat Pine 25 700 525 19 Moat Pine 21 600 450 20 Moat Hickory 22 Double Stem 600 600 21 Moat Hickory 23.5 650 650 650 22 Moat Hickory 23.5 650 650 650 23 Moat Maple 24 650 650 650 24 Moat Pine 22 600 450 950 25 Moat Maple 16 300 300 300 26 Moat Maple 16 300 300 300 </td <td></td> <td></td> <td></td> <td></td> <td></td> <td></td> <td></td> <td></td>								
15			_					
16 Floor Oak 16 300 300 17 Moat Pine 26 700 525 18 Moat Pine 25 700 525 19 Moat Pine 21 600 450 20 Moat Hickory 22 Double Stem 600 600 21 Moat Hickory 23.5 650 650 650 22 Moat Hickory 23.5 650 650 650 23 Moat Maple 24 650 650 650 24 Moat Pine 22 600 450 450 25 Moat Maple 16 300 300 300 26 Moat Maple 16 300 300 300 27 Moat Maple 16 300 300 300 29 Wall Oak 21 600 <td></td> <td></td> <td></td> <td></td> <td></td> <td></td> <td></td> <td></td>								
17 Moat Pine 26 700 525 18 Moat Pine 25 700 525 19 Moat Pine 21 600 450 20 Moat Hickory 22 Double Stem 600 600 21 Moat Hickory 23.5 650 650 650 22 Moat Hickory 23.5 650 650 650 23 Moat Maple 24 650 650 650 24 Moat Pine 22 600 450 25 25 Moat Maple 16 300 300 300 26 Moat Maple 16 300 300 300 27 Moat Maple 16 300 300 300 29 Wall Maple 16 300 300 225 30 Wall Oak 21 <td></td> <td></td> <td></td> <td></td> <td></td> <td></td> <td></td> <td></td>								
18 Moat Pine 25 700 525 19 Moat Pine 21 600 450 20 Moat Hickory 22 Double Stem 600 600 21 Moat Oak 19 550 550 22 Moat Hickory 23.5 650 650 23 Moat Maple 24 650 650 24 Moat Pine 22 600 450 25 Moat Oak 35 Yes Flux Disease 950 950 26 Moat Maple 16 300 300 300 27 Moat Maple 16 300 300 300 27 Moat Maple 16 300 300 200 28 Wall Maple 16 300 300 225 30 Wall Oak 21 600 600<								
19 Moat Pine 21 600 450 20 Moat Hickory 22 Double Stem 600 600 21 Moat Oak 19 550 550 22 Moat Hickory 23.5 650 650 23 Moat Maple 24 650 650 24 Moat Pine 22 600 450 25 Moat Oak 35 Yes Flux Disease 950 950 26 Moat Maple 16 300 300 27 Moat Maple 16 300 300 28 Wall Maple 16 300 200 29 Wall Pine 14.5 300 225 30 Wall Oak 21 600 600 31 Floor Oak 14 200 200 32 Floor Hickory 16 300 300 33 Floor Tulip Pople 19 550 550 34 Floor Snag 13 Yes 200 200 35 Floor Tulip Pople 13 200 200 36 Wall Oak 19.5 Double Stem 550 550 37 Wall Oak 15.5 Double Stem 300 300 38 Wall Oak 15.5 Double Stem 300 300 39 Wall Oak 12 Double Stem 300 300 39 Wall Oak 15.5 Double Stem 300 300 39 Wall Oak 18 Double Stem 200 200 39 Wall Oak 18 Double Stem 425 425 40 Wall Snag 24 Yes 650 650 41 Wall Snag 7 Yes 150 150 45 Floor Oak 31 No Dead Limbs 850 850 46 Floor/Wall Oak 14 No Dead Limbs 850 850 46 Floor/Wall Oak 14								
20 Moat Hickory 22 Double Stem 600 600 21 Moat Oak 19 550 550 22 Moat Hickory 23.5 650 650 23 Moat Maple 24 650 650 24 Moat Pine 22 600 450 25 Moat Oak 35 Yes Flux Disease 950 950 26 Moat Maple 16 300 300 300 27 Moat Maple 16 300 300 300 28 Wall Maple 16 300 300 300 29 Wall Pine 14.5 300 225 30 Wall Oak 21 600 600 31 Floor Hickory 16 300 300 32 Floor Hickory 16 300 300 <td></td> <td></td> <td></td> <td></td> <td></td> <td></td> <td></td> <td></td>								
21 Moat Oak 19 550 550 22 Moat Hickory 23.5 650 650 23 Moat Maple 24 650 650 24 Moat Pine 22 600 450 25 Moat Oak 35 Yes Flux Disease 950 950 26 Moat Maple 16 300 300 300 27 Moat Maple 13.5 200 200 200 28 Wall Maple 16 300 300 300 29 Wall Pine 14.5 300 225 30 Wall Oak 21 600 600 31 Floor Oak 14 200 200 32 Floor Hickory 16 300 300 300 33 Floor Tulip Popla 19 550 550 550						Double Stem		
22 Moat Hickory 23.5 650 650 23 Moat Maple 24 650 650 24 Moat Pine 22 600 450 25 Moat Oak 35 Yes Flux Disease 950 950 26 Moat Maple 16 300 300 300 27 Moat Maple 13.5 200 200 200 28 Wall Maple 16 300 300 300 29 Wall Pine 14.5 300 225 30 Wall Oak 21 600 600 31 Floor Oak 14 200 200 32 Floor Hickory 16 300 300 33 Floor Tulip Popla 19 550 550 34 Floor Tulip Popla 13 200 200 36 Wall <td></td> <td></td> <td>•</td> <td></td> <td></td> <td>Double Otem</td> <td></td> <td></td>			•			Double Otem		
23 Moat Maple 24 650 650 24 Moat Pine 22 600 450 25 Moat Oak 35 Yes Flux Disease 950 950 26 Moat Maple 16 300 300 300 27 Moat Maple 16 300 300 300 28 Wall Maple 16 300 300 300 29 Wall Maple 16 300 300 225 30 Wall Oak 21 600 600 600 31 Floor Oak 14 200 200 200 31 Floor Hickory 16 300 300 300 32 Floor Hickory 16 300 300 300 33 Floor Tulip Pople 19 550 550 550 34 Floor <t< td=""><td></td><td></td><td></td><td></td><td></td><td></td><td></td><td></td></t<>								
24 Moat Pine 22 600 450 25 Moat Oak 35 Yes Flux Disease 950 950 26 Moat Maple 16 300 300 300 27 Moat Maple 16 300 300 300 28 Wall Maple 16 300 300 300 29 Wall Pine 14.5 300 300 225 30 Wall Oak 21 600 600 600 31 Floor Oak 14 200 200 200 32 Floor Hickory 16 300 300 300 33 Floor Tulip Popla 19 550 550 550 550 34 Floor Snag 13 Yes 200 200 35 Floor Tulip Popla 13 200 200 200 36			-	•				
25 Moat Oak 35 Yes Flux Disease 950 950 26 Moat Maple 16 300 300 27 Moat Maple 13.5 200 200 28 Wall Maple 16 300 300 29 Wall Pine 14.5 300 300 30 Wall Oak 21 600 600 31 Floor Oak 14 200 200 32 Floor Hickory 16 300 300 33 Floor Tulip Popla 19 550 550 34 Floor Snag 13 Yes 200 200 35 Floor Tulip Popla 13 200 200 200 36 Wall Oak 19.5 Double Stem 550 550 37 Wall Oak 15.5 Double Stem 200 200								
26 Moat Maple 16 300 300 27 Moat Maple 13.5 200 200 28 Wall Maple 16 300 300 29 Wall Pine 14.5 300 225 30 Wall Oak 21 600 600 31 Floor Oak 14 200 200 32 Floor Hickory 16 300 300 33 Floor Tulip Popla 19 550 550 34 Floor Snag 13 Yes 200 200 35 Floor Tulip Popla 13 200 200 200 36 Wall Oak 19.5 Double Stem 550 550 37 Wali Oak 15.5 Double Stem 300 300 38 Wali Oak 12 Double Stem 200 200 39					Vac	Elux Disassa		
27 Moat Maple 13.5 200 200 28 Wall Maple 16 300 300 29 Wall Pine 14.5 300 225 30 Wall Oak 21 600 600 31 Floor Oak 14 200 200 32 Floor Hickory 16 300 300 33 Floor Tulip Poplε 19 550 550 34 Floor Snag 13 Yes 200 200 35 Floor Tulip Poplε 13 200 200 200 36 Wall Oak 19.5 Double Stem 550 550 37 Wali Oak 15.5 Double Stem 300 300 38 Wall Oak 15.5 Double Stem 200 200 39 Wali Oak 18 Double Stem 425 425 40 Wali Snag 24 Yes 650 650					165	Flux Disease		
28 Wall Maple 16 300 300 29 Wall Pine 14.5 300 225 30 Wall Oak 21 600 600 31 Floor Oak 14 200 200 32 Floor Hickory 16 300 300 33 Floor Tulip Popla 19 550 550 34 Floor Snag 13 Yes 200 200 35 Floor Tulip Popla 13 200 200 200 36 Wall Oak 19.5 Double Stem 550 550 37 Wali Oak 19.5 Double Stem 550 550 37 Wali Oak 15.5 Double Stem 300 300 38 Wali Oak 12 Double Stem 200 200 39 Wali Oak 18 Double Stem 425 425 40 Wali Snag 7 Yes 25 25 <td></td> <td></td> <td>•</td> <td></td> <td></td> <td></td> <td></td> <td></td>			•					
29 Wall Pine 14.5 300 225 30 Wall Oak 21 600 600 31 Floor Oak 14 200 200 32 Floor Hickory 16 300 300 33 Floor Tulip Popla 19 550 550 34 Floor Snag 13 Yes 200 200 35 Floor Tulip Popla 13 200 200 200 36 Wall Oak 19.5 Double Stem 550 550 37 Wall Oak 19.5 Double Stem 300 300 38 Wall Oak 15.5 Double Stem 300 300 39 Wall Oak 12 Double Stem 200 200 40 Wall Snag 24 Yes 650 650 41 Wall Snag 7 Yes 150								
30 Wall			-					
Signature Sig								
Signature Si								
33 Floor Tulip Popla 19 550 550 34 Floor Snag 13 Yes 200 200 35 Floor Tulip Popla 13 200 200 36 Wall Oak 19.5 Double Stem 550 550 37 Wali Oak 15.5 Double Stem 300 300 38 Wall Oak 12 Double Stem 200 200 39 Wali Oak 18 Double Stem 200 200 39 Wali Snag 24 Yes 650 650 40 Wali Snag 24 Yes 25 25 41 Wali Snag 4 Yes 25 25 42 Wali Snag 7 Yes 150 150 43 Wali Snag 7 Yes 25 25 44 Wali Snag 7 Yes 150 150 45 Floor Oak 31								
Shag 13 Yes 200 200 200 200 35 Floor Tulip Poplε 13 200 200 200 36 Wall Oak 19.5 Double Stem 550 550 550 37 Wall Oak 15.5 Double Stem 300 300 38 Wall Oak 12 Double Stem 200 200 290 39 Wall Oak 18 Double Stem 425 425 425 440 Wall Snag 24 Yes 650 650 650 41 Wall Snag 4 Yes 25 25 25 42 Wall Snag 7 Yes 150 150 150 43 Wall Snag 7 Yes 25 25 25 44 Wall Snag 7 Yes 150 150 150 45 Floor Oak 31 No Dead Limbs 850 850 46 Floor/Wall Oak 14 Double Stem 200			•					
35 Floor Tulip Popl€ 13 200 200 36 Wall Oak 19.5 Double Stem 550 550 37 Wall Oak 15.5 Double Stem 300 300 38 Wall Oak 12 Double Stem 200 200 39 Wall Oak 18 Double Stem 425 425 40 Wall Snag 24 Yes 650 650 41 Wall Snag 4 Yes 25 25 42 Wall Snag 7 Yes 150 150 43 Wall Snag 7 Yes 25 25 44 Wall Snag 7 Yes 150 150 45 Floor Oak 31 No Dead Limbs 850 850 46 Floor/Wall Oak 14 200 200 200					V			
36 Wall Oak 19.5 Double Stem 550 550 37 Wall Oak 15.5 Double Stem 300 300 38 Wall Oak 12 Double Stem 200 200 39 Wall Oak 18 Double Stem 425 425 40 Wall Snag 24 Yes 650 650 41 Wall Snag 4 Yes 25 25 42 Wall Snag 7 Yes 150 150 43 Wall Snag 4 Yes 25 25 44 Wall Snag 7 Yes 150 150 45 Floor Oak 31 No Dead Limbs 850 850 46 Floor/Wall Oak 14 200 200 200					Yes			
37 Wall Oak 15.5 Double Stem 300 300 38 Wall Oak 12 Double Stem 200 200 39 Wall Oak 18 Double Stem 425 425 40 Wall Snag 24 Yes 650 650 41 Wall Snag 4 Yes 25 25 42 Wall Snag 7 Yes 150 150 43 Wall Snag 4 Yes 25 25 44 Wall Snag 7 Yes 150 150 45 Floor Oak 31 No Dead Limbs 850 850 46 Floor/Wall Oak 14 200 200 200						Daubla Otam		
38 Wall Oak 12 Double Stem 200 200 39 Wall Oak 18 Double Stem 425 425 40 Wall Snag 24 Yes 650 650 41 Wall Snag 4 Yes 25 25 42 Wall Snag 7 Yes 150 150 43 Wall Snag 4 Yes 25 25 44 Wall Snag 7 Yes 150 150 45 Floor Oak 31 No Dead Limbs 850 850 46 Floor/Wall Oak 14 200 200 200								
39 Wall Oak 18 Double Stem 425 425 40 Wall Snag 24 Yes 650 650 41 Wall Snag 4 Yes 25 25 42 Wall Snag 7 Yes 150 150 43 Wall Snag 4 Yes 25 25 44 Wall Snag 7 Yes 150 150 45 Floor Oak 31 No Dead Limbs 850 850 46 Floor/Wall Oak 14 200 200 200								
40 Wall Snag 24 Yes 650 650 41 Wall Snag 4 Yes 25 25 42 Wall Snag 7 Yes 150 150 43 Wall Snag 4 Yes 25 25 44 Wall Snag 7 Yes 150 150 45 Floor Oak 31 No Dead Limbs 850 850 46 Floor/Wall Oak 14 200 200								
41 Wall Snag 4 Yes 25 25 42 Wall Snag 7 Yes 150 150 43 Wall Snag 4 Yes 25 25 44 Wall Snag 7 Yes 150 150 45 Floor Oak 31 No Dead Limbs 850 850 46 Floor/Wall Oak 14 200 200					.,	Double Stem		
42 Wall Snag 7 Yes 150 150 43 Wall Snag 4 Yes 25 25 44 Wall Snag 7 Yes 150 150 45 Floor Oak 31 No Dead Limbs 850 850 46 Floor/Wall Oak 14 200 200			-			:		
43 Wali Snag 4 Yes 25 25 44 Wall Snag 7 Yes 150 150 45 Floor Oak 31 No Dead Limbs 850 850 46 Floor/Wall Oak 14 200 200			-					
44 Wall Snag 7 Yes 150 150 45 Floor Oak 31 No Dead Limbs 850 850 46 Floor/Wall Oak 14 200 200			-					
45 Floor Oak 31 No Dead Limbs 850 850 46 Floor/Wall Oak 14 200 200			-					
46 Floor/Wall Oak 14 200 200			_					
					No	Dead Limbs		
47 [[aaa/Mail Calc 42]								
	47	Floor/Wall		13			200	
48 Floor Oak 15 300 300	48	Floor	Oak	15			300	300

49	Wall		22			600	600
50	Moat		15.5			300	225
51	Moat	Pine	21.5			600	450
52	Moat	Oak	15			300	300
53	Moat	Pine	14			200	150
54	Wall	Pine	18	Yes		425	318.75
55	Floor	Pine	27			750	562.5
56	Floor	Oak	20	4		550	550
57	Fioor	Hickory	12	÷		200	200
58	Floor		19			550	412.5
59	Floor/Wail		25			700	700
60	Floor		13			200	200
61	Traverse		17.5			425	318.75
62	Traverse		15			300	300
63	Floor	Snag	14	Yes		200	200
64	Floor	Oak	16.5			425	425
65	Floor	Pine	14		Double Stem	200	150
66	Floor	Oak	18			425	425
67	Floor	Maple	13			200	200
68	Traverse	Pine	19			550	412.5
69	Traverse	Pine	19			550	412.5
70	Floor	Pine	29			800	600
71	Floor	Oak	17			425	425
72	FloorFloor		12		Double Stem	200	200
73	Floor	Oak	18		Double Stem	425	425
		Oak	24		Double Stern	650	650
74 75	Traverse		12			200	200
75 70	Traverse	Oak				200	200
76	Traverse	Oak	13.5			550	550
77	Traverse	Oak	18.5			200	200
78	Traverse	Oak	12				
79 -	Traverse	Oak	21			600	600
80	Traverse	Snag	4.5	Yes		25	25
81	Traverse	American I				200	200
82	Traverse	Pine	18			425	318.75
83	Traverse	Oak	12.5			200	200
84	Floor	Hickory	14			200	200
85	Floor	Hickory	14			200	200
86	Floor	Hickory	14			200	200
87	Floor	Pine	16			300	225
88	Floor	Pine	18			425	318.75
89	Floor	Oak	21		Double Stem	600	600
90	Floor	Oak	17		Double Stem	425	425
91	Wall	Oak	21			600	600
92	Wali	Pine	21	*		600	450
93	Wali	Pine	21			600	450
94	Wall	Oak	21		Double Stem	600	600
95	Wali	Oak	16.5		Double Stem	425	425
96	Wall	Pine	17			425	318.75
97	Moat		-16			300	225
98	Wall	Pine	23			650	487.5
99	Floor/Wal		23			650	650
=							

					*		
100	Floor	Pine	16		, t	300	225
101	Wall	Oak	16			300	300
102	Wall	Oak	43 🛣	in the second second	1. 1. 1. 1. 1. 1. 1. 1. 1. 1. 1. 1. 1. 1	1150	1150
103	Floor	Maple	12	• :		200	200
104	Fioor	Maple	17			425	425
105	Floor	Oak	12.5			200	200
106	Floor	Maple	12			200	200
107	Moat	Pine	16			300	225
108	Moat	Oak	21	No	Dead Limbs	600	600
109	Moat	Pine	19			550	412.5
110	Moat	Pine	19			550	412.5
111	Moat	Pine	13.5			200	150
112	Moat	Pine	22			600	450
113	Wall	Maple	18			425	425
114	Wali	Pine	17.5			425	318.75
115	Moat	Oak	12			200	200
116	Moat	Pine	20.5			600	450
117	Moat	Pine	13.5			200	150
118	Moat	Oak	14			200	200
119	Moat	Oak	14	No	Dead Limbs	200	200
120	Moat	Pine	19			550	412.5
121	Moat	Oak	12			200	200
122	Moat	Oak	22			600	600
123	Moat	Oak	43		Double Stem	1150	1150
124	Moat	Pine	26			700	52 5
125	Moat	Oak	17			425	425
126	Moat	Oak	20.5			600	600
127	Moat	Snag	7	Yes		150	150
128	Moat	Snag	6	Yes		25	25
129	Moat	Oak	20			550	550
130	Moat	Oak	13.5			200	200
131	Moat	Snag	12	Yes		200	200
132	Moat	Oak	12	103		200	200
133	Moat	Oak	14			200	200
134	Moat	Pine	20	*		550	412.5
135	Moat	Oak	15			300	300
136	Moat	Oak	14.5			300	300
137	Moat	Oak	22			600	600
138	Moat	Pine	20			550	412.5
139			24.5			700	700
	Wall	Oak Snag	11.5	Yes		200	200
140	Wall	_		165		550	412.5
141	Wali	Pine	20			425	425
142	Wall	Oak	16.5			300	300
143	Wall	Oak	14.5			200	150
144	Wall	Pine	14				
145	Moat	Pine	13			200	150
146	Moat	Pine	16			300	225
147	Moat	Oak	16			300	300
148	Wali	Oak	. 17			425	425
149	Wall	Pine	20			550	412.5
150	Moat	Pine	20			550	412.5

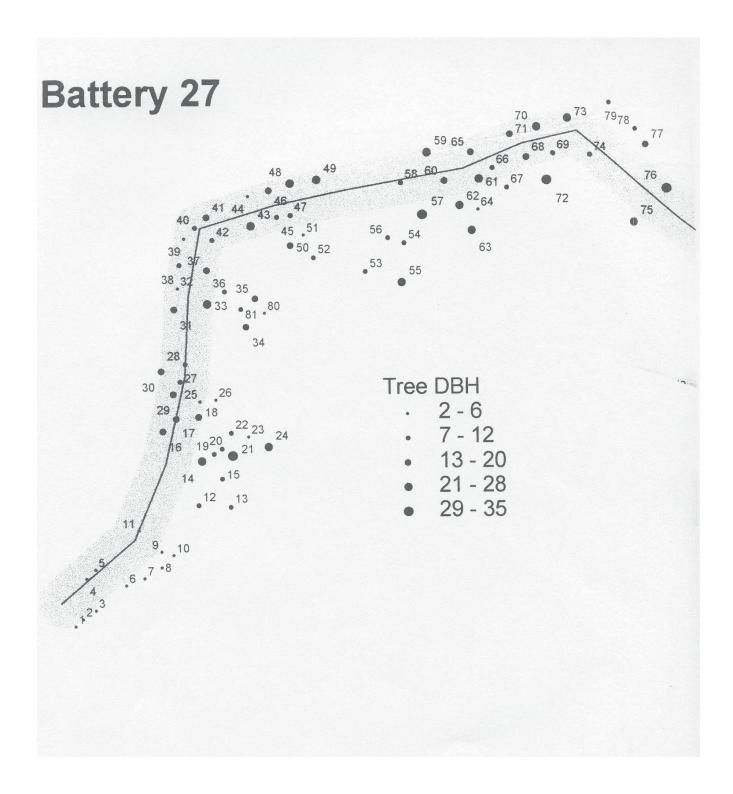
151	Moat	Pine	19			550	412.5
152	Wall	Snag	28	Yes		750	750
153	Wall	Pine	20		4	550	412.5
154	Wall	Sweet Gur				300	300
155	Floor	Sweet Gur				200	200
156	Floor	Sweet Gur				200	200
157	Floor	Pine	16			300	225
158	Moat	Pine	18			425	318.75
159	Moat	Pine	20			550	412.5
160	Moat	Pine	18.5			550	412.5
161	Wall	Hickory	17.5			425	425
162	Wall	Pine	19			550	412.5
163	Wall	Hickory	12			200	200
164	Moat/Wall	Maple	13			200	200
165	Wali	Pine	19.5			550	412.5
166	Moat/Wall	Pine	20			550	412.5
167	Moat	Sweet Gur	· 16			300	300
168	Moat	Sweet Gur	17			425	425
169	Moat	Oak	21.5			600	600
170	Moat	Maple	16			300	300
171	Moat	Pine	19			550	412.5
172	Moat	Oak	19			550	550
173	Moat	Oak	21			600	600
174	Wall	Oak	13.5		Triple Stem	200	200
175	Wall	Oak	10	Yes	Triple Stem	175	175
176	Wail	Oak	17		Triple Stem	425	425
177	Floor	Pine	20			550	412.5
178	Floor	Oak	18		•	425	425
179	Floor/Wall		14			200	150
180	Floor	Sweet Gun				425	425
181	Floor	Oak	17		Double Stem	425	425
182	Floor	Oak	15		Double Stem	300	300
183	Floor	Oak	18		Doddio Otom	425	425
184	Floor	Sweet Gun				200	200
185	Traverse	Hickory	12.5			200	200
186	Traverse	Sweet Gun				200	
187	Floor	Snag	29	Yes		800	200 800
188	Traverse	Oak	21	100		600	600
189	Traverse	Pine	14.5			300	225
190	Floor	Pine	18			425	318.75
191	Floor	Pine	15			300	225
192	Floor	Oak	27.5		Double Stem	750	
193	Floor	Pine	18		Double Stelli	425	750
194	Floor	Pine	16			300	318.75
195	Wall	Oak	14			200	225
196	Wall	Pine	17				200
197	Wall	Oak	30			425	318.75
198	Wall	Oak	22			800	800
199	Floor	Pine	16			600	600
200	Floor	Pine	16			300	225
201	Floor	Oak	12			300	225
	. 1001	Jun	14			200	200

202	Floor/Wall	Oak	26		Double Stem	700	700
203	Floor/Wall		20.5	Yes	Double Stem	600	600
204	Floor/Wall	_	14	Yes		200	200
205	Wali	Maple	16			300	300
206	Floor/Wall		15			300	300
207	Floor/Wall	Oak	14		Double Stem	200	200
208	Floor/Wall	Oak	14		Double Stem	200	200
209	Floor	Oak	31			850	850
210	Wall	Pine	14	100		200	150
211	Wall	Pine	16			300	225
212	Wali	Pine	14			200	150
213	Floor	Oak	25			700	700
214	Floor	Oak	24			650	650
215	Floor	Oak	16.5			425	425
216	Floor	Oak	16			300	300
217	Floor	Oak	27			750	750
218	Floor	Oak	15.5			300	300
219	Wall	Oak	17			425	425
220	Wali	Pine	14			200	150
221	Floor	Oak	15			300	300
222	Floor	Oak	29			800	800
223	Floor/Wall	Oak	14		Double Stem	200	200
224	Floor/Wall	Oak	12		Double Stem	200	200
225	Floor	Oak	25			700	700
226	Floor	Oak	20			550	550
227	Magazine	Pine	16			300	225
228	Floor	Pine	15			300	225
229	Floor	Oak	12			200	200
230	Floor	Hickory	13			200	200
					Total Price	\$95,175	\$86,206

Cruised by Brian McCleaf 9/4/97

231	FLOOR	W. OAK	36 BASE	Double LEADER 2426"c.
232	kloom	W OAK	18" dbh.	
233	twon	W DAK	14" dbh.	A
234	FLOUR	W. ORK	36" BASE	DOUBLE LEADER 18°C
235	Fluar.	W. DAIL	24"d.bh.	
236	FLUOR	How	TWIN 8"c	•

ADDENOUN BY POSER SHERRY 7/20/99

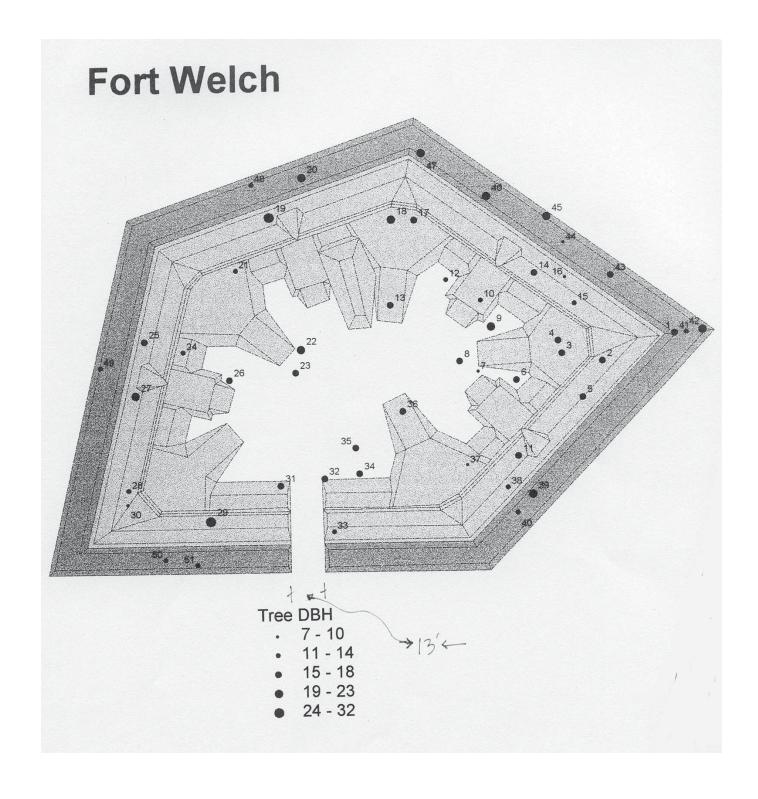


Battery 27

Number	Location	Species	Dbh	Hazard	Comments	Cost	Adjusted Cost
1		Deciduous	3			25	25
2		Deciduous	3			25	25
3		Deciduous	3			25	25
4		Deciduous	3			25	25
5		Deciduous	. 3			25	25
6		Deciduous	3			25	25
7		Pine	3			25	18.75
8		Deciduous	2			10	10
9		Deciduous	3			25	25
10		Deciduous	4			25	25
11		Deciduous	4	split		25	25
12		Pine	12			200	150
13		Deciduous	9			150	150
14	1	Deciduous	26			700	700
15		Deciduous	9			150	150
16		Deciduous	. 20			550	550
17		Cedar	17			425	425
18		Cedar	18			425	425
19		Deciduous	7			150	150
20		Deciduous	8			150	150
21		Pine	30			800	600
22		Deciduous	8			150	150
23		Deciduous	4			25	25
24	•	Pine	28			750	562.5
25		Cedar	5			25	25
26		Deciduous	- 5			25	25
27		Deciduous	12			200	200
28		Cedar	10			175	175
29		Deciduous	18			425	425
30		Deciduous	17			425	425
31		Cedar	20			550	550
32		Deciduous	5			25	25
33		Cedar	25		•	700	700
34		Deciduous	. 16			300	300
35		Cedar	13		÷	200	200
36		Deciduous	8			150	150
37		Cedar	13			200	200
38		Deciduous	11			175	175
39		Deciduous	4			25	25
40		Deciduous	9			150	150
41		Deciduous	14			200	200
42		Cedar	9			150	150
43		Pine	25			700	525
44		Cedar	6			25	25
45		Deciduous	8			150	
46		Deciduous	18			425	
. 47		Cedar	8			150	150
48	1	Pine	27	snag		50	37.5

49	Deciduous	27	split	Double Stem (14/13)	400	400
50	Deciduous	18			425	425
51	Cedar	5			25	25
52	Cedar	10			175	175
53	Cedar	10			175	175
54	Cedar	12			200	200
55	Pine	. 24		·	650	487.5
56	Pine	8	snag		150	112.5
57	Pine	30			800	600
58	Deciduous	11	•		175	175
59	Pine	24			650	487.5
60	Cedar	13			200	200
61	Pine	22			600	450
62	Deciduous	25			700	700
63	Deciduous	25		,	700	700
64	Deciduous	4			25	25
65	Cedar	14			200	200
6,6	Deciduous	8			150	150
<u>6</u> 7	Holly	7			150	150
68	Cedar	16			300	300
69	Deciduous	7			150	150
' 70	Deciduous	24	•		650	650
71	Deciduous	14			200	200
72	Deciduous	31			850	850
73	Pine	24			650	487.5
74	Deciduous	8			150	150
75	Deciduous	25			700	700
76	Deciduous	35			950	950
77	Deciduous	13			200	200
78	Deciduous	9			150	150
79	Deciduous	8			150	150
80	Deciduous	4			25	25
81	Deciduous	_11			175	175
Carinos hu Data	- 11-11-0/5/00		~	Total Price	\$22,310	\$20,829

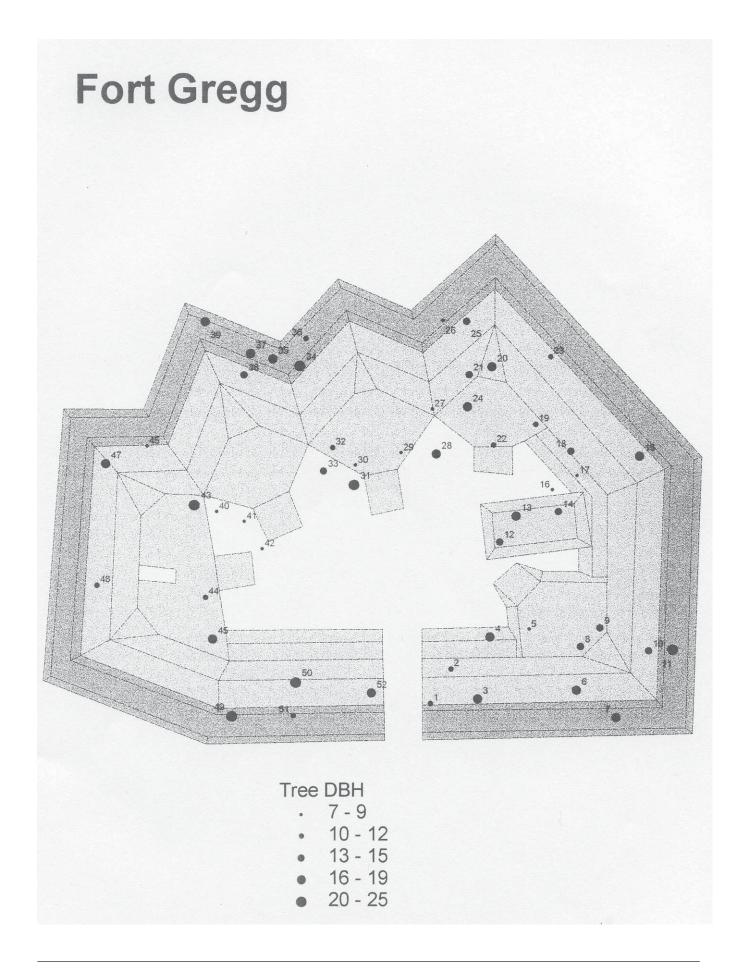
Cruised by Brian Hall 6/5/98



Fort Welch

1 N 2 N 3 N 4 N 5 N 5 N 6 F 7 F 8 F 9 F 10 N 11 N 12 F 13 N 14 N 15 N 16 N 17 N 18 N 19	Wall Wall Wall Wall Floor Floor Floor Floor	Pine Pine Pine Pine Deciduous Pine Pine Deciduous Pine Pine Pine Deciduous Pine Pine Pine Pine Pine Pine Pine Pine	18 16 17 16 18 18 10 17 20 14 18 12 16 16 14 10 15 20	Dea			425 300 425 300 425 425 175 425 550 200 425 200 300 300 200	225 200 131.25
3 V 4 V 5 V 6 F 7 F 8 F 9 F 10 V 11 V 12 F 13 V 14 V 15 V 16 V 17 V 18 V 19 V 20 M 21 V 22 F 23 F 24 V	Wall Wall Floor Floor Wall Wall Floor Wall Wall Wall Wall Wall Wall Wall Wal	Pine Deciduous Pine Pine Deciduous Pine Pine Pine Deciduous Pine Pine Pine Pine Pine Pine Pine Pine	17 16 18 18 10 17 20 14 18 12 16 16 16 14 10 15 20	Dea			425 300 425 425 175 425 550 200 425 200 300 200 175	318.75 300 318.75 318.75 175 318.75 412.5 150 425 150 225 225 200
3 V 4 V 5 V 6 F 7 F 8 F 9 F 10 V 11 V 12 F 13 V 14 V 15 V 16 V 17 V 18 V 19 V 20 N 21 V 22 F 23 F 24 V	Wall Wall Floor Floor Wall Wall Wall Wall Wall Wall Wall Wal	Deciduous Pine Pine Deciduous Pine Pine Pine Deciduous Pine Pine Pine Pine Pine Pine Pine Pine	16 18 10 17 20 14 18 12 16 16 14 10 15 20	Dea			300 425 425 175 425 550 200 425 200 300 300 200	300 318.75 318.75 175 318.75 412.5 150 425 150 225 225 200 131.25
5 V 6 F 7 F 8 F 9 F 10 V 11 V 12 F 13 V 14 V 15 V 16 V 17 V 18 V 19 V 20 M 21 V 22 F 23 F 24 V 24	Wall Floor Floor Wall Wall Wall Wall Wall Wall Wall Wal	Pine Pine Deciduous Pine Pine Pine Deciduous Pine Pine Pine Pine Deciduous Pine Pine Deciduous Pine Pine Pine Pine Pine Pine	18 10 17 20 14 18 12 16 16 14 10 15 20	Dea			425 425 175 425 550 200 425 200 300 300 200	318.75 318.75 175 318.75 412.5 150 425 150 225 225 200 131.25
6 F7 F8 F9 F10 V111 V12 F13 V14 V15 V16 V17 V18 V19 V122 F122 F123 F124 V1	Floor Floor Floor Wall Wall Wall Wall Wall Wall Wall Wal	Pine Deciduous Pine Pine Deciduous Pine Pine Pine Pine Pine Pine Deciduous Pine Pine Pine Pine Pine	18 10 17 20 14 18 12 16 16 16 14 10 15 20	Dea			425 175 425 550 200 425 200 300 300 200	318.75 175 318.75 412.5 150 425 150 225 225 200 131.25
7 F 8 F 9 F 10 V 11 V 12 F 13 V 14 V 15 V 16 V 17 V 18 V 20 M 21 V 22 F 23 F 24 V 24	Floor Floor Wall Wall Floor Wall Wall Wall Wall Wall Wall Wall Wal	Deciduous Pine Pine Deciduous Pine Pine Pine Pine Pine Deciduous Pine Pine Pine Pine Pine Pine Pine	10 17 20 14 18 12 16 16 14 10 15 20	Dea			175 425 550 200 425 200 300 300 200	175 318.75 412.5 150 425 150 225 225 200 131.25
7 F8 F9 F10 V111 V12 F13 V14 V15 V16 V17 V18 V19 V20 M21 V22 F23 F4 V1	Floor Floor Wall Wall Wall Wall Wall Wall Wall Wal	Pine Pine Deciduous Pine Pine Pine Pine Pine Deciduous Pine Pine Pine Pine Pine Pine	17 20 14 18 12 16 16 14 10 15 20	Dea			425 550 200 425 200 300 300 200	318.75 412.5 150 425 150 225 225 200 131.25
9 F 10 V 11 V 12 F 13 V 14 V 15 V 16 V 17 V 18 V 19 V 20 M 21 V 22 F 23 F 24 V 24	Floor Wall Wall Floor Wall Wall Wall Wall Wall Wall Wall Mall M	Pine Pine Deciduous Pine Pine Pine Deciduous Pine Pine Pine Pine Pine Pine Pine	20 14 18 12 16 16 14 10 15 20	Dea			550 200 425 200 300 300 200 175	412.5 150 425 150 225 225 200 131.25
10 V 11 V 12 F 13 V 14 V 15 V 16 V 17 V 18 V 19 V 20 M 21 V 22 F 23 F	Wall Wall Floor Wall Wall Wall Wall Wall Wall Wall Mall M	Pine Deciduous Pine Pine Deciduous Pine Pine Pine Pine Pine Pine Pine	14 18 12 16 16 14 10 15 20	Dea		· · · · · ·	200 425 200 300 300 200 175	150 425 150 225 225 200 131.25
11 V 12 F 13 V 14 V 15 V 16 V 17 V 18 V 19 V 20 M 21 V 22 F 23 F	Wali Floor Wali Wali Wali Wali Wali Wali Moat Wali	Deciduous Pine Pine Deciduous Pine Pine Pine Pine Pine Pine	18 12 16 16 14 10 15 20	Dea			425 200 300 300 200 175	425 150 225 225 200 131.25
12 F 13 V 14 V 15 V 16 V 17 V 18 V 19 V 20 M 21 V 22 F 23 F	Floor Wall Wall Wall Wall Wall Wall Moat Wall	Pine Pine Pine Deciduous Pine Pine Pine Pine	12 16 16 14 10 15 20	Dea			200 300 300 200 175	150 225 225 200 131.25
13 V 14 V 15 V 16 V 17 V 18 V 19 V 20 M 21 V 22 F 23 F	Wali Wali Wali Wali Wali Wali Moat Wall	Pine Pine Deciduous Pine Pine Pine Pine	16 16 14 10 15 20	Dea			300 300 200 175	225 225 200 131.25
13 V 14 V 15 V 16 V 17 V 18 V 19 V 20 M 21 V 22 F 23 F	Wali Wali Wali Wali Wali Wali Moat Wali	Pine Deciduous Pine Pine Pine Pine Pine	16 14 10 15 20	Dea			300 200 175	225 200 131.25
14 V 15 V 16 V 17 V 18 V 19 V 20 M 21 V 22 F 23 F	Wall Wall Wall Wall Wall Moat Wall	Deciduous Pine Pine Pine Pine	14 10 15 20	Dea			200 175	200 131.25
15 V 16 V 17 V 18 V 19 V 20 M 21 V 22 F 23 F	Wall Wall Wall Wall Moat Wall	Pine Pine Pine Pine	10 15 20	Dea	.a		175	131.25
16 V 17 V 18 V 19 V 20 M 21 V 22 F 23 F	Wall Wall Wall Wall Moat Wall	Pine Pine Pine	15 20	Dea				
17 V 18 V 19 V 20 M 21 V 22 F 23 F	Wali Wali Wali Moat Wali	Pine Pine Pine	20	Dea			200	
18 V 19 V 20 M 21 V 22 F 23 F 24 V	Wall Wall Moat Wall	Pine Pine	20		a		300	225
19 V 20 M 21 V 22 F 23 F 24 V	Wall Moat Wall	Pine					550	412.5
20 M 21 V 22 F 23 F 24 V	Moat Wall		26	-			. 700	525
21 V 22 F 23 F 24 V	Wall		19				550	
22 F 23 F 24 V		Pine	13				200	
23 F 24 V		Deciduous	19				550	
24 V	Floor	Deciduous	17				425	
	Wall	Deciduous	14				200	
	Wall	Pine	17				425	
26 F	Floor	Pine	15				300	
	Wall	Pine	21				600	
	Wali	Pine	13				200	
	Wall	Deciduous	32	Holl	οw		850	
	Wall	Deciduous	8		• • •		150	
	Wali	Pine	18				425	
	Floor	Pine	16				300	
	Wali	Pine	14				200	
	Floor	Pine	17				425	
	Floor	Pine	18				425	
	Wall	Pine	17				425	
	Wali	Pine	10				175	
	Wall	Pine	12				200	
	Moat	Deciduous	19				550	
	Moat	Pine	13	Dea	ıd .		200	
	Moat	Deciduous	12	500			200	
	Moat	Deciduous	20				550	
	Moat	Deciduous	18			1	425	
	Moat	Deciduous	7				150	
	Moat	Pine	19				550	
	Moat	Pine	20				550	
	Moat	Pine	23				650	
	Moat	Pine	23 14				200	
		Pine	12				200	
	Moat	Pine	13				200	
	Moat	Pine	13				200	
51	Moat	1-111 0	13			Total Price	\$18,450	

Cruised by Brian Hall March 1998



Fort Gregg

Number		on Species	Dbh	Hazard	Comments	Cost	Adjusted Cos
1	Wall	Deciduous	11			175	175
2 .	Wall	Pine	. 12			200	15
2 . 3	Wall	Pine	17			425	318.7
4	Wali	Pine	17			425	318.7
5	Wall	Deciduous	9			150	15
6	Wall	Pine	16			300	22
7	Moat	Deciduous	17			425	42
В	Wall	Deciduous	14			200	20
9	Wall	Pine	15			300	22
10	Wail	Pine	14			200	150
11	Moat	Deciduous	22		Triple Stem (9/6/7)	450	45
12	Wall	Pine	14			200	150
13	Wali	Pine	16			300	229
14	Wall	Pine	15			300	22
15	Wall	Pine	18			425	318.7
16	Floor	Deciduous	7			150	150
17	Wall	Deciduous	9			150	
18	Wall	Pine	14			200	150 150
19	Wall	Pine	12			200	
20	Wall	Pine	18			425	150
21	Wall	Pine	14				318.75
22	Wall	Deciduous	- 11			200	150
23	Wall	Pine	11			175	175
24	Wall	Pine	17			175	131.25
25	Wall	Pine	13			425	318.75
26	Moat	Deciduous				200	150
27	Wall		9			150	150
28	Floor	Deciduous Pine	8			150	150
29.	Wall	Deciduous	19 7			550	412.5
30	Wall	Deciduous				150	150
31	Floor		9		,	150	150
32	Wall	Pine	21			600	450
		Deciduous	11			175	175
33	Floor	Pine	14			200	150
34	Wall	Deciduous	20		34 & 35 joined	550	550
35	Moat	Deciduous	17.			425	425
36	Moat	Deciduous	10			175	175
37	Moat	Deciduous	17			425	425
38	Wall	Deciduous	13			200	200
39	Moat	Pine	17			425	318.75
10	Wall	Deciduous	9			150	150
11	Wall	Deciduous	9			150	150
12	Floor	Deciduous	7			150	150
13	Wali	Pine	25			700	525
14	Wali	Deciduous	11			175	175
15	Wall	Pine	19			550	412.5
16	Wall	Pine	7			150	112.5
17	Wall	Pine	16			300	225
	Wall	- Deciduous	⁻ 12			200	200
	Moat	Pine	22 –			600	450
	Wall	Pine	21 _			600	450
	Moat	Deciduous	- 12	•		200	200
2	Wall	Pine	17 -	and the second		425	318.75
					Total Price	\$15,450	\$12,950

List of Species and Characteristics:

Indian Grass * Sourghastrum nutans grows easily from seed, thrives in shade, 3-8' height, rhizomatous, dry soil, drought tolerant, naturalistic planting

Indian or Wood Grass Andropogon nutans grows on barren soils and sandy plains, flowers from July to September, warm season grass

Poverty Grass (Three-awned Grass] Aristada dichotoma, purpurescens, tuberculosa

Arrowfeather Threeawn Aristida purpurescens cool season, early growth, 4"-12" full sun to shade Switchgrass Panicum virgatum warm season, rhizomatous

Variable Panic Grass* Dichanthelium commutatum

Annual Ryegrass Lolium temulentum fast growing nurse grass will yield to perennial species within one year

Tall Fescue Festuca pratensis, F. elatior: also called "Meadow Fescue" introduced throughout cooler parts of North America, native of Eurasia, sometimes called English Bluegrass [Hitchcock] Grows in dense clumps, drought resistant, excellent erosion control along levees and stream banks, grows well in poor acid soils, or in shady woods [Flint, 1858]

Meadow Fescue Festuca pratensis most commonly known as Randall Grass in Va. good forage value Red Fescue* Festuca rubra forms a sod, provides a habitat for wild turkey, shade tolerant, controls erosion, dry woods, roadsides, waste ground and ballast. Range in eastern U.S. and in the western mountains, Native in Europe, Asia and North Africa as well as North America, most occurrences in the eastern states seem to be introductions, long rhizomatous root system, grows to 36"

Hard Fescue Festuca duriscula

Blue Fescue Festuca glauca var. "Blau Silber" 8" clumping evergreen, summer heat tolerant, dry site, good ground cover, ornamental

Sheep's Fescue Festuca amethystina blue-grey, flowers in late spring, 8-12", good ground cover but short-lived to 3 years, good soil holding capability

Purple Top *Tridens flavus* shade loving, grows easily from seed, tufts and clumps, 12"-28" tall, warm season, deep burgundy flowers arrive late in summer, golden tan color in fall and winter, self-sowing, full sun to moderate shade, drought tolerant

Splitbeard Bluestem Andropogon tenarius warm season grass

Little Bluestem* Schizachyrium scoparium 2-3' height, clump forming, naturalistic planting, warm season Broomsedge* Andropogon virgincus warm season clump grass, 2'-4' tall, full sun

Poverty Oatgrass* Danthonia spicata

Weeping Love Grass Eragrostis curvula 12-24" mounding habit, drought tolerant, evergreen in mild climates, grows easily from seed, great slope retention not considered to be highly invasive

Purple Love Grass Eragrostis spectabilis warm season perennial bunch grass, 1-3' grows easily from seed, dry sites, drought tolerant, natural planting, will increase under controlled annual burning, grows in colonies, some plants produce slender rhizomes, highly compatible with other species, range native to Va and all states east of the Rockies

Autumn Bentgrass* Agrostis perennans Clump grass, grows well in light shade to full sun, in hydric to dry conditions, 8" to 30" flowers late summer to autumn

Creeping Bentgrass Agrostis stolonifera grows in fresh water marshes and hydric fields, 8" to 20" full to partial sun, stoloniferous roots provide good erosion control

Side Oats Grama Bouteloua curtipendula grows easily from seed, full sun, poor soils, drought tolerant, dense, clumping, rhizomes, 1-2 feet tall, birds [sparrows] eat seeds, flowering stalks in early summer, stems persist through winter- first purple with frost then golden yellow, naturalizes with wildflowers and is appealing with gray-leaved artemisias

Wild Virginia Rye* Elymus virginicus partial shade /sun, produces best in 20-30% shade and when mixed with other grasses, dormant in summer hot months, grows in late fall, 50-60 degrees cool season bunch grass, 3-4' not a high forage producer, likes moist soil and drainages, seed is eaten by upland game birds

Canadian Wild Rye Elymus canadensis similar attributes of Virginia Wild Rye and readily available commercially

Creeping Wild Rye Elymus tritichoides 2-4' fast spreading native of American West, considered invasive Bermuda Grass Cynodon dactylon full sun, stoloniferous, considered invasive

Buffalo Grasss Buchloe dactyloides 4-6" fine textured, spreading, stoloniferous roots, great soil retention, birds love the seeds, full sun drought tolerant, not hydric, does well in poor soil, but slow- spreading [plugs] stolons are invasive, gray-green turf turns brown in cold weather and turns green in late spring, does not need cutting

Orchard Grass Dactylis glomerata warm season, calcareous loam and gravel, introduced from North Africa and Europe

Poverty Oatgrass * Danthonia spicata

Crabgrass Digitaria sanguinalis

Joe Pye Weed Eupatotium fistulosum showy pink and purplish flowers attract butterflies, can grow to height of 5-6 feet

Creeping Phlox * Phlox stolonifera showy pink and purple flowers attract butterflies

Round headed Bush Clover Lespedeza capitata, nitrogen fixing legume fibrous roots, yellowish white flower provides food for wildlife

Partridge Pea* Chamaecrista fasculata full sun, drought tolerant, 8"-16" tall, yellow flowers, grows well in poor soils, self-seeding, nitrogen fixing legume, highly compatible with other species.

*denotes listing with Virginia Native Plant Society

FINDING OF NO SIGNIFICANT IMPACT PRESERVATION OF CIVIL WAR EARTHEN FORTIFICATIONS Petersburg National Battlefield

During the past ten years, Petersburg National Battlefield (PNB) has examined management practices in order to enhance interpretive and visitor experience opportunities and to determine the best methods to preserve significant Civil War fortifications. This project provides the best alternatives in order to meet these needs.

The National Park Service (NPS) prepared an Environmental Assessment (EA) in accordance with the National Environmental Policy Act (NEPA) and NPS Director's Order 12 to determine the extent that this proposal and several alternatives have for significant impacts on the environment.

Purpose

The purpose of this project is to enhance interpretive and visitor experience opportunities on eleven significant Civil War fortifications in Petersburg National Battlefield and to preserve those fortifications to the greatest extent possible. The project is intended to address three needs.

- improve the condition and presentation/appearance of the fortifications;
- improve visitor accessibility, visibility, and understanding of the interrelationship of the fortifications; and
- reduce the damage caused by tree windthrow and tree mortality on the fortifications.

Context

Petersburg National Battlefield, one of approximately 390 units of the National Park System in the United States, is a 2700-acre area of open and forested space. One area of the park lies adjacent to the City of Petersburg and Fort Lee, Virginia. Another area is located in the rural setting of Dinwiddie County, Virginia. The park's purpose, as stated in the enabling legislation of July 3, 1926, is as follows:

"In order to commemorate the campaign and siege and defense of Petersburg, Virginia in 1864 and 1865 and to preserve for historical purposes the breastworks, earthworks, walls or other defenses or shelters used by the armies therein, the battlefields at Petersburg, in the State of Virginia, are declared a national battlefield..."

The impetus of interpreting and protecting these fortifications is explicitly addressed in the legislation and this proposed project will achieve those results.

The project entails carefully removing selected trees, or in some instances, all trees, from eleven fortifications covering a total area of 16.8 acres. Cleared areas will be hydroseeded with grass and will be maintained through annual mowing cycles. Areas remaining under forest cover will be inspected annually in order to indentify and remove trees that pose a serious hazard to the earthworks in the project area. Spot treatment for re-seeding the stump and bare areas with grass will follow tree removal. The project will also provide interpretive trails and waysides within the fortifications.

Proposed Action and Alternatives Considered

The proposed action (alternative 4) will remove trees and shrubs on Forts Conahey, Fisher, Wheaton, Welch, and Battery 27 (which are presently under forest cover). Any existing grass cover will be retained and unvegetated areas will be reseeded. The action also proposes removing all trees from Forts Friend and Haskell and Colquitt's Salient, (which are primarily in grass); removing all trees greater than 12 inches in diameter from Elliott's Salient, (which is also primarily in grass); and removes hazard trees only from Fort Urmstron and Fort Gregg, (which are presently in forest cover). In addition, observation platforms (Fort Fisher only) and trails (Colquitts's Salient,, Fort Haskell, Elliott's Salient, Fort Wheaton, Fort Conahey and Fort Fisher) would be constructed to enhance interpretation and guide visitor access to and through fortifications.

Alternative 5 proposes to remove hazard trees only on all fortifications. This alternative was not selected because, in comparison with the other action alternatives, it would result in the least flexibility for interpretive purposes and would have the least long-term cultural resource protection. Even though trees that pose hazards to the earthworks would be removed, other trees could still blow down during storm events, damaging structural features of the fortifications and potentially unearthing archeological resources. Opportunities for varied interpretive programs would be limited. Only a few trees would be removed and the thick understory would remain which would impede the visitor's view. Minimal interpretive programs would be possible under this alternative. Trails would not be provided, and visitor accessibility would be restricted at the sites.

Alternative 3 was not selected because, although the visibility would be improved for viewing the fortifications over Alternative 5, Alternative 3 does not provide the same openness of the landscape and provide as much visitor interpretation opportunities as the proposed Alternative (4). Alternative 3 proposes to remove all the trees and understory from Forts Friend, Haskell, Conahey, Fisher and Colquitt's Salient and reseed with grass. It would remove only the trees 12" in diameter or larger from Elliot's Salient and hazard trees only from the remaining five fortifications

Alternative 2 was not selected because, although the visibility would be improved for viewing the fortifications over Alternatives 3 and 5, Alternative 2 does not provide as much openness of the landscape and provide as much visitor interpretation opportunities as the proposed Alternative (4). Alternative 2 proposes to remove all the trees and understory from Forts Friend, Haskell, Conahey, Fisher and Colquitt's Salient. Bare soil will be re-seeded with grass. It would remove only the trees 12" in diameter or larger from Forts Welch, Gregg, Wheaton, Battery 27 and Elliot's Salient. It would also remove hazard trees only from Fort Urmston.

Alternative 1 (No Action alternative) was not selected because it would not meet the management objectives of the park. Visibility of the open landscape would be limited at most sites and the range of possible interpretive programs would also be limited.

NPS Management Policies (2001), the NPS Organic Act, the park's enabling legislation and the Cultural Landscape Report for the Fish Hook Siegeworks provided the guidance to support the selection of the proposed action as the environmentally-preferred alternative. The impacts to natural and cultural resources from the preferred alternative, as described in the EA, are relatively small. The proposed action creates a setting that can enable the National Park Service to provide a wider range of programs that enhance visitor understanding of the historical sites than the other alternatives. Interpretive trails will be placed within the fortifications to guide the visitors to specific areas and to steer them away from areas where foot traffic is not desirable for the protection of the resource. Wayside exhibits and overlooks will be provided to aid the visitors in their understanding of the historical sites.

The protection of earthworks will also improve from present conditions by eliminating tree windthrow except on Forts Urmston and Gregg where the potential is greatly reduced but not eliminated. Windthrow can cause adverse impacts to the fortifications and archeological resources. In place of the trees, a complete ground cover of grass will provide erosion protection year round.

Significance Criteria

Section 1508.27 of the Council on Environmental Quality regulations requires federal decision-makers to consider ten criteria when determining whether the impacts of an action may be significant and therefore require completion of an EIS. These criteria, and a brief synopsis of their application to this project, are listed below.

- (1) Impacts that may have both beneficial and adverse aspects and which on balance may be beneficial but that may still have significant adverse impacts which require analysis in an EIS. Potentially adverse impacts of the proposed action, as described in Chapter 4 of the EA, include diminished air quality in the short term by an increase in dust particles created during tree removal and trail construction. Until grass cover is established, there is a very slight potential for soil movement during rain events. (However, the use of hydro-seed mulch provides good protection from erosion until the grass germinates). Wildlife that favors existing forested habitat (e.g., squirrels and owls) would be displaced and some mortality may occur. And some wildlife would be disturbed in the short and long term by the increased human activity in the area. In turn, the proposed project will provide erosion protection while eliminating tree windthrow in 9 of the 11 forts. The remaining two forts would have a reduced threat from tree windthrow occurring. A thorough ground cover of grass versus a thick understory of brush and trees is more desirable for interpretation in that the fortification can be seen in its entirety. Designated trails will guide visitors through the fortifications and deter them from walking on the earthen features, which would cause soil compaction and increase erosion.
- (2) The degree to which public health and safety are affected. Public health and safety would improve with the elimination of hazard trees and branches at frequently visited earthworks.
- (3) Unique characteristics of the area (proximity to historic or cultural resources, park lands, prime farmlands, wetlands, wild and scenic rivers, or ecologically critical areas). The areas affected by the actions described in the EA are not unique natural sites. No threatened or endangered species have been detected and no wetlands or floodplains will be affected. The resources are wholly within the boundaries of Petersburg National Battlefield. Impacts to these unique cultural resources are not anticipated to be significant.
- (4) The degree to which the impacts are likely to be highly controversial. As measured by the public comments, this project and its impacts are not controversial
- (5) The degree to which the potential impacts are highly uncertain or involve unique or unknown risks. Potential impacts are predictable and known. Petersburg National Battlefield has used some of the techniques described in the proposed alternative on some park fortifications. There was no significant impact to the cultural or natural resources from those actions.
- (6) Whether the action may establish a precedent for future actions with significant effects, or represents a decision in principle about a future consideration. The techniques described in the proposed action may be replicated in Petersburg National Battlefield in the future, but there are no immediate plans to do so. The specific treatment measures for future actions of the type described in the proposed alternative would have to determined based on the purpose and need of those projects and the state of the science

and technology available at that time. Therefore, this action does not necessarily represent a decision in principle about a future consideration.

(7) Whether the action is related to other actions that may have individual insignificant impacts but cumulatively significant impacts. Significance can not be avoided by terming an action temporary or breaking it down into small component parts. This project stands alone as is, and is not related to any other actions.

(8) The degree to which the action may adversely affect historic properties in or eligible for listing in the National Register of Historic places, or other significant scientific, archeological, or cultural resources. Consultation on cultural resources has been completed in accordance with Section 106 of the National Historic Preservation Act. Additionally, the Department of Historical Resources (DHR) concurs with the Park Service that the Battlefield earthworks are significant for both their structure and placement on the landscape, and also for their potential to reveal significant archaeological information. [The DHR agrees that Alternative 4, the preferred alternative, will not adversely affect historic properties.]

(9) The degree to which an action may adversely affect an endangered or threatened species or its habitat. There are no endangered or threatened species or habitats for such species in the project area. For this reason, no consultation was required by Section 7 of the Endangered Species Act.

(10) Whether the action threatens a violation of federal, state, or local action law or requirements imposed for the protection of the environment. This project complies with all known federal, state, and local laws.

Impairment

From the facts presented in the analysis in the EA and summarized here, the NPS believes that the proposed action selected for implementation will not result in impairment of park resources or values and is consistent with the National Park Service Organic Act.

Public Involvement

A press release (dated September 10, 2001) announcing the availability of the draft EA was sent out to many interest groups, local governments, state and federal agencies, numerous individuals, representatives for U.S. Senator George Allen and Member of Congress Randy Forbes, State Historic Preservation Office, French and Canadian battlefield affiliates, all NPS battlefield parks and local newspapers. In addition, the EA was made available to the public via the web. Hard copies of the EA were available per request. Copies of the EA were placed in all PNB park visitor centers, contact stations and park headquarters. The comment period was open for 60 days. One public comment was received by e-mail and was considered before finalizing the EA.

Additionally, written comments were received from four people from American Battlefield Protection Program (ABPP). A meeting was held at the PNB on March 4th 2002 with all interested parties from ABPP to respond to their questions and concerns. Also invited to the meeting were: the Lead Park Cultural Landscape Program specialist from Washington, an Archeologist from Valley Forge, a planner from the Olmsted Center and the Historian, Chief of Maintenance, Chief of Resource Management and the Superintendent of PNB. The latter specialist, chiefs and Superintendent were in attendance because of their familiarity with the

project and to offer a broader scope of disciplines to any questions and/or concerns ABPP might have. ABPP's concerns were addressed and questions answered at the meeting. They were satisfied with the park's responses and felt the park would be able to conduct the project as described in the EA. One recommendation that was suggested by ABPP was to do some archeological testing at the sites. The park agreed to conduct the testing based on the recommendations to be prepared by an Archeologist from Valley ForgeNational Historical Park.

In addition, the Commonwealth of Virginia completed its review of the EA, which was accompanied by a federal consistency determination under the Coastal Zone Management Act of 1972. The Department of Environmental Quality (DEQ) was responsible for coordinating the review. The following agencies and localities took part in the review: DEQ, Department of Game and Inland Fisheries, Department of Agriculture and Consumer Services, Department of Conservation and Recreation, Marine Resources Commission, Department of Historic Resources, Chesapeake Bay Local Assistance Department, Department of Forestry and Dinwiddie County.

[The combined reviews were favorable to the proposed actions in the EA. No significant environmental or historical impacts were noted.]

Decision

The proposed action was selected from the alternatives analyzed in the EA because it effectively meets the purpose of the project. This action does not constitute a major Federal action significantly affecting the quality of the human environment. An Environmental Impact Statement will not be prepared. All necessary reviews have been completed and the project can proceed consistent with the description of the preferred alternative in the EA.

The decision of "No Significant Impact" was reached by carefully considering the full range of potential impacts to the human environment of the proposed action and the legislation, regulations and policies that guide the management of Petersburg National Battlefield.

Recommended by:

National Park Service

Low Hely	4-17-02
Bob Kirby	Date
Superintendent, Petersburg National Battlefield	

Approved by:

Marié Rust Date

Director, Northeast Region National Park Service

Amendment to

FINDING OF NO SIGNIFICANT IMPACT PRESERVATION OF CIVIL WAR EARTHEN FORTIFICATIONS Petersburg National Battlefield

Significance Criteria

Revisions to #5, page 4

(5) The degree to which the potential impacts are highly uncertain or involve unique or unknown risks. Most impacts are predictable and known. Petersburg National Battlefield has used some of the techniques described in the proposed alternative on some park fortifications without monitoring erosion. While, there appears to have been no significant impact to the cultural or natural resources from those actions, no information was gathered to defend a conclusion of no effect. For this project a monitoring program will be put in place in predetermined areas to assess any unforeseen impacts. This will allow the park to revise field techniques as necessary to ensure the highest level of resource protection.

Public Involvement

Revisions to Second Paragraph, pages 5 and 6.

Additionally, written comments were received from four people from the NPS's American Battlefield Protection Program (ABPP) and one person from the Cultural Resources Geographic Information System program (CRGIS). A meeting was held at the PNB on March 4th 2002 with all interested parties from the above programs to respond to their questions and concerns. Also invited to the meeting were the manager of the Cultural Resources Group from the Philadelphia Support Office, the Park Cultural Landscapes Program Lead from Washington, an archeologist from the Valley Forge Cultural Resources Center, a landscape architect from the Olmsted Center. Also present were the Historian, Chief of Maintenance, Chief of Resource Management and the Superintendent of PNB. The latter specialist, chiefs and Superintendent were in attendance because of their familiarity with the project and to offer a broader scope of disciplines to any questions and/or concerns the meeting participants might have. At the meeting, the participants' concerns were addressed and questions answered. Overall, the group was satisfied with the responses and felt the park would be able to conduct the project as described in the EA if the following recommendations were observed: 1) establish a monitoring program in each of the project areas to carefully measure erosion and assess field effects on archeological resources, 2) phase the project over several years and begin by clearing a site with the least significant and/or intact resources; 3) use data collected through the monitoring program to alter field approaches for subsequent work as necessary to provide the highest level of protection to significant resources.

Recommended by: Date 6/3/02 Bob Kirby Superintendent, Petersburg National Battlefield National Park Service Approved by: Date 6/13/02 Marie Rust Director, Northeast Region National Park Service

Cultural Landscape Report for the Federal Left Flank and Fish Hook Siegeworks - Petersburg National Battlefield		

NOTES

¹ Draft Project Agreement, Petersburg National Battlefield - "Preserve Historic Earthen Forts." 17 March 1998. The "Purpose" of the final agreement was simplified on 20 March 1998 to " 1. Protect and preserve select Civil War earthen forts from damage caused from wind thrown trees, erosion and inappropriate recreational activities on the forts. 2. Showcase important forts by removing vegetation that blocks the visitors view of these structures, and , 3. Ensure preservation and interpretation treatment to forts can be maintained by existing maintenance staff in a cost and time efficient manner.

- ³ Ben C. McCary, "A Workshop of Early Man in Dinwiddie County, Virginia," *American Antiquity* 17 (July 1951). The site was found on Dinwiddie County lands owned by Joshua and John Williamson and Roy Ampy, five miles east of Dinwiddie Courthouse, just south of Cattail Creek. The site lies approximately five miles southeast of the Fish Hook Fortifications.
- ⁴ Conway Whittle Sams, *The Conquest of Virginia, Second Attempt* (Norfolk, Virginia: Keiser & Doherty, 1929), 214; rrom the journal entry of George Percy, May 26, 1607 detailing the voyage of Captain Newport exploring the James River from the fort at Jamestown.
- ⁵ Richard L. Jones, *Dinwiddie County, Carrefour of the Commonwealth* (Richmond, Virginia: Whittet & Shepperson, 1976), chapters 1 through 14.
- ⁶ Ibid. Another valuable overview referred to for early settlement is the *American Guide Series* of the Virginia Writers Project- a Federal Works Projects Administration Agency publication entitled, *A Guide to Prince George and Hopewell and Dinwiddie County, The Countrey of Apatamica,* Board of Supervisors of Prince George County, Chamber of Commerce, 1939.
- ⁷ James G. Scott and Edward A. Wyatt IV, *Petersburg Story, A History* (Petersburg, Virginia: Titus Optical Company, 1960), 11.
- ⁸ Jones, County, Carrefour of the Commonwealth, 32.
- ⁹ Ibid, 87.
- ¹⁰ Frederick Law Olmsted, *A Journey in the Seaboard Slave States, With Remarks on Their Economy* (New York: Mason Brothers, 1863), 65.
- ¹¹ In 1860 U.S. Agricultural Census, Statistics of Agriculture, figures reflect a marked increase in production from 1850 figures of Tobacco, Wheat and Indian Corn. Following the depletion of soil nutrients from tobacco cultivation, corn and wheat grow well
- U. S. Census Reports show an increase in Real Estate and Personal Property from \$430,701,082 in 1850 to \$793,249,681 in 1860. Proportionally, Virginia had more private libraries and more men in college and academies than any state in the north. Tyler's 7/152
- Virginia Writers Project, Dinwiddie *County, The Countrey of Apamatica*, (Richmond, Virginia: Virginia Works Progress Administration, Whittet and Shepperson, 1942), 154.
- ¹³ Meade's Headquarters, 1863-1865: Letters of Colonel Theodore Lyman from the Wilderness to Appomattox, ed. George R. Agassiz (Boston, MA: Atlantic Monthly Press, 1922), 330.
- ¹⁴ "Letter of Dr. Boisseau from Mt. Liberty, 1851," *Virginia Magazine of History and Biography* 36 (January 1928): 94. James Boisseau graduated from University of Virginia with a degree in Law, that year. In 1870 he is elected Dinwiddie County's first County Judge. Two years later he died of a heart attack at Jarratt's Hotel in Petersburg during a session of the Farm Council.
- ¹⁵ Dale E. Floyd and David W Lowe, "Report on the Nation's Battlefields, Technical Volume II: Battle Summaries," National Park Service, Civil War Site Advisory Commission, 1998, v.
- ¹⁶ Ibid.
- Abraham Lincoln, "Message of the President of the United States, and Accompanying Documents, to the Two Houses of the Congress at the Commencement of the second Session of the Thirty-Eighth Congress, Part I," (Washington DC: Government Printing Office, 1864).
- ¹⁸ E. B. Long, ed., *Personal Memoirs of U. S. Grant* (New York: Da Cappo Press, 1982), 361.
- ¹⁹ Ibid., 364.
- ²⁰ Ibid.
- ²¹ Reverend William Jones, J. D.D., Life *and Letters of Robert E. Lee, Soldier and Man,* (New York: Neale Publishing Co., 1906), 312.

² An Act to establish a national military park at the battle fields of the siege of Petersburg, Virginia, approved July 3, 1926 (44 Stat. 822).

- Long, 444. Several versions of the event exist, however Grant would not agree to a unilateral truce suggested by Lee, and a diplomatic stalemate endured while troops littered the battlefield.
- ²³ Ibid., 444-5.
- ²⁴ James M. McPherson, ed, Battle *Chronicles of the Civil War, 1864* (London: MacMillen Publishing, 1989), 68.
- ²⁵ John Horn, *The Petersburg Campaign, June 1864-April 1865*, (Conshohoken, Pennsylvania: Combined Books), 1993 p.43-4
- ²⁶ Anthony M. Keiley, *Prisoner of War or Five Months Among the Yankees by A Rifleman, Esq., Gent.* (Richmond, Virginia: West & Johnston, 1865). 12.
- ²⁷ Ibid., 21-22.
- Douglas Southall Freeman, Robert E. Lee A Biography, v3, (New York: Charles Scribner's Sons, 1935), 423.
- 29 Ibid.
- ³⁰ McPherson, 53.
- 31 Ibid.
- 32 Ibid.
- ³³ Ulysses S. Grant, *Ulysses S. Grant Memoirs and Selected Letters, 1839-1865*, Mary Drake McFeely and William S. McFeely, eds., (New York: Library Classics of the United States, 1990), 1057.
- ³⁴ McPherson, 55.
- ³⁵ Benjamin W. Bacon, *Sinews of War, How Technology, Industry and Transportation Won the Civil War* (Novato, CA: Presidio Press, 1997), 150.
- ³⁶ McFeely and McFeely, 1057.
- William Fox, Regimental Losses in the American Civil War, 1861-1865, (Albany, New York: Albany Publishing Company, 1889), 125. Of the 2.047 regiments in the Union Army, the First Maine Heavy Artillery sustained the greatest loss in battle...its loss at Petersburg, June 18th, was the greatest of any one regiment in any one action, during the war.
- ³⁸ McPherson, 57.
- ³⁹ McPherson, 57.
- ⁴⁰ General Horace Porter, Campaigning With Grant (Bloomington, IA: Indiana University Press, 1961), 210.
- ⁴¹ Cris Calkins, "Protecting an American Experience: The Petersburg Battlefields," National Park Service, 6.
- Edward Hagerman, *The American Civil War and the Origins of Modern Warfare* (Bloomington, IA: Indiana University Press, 1988), 6.
- ⁴³ Freeman, 72.
- ⁴⁴ War Of The Rebellion: A Compilation of the Official Records of the Union and Confederate Armies, Serial 89, p.146 hereafter referred to as "Official Records"
- ⁴⁵ Official Records, Serial No. 89, 508.
- 46 Ibid, .543.
- ⁴⁷ Official Records, Serial No. 95, 636.
- 48 Ibid., 636.
- ⁴⁹ Ibid., 637.
- 50 Ibid.
- ⁵¹ Ibid.
- ⁵² Long, 364.
- ⁵³ Emil Rosenblatt, ed., *Hard Marching Everyday, The Civil War Letters of Private Wilbur Fiske, 1861-1865* (Lawrence, KS: University Press of Kansas, 1983), 295.
- ⁵⁴ Horn, John *The Petersburg Campaign June 1864-April 1865*, (Conshohoken, Pennsylvania: Combined Books, 1993), 172.
- 55 Noah Andre Trudeau. *The Last Citadel* (Boston, Massachusetts: Little, Brown and Company, 1991), 173.

- ⁵⁶ Official Records, Serial No. 89, 564.
- ⁵⁷ Ibid., 566.
- Frank Leslie's Illustrated Newspaper, (New York October 8, 1864), 41.
- ⁵⁹ Richard J. Sommers, *Richmond Redeemed The Siege at Petersburg*, (Garden City, NY: Doubleday and Co., 1981), 365.
- ⁶⁰ Horn, John, *The Petersburg Campaign, June 1864-April 1865*, (Conshohoken, Pennsylvania: Combined Books, 1993), 172.
- ⁶¹ Official Records, Serial No. 126, 71.
- ⁶² Ibid., 73.
- 63 Rosenblatt, 295, 308.
- ⁶⁴ Official Records, Serial No. 126, 71-2.
- 65 Ibid., 268.
- 66 Agassiz, 159.
- ⁶⁷ Edward Hagerman, *The American Civil War and the Origins of Modern Warfare* (Bloomington, Indiana: Indiana University Press, 1988), 102,
- ⁶⁸ J.B. Jackson, *The Necessity for Ruins* (Amherst, Massachusetts: The University of Massachusetts Press, 1969), 12-13.
- ⁶⁹ Agassiz, 241.
- Letters From A Pennsylvania Chaplain at the Siege of Petersburg 1865, ed. Hallock F. Raup (Kent, Ohio: Kent State University, 1961), 8; letter from diary of Rev. Hallock Armstrong, March 4,1865
- W. H. Roberts, *Drums and Guns Around Petersburg, Diary of Richard Patton, Drum Major* 9th Corps, Army of the Potomac (Bowie, Maryland: Hermatige Books, 1995), 34.
- ⁷² Official Records, Serial No. 89, 62.
- ⁷³ Ibid.
- ⁷⁴ Raup, 10.
- ⁷⁵ Chaplain E. M. Haynes, "A History of the 10th Regiment Vermont Volunteers," 1870, Tenth Vermont Regimental Association, 87.
- Aeschulus, "Agamemnon," 458 B.C.E.; quoted in, Lowell, Robert, *The Oresteia of Aeschulus*, (New York: Farrar Strauss Giroux, 1978), 17.
- William Lemuel Peebles, "Historic Dinwiddie County Virginia or The Last Long Camp," The Jamestown Exhibit Committee, Dinwiddie Co. Virginia.
- ⁷⁸ Rosenblatt, 287.
- ⁷⁹ Richard Bonn, "The Civil War Letters of Richard Bonn, 205th Pennsylvania Infantry"; on file, University of Virginia, Aldermann Library, Special Collections MSS 11418, diary entries of October 17, 30, 1864.
- ⁸⁰ John Horn, *The Petersburg Campaign June 1864-April 1965*, (Conshohoken, Pennsylvania: Combined Books, 1993) 164.
- ⁸¹ Roberts, 15.
- ⁸² Official Records, Serial No. 89, 339.
- ⁸³ Mark Mayo Boatner III, The Civil War Dictionary (New York: David McKay Company, Inc., 1959), 735.
- ⁸⁴ Fox, William F. *Regimental Losses in The American Civil War 1861-1865,* (Albany, New York: Albany Publishing Co., 1889) 419.
- ⁸⁵ John Horn, The *Petersburg Campaign June 1964-April 1865,* (Conshohoken, Pennsylvania: Combined Books, 1993) 164.
- Official Records, Serial No. 7, 431-2. Report of Surgeon William Radcliff De Witt Jr., "the troops of the division were encamped along the front line near Peebles house ...370 patients were admitted and treated. Of these, eight died: three of typhoid fever, four of remittent fever, and one of inflammation of the brain. Twenty cases of typhoid fever were treated, 102 of remittent fever, forty of intermittent fever and fifty of diarrhea. It will be seen from this, that miasmatic complaints were the prevailing diseases."
- 87 Trudeau, 290.

- 88 McPherson, 135.
- ⁸⁹ Burleigh Cushing Rodick, *Appomattox: The Last Campaign* (New York: Philosophical Library, 1965), 22.
- 90 Ibid.
- ⁹¹ Freeman, 542.
- ⁹² Raup, 7; diary entry of Rev. Hallock Armstrong, February 24, 1865.
- ⁹³ Andrew A. Humphreys, *The Virginia Campaign of 1864 and 1865* (New York: Charles Scribner's Sons, 1883), 311.
- ⁹⁴ Raup, 12; diary entry of Rev. Hallock Armstrong, March 16, 1865.
- ⁹⁵ Official Records, Serial No. 79, 740.
- ⁹⁶ Official Records, Serial No. 89, 597.
- 97 Ibid., 602.
- 98 Ibid.
- ⁹⁹ H. Clay Trumbull, *War Memories of an Army Chaplain* (New York: Charles Scribner's Sons, 1898), 239.
- ¹⁰⁰ Raup, 14; diary entry of Rev. Hallock Armstrong, March 24, 1865.
- ¹⁰¹ George Worthington Adams, *Doctors in Blue, The Medical History of The Union Army in The Civil War* (Baton Rouge: Louisiana University Press, 1980), 118. Quote of General Carl Schultz.
- ¹⁰² Ibid., 125; quote of Union Army Surgeon, W.W. Keen.
- ¹⁰³ Raup, 15; diary entry of Rev. Hallock Armstrong, March 26, 1865.
- ¹⁰⁴ Alexander Gardner, *Gardner's Photographic Sketchbook of the Civil War* (New York: Dover Publications, 1959), text accompanying plate 57.
- ¹⁰⁵ Roberts, 16; diary entry of October 15,1864
- ¹⁰⁶ Trudeau, Noah Andre The Last Citadel (Boston: Little, Brown and Company, 1991) 297.
- ¹⁰⁷ Agassiz, 322.
- George Meade, The Life and Letters of General George Gordon Meade, v2, (New York: Charles Scribner's Sons, 1913), 234.
- 109 Ibid., 198-9.
- ¹¹⁰ Official Records, Serial No. 88, 1107
- ¹¹¹ Agassiz, 235.
- ¹¹² Trudeau, 213.
- ¹¹³ Ibid., 212.
- William Sanderson, Letters of William Sanderson, Company C, 2nd U.S. Infantry, Petersburg National Battlefield Archives.
- ¹¹⁵ Agassiz, 236.
- ¹¹⁶ Official Records, Serial No. 89, 12.
- ¹¹⁷ Ibid., 28.
- ¹¹⁸ Ibid., 26.
- ¹¹⁹ Ibid., 44.
- ¹²⁰ Agassiz, 238.
- ¹²¹ Official Records, Serial No. 89, 43.
- ¹²² Trudeau, 216.
- 123 Ibid.
- ¹²⁴ Ibid., 217.
- ¹²⁵ Official Records, Serial No. 89, 180.

- ¹²⁶ Agassiz, 237.
- ¹²⁷ Meade, 232.
- Official Records, Serial No. 89, 413.
- 129 Ibid., 71.
- ¹³⁰ Ibid., 81.
- ¹³¹ Ibid., 121.
- ¹³² Ibid., 63.
- 133 Ibid.
- ¹³⁴ Ibid., 75.
- ¹³⁵ Official Records, Serial No. 126, 175.
- ¹³⁶ Agassiz, 241.
- ¹³⁷ Official Records, Serial No. 89, 207.
- ¹³⁸ Rosenblatt, 293. Diary entry of December 22,1864.
- ¹³⁹ The term "Fish Hook" was not used to classify this property during the Civil War, although General Longstreet refers to a "fish hook" formation at Gettysburg in a conversation with R.E. Lee. The NPS refers to the upper line of forts and trenches as the Fort Urmston Area, during the acquisition in 1931 re: Map of Petersburg National Battlefield drawn by SLB. Federal Fish Hook Line, was coined later because of the footprint made by the new property. See USGS 7.5 minute series map.
- Official Records, Serial No. 89, 209.
- ¹⁴¹ Ibid., 63.
- Official Records, Serial No. 126, 175.
- ¹⁴³ Official Records, Serial No. 87, 173.
- ¹⁴⁴ Lowe, 16-49.
- ¹⁴⁵ Official Records, Serial No. 96, 406.
- Official Records, Serial No. 87, 176.
- ¹⁴⁷ Ibid., 177.
- ¹⁴⁸ *Ibid.*, 169.
- Lowe, 34. Site plan of "Siege (sic) of Petersburg, Fort Fisher, September and October 1864." National Archives.
- ¹⁵⁰ Official Records, Serial No. 96, 268.
- ¹⁵¹ Official Records, Serial No. 87, 179.
- ¹⁵² Official Records, Serial No. 89, 1058.
- ¹⁵³ Lowe, 21.
- ¹⁵⁴ Official Records, Serial No. 87, 167, and Serial No. 89; 61, 10:15 a.m.
- 155 Lowe, 25.
- 156 Rosenblatt, 293.
- ¹⁵⁷ Official Records, Serial No. 89, 445.
- ¹⁵⁸ Official Records, Serial No.126, 71.
- ¹⁵⁹ Official Records, Serial No. 89, 892.
- Rosenblatt, 307.
- ¹⁶¹ Official Records, Serial No. 89, 650.
- ¹⁶² Ibid., 754.
- ¹⁶³ Ibid., 771-2.

- 164 Ibid., 850-51.
- ¹⁶⁵ Official Records, Serial No. 96, 483.
- ¹⁶⁶ Official Records, Serial No. 89, 682.
- ¹⁶⁷ Ibid., 787.
- ¹⁶⁸ Ibid., 1018.
- ¹⁶⁹ Official Records. Serial No. 95.158.
- ¹⁷⁰ Ibid.
- ¹⁷¹ Ibid., 160
- Elisha Hunt Rhodes, All For The Union, The Civil War Diary and Letters of Elisha Hunt Rhodes, Robert Hunt Rhodes ed., (New York: Orion Books, 1991), 206.
- ¹⁷³ Official Records, Serial No. 95, 161.
- ¹⁷⁴ Ibid.
- ¹⁷⁵ Ibid., 167.
- ¹⁷⁶ Official Records, Serial No. 96, 344.
- 177 Ibid.
- ¹⁷⁸ Ibid., 345.
- ¹⁷⁹ Ibid.
- ¹⁸⁰ Official Records, Serial No. 95, 163.
- ¹⁸¹ Lowe, 19.
- ¹⁸² Chris Calkins, *The Final Bivouac: The Surrender Parade at Appomattox and the Disbanding of the Armies* (Lynchburg, Virginia: H.E. Howard, 1998), 209.
- ¹⁸³ Official Records, Serial No. 89, 740.
- ¹⁸⁴ Official Records, Serial No. 95, 157.
- ¹⁸⁵ Rosenblatt, 308.
- ¹⁸⁶ Official Records, Serial No. 95, 159.
- ¹⁸⁷ Ibid., 161.
- ¹⁸⁸ Ibid., 637.
- ¹⁸⁹ Rhodes, 206.
- ¹⁹⁰ Agassiz, 317.
- ¹⁹¹ Official Records, Serial No. 95, 156.
- ¹⁹² Ibid., 304-5.
- ¹⁹³ Official Records, Supplement Part 1 Reports, Volume 7 Serial No. 7, 760-61, report of Captain Romeo H. Stuart, 3rd Vermont Battery Volunteers, April 16, 1865.
- ¹⁹⁴ Agassiz, 333.
- Porter, General Horace Porter, Campaigning With Grant (Bloomington, IA: Indiana University Press, 1961), 444.
- ¹⁹⁶ Official Records, Serial No. 97, 423.
- Official Records, Serial No. 95, 902, order No. 105, Hdqtrs. 6th Army Corps, April 1, 1865. The 'burnt house' was used often as a reference in correspondence. In this instance it refers to the R. Jones house, known as Oak Grove, situated just west of Church Road in front of Fort Fisher.
- ¹⁹⁸ Official Records, Serial No. 95, 902.
- ¹⁹⁹ Official Records, Serial No. 97, 424.

- ²⁰⁰ Official Records, Serial No. 95, 903.
- ²⁰¹ Trudeau, 368.
- ²⁰² Official Records, Serial No. 95, 903.
- lbid., 903; General Horatio Wright delayed the firing of the intended 4:00 a.m. signal due to poor visibility, "...the hour named having passed and light enough having dawned, the columns moved promptly at the signal, at 4:40 a.m."
- lbid., 953; report of Bvt. Gen. George W. Getty, U.S. Army, commanding 2nd Division, 6th Corps, April 17, 1865.
- lbid., 981; report of Col. William S. Truex, 14th New Jersey Infantry commanding 1st Brigade, 3rd Division, 6th Corps.
- lbid., 992; report of Byt. General J. Warren Keifer, 110th Ohio Infantry, commanding 2nd Brigade 3rd Division, 6th Corps.
- ²⁰⁷ Rhodes, 226.
- ²⁰⁸ Agassiz, 338.
- Official Records, Serial No. 95, 965, report of Major James McGregor, 139th Penn. Infantry, April 16, 1865.
- ²¹⁰ Ibid., 955, report of Bvt. Gen. George W. Getty.
- lbid., 993, report of Bvt. Gen. Warren Keifer 110th Ohio Infantry, April 14,1865.
- Benson J. Lossing, LL.D., *A History of The Civil War 1861-1865 and The Causes That Led Up To The Great Conflict* (New York: The War Memorial Association, 1912), 480. Total number of Union casualties, including 2nd, 6th, 9th, and 24th Corps was 296 killed, 2,565 wounded, 500 missing; Trudeau, 377.
- ²¹³ Agassiz, 338.
- ²¹⁴ James G. Scott and Edward A. Wyatt, *Petersburg's Story: A History* (Petersburg, Virginia: Titus Optical Company, 1960), 246. This was followed by the 2nd Michigan who flew their colors over the Customs House.
- ²¹⁵ Porter, 449; #21 Market Street, residence of Thomas Wallace.
- Horn, John *The Petersburg Campaign June 1864-April 1865* (Conshohoken, Pennsylvania Combined Books, 1993) 173.
- ²¹⁷ Porter, 450.
- ²¹⁸ Freeman, 425.
- General Grant did not ask General Lee to relinquish his sword, nor did Lee offer, thereby putting to rest a popular ritual of formal surrender.
- ²²⁰ Grant agreed to this provision, realizing that Confederate soldiers needed to return home with their horses in order to plow and resurrect their farmland.
- ²²¹ Calkins, 208.
- ²²² Ibid., 31.
- ²²³ Burleigh Cushing Rodick, Appomattox: The Last Campaign (New York: Philosophical Library, 1965), 180.
- ²²⁴ Ibid., 180.
- ²²⁵ Carl Shurz, *Report on the Condition of the South* (New York: Arno Press and the *New York Times*, 1969), 106-108, letter of Lt. General Grant concerning affairs of the South, Headquarters Armies of the United States, Washington D.C. December 18, 1865
- This erasure persists into the present day as relic pirates plunder in a second growth forest that has grown up amidst parapets and trenches.
- ²²⁷ "The Index," Petersburg, Va, October 10,1867, quoted in the Petersburg *Progress-Index*, May 4, 1941.
- ²²⁸ This party reportedly bribed a Union train operator to "take them to the front lines."
- James I Robertson Jr., ed., "English Views of the Civil War: Unique Excursion to Virginia, April 2-8, 1865," *The Virginia Magazine of History and Biography* 77 No.2, :201-12
- 230 Ihid
- ²³¹ The Desolate South, 1865-1866, ed. John T Trowbridge and Gordon Carrol (New York: Duell, Sloan and Pierce, 1956), 114.
- ²³² Ibid., 116.

²³³ Ibid., 115.

²³⁴ Ibid., 117.

²³⁵ Ibid.

- ²³⁶ For an account of Reverend Talmadge and Poplar spring Meeting House refer to the Battle of Peebles Farm, in the site history of this report.
- ²³⁷ Confederate dead from the siege, (approx. 30,000) were buried in mass graves at The Blandford Church Cemetery, Petersburg. Known dead number 2,025.
- ²³⁸ Calkins, 44.
- ²³⁹ Record of Napoleon B. Hawes, Co. D 16th Regiment Va. Vols, Compiled *Service Records of Confederate Soldiers, State of Virginia*, National Archives Washington D.C., Microcopy 324, roll 575.
- Petersburg *Daily Index*, October 23, 1965; article on the announcement in the *Daily Index*, July 4, 1865 describing the retreat near Fort Steadman in the vicinity of the Hare house.
- ²⁴¹ Jarratt's Hotel, *A Guide to the Fortifications and Battlefields Around Petersburg (*Petersburg, Virginia: 1866); on file, Petersburg National Battlefield.
- ²⁴² Jarratt's Hotel, *A Guide to the Fortifications and Battlefields Around Petersburg* (Petersburg Virginia: 1866), 25; on file Petersburg National Battlefield.
- ²⁴³ Jarratt's Hotel, *A Guide to the Fortifications and Battlefields Around Petersburg (Petersburg, Virginia:* 1866) p.22; on file, Petersburg National Battlefield.
- ²⁴⁴ William Lemuel Peebles was born in 1844 and died in 1916 according to his youngest daughter, Mary Peebles Stevenson.
- ²⁴⁵ William Lemuel Peebles secured a loan from Mr. Battle of North Carolina. He returned to work off the loan and courted Battle's daughter Elizabeth.
- ²⁴⁶ Mary B. Stevenson, Petersburg *Progress-Index*, September 29, 1963. The youngest daughter of William Lemuel Peebles wrote in recollection of her childhood as described by her older sister, Anne Bradbury Peebles.
- Records of Dinwiddie County, Virginia Deed Book 13, p. 629, March 29, 1875
- ²⁴⁸ Mary B. Stevenson, Petersburg *Progress-Index*, September 29, 1963. Stevenson speaks of this period as hard times for her father but does not give any particulars of his financial situation.
- ²⁴⁹ This small booklet is marked, "Published by order of The Jamestown Exhibit Committee, Dinwiddie County, Virginia" and lists no date of publication.
- Mary B. Stevenson, Petersburg *Progress-Index*, September 29, 1963. The story continues that after meeting Peebles two oldest sons while they were attending college in Schenectady, NY, General Davis told them that he "built the tower" they responded by saying "yes, and our father chopped it down!"
- ²⁵¹ Mary B. Stevenson, Petersburg *Progress-Index*, September 29, 1963.
- William Lemuel Peebles, *Historic Dinwiddie County Virginia or The Last Long Camp*. Published by order of The Jamestown Exhibit Committee, Dinwiddie County, Virginia.
- Letter of Margaret C. Blaha, March 20, 1999, to H. Eliot Foulds, Historical Landscape Architect, Olmsted Center for Landscape Preservation, Brookline MA. p.3
- ²⁵⁴ Virginia Writers Project, *Dinwiddie County, The Countrey of Apamatica* (Richmond, Virginia: Virginia Works Progress Administration, Whittet and Shepperson, 1942), 165.
- ²⁵⁵ Agricultural production was measured in bushels. *United Stated Census- 1860, 1870,* Agricultural Census, Statistics of Agriculture, County Aggregates, Virginia.
- ²⁵⁶ Jones, 300.
- William D. Henderson, *Gilded Age City: Politics, Life and Labor in Petersburg, Virginia, 1874-1899* (Lanham, MD: University Press of America, 1980), 339.
- ²⁵⁸ Ibid., 337.
- ²⁵⁹ Virginia Writers Project, 165.
- ²⁶⁰ Jones, 296.

- ²⁶¹ Virginia Writers Project, 165.
- ²⁶² Ibid.
- Letter of Margaret C. Blaha, March 20, 1999, to H. Eliot Foulds, Olmsted Center for Landscape Preservation, Brookline, MA. p.1-2.
- Lee A Wallace Jr., "A History of Petersburg National Military Park, Virginia," (Washington, D.C.: National Park Service, Department of the Interior, 1957), 23.
- ²⁶⁵ Wallace, 22-37.
- ²⁶⁶ Ibid., 39.
- ²⁶⁷ "Estimate for Care and Maintenance of the Petersburg National Military Park Fiscal Year 1930," March 22, 1928, 2. National Archives Record Group #79, Box 50, QM 111 A-C.
- ²⁶⁸ Dwight F. Davis, U.S. Secretary of War, as quoted in "1930 Fiscal Year Report of Petersburg National Battlefield"; quoted in Wallace, 39.
- Francis R. Toms, *The Petersburg National Military Park: A Report Concerning The Historical Fortifications Around Petersburg Virginia and the Establishment of these Battlefields as a Memorial to the Soldiers of the war Between the States* (Chapel Hill, North Carolina: University of North Carolina, 1929), 13.
- ²⁷⁰ Ibid., 13-14.
- ²⁷¹ "Report of Petersburg National Military Park Commission," April 5, 1929, 2, "Publicity," War Department, Petersburg, Virginia, National Archives Record Group #79, Box 50.
- ²⁷² Ibid., 2, "Acreage."
- ²⁷³ Ibid., 3, "Plan of Park."
- ²⁷⁴ Ibid., 4, "Plan of Park."
- ²⁷⁵ Response of the Board of Officers, 69th Congress, May 8, 1929 to Quartermaster General, QM 688, 7-8. National Archives Record Group #79, Box 50.
- 276 "Report of Petersburg National Military Park Commission," December 10, 1929, addressed to the Quartermaster General in Washington D.C., 1, "Surveys," War Department, Petersburg, Virginia. National Archives, Record Group #79, Box 50, sec. 688 misc.
- lbid., 1-2, "Future Progress."
- ²⁷⁸ Ibid., 14-15.
- ²⁷⁹ Louise Aaron for the Petersburg *Progress-Index* as sited in Wallace. 45.
- U.S. Army Quartermaster Corps Site Plan, September 16,1929; on file, Petersburg National Battlefield, File #61.
- ²⁸¹ U.S. Army Quartermaster Corps Site Plan, July 31,1929; on file Petersburg National Battlefield Archives, File #24.
- ²⁸² This site was probably surveyed last, as the conditions described are difficult..
- U.S. Army Quartermaster Corps Site Plan, October 3,1929; on file, Petersburg National Battlefield Archives, File #62.
- Dinwiddie County, Virginia Deed Book #56, p473; letter of B. Floyd Flickinger, Superintendent, Petersburg National Military Park, May 7, 1935, Re: Deeds of Lands in Petersburg National Military Park. National Archives, Record Group #79, Box 2543. Seventeen years earlier, William Lemuel Peebles promised to preserve those earthworks in perpetuity.
- Sen. P.H. Drewry to Col. J. Clawson Roop, Director of the Budget, Treasury Department, Washington D.C., January 22, 1931. National Archives Record Group #79, Box 50, Entry 5.
- ²⁸⁶ "Report of the Petersburg National Military Park Commission for Fiscal Year 1930," p.2 as cited in Wallace " A History of Petersburg National Military Park, Virginia," 43.
- ²⁸⁷ B. Floyd Flickinger, Superintendent, Petersburg National Military Park, May 7, 1935, Re: Deeds of Lands in Petersburg National Military Park. National Archives, Record Group #79, Box 2543. Dinwiddie County, Virginia, Deed Book #56, p. 8.
- ²⁸⁸ Washington Post, June 6, 1932. National Archives RG #79, Box 2532.
- ²⁸⁹ Ibid.
- ²⁹⁰ Wallace, 47.

- ²⁹¹ Headquarters Military Park Camp No. 2, 1364th Co. CCC (Veterans) Petersburg, Virginia. History of CCC Veterans Company 1364, Petersburg, Virginia, 1; on file, Petersburg National Battlefield.
- ²⁹² Ibid., 1.
- ²⁹³ The Petersburg *Progress-Index*, July 17,1933.
- ²⁹⁴ F.H. Arnold, "Forestry Policy for the Petersburg National Military Park," October 10, 1933, National Park Service. National Archives Record Group 79, Box 2543, File 881.
- ²⁹⁵ Ibid., 1, "Present Conditions."
- ²⁹⁶ Ibid., 1, "Stand Treatment."
- ²⁹⁷ Ibid., 2, "Stand Treatment."
- ²⁹⁸ Ibid.
- ²⁹⁹ Ibid., 2, "Trench Protection."
- Arno B. Cammerer, Director, National Park Service, to Mr. John V. Colston, Camp Superintendent, October 11, 1933, National Archives Record Group #79, Box 2543, 1-2. Cammerer further suggested that the park consider establishing compost pits to offset the expenses of buying artificial fertilizers.
- Narrative Report covering operations at E.C.W. MP No.2, Petersburg National Military Park, from April 1, 1934- June 30, 1934. National Park Service. July 3, 1934. National Archives Record Group #79, Box 2541.
- H.J. Spelman, BPR Highway Engineer, to A.E. Demeray, Associate Director, National Parks, Buildings and Reservations, March 9, 1934, United States Department of Agriculture, Bureau of Public Roads, Washington D.C. National Archives Record Group #79, Box 2541.
- A.E. Demaray to H.J. Spelman, BPR Highway Engineer, March 14, 1934, United States Department of the Interior, Office of National Parks, Buildings and Reservations, Washington D.C National Archives Record Group #79, Box 2541.
- ³⁰⁴ Wallace, 59.
- ³⁰⁵ Branch Spalding, to Arno B. Cammerer, Director, National Park Service. April 3,1936. National Archives Record Group #79, Box 2541.
- ³⁰⁶ Ibid.
- Report of Raymond B. Poeppel, Resident Landscape Architect, Petersburg National Military Park, September 14, 1936. National Archives Records of the Branch of Plans and Designs-Monthly Narrative Reports 1936-38, Box 1, Entry 30.
- Report of Landscape Work, Petersburg National Military Park, November 1936. National Archives Records of the Branch of Plans and Designs, Box 2, Entry 30.
- The Atlantic Coast Line traveled along the route established by the pre-Civil war era Petersburg and Weldon Railroad. This road relocation was to begin approximately 1000 feet south of Fort Dushane and connect south of the intersection of Vaughan road and west of the Atlantic Coast Line.
- J. Walter Coleman to Director, National Park Service, Washington D.C. February 24, 1937. National Archives Record Group # 79, Box 2540. A map of the proposed plan was included with the letter.
- ³¹¹ Report of Associate Landscape Architect, Walter H. Sheffield to Superintendent, O.N. Northington, Petersburg National Military Park, October 1938. National Archives Record Group # 79, Box 20.
- ³¹² Wallace, 60.
- ³¹³ Report of William J. Howard, Regional Wildlife Technician, in a letter to the National Park Service Director, July 8, 1937, p.1. National Archives Record Group #79, Box 2543.
- ³¹⁴ Wallace, 91.
- ³¹⁵ H.K. Bishop, Deputy Commissioner, Public Roads Administration, to Mr. Newton Drury, Director, National Park Service, Washington D.C., August 28, 1941. National Archives Record Group #79, Box 2541.
- Thos. C. Vint, Chief of Planning, National Park Service, Washington, D.C., February 20, 1941. National Archives Record Group #79, Box 2540.
- Congressman P.H. Drewry to A.E. Demaray, Associate Director, National Park Service, September 6, 1945. National Archives Record Group #79, Box 2540.

- A.E. Demaray, Associate Director, National Park Service to Newton Drury, Director, September 11, 1945. National Archives Record Group #79, Box 2540.
- ³¹⁹ Newton Drury, Director, National Park Service to A.E. Demaray, September 19, 1945. National Archives Record Group #79, Box 2540.
- Martin R. Conway, "A History of Petersburg National Battlefield, 1957-1982 (Washington, D.C.: National Park Service, History Division, 1983) 18.
- ³²¹ Congressman P.H. Drewry to Newton Drury, National Park Service Director, October 16, 1946. National Archives Record Group #79, Box 2540.
- 322 Conway, 18-20.
- Floyd Taylor, Superintendent, Petersburg National Battlefield to Elbert Cox, Regional Director, National Park Service, August 26,1954; quoted iin Conway, 20.
- "Plans for Proposed Project 2A5, 10A1, Drawing #1532, Grading Drainage, Base Stone and Paving-Siege and Prince George
 Courthouse Roads, Fort Urmston to Fort Fisher- Prince George and Dinwiddie Counties, Virginia, "sheets 1, 2, 8, 9 of 18.
 U.S. Department of Commerce, Bureau of Public Roads, Arlington, Virginia.
- This removal of a southern section of Fort Conahey's earthwork was the result of the school house and community center built circa 1930, prior to the construction of Flank Road.
- ³²⁶ Conway, 20.
- Ed Bearss, to National Park Service Chief Historian, June 15, 1966; quoted in Conway, 21.
- 328 Ibid.
- Elbert Cox, Regional Director to Director Hartzog, July 27, 1966; guoted in Conway, 22-23.
- 330 Ibid.
- Letter of Director, Charles Marshall, Virginia State Office to Director, Northeast Region, March 26, 1973, cited in Conway, 24.
- ³³² Conway, 64.
- ³³³ Ibid., 65.
- ³³⁴ Ibid., 65.
- ³³⁵ Ibid., 65.
- ³³⁶ Ibid., 72, Appendix A Park Visitation, 1967-1981. This figure for attendance is possibly the record annual visitation in the history of the park.
- ³³⁷ Conway, 26.
- ³³⁸ Ibid., telephone interview, Ed Bearss with Former Superintendent Elms.
- ³³⁹ David Lowe, Assessment of the Principle Earthworks Federal Fish Hook Line, Petersburg, Virginia (Washington, D.C.: Cultural Resources GIS, June, 1998), 2.
- Preserve Earthen Forts Report includes a thorough cost analysis of Treatment Alternatives based on results of a "Choosing By Advantages" meeting held at the Customs House, Philadelphia, June 11, 1998. A narrative account of the meeting is included in this report. An extensive tree survey conducted by Brian Hall in March 1988 inventories species, DBH and location.
- ³⁴¹ Refer to the narrative of the Battle of Peebles Farm in this report for more on the history of Fort Archer and the Union assault.
- The other Confederate Fort in this region is labeled on Colonel Michler's map as "Old Rebel Work." It is situated to the north of Fort Urmston; on land owned by Chaparral Steel.
- ³⁴³ Site visit on April 14, 1999, R. C. Sherry noticed several (4) Loblolly Pine that were snapped and/or uprooted.
- The Shockley Report inventories only 12 trees on the interior of Fort Wheaton. Of eleven pines, 4 are over 20 "DBH. The lone oak measures 13 "(dbh).
- Dave Shockley inventoried 67 trees at Fort Wheaton overall. The majority are Pine except for 5 Oak, 3 Holly, 1 Cedar and 1 Sweet Gum.
- ³⁴⁶ Lowe, 10.

- This earthwork, Confederate Fort Bratton, part of the Squirrel Level Line, was filled in by Union troops immediately following the Battle at Chappell's Farm, on 10.1.64 and is only slightly visible today from a northern aspect. This earthwork is on land owned by Chaparral Steel. During an RCS telephone interview on 4.23.99 with Carol Tyrer, Archaeologist and Principal of Cultural Resources Inc. in Williamsburg, Va., she assured me that Chaparral Stell is aware of the "Old Rebel Work" and that it will be preserved.
- This property is currently owned by Chaparral Steel and granted for use by St. John's parish.
- Refer to: Post War History, "Development of Federal Left Flank". See Map of Picek Farm 1931.
- Dave Shockley, Preserve Earthen Forts, NPS North East Region, Petersburg National Battlefield July 21, 1998.
- Shockley, *Preserve Earthen Forts,* NPS Northeast Region, Petersburg National Battlefield, July 21, 1998 Fort Urmston section, a detailed map of existing tree cover shows 10 trees on peneplain.
- ³⁵² Lowe, 10.
- ³⁵³ Lowe, 11.
- ³⁵⁴ Shockley, *Preserve Earthen Forts Report*, Fort Conahey Assessment and Map.
- ³⁵⁵ R. C. Sherry interview with Superintendent Mike Hill at Petersburg NB, April 14, 1999 on recent park history and Chaparral's promised site amenity.
- ³⁵⁶ Elisha Hunt Rhodes, *All For The Union, The Civil War Diary and Letters of Elisha Hunt Rhodes,* Robert Hunt Rhodes, ed. (New York: Orion Books, 1991), 214; diary entry of February 17, 1865.
- Ed Bearss, as stated in a letter to N.P.S. Chief Historian June 15,1966; quoted in Conway, *A History of Petersburg National Battlefield*, 1957-1982, (Washington, D.C.: U.S. Department of the Interior, National Park Service History Division, 1983), 22-23.
- Fort Fisher measures close to 500 feet by 400 feet at its longest and widest dimensions.
- ³⁵⁹ Lowe, 8.
- Shockley, *Preserve Earthen Forts Report,* included in tree inventory of Fort Fisher, 15 standing snags and two Oaks at 43" (dbh).
- For a more detailed account of the expansion of the Federal lines, refer to the site history of this report.
- This agricultural field is visible in a 1937 aerial photograph of the area and is situated on land of Pegram's farm, c. 1864. Reaerial photo. During the war the land was in forest until slashed by Federal troops to create fields of fire opposite new rifle pits and entrenchments October 1864; see Michler's map of Petersburg..
- ³⁶³ Lowe, 6, 21.
- ³⁶⁴ Lowe, 7.
- In 1865, Battery 27 faced fields of Pegram's farm, and considerable slashing to the east had opened a field of fire towards Fort Fisher. The former site of Pegram's farmhouse is a few hundred feet off the parapet to the northwest.
- ³⁶⁶ Lowe, 6.
- ³⁶⁷ Lowe, 7.
- Shockley, *Preserve Earthen Forts Report,* Of the 51 recorded trees on Fort Welch, 15 are deciduous, the remainder are pine, 11 are on the interior of the fort the remaining 40 populate the ditch and parapet.
- Shockley, Of the 52 recorded trees on Fort Gregg, 24 are deciduous and 28 are Pine. The largest five trees are: Pine at 25", 22", 21", 21" (dbh) and one deciduous (Poplar) at 22" (dbh).
- ³⁷⁰ Lowe, 9.
- ³⁷¹ As quoted by Gray and Pape, Inc. *Draft National Register Nomination for Petersburg National Battlefield*, 75 percent submission, Section 8, p 4. August 12, 1996. Gray and Pap's citation of this quote refers to US Dept. of Interior, National Park Service, Petersburg, Virginia, "Statement for Management," (Washington, D.C.: Government Printing Office, 1995), 4.
- ³⁷² Gray and Pape, Inc. *Draft National Register Nomination for Petersburg National Battlefield*, 75 percent submission, August 12, 1996; on file, Petersburg National Battlefield.
- Jay Luvas, *The Military Legacy of the Civil War, The European Inheritance* (Lawrence, Kansas: University Press of Kansas, 1988). Luvas' book is especially interesting for a discussion of the influence of the American Civil War on a European reliance on earthen fortifications during World War.

- An Act to establish a national military park at the battle fields of the siege of Petersburg, Virginia, approved July 3, 1926 (44 Stat. 822).
- The origin of the statement "better preserve than repair, better repair . . . " can be first attributed to French archeologist A.N. Didron who in 1839 set down the early injunction to would-be preservationists; "it is better to preserve than to restore and better to restore than to construct." (Bulletin Archeologique, Vol. 1, 1839). This citation is also referred to by Richard H. Howland in "Travelers to Olympus" in *With Heritage So Rich*, (New York: The Preservation Press, 1983), 172.
- ³⁸¹ Draft Project Agreement, Petersburg National Battlefield "Preserve Historic Earthen Forts." 17 March 1998. The "Purpose" of the final agreement was simplified on 20 March 1998 to "1. Protect and preserve select Civil War earthen forts from damage caused from wind thrown trees, erosion and inappropriate recreational activities on the forts. 2. Showcase important forts by removing vegetation that blocks the visitors view of these structures, and 3. Ensure preservation and interpretation treatment to forts can be maintained by existing maintenance staff in a cost and time efficient manner.
- ³⁸² A thoughtful and knowledgeable approach to earthwork management is put forth in the following reports: Dr. James Johnson, "Managing Earthworks Under Forest Cover", 1998, 90% Draft, *Guide to Earthworks Management*, NPS and Georgia Trust for Landscape Preservation, 1998.

Assessment of the Principle Earthworks, Federal Fish Hook Line, Petersburg, Virginia Draft June 1, 1998. David Lowe, NPS Cultural Resources GIS The Manual for Earthworks Management, Andropogon Associates Inc., 1989.

- USDA-SCS Field Office Technical Guide, Section 1-C Table 5, *USLE Undisturbed Forest Land* "C" Factors Note 2; "Canopy height is measured as the average fall height of water drops from falling from the canopy to the ground. Canopy effect is inversely proportional to drop fall height and is negligible if fall height exceeds 33 feet."
- Letter, Regional Director to Associate Director, May 28, 1974, WOF. As quoted by Conway, *A History of* Petersburg National Battlefield, 1957-1982," p. 63-64.
- ³⁸⁶ For a narrative of the meeting in Philadelphia, see Appendix: Petersburg Journal, Customs House, Philadelphia, Roger C. Sherry, June 11, 1998.
- Attending the meeting: Mike Hill, Petersburg Park Superintendent; Dave Shockley, Chief of Resource Management; Ed Baron, Chief of Maintenance; Bob Page, Historical Landscape Architect, WASO; Dave Reynolds, Natural Resources Group Manager; Russ Smith, Chief of Interpretation, MARO; Eliot Foulds, Historical Landscape Architect, OCLP; Roger Sherry, Cultural Landscape Architect UVa./OCLP.
- While the occurrence of species cannot be certified for a site specific location, the prevalence of non-native species in the area prior to the Civil War are well documented. See, Jefferson, Thomas, William Peden ed. *Notes on the State of Virginia*, 1785, (Chapel Hill, NC: University of North Carolina Press, 1955). Eighty-five years preceding the Civil War, Jefferson lists "our grasses" as Lucrene, St.Foin, Burnet, Timothy, Ray and Orchard grass, red, white, and yellow clover, greenswerd (sic), blue grass and crab grass. p.43. Charles Flint's, *Practical Treatise on Grasses and Forage Plants*, of 1858 offers an excellent prewar description of grasses and their common names. For example, Meadow Fescue (*festuca pratensis*) or Randall Grass in Virginia was most common around farm houses, an excellent pasture grass. It ripens to seed well before others and is a prolific breeder. Red Fescue, (*festuca rubra*) was found in dry pastures and in sandy soils; and Indian or Wood Grass, *Andropogon nutans*, grows on barren soils and sandy plains, flowering from July to September.
- Lee A Wallace Jr., A History of Petersburg National Battlefield to 1956, (Washington D.C.: History Division, National Park Service, Department of the Interior, 1983). From: Cornelius H. Benson "Yank and Reb," A History of a Fraternal Visit by Lincoln Post, No. 11 G.A.R. of Newark N.J. to Robert E. Lee Camp, No. 1 Confederate Veterans and Phil. Kearney (sic) Post, No. 10 G.A.R. of Richmond, Va., October 15th to October 18, inclusive, Newark: M.H. Newhut, Printer, 1884, pps.110-111.
- As quoted in Progress Report of August 1933, 1104th Co. CCC Ellsworth-Bar Harbor Roadside Development, National Archives, Waltham, MA.

Martin R. Conway, "A History of Petersburg National Battlefield: 1957-1982," (Washington, D.C.: National Park Service, History Division, 1983), 21; Bearss to Chief Historian, June 15, 1966.

³⁷⁵ James M. McPherson, ed., Battle *Chronicles of the Civil War (*New York: MacMillen, 1989) 57.

³⁷⁶ Noah Andre Trudeau, *The Last Citadel (*Boston: Brown and Company, 1991), 213.

³⁷⁷ Civil War Sites Advisory Commission, *Report on the Nation's Civil War Battlefields - Technical Volume II: Battle Summaries* (Washington, D.C.: Department of the Interior, National Park Service, Prepared for the Committee on Energy and Natural Resources, United States Senate and the Committee on Natural Resources, United States House of Representatives, 1998).

J.B. Jackson, The Necessity for Ruins (Amherst, Massachusetts: University of Massachusetts Press, 1980), 91.

³⁸³ Johnson, 15.

Earthwork Preservation Conference Report, 27 December 1974, WNRC. As quoted by Conway, "A History of Petersburg National Battlefield: 1957-01982, p. 64.

³⁹² Soil Systems Inc., *Vegetative Threats to Historic Sites and Structures*, prepared for The National Park Service, National Capital Region, 1983, p.74.

³⁹³ Andropogon Associates, *Earthworks Landscape Management Manual*, National Park Service, 1989.

[&]quot;Management Strategy Eight: Enriching Native Species" found in: *Guide to Sustainable Earthworks Management*, National Park Service in assn. with the Georgia Trust for Historic Preservation, 1988. p. 70-72.

³⁹⁵ Chapman defines Endemic as, "confined to a particular area" in: Chapman. G.P. *The Biology of Grasses*, (Walingford U.K.: Wye College University of London, U.K. CAB International, 1996), p.241.

³⁹⁶ Ernst Conservation Seeds, Meadville, PA.





As the nation's principal conservation agency, the Department of the Interior has the responsibility for most of our nationally owned public landscape and natural resources. This includes fostering sound use of our land and water resources; protecting our fish, wildlife, and biological diversity; preserving the environmental and cultural values of our national parks and historical places; and providing for the enjoyment of life through outdoor recreation. The department assesses our energy and mineral resources and works to ensure that their development is in the best interest of all our people by encouraging stewardship and citizen participation in their care. The department also has a major responsibility for American Indian reservation communities and for people who live in island territories under U.S. administration.

NPS PETE October 2004

OLMSTED CENTER FOR LANDSCAPE PRESERVATION 99 Warren Street Brookline, Massachusetts 02445 (617) 566-1689 www.nps.gov/frla/oclp.htm

Petersburg National Battlefield 1539 Hickory Hill Road Petersburg, Virginia 23803 (804) 732-3531