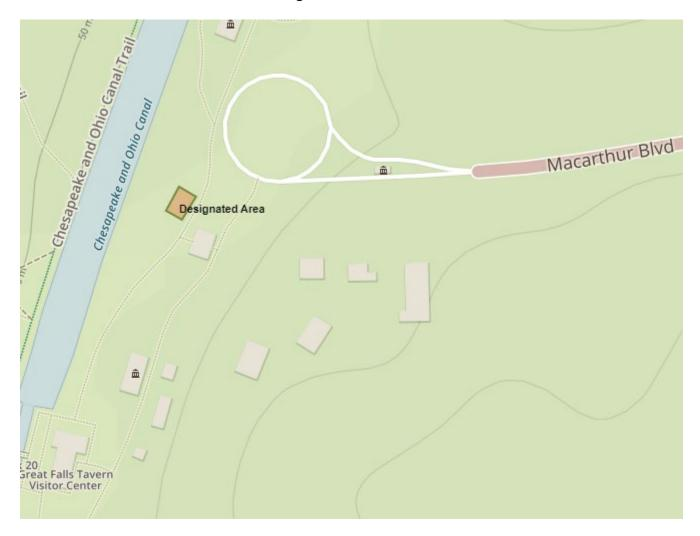
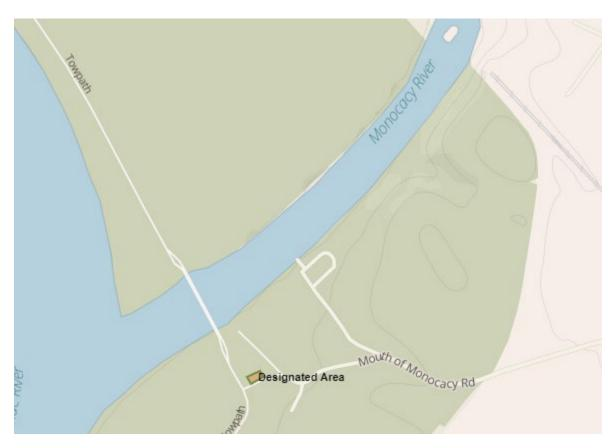
National Park Service Chesapeake and Ohio Canal National Historical Park Superintendent's Compendium Section 1.5 – Closures & Public Use Limits Reference Map For Olmsted and Bear Islands, Great Falls, Maryland Area



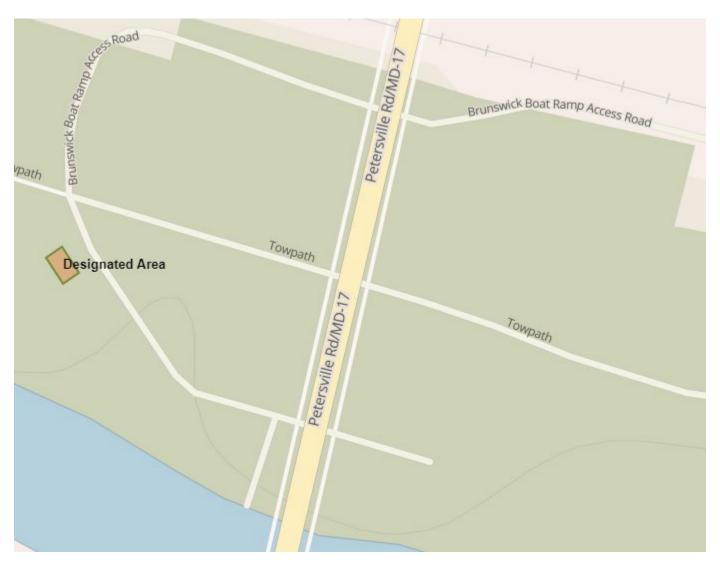
Great Falls – Designated Area – Sections 2.51 & 2.52



Monocacy Aqueduct – Designated Area – Sections 2.51 & 2.52



Brunswick Public Use Area – Designated Area – Sections 2.51 & 2.52



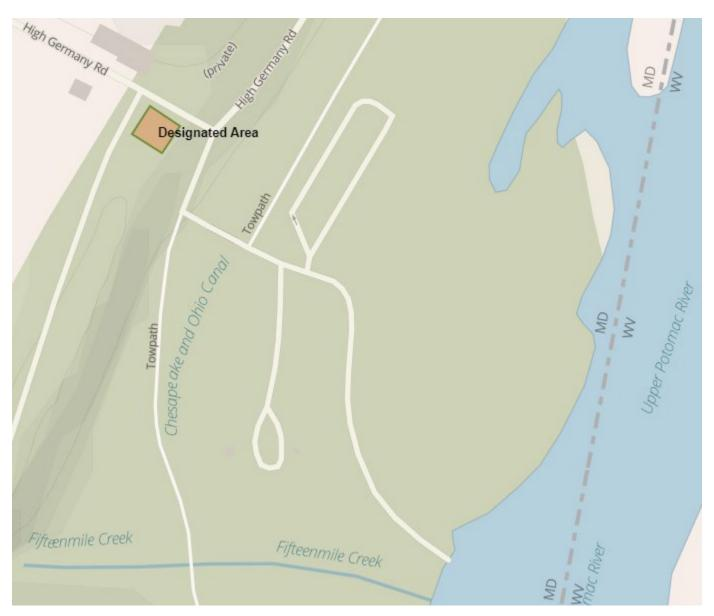
Williamsport, MD – Designated Area – Sections 2.51 & 2.52



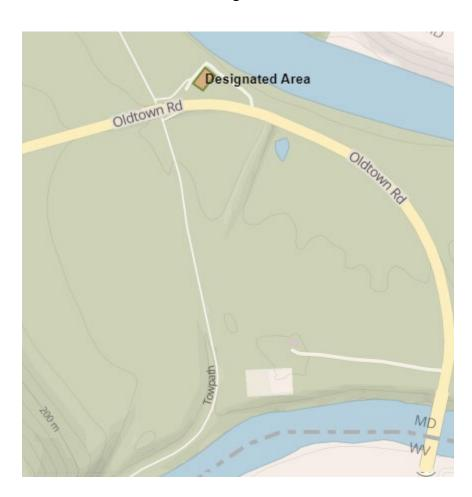
Little Tonoloway Use Area, Hancock, MD – Designated Area – Sections 2.51 & 2.52



Fifteen Mile Creek, Little Orleans, MD – Designated Area – Sections 2.51 & 2.52



Paw Paw Tunnel Use Area – Designated Area – Sections 2.51 & 2.52



Oldtown Use Area, Oldtown, MD – Designated Area – Sections 2.51 & 2.52

